

Climate impact on the development of Pre-Classic Maya civilization

Kees Nooren, Wim Z Hoek, Brian J Dermody, Didier Galop, Sarah Metcalfe, Gerald Islebe, Hans Middelkoop

► To cite this version:

Kees Nooren, Wim Z Hoek, Brian J Dermody, Didier Galop, Sarah Metcalfe, et al.. Climate impact on the development of Pre-Classic Maya civilization. Climate of the Past Discussions, 2018, 14 (8), pp.1253-1273. 10.5194/cp-2018-15 . hal-01860353

HAL Id: hal-01860353 https://univ-tlse2.hal.science/hal-01860353

Submitted on 23 Aug 2018

HAL is a multi-disciplinary open access archive for the deposit and dissemination of scientific research documents, whether they are published or not. The documents may come from teaching and research institutions in France or abroad, or from public or private research centers. L'archive ouverte pluridisciplinaire **HAL**, est destinée au dépôt et à la diffusion de documents scientifiques de niveau recherche, publiés ou non, émanant des établissements d'enseignement et de recherche français ou étrangers, des laboratoires publics ou privés.





1 Climate impact on the development of Pre-Classic Maya civilization

2 3 Authors

Kees Nooren¹, Wim Z. Hoek¹, Brian J. Dermody¹, Didier Galop², Sarah Metcalfe³, Gerald Islebe⁴ and
Hans Middelkoop¹.

7 Affiliations

- 8 ¹Utrecht University, Faculty of Geosciences, 3508 TC Utrecht, The Netherlands;
- 9 ²Université Jean Jaurès, CNRS, UMR 5602 GEODE, 31058 Toulouse, France;
- ³University of Nottingham, School of Geography, Nottingham NG7 2RD, UK
- ⁴El Colegio de la Frontera Sur, Unidad Chetumal Herbario, Chetumal, AP 424 Quintana Roo, Mexico;
- 12 13

18

Correspondence to: Kees Nooren (k.nooren@gmail.com)

1415 Keywords

Pre-Classic Maya period, Central Maya Lowlands, climate record, beach ridges, palaeo-precipitation,
 500-yr periodicity, 2.8 ka event.

19 Abstract

20 The impact of climate change on the development and disintegration of Maya civilization has long 21 been debated. The lack of agreement among existing palaeoclimatic records from the region has 22 prevented a detailed understanding of regional-scale climatic variability, its climatic forcing 23 mechanisms, and its impact on the ancient Maya. We present two new palaeo-precipitation records for the Central Maya Lowlands, spanning the Pre-Classic period (1800 BCE - 250 CE), a key epoch in the 24 25 development of Maya civilization. Lake Tuspan's diatom record is indicative of precipitation changes 26 at a local scale, while a beach ridge elevation record from world's largest late Holocene beach ridge 27 plain provides a regional picture. We identify centennial-scale variability in palaeo-precipitation that 28 significantly correlates with the North Atlantic δ^{14} C atmospheric record, with a comparable periodicity 29 of approximately 500 years, indicating an important role of North Atlantic atmospheric-oceanic forcing 30 on precipitation in the Central Maya Lowlands. The Early Pre-Classic period was characterized by 31 relatively dry conditions, shifting to wetter conditions during the Middle Pre-Classic period, around the 32 well-known 850 BCE (2.8 ka) event. We propose that this wet period may have been unfavorable for 33 agricultural intensification in the Central Maya Lowlands, explaining the relatively delayed 34 development of Maya civilization in this area. A return to relatively drier conditions during the Late 35 Pre-Classic period coincides with rapid agricultural intensification in the region and the establishment 36 of major cities.

3738 1. Introduction

39 During the last decades, a wealth of new data has been gathered to understand human-environmental 40 interaction and the role of climate change in the development and disintegration of societies in the 41 Maya Lowlands (e.g., Akers et al., 2016; Douglas et al., 2015, 2016; Dunning et al., 2012, 2015; Lentz 42 et al., 2014; Turner and Sabloff, 2012). Previous studies have emphasized the impact of prolonged 43 droughts and their possible link with social downturn, such as the Pre-Classic Abandonment and the 44 Classic Maya Collapse (Ebert et al., 2017; Hoggarth et al., 2016; Lentz et al., 2014; Kennett et al., 45 2012; Medina-Elizalde et al., 2010, 2016; Hodell et al., 1995, 2001, 2005; Haug et al., 2003). Less 46 attention has been given to episodes of excessive rain and floods that may also have severely impacted 47 ancient Maya societies (e.g. Iannone et al., 2014). This may be testified by the fact that floods, as well 48 as droughts, are an important theme depicted in the remaining ancient Maya codices (Fig. 1) 49 (Thompson, 1972), and Mayan mythological stories (Valásquez Garciá, 2006). 50 51 One of the main challenges in palaeoclimatic reconstructions is to unravel climate from human induced

51 One of the main challenges in palaeoclimatic reconstructions is to unravel climate from human induced 52 changes. Maya societies played a key role in the formation of the landscape, but the degree of human 53 induced impact remains highly debated (Hansen, 2017; Beach et al., 2015; Ford and Nigh, 2015). For

54 example, it is proposed that the increase in sedimentation rate after 1000 BCE at Lake Salpeten

- 55 (Anselmetti et al., 2007) and Peten-Itza (Mueller et al., 2009) is related to human induced soil erosion.
- 56 However, other high resolution lake records from the area do not show a significant increase in
- sedimentation rate during the Pre-Classic or Classic period (e.g. Wahl et al., 2014), and past volcanic
- activity could have been responsible for the deposition of 'Maya Clay' (Nooren et al., 2017a).
- 59 Palynological records from the Central Maya Lowlands (CML, Fig. 2) show no evidence of widespread
- 60 land clearance and agriculture before ~400 BCE (Wahl et al., 2007; Islebe et al., 1996; Leyden et al.,





1987), and there is growing consensus that the decline in the percentage of lowland tropical forest
pollen during the Pre-Classic period (Galop et al., 2004; ; Islebe et al., 1996; Leyden et al, 1987) was
caused by climatic drying instead of deforestation (Torrescano and Islebe, 2015; Wahl et al., 2014;
Mueller et al., 2009).

66 In this paper, we present two new palaeo-precipitation records reflecting precipitation changes in the CML. The records span the Pre-Classic period (1800 BCE - 250 CE), when Maya societies in the CML 67 transformed from predominantly mobile hunter-gatherers in the Early Pre-Classic Period (e.g. Inomata 68 69 et al., 2015; Coe, 2011; Lohse, 2010), to complex sedentary societies that founded impressive cities 70 like El Mirador by the later part of the Pre-Classic period (Hansen, 2017; Inomata and Henderson, 71 2016). The period of rapid growth in these centralized societies likely occurred much later than 72 previously thought, likely sometime after the start of the Late Pre-Classic period around 400 BCE 73 (Inomata and Henderson, 2016). This raises the question for the reason behind the delayed 74 development of societies in this area, which was to become the core area of Maya civilization during 75 the following Classic period (250 - 900 CE). We hypothesize that climate during the Middle Pre-76 Classic Period (1000 - 400 BCE) may have been less stable than recently reported (Ebert et al., 2017), 77 and could have been unfavorable for intensification of maize-based agriculture, which formed the 78 underlying subsistence economy responsible for the development of many neighbouring Mesoamerican 79 societies during this period. 80 81 The CML have been intensively studied, and several well-dated speleothem, palynological, and 82 limnological records have been obtained for this area (Díaz et al., 2017; Akers et al., 2016; Douglas et 83 al.; 2015; Wahl et al., 2014; Kennett et al., 2012; Mueller et al., 2009; Metcalfe et al., 2009; 84 Domínguez-Vázquez and Islebe, 2008; Galop et al., 2004; Rosenmeier et al., 2002; Islebe et al., 1996) 85 (Fig. 2 and A1). However, palaeo-precipitation signals from these records and those from adjacent 86 areas in the Yucatan and Central Mexico exhibit large differences among records (Fig. A2), making the reconstruction and interpretation of larger-scale precipitation for the region a challenge (Lachniet et al., 87 88 2013, 2017; Douglas et al., 2016; Metcalfe et al., 2015). Existing climate reconstructions mostly 89 represent local changes and are predominantly based on oxygen isotope variability, although some new 90 proxies have been introduced recently (e.g. Díaz et al., 2017; Douglas et al., 2015). 91 92 We present a regional-scale palaeo-precipitation record for the CML, extracted from world's largest 93 late Holocene beach ridge sequence at the Gulf of Mexico coast (Fig. 2B). The beach ridge record 94 captures changes in river discharge resulting from precipitation patterns over the entire catchment of 95 the Usumacinta River and thus represents regional changes in precipitation over the CML (Nooren et 96 al., 2017b). Currently the annual discharge of the Usumacinta river is approximately 2000 m³/s, 97 corresponding to ~40 % of the excess or effective rain falling in the 70,700 km² large catchment 98 (Nooren et al., 2017b). Mean annual precipitation within the catchment is ~2150 mm, with 80 % falling 99 during the boreal summer, related to the North American or Mesoamerican Monsoon system (Lachniet 100 et al., 2013, 2017; Metcalfe et al., 2015). The interpretation of the beach ridge record is supported by a 101 new multi-proxy record from Lake Tuspan, an oligosaline lake situated within the CML, receiving 102 most of its water from a relatively small catchment of 770 km² (Fig. 2). 103 104 Regional palaeo-precipitation signal The coastal beach ridges consist of sandy material originating from the Grijalva and Usumacinta rivers, 105 106 topped by wind-blown beach sand (Nooren et al., 2017b). Although multiple factors determine the final 107 elevation of the beach ridges, it has been shown that during the period 1775 \pm 95 BCE to 30 \pm 95 CE (at 10), roughly coinciding with the Pre-Classic period, beach ridge elevation has primarily been 108 109 determined by the discharge of the Usumacinta river, in a counter-intuitive manner: low elevation anomalies of the beach ridges occur in periods with increased river sediment discharge, which in turn is 110

the product of high precipitation within the river catchment. Under these conditions, beach ridges develop relatively rapidly, and are exposed to wind for a shorter period. In contrast, during periods of drought, sediment supply to the coast is reduced, resulting in a decreased seaward progradation rate of the beach ridge plain. This leaves a longer period for aeolian accretion on the beach ridges near the former shoreline, resulting in higher beach ridges (Nooren et al., 2017b). Hence, variations in beach ridge elevation reflect changes in rainfall over the Usumacinta catchment, and thereby represent

117 catchment-aggregated precipitation, instead of a local signal. The very high progradation rates and the

very robust age-distance model (Fig. A3), with uncertainties of the calibrated ages not exceeding 60–70

119 years (at 1o), effectively allow the reconstruction of palaeo-precipitation at centennial time scale.

120





- 121 Local palaeo-precipitation signal: Lake Tuspan record
- Diatom communities within oligo- to hypersaline lakes are strongly influenced by lake water salinity
 (Reed, 1998; Gasse et al., 1995), and we therefore determined diatom assemblage changes within the
 Lake Tuspan sediment record (Fig. 3) to reconstruct palaeo-salinities of the lake water, reflecting
 palaeo-precipitation in the lake's catchment. During dry periods, a reduced riverine input of fresh water
- and a lowering of the lake level enhance the effect of evaporation and increase the salinity of the lake
- water. The first principal component (PC-1) of the variability in the diatom assemblages is interpreted
- as an indicator of lake water salinity (Fig. 3). This interpretation is supported by the fact that high PC-1
- values are accompanied by relatively high percentages of *Plagiotropis arizonica* (Fig. A4), a diatom
- 130 species characteristic of high-conductivity water bodies (Czarnecki and Blinn, 1978).
- 131132**2. Methods**
- 133
- 134 Lake Tuspan
- 135 Two parallel cores, Tuspán core B and C, were taken with a Russian corer (type GYK) in shallow 136 water near the inflow of the Rio Dulce, not far from core A which has been studied for pollen (Galop et 137 al., 2004). Semi-quantitative analyses of Si, S, K, Ca, Ti, Mn and Fe were conducted on both cores
- 138 with an X-ray fluorescence core scanner (type AVAATECH) at 0.5 cm intervals. Deposits of large
- 139 floods were identified on the basis of elevated concentrations of Si, Fe, Ti and Al, with peak
- 140 concentrations exceeding at least the one standard deviation threshold above the mean.
- 141
- 142 Core C was investigated for amorphous silica, charred plant fragments, and diatoms (Fig. 3, and A5). 143 The core was subsampled at 4-12 cm contiguous intervals, each interval representing 25-80 years. In 144 addition, 37 1-cm samples (representing \sim 6.5 yr) were processed using the method outlined by 145 Battarbee (1973) to determine diatom concentrations and to determine short time variability (decadal 146 scale). Subsamples were treated with HCl (10 %) to remove calcium carbonate. Large organic particles 147 were removed by wet sieving (250 μ m mesh), and charred plant fragments > 250 μ m were counted 148 under a dissection microscope. Remaining organic material was removed by heavy liquid separation 149 using a sodiumpolywolframate solution with a density of 2.0 g/cm³. A silicious residue, denoted 150 'amorphous silica' was subsequently removed by heavy liquid separation using a sodiumpolywolframate solution with a density of 2.3 g/cm³, and dry weight was determined after 151 152 drying of the samples at 105°C. 153 Slides were prepared from the remaining material. Diatoms were identified, counted and reported as 154 percentages of the total diatom sum, excluding the small and often dominant Denticula elegans and 155 Nitzschia amphibia species. These species show a large variability on short time scales (Fig. A6), and are not indicative for changes at centennial time scale. We relate changes in diatom assemblages 156
- 157 mainly to lake water salinity changes. The first principal component on the entire assemblage (PC-1) is
- 158 interpreted as a palaeosalinity indicator. Diatom taxonomy is mainly after Patrick and Reimer (1966;
- 159 1975) and Novelo, Tavera, and Ibarra (2007). We identified *Plagiotropis arizonica* following
- 160 Czarnecki and Blinn (1978), and *Mastogloia calcarea* following Lee et al. (2014).
- 161

162 The age-depth model for core C is based on seven AMS radiocarbon dated terrestrial samples and 163 stratigraphical correlation with core A (Fleury et al., 2014). We used a linear regression between the 164 available radiocarbon dated samples (Fig. A7) which is comparable with the age-depth model by 165 Fleury et al. (2014) for the time window between ~2500 BCE and 1000 CE.

- 166
- 167 Beach ridge sequence
- Beach ridges elevations were extracted from a Digital Elevation Model (DEM) of the coastal plain along the transects indicated in Fig. 2 (Nooren et al., 2017b). The DEM is based on LiDAR data originally acquired in April-May 2008 and processed by Mexico's National Institute of Statistics and Geography (INEGI), Mexico. The relative beach ridge elevation is defined as the difference between
- the beach ridge elevation and the long-term (~500 yr) running mean (Fig. A3).
- 173
- Wavelet transfer functionsThe relation between our beach ridge and diatom record and othe
- The relation between our beach ridge and diatom record and other palaeo-precipitation records from the Maya Lowlands and nearby regions (figure A1 and A2) were investigated by wavelet coherence
- the Maya Lowlands and nearby regions (figure A1 and A2) were investigated by wavelet coherence
 (CWT) analyses using the software developed by Grinsted et al. (2004). The record of drift ice from the
- North Atlantic (Bond et al., 2001) is bimodally distributed, oscillating between periods of low and high
- concentrations of hematite stained grains. The timeseries was therefore transformed into a record of





- 180 percentiles based on its cumulative distribution function to avoid leakage of the square wave into 181 frequency bands outside the fundamental period (Grinsted et al., 2004).
- 182

183 3. Climate change in the CML during the Pre-Classic period 184

185 Early Pre-Classic Period (1800 – 1000 BCE)

186 The Lake Tuspan diatom record (Fig. 3) indicates relatively dry conditions, comparable to those during the preceding Late Archaic Period (~5000 – 1800 BCE). Despite the predominantly dry conditions, 187 188 large floods still occurred, as demonstrated by the repetitive input of fluvial material into the lake.

189 These flood events are identifiable as distinctive dark layers of detrital sediment within the calcareous

190 lake deposits, and are characterized by elevated concentrations of amorphous silica and charred plant

191 fragments (Fig. 3 and A4). The average recurrence time of large floods was approximately 50 years,

192 and periods with highest fluvial sediment input in Lake Tuspan coincided with periods of increased 193

input of charcoal into Lake Peten-Itza (Schüpbach et al., 2015) (Fig. A2). Because the CML were still 194 sparsely populated during the Early Pre-Classic period (Inomata et al., 2015) we relate the presence of

- 195 charcoal to the occurrence of wildfires.
- 196 197

The beach ridge record indicates a drying trend that culminated in a prolonged dry period at the end of 198 the Early Pre-Classic period. Although this exceptionally dry phase is less apparent from Lake 199 Tuspan's diatom record (Fig. 3), it has been recorded at many other sites within the CML. At Lake

Puerto Arturo, high δ^{18} O values on the gastropod *Pyrgophorus* sp. indicate that this was the driest 200

201 period since 6300 BCE (Wahl et al., 2014), and the recently extended and improved speleothem $\delta^{18}O$

202 record from Macal Chasm indicates that this dry period was probably at least as severe as any

203 prolonged droughts during the Classic and Post-Classic Period (Akers et al., 2016). Dry conditions are 204 reflected in high Ca/2(Ti,Fe,Al) values at Lake Peten-Itza (Mueller et al., 2009), indicating elevated 205 authigenic carbonate (CaCO₃) precipitation relative to the input of fluvial detrital elements (Ti, Fe and 206 Al) during this period, and water level at this large lake must have dropped by at least 7 m (Mueller et al., 2009).

207 208

209 Middle Pre-Classic Period (1000 – 400 BCE)

210 Both the beach ridge and the Lake Tuspan diatom records indicate a change to wetter conditions

211 around 1000-850 BCE, causing major changes in hydrological conditions in the CML (Fig. 3). The 212 diatom assemblages in the Lake Tuspan record show a major change in composition. Species indicative

213 of meso- to polysaline water almost completely disappear, and are replaced by species indicating fresh 214

water conditions (Fig. 3 (PC1) and A4). In the lake sediments, this transition is also marked by a

215 lithological shift from laminated to more homogeneous sediments that lack repetitive flood layers, 216 while charred plant fragments are almost absent until ~400 BCE. Similar abrupt lithological transitions

217 were reported from Lake Chichancanab (Hodell et al., 1995) and Lake Peten-Itza (Mueller et al., 2009), 218 and Wahl et al. (2014) describe a regime shift at Puerto Arturo. The sudden reduction in charred plant

219 fragments around ~1000 BCE at Lake Tuspan coincides with reduced concentrations of charcoal at 220 Lake Peten-Itza (Fig. A2) (Schupbach et al., 2015) and Laguna Tortuguero, Puerto Rico (Burney and

- 221 Pigott Burney, 1994) indicating rapid climatic changes over a large spatial scale.
- 222

223 Late Pre-Classic period (400 BCE – 250 CE)

224 The diatom record at Lake Tuspan (Fig. 3) shows a general increase in lake water salinity, indicating a 225 gradual shift to drier conditions in the Late Pre-Classic Period. The beach ridge record (Fig. 3) 226 indicates that a relatively dry period occurred by the onset of the Late Pre-Classic period, which has not 227 been identified in other proxy records from the region (Fig. A2), although high Pinus pollen 228 percentages in the pollen record from Petapilla pond near Copan (McNeil, 2010) during this period

229 may indicate dry conditions, as high Pinus pollen percentage at highland sites could be indicative for 230 drier conditions (Domínguez-Vázquez and Islebe, 2008).

231

232 Precipitation variability over long time scales

233 The observed general drying trend over the last thousands of years may be related to the southward

234 shift of the ITCZ during the late Holocene. The shift occurred in response to orbitally-forced changes

235 in insolation (Haug et al., 2001), causing a gradual Northern Hemisphere cooling versus Southern

236 Hemisphere warming (Fig. 3), thereby shifting the ITCZ towards the warming southern hemisphere

237 (Schneider et al., 2014). A more northerly position of the ITCZ during the Pre-Classic period may be

238 related to stronger easterly tradewinds and the less frequent occurrence of cold fronts during the Pre-

239 Classic period, as beach ridge morphological changes suggest (Nooren et al., 2017b).





240

- 241 Centennial scale precipitation variability
- 242 Wavelet coherence (WTC) analysis (Grinsted et al., 2004) indicates in-phase coherence between the
- beach ridge record and the recently extended and revised calcite δ^{18} O speleothem record from Macal-
- 244 Chasm cave (Akers et al., 2016) (Fig. A8). The in-phase relationship between the two records is
- significant above a 5% confidence level at centennial timescales during the Pre-Classic Period. We did
- not find significant relationships between the beach ridge record and other palaeo-precipitation records from the CML, nor with records from the Yucatan and Central Mexico (Fig. A2), except for a
- significant in-phase coherence at centennial time scale with the *Pyrgophorus* sp. δ^{18} O record from Lake
- 249 Chichancanab (Hodell et al., 1995).
- 250

251 The coherence between the beach ridge record and the well-dated Macal-Chasm speleothem record 252 give us confidence that these records reflect regionally coherent variability at centennial timescales 253 during the Pre-Classic period. Interestingly, the beach ridge record is significantly in anti-phase with 254 the North Atlantic ice drift record (Bond et al., 2001) and the Northern Hemispheric atmospheric δ^{14} C 255 record during the Pre-Classic Period (Reimer et al., 2013) (Fig. 4), suggesting an important role of 256 North Atlantic atmospheric-oceanic forcing on precipitation in the CML. The Northern Hemispheric 257 atmospheric δ^{14} C record shows a 512-yr periodicity (Stuiver and Braziunas, 1993), which is similar to 258 the observed ~500 year periodicity of the beach ridge record during the Pre-Classic period. Such a 259 centennial scale periodicity is not apparent in Lake Tuspan's diatom record (Fig. 3), nor in any of the 260 other palaeo-precipitation records from the Maya Lowlands (Fig. A2), but has been identified in the Ti 261 record from Lake Juanacatlán in the highlands of Central Mexico (Jones et al., 2015). This periodicity 262 has been related to the intensity of the North Atlantic thermohaline circulation and variations in solar 263 activity (Stuiver and Braziunas, 1993).

264

The coherence with fluctuations in solar irradiance is most evident during the 2.8 ka event, related to the Homeric Grand Solar Minimum. At this time, a strong decrease in the total solar irradiance resulted in higher atmospheric ¹⁴C production and a change to cooler and wetter condition in the Northern Hemisphere (e.g. Van Geel et al., 1996), and apparently also a shift to wetter conditions in the CML, evident from our two new palaeo-precipitation records (Fig. 3). This correlation should not be used as an analogue for modern precipitation variability, when periods of lower solar activity are associated with lower Usumacinta River discharge and hence less precipitation in the CML (Fig. A9).

273 A similar precipitation response to the late Holocene southward shift of the ITCZ for both Northern 274 South America and the Maya Lowlands has previously been suggested (Haug et al., 2003), implying 275 that the beach ridge record should be in-phase with the Cariaco Ti record (Haug et al., 2001). Although 276 the Cariaco record indicates large centennial scale variability in precipitation over Northern South 277 America (Fig. 3), this variability is not significantly correlated with the beach-ridge record. The 278 correlation slightly improved using an updated age-depth model for the Cariaco record (Fig. A10), but remains insignificant, probably due to uncertainties in the chronological control of both records or due 279 280 to a more prominent influence of the Northern Atlantic climatic forcing mechanisms in the Maya 281 Lowlands.

282

283 4. Precipitation versus human development in the CML

284 Our records indicate that the Early Pre-Classic period in the CML was relatively dry. During this 285 period, the CML were still sparsely populated by moving hunter-gatherers. It is highly likely that 286 before maize became sufficiently productive to sustain sedentism, the karstic lowlands were less attractive for humans than the coastal wetlands along the Gulf of Mexico and Pacific coast, where 287 288 natural resources were abundantly present to successfully sustain a hunting/gathering subsistence 289 system (Inomata et al., 2015). Reliance on cultivated crops, most notably maize, rapidly increased after 290 the onset of the Middle Pre-Classic period around 1000 BCE (Rosenswig et al., 2015). Between 1000 -291 850 BCE, under still dry conditions, there is evidence for increased maize agriculture in the Pacific 292 flood basin (Rosenswig et al., 2015), and within the Olmec area at the Gulf of Mexico coast (Arnold 293 III, 2009), and maize grains (AMS 14 C dated to 875 ± 29 BCE) have been found as far as Ceibal within 294 the CML (Inomata et al., 2015). We speculate that wetter conditions after 850 BCE might have been 295 unfavorable for a further development of intensive agriculture in the CML. This is supported by 296 palynological evidence, indicating that widespread land clearance and agriculture activity did not occur 297 before ~400 BCE (Wahl et al., 2007; Galop et al., 2004; Islebe et al., 1996; Leyden et al., 1987), 298 despite some early local agricultural activity (Wahl et al., 2014; Rushton et al., 2013; McNeil et al., 299 2010; Galop et al., 2004). A return to drier conditions during the Late Pre-Classic period coincided





300 with an expansion of maize-based agriculture in the CML, and communities within the Maya Lowlands 301 show a strong and steady development with relatively uniform ceramic and architectural styles 302 (Hansen, 2017; Inomata and Henderson, 2016). Hence, major development of Maya civilization in the 303 Central Maya Lowlands occurred only after the onset of the Late Pre-Classic period, when climate 304 became progressively drier, in line with earlier findings that drier conditions were favorable for 305 agricultural development in the CML (Wahl et al., 2014). 306 307 Acknowledgements 308 This research is supported by the Netherlands Organization for Scientific Research (NWO-grant 309 821.01.007). The LiDAR data was generously provided by INEGI, Mexico. We acknowledge Philippe 310 311 Martinez, Jacques Giraudeau and Pierre Carbonel for the XRF core scan measurements, and we would like to thank Peter Douglas, Pete Akers and Gerald Haug for providing their data. We thank Konrad 312 313 Hughen for valuable suggestions to update the age-depth model for Cariaco's sediment core 1002D. 314 315 References 316 Akers, P.D., Brook, G.A., Railsback, L.B., Liang, F., Iannone, G., Webster, J.W., Reeder, P.P., Cheng, 317 H., and Edwards, R.L., An extended and higher-resolution record of climate and land use from 318 stalagmite MC01 from Macal Chasm, Belize, revealing connections between major dry events, overall 319 320 climate variability, and Maya sociopolitical changes. Palaeogr Palaeoclimatol Palaeoecol 459: 268-288, 321 2016. 322 323 Amador, J.A., Alfaro, E.J., Lizano, O.G., and Magaña, V.O., Atmospheric forcing of the eastern 324 tropical Pacific: A review. Progress in Oceanography 69: 101-142, 2006. 325 326 Anselmetti, F.S., Hodell, D.A., Ariztegui, D., Brenner, M., and Rosenmeier, M.F., Quantification of 327 soil erosion rates related to ancient Maya deforestation. Geology 35: 915-918, 2007. 328 329 Arnold III, P.J., Settlement and subsistence among the Early Formative Gulf Olmec. J Anthropol 330 Archaeol 28: 397-411, 2009. 331 332 Banco Nacional de Datos de Aguas Superficiales, Conagua. 333 http://www.conagua.gob.mx/CONAGUA07/Contenido/Documentos/Portada BANDAS.htm 334 conagua.gob.mx/Bandas/Bases_Datos_Presas/, consulted January 2017. 335 336 Bhattacharya, T., Byrne, R., Böhnel, H., Wogau, K., Kienel, U., Ingram, B.L., and Zimmerman, S., 337 Cultural implications of late Holocene climate change in the Cuenca Oriental, Mexico. Proc Natl Acad 338 Sci USA 112(6), 1693-1698, 2015. 339 340 Batterbee, R.W., A new method for estimating absolute microfossil numbers with special reference to 341 diatoms. Limnol Oceonogr 18: 647-653, 1973. 342 343 Beach, T., Luzzadder-Beach, S., Cook, D., Dunning, N., Kennett, D.J., Krause, S., Terry, R., Trein, D., 344 and Valdez, F., Ancient Maya impacts on the Earth's surface: An Early Anthropocene analog? Quat 345 Sci Rev 124: 1-30, 2015. 346 347 Bernal, J.P., Lachniet, M., McCulloch, M., Mortimer, G., Morales, P., and Cienfuegos, E., A 348 speleothem record of Holocene climate variability from southwestern Mexico. Quat Res 75:104-113, 349 2011. 350 351 Bond, G., Kromer, B., Beer, J., Muscheler, R., Evans, M.N., Showers, W., Hoffmann, S., Lotti-Bond, 352 R., Hajdas, I., and Bonani, G., Persistent Solar Influence on North Atlantic Climate During the 353 Holocene. Science 294: 2130-2136, 2001. 354 355 Bronk Ramsey, C., Oxcal 4.2.; http://c14.arch.ox.ac.uk/oxcal.html, 2016. 356

- 357 Bronk Ramsey, C., Bayesian analysis of radiocarbon dates. Radiocarbon 51: 337–360, 2009.
- 358





- 359 Burney, D.A., and Pigott Burney, L., Holocene Charcoal Stratigraphy from Laguna Tortuguero, Puerto 360 Rico, and the Timing of Human Arrival on the Island. J Archaeol Sci 21: 273-281, 1994.
- 361
- 362 Coe, M.D., The Maya, eight edition, Thames and Hudson, London, UK, 2011.
- 363 364 Curtis, J.H., and Hodell, D.A., Climate Variability on the Yucatan Peninsula (Mexico) during the Past 365 3500 Years, and Implications for Maya Cultural Evolution. Quat Res 46: 37-47, 1996.
- 366
- 367 Curtis, J.H., Brenner, M., Hodell, D.A., Balser, R.A., Islebe, G.A., and Hooghiemstra, H., A
- 368 multiproxy study of Holocene environmental change in the Maya Lowlands of Peten, Guatemala. J 369 Paleolimnol 19: 139-159, 1998.
- 370
- Czarnecki, D.B., and Blinn, D.W., Observations on Southwestern Diatoms. I. Plagiotropis arizonica N. 371 372 Sp. (Bacillariophyta, Entomoneidaceae), a large Mesohalobous Diatom. Trans Am Microsc Soc 97: 393-396, 1978.
- 373 374
- 375 Díaz, K.A., Pérez, L., Correa-Metrio, A., Franco-Gaviria, J.F., Echeverria, P., Curtis, J., and Brenner, 376 M., Holocene environmental history of tropical, mid-altitude Lake Ocotalito, México, inferred from 377 ostracodes and non-biological indicators. Holocene 27, 1308-1317, 2017.
- 378
- 379 Domínguez-Vázquez, G., and Islebe, G.A., Protracted drought during the late Holocene in the 380 Lacandon rain forest, Mexico. Veg Hist Archaeobot 17: 327-333, 2008.
- 381
- 382 Douglas, P.M.J., Demarest, A.A., Brenner, M., and Canuto, M.A., Impacts of Climate Change on the 383 Collapse of Lowland Maya Civilization. Annu Rev Earth Planet Sci 44: 613-645, 2016. 384
- 385 Douglas, P.M.J., Pagani, M., Canuto, M.A., Brenner, M., Hodell, D.A., Eglinton, T.I., and Curtis, J.H., 386 Drought, agricultural adaptation, and sociopolitical collapse in the Maya Lowlands. Proc Natl Acad Sci USA 112: 5607-5612, 2015. 387
- 388 389 Dunning, N.P., Beach, T.P., and Luzzadder-Beach, S., Kax and kol: Collapse and resilience in lowland 390 Maya civilization. Proc Natl Acad Sci USA 109(10): 3652-3657, 2012.
- 391 392 Dunning, N.P., McCane, C., Swinney, T., Purtill, M., Sparks, J., Mann, A., McCool, J.-P., and Ivenso, 393 C., Geoarchaeological Investigations in Mesoamerica Move into the 21st Century: A Review.
- 394 Geoarchaeology 30: 167-199, 2015.
- 395 396
- Ebert, C.E., Peniche May, N., Culleton, B.J., Awe, J.J., and Kennett, D.J., Regional response to 397 drought during the formation and decline of PreClassic Maya societies. Quat Sci Rev 173, 211-235, 398 2017. 399
- Fleury, S., Malaizé, B., Giraudeau, J., Galop, D., Bout-Roumazeilles, V., Martinez, P., Charlier, K., 400 401 Carbonel, P., and Arnauld, M.-C., Impacts of Mayan land use on Laguna Tuspan watershed (Petén, 402 Guatemala) as seen through clay and ostracode analysis. J Archaeol Sci 49: 372-382, 2014. 403
- 404 Ford, A., and Nigh, R., The Maya Forest Garden: Eight Millennia of Sustainable Cultivation of the 405 Tropical Woodland, Taylor and Francis, London, New York, 2015.
- 406
- 407 Galop, D., Lemonnier, E., Carozza, J.M., and Metailie, J.P., Bosques, milpas, casas y aguadas de antaño. In: La Joyanca, ciudad maya del noroeste del Peten (Guatemala), Arnauld C. et Breuil-408 Martinez V. (eds.). CEMCA, CIRMA, Associacion Tikal, Guatemala, 55-71, 2004.
- 409 410
- 411 Gasse, F., Juggins, S., and Ben Khelifa, L., Diatom-based transfer functions for inferring past
- 412 hydrochemical characteristics of African lakes. Palaeogeogr Palaeoclimatol Palaeoecol 117: 31-54, 413 1995.
- 414
- 415 Grinsted, A., Moore, J.C., and Jevrejeva, S., Application of the cross wavelet transform and wavelet
- 416 coherence to geophysical time series. Nonlinear Processes Geophys 11: 561-566, 2004.
- 417





- 418 Hansen, R.D., The Feast Before Famine and Fighting: The Origins and Consequences of Social 419 Complexity in the Mirador Basin, Guatemala. Feast, Famine or Fighting? Multiple Pathways to Social 420 Complexity, Chacon, R.J., and Mendoza, R.G. (eds), Springer, Dordrecht, the Netherlands, pp 305-335, 421 2017. 422 423 Haug, G.H., Hughen, K.A., Sigman, D.M., Peterson, L.C., and Röhl, U., Southward Migration of the 424 Intertropical Convergence Zone Through the Holocene. Science 293, 1304–1308, 2001. 425 426 Haug, G.H., Gunther, D., Peterson, L.C., Sigman, D.M., Hughen, K.A., and Aeschlimann, B., Climate and the Collapse of Maya Civilization. Science 299: 1731-1735, 2003. 427 428 429 Hijmans, R.J., Cameron, S.E., Parra, J.L., Jones, P.G., and Jarvis, A., Very high resolution interpolated 430 climate surfaces for global land areas. Int J of Clim 25: 1965-1978, 2005. 431 432 Hodell, D.A., Brenner, M., and Curtis, J.H., Climate and cultural history of the Northeastern Yucatan 433 Peninsula, Quintana Roo, Mexico. Climatic Change 83: 215-240, 2007. 434 435 Hodell D.A., Brenner, M., and Curtis, J.H., Terminal Classic drought in the northern Maya lowlands inferred from multiple sediment cores in Lake Chichancanab (Mexico). Quat Sci Rev 24: 1413-1427, 436 437 2005. 438 439 Hodell, D.A., Brenner, M., Curtis, J.H., and Guilderson, T., Solar forcing of drought frequency in the 440 Maya lowlands. Science 292: 1367-1369, 2001. 441 442 Hodell, D.A., Curtis, J.H., and Brenner, M., Possible role of climate in the collapse of Classic Maya 443 civilization. Nature 375: 391-394, 1995. 444 445 Hoggarth, J.A., Breitenbach, S.F.M., Culleton, B.J., Ebert, C.E., Mason, M.A., and Kennett, D.J., The 446 political collapse of Chichén Itzá in climatic and cultural context. Glob Planet Change 138: 25-42, 447 2016 448 449 Iannone, G., The Great Maya Droughts in Cultural Context: Case Studies in Resilience and 450 Vulnerability, Univ Press of Colorado, Boulder, CO, USA, 2014. 451 452 Inomata, T., and Henderson, L., Time tested: re-thinking chronology and sculptural traditions in 453 Preclassic southern Mesoamerica. Antiquity 90: 456-471, 2016. 454 455 Inomata, T., MacLellan, J., Triadan, D., Munson, J., Burham, M., Aoyama, K., Nasu, H., Pinzón, F., 456 and Yonenobu, H., Development of sedentary communities in the Maya lowlands: Coexisting mobile 457 groups and public ceremonies at Ceibal, Guatemala. Proc Natl Acad Sci USA 112: 4268-4273, 2015. 458 459 Islebe, G.A., Hooghiemstra, H., Brenner, M., Curtis, J.H., and Hodell, D.A., A Holocene vegetation 460 history from lowland Guatemala. Holocene 6: 265-271, 1996. 461 Jones, M.D., Metcalfe, S.E., Davies, S.J., and Noren, A., Late Holocene climate reorganisation and the 462 463 North American Monsoon. Quat Sci Rev 124: 290-295, 2015. 464 Kalnay E., Kanamitsu, M., Kistler, R., Collins, W., Deaven, D., Gandin, L., Iredell, M., Saha, S., 465 466 White, G., Woollen, J., Zhu, Y., Chelliah, M., Ebisuzaki, W., Higgins, W., Janowiak, J., Mo, K.C., 467 Ropelewski, C., Wang, J., Leetmaa, A., Reynolds, R., Jenne, R., and Joseph, D., The NCEP/NCAR 468 Reanalysis 40-year Project. Bull Am Meteorol Soc 77: 437-471, 1996. 469 470 Kennett, D.J., Breitenbach, S.F.M., Aquino, V.V., Asmerom, Y., Awe, J., Baldini, J.U.L., Bartlein, P., 471 Culleton, B.J., Ebert, C., Jazwa, C., Macri, M.J., Marwan, N., Polyak, V., Prufer, K.M., Ridley, H.E., 472 Sodemann, H., Winterhalder, B., and Haug, G.H., Development and disintegration of Maya political 473 systems in response to climate change. Science 338: 788-791, 2012. 474
- 475 Kopp, G., and Lean, J.L., A new, lower value of total solar irradiance: Evidence and climate
- 476 significance. Geophys Res Lett 38: L01706, 2011.
- 477





- 478 Krivova, N.A., Balmaceda, L., and Solanki, S.K., Reconstruction of solar total irradiance since 1700 479 from the surface magnetic flux. Astron Astrophys 467: 335-346, 2007. 480 481 Lachniet, M.S., Asmerom, Y., Bernal, J.P., Polyak, V., and Vazquez-Selem, L., Orbital pacing and 482 ocean circulation-induced collapses of the Mesoamerican monsoon over the past 22,000 y. Proc Natl 483 Acad Sci USA 110: 9255-9260, 2013. 484 485 Lachniet, M.S., Asmerom, Y., Polyak, V., and Bernal, J.P., Two millennia of Mesoamerican monsoon 486 variability driven by Pacific and Atlantic synergistic forcing. Quat Sci Rev 155: 100-113, 2017. 487 488 Lee, S., Gaiser, E., VanDeVijver, B., Edlund, M.B., and Spaulding, S.A., Morphology and typification 489 of Mastogloia smithii and M. lacustris, with descriptions of two new species form the Florida 490 Everglades and the Caribbean region. Diatom research 29: 325-350, 2014. 491 492 Lentz, D.L., Dunning, N.P., Scarborough, V.L., Magee, K.S., Thompson, K.M., Weaver, E., Carr, C., 493 Terry, R.E., Islebe, G., Tankersley, K.B., Grazioso Sierra, L., Jones, J.G., Buttles, P., Valdez, F., and 494 Ramos Hernandez, C.E., Forests, fields, and the edge of sustainability at the ancient Maya city of Tikal. 495 Proc Natl Acad Sci USA 111: 18513-18518, 2014. 496 497 Leyden. B.W., Man and Climate in the Maya Lowlands. Quat Res 28: 407-414, 1987. 498 499 Lohse, J., Archaic Origins of the Lowland Maya. Latin American Antiquity 21: 312-352, 2010. 500 501 McNeil, C.L., Burney, D.A., and Burney, L.P., Evidence disputing deforestation as the cause for the 502 collapse of the ancient Maya polity of Copan, Honduras. Proc Natl Acad Sci USA 107: 1017-1022, 503 2010. 504 505 Medina-Elizalde, M., Burns, S.J., Polanco-Martinez, J.M., Beach, T., Lases-Hernandez, F., Shen, C.C., 506 and Wang, H.C., High-resolution speleothem record of precipitation from the Yucatan Peninsula 507 spanning the Maya Preclassic Period. Glob Planet Change 138: 93-102, 2016. 508 509 Medina-Elizalde, M., Burns, S.J., Lea, D.W., Asmerom, Y., von Gunten, L., Polyak, V., Vuille, M., 510 and Karmalkar, A., High resolution stalagmite climate record from the Yucatan Peninsula spanning the Maya terminal classic period. Earth Planet Sci Lett 298: 255-262, 2010. 511 512 513 Metcalfe, S.E., Barron, J.A., and Davies, S.J., The Holocene history of the North American Monsoon: 514 'known knowns' and 'known unknowns' in understanding its spatial and temporal complexity. Quat Sci Rev 120: 1-27, 2015. 515 516 517 Metcalfe, S., Breen, A., Murray, M., Furley, P., Fallick, A., and McKenzie, A., Environmental change 518 in northern Belize since the latest Pleistocene. J Quat Sci 24: 627-641, 2009. 519 520 Mueller, A.D., Islebe, G.A., Hillesheim, M.B., Grzesik, D.A., Anselmetti, F.S., Ariztegui, D., Brenner, 521 M., Curtis, J.H., Hodell, D.A., and Venz, K.A., Climate drying and associated forest decline in the 522 lowlands of northern Guatemala during the Holocene. Quat Res 71: 133-141, 2009. 523 524 Nooren, K., Hoek, W.Z., Van der Plicht, H., Sigl, M., Van Bergen, M.J., Galop, D., Torrescano-Valle, 525 N., Islebe, G., Huizinga, A., Winkels, T., and Middelkoop, H., Explosive eruption of El Chichón 526 volcano (Mexico) disrupted 6th century Maya civilization and contributed to global cooling. Geology 527 45: 175-178, 2017a. 528 529 Nooren, K., Hoek, W.Z., Winkels, T., Huizinga, A., Van der Plicht, H., Van Dam, R.L., Van Heteren, 530 S., Van Bergen, M.J., Prins, M.A., Reimann, T., Wallinga, J., Cohen, K.M., Minderhoud, P., and 531 Middelkoop, H., The Usumacinta-Grijalva beach-ridge plain in southern Mexico: a high-resolution 532 archive of river discharge and precipitation. Earth Surf Dynam 5: 529-556, 2017b. 533 534 Novelo, E., Tavera, R., and Ibarra, C., Bacillariophyceae from karstic wetlands in Mexico, J. Cramer,
- 535 Berlin, Germany, 2007.
- 536

Philadelphia, USA, 1966.

Philadelphia, USA. 1975.





537

538

539 540

541

542 543 Pollock, A.L., Van Beynen, P.E., De Long, K.L., Polyak, V., Asmerom, Y., and Reeder, P.P., A mid-544 Holocene paleoprecipitation record from Belize. Palaeogeogr Palaeoclimatol Palaeoecol 463: 103-111, 545 2016. 546 547 Reed, J.M., A diatom-conductivity transfer function for Spanish salt lakes. J Paleolimnol 19: 399-416, 548 1998 549 550 Reimer, P.J., Bard, E., Bayliss, A., Warren Beck, J., Blackwell, P.G., Ramsey, C.B., Buck, C.E., 551 Cheng, H., Lawrence Edwards, R., Friedrich, M., Grootes, P.M., Guilderson, T.P., Haflidason, H., 552 Hajdas, I., Hatté, C., Heaton, T.J., Hoffmann, D.L., Hogg, A.G., Hughen, K.A., Felix Kaiser, K., 553 Kromer, B., Manning, S.W., Niu, M., Reimer, R.W., Richards, D.A., Marian Scott, E., Southon, J.R., 554 Staff, R.A, Turney, C.S.M., and Van der Plicht, J., IntCal13 and Marine13 radiocarbon age calibration 555 curves 0-50,000 years cal BP. Radiocarbon 55: 1869-1887, 2013. 556 557 Rosenmeier, M.F., Hodell, D.A., Brenner, M., Curtis, J.H., and Guilderson, T.P., A 4000-year 558 lacustrine record of environmental change in the southern Maya lowlands, Peten, Guatemala. Quat Res 559 57: 183-190, 2002. 560 561 Rosenswig, R.M., VanDerWarker, A.M., Culleton, B.J., and Kennett, D.J., Is it agriculture yet? 562 Intensified maize-use at 1000 cal BC. in the Soconusco and Mesoamerica. J Antropol Archaeol 40: 89-108, 2015. 563 564 565 Rushton, E.A.C., Metcalfe, S.E., and Whitney, B.S.W., A late-Holocene vegetation history from the 566 Maya Lowlands, Lamanai, Northern Belize. Holocene 23: 485-493, 2013. 567 568 Schneider, T., Bischoff, T., and Haug, G.H., Migrations and dynamics of the intertropical convergence 569 zone. Nature 513: 45-53, 2014. 570 571 Schüpbach, S., Kirchgeorg, T., Colombaroli, D., Beffa, G., Radaelli, M., Kehrwald, N.M., and 572 Barbante, C., Combining charcoal sediment and molecular markers to infer a Holocene fire history in 573 the Maya Lowlands of Petén, Guatemala. Quat Sci Rev 115: 123-131, 2015. 574 575 Steinhilber, F. Abreu, J.A., Beer, J., Brunner, I., Christl, M., Fischer, H., Heikkilä, U., Kubik, P.W., 576 Mann, M., McCracken, K.G., Miller, H., Miyahara, H., Oerter, H., and Wilhelms, F., 9,400 years of 577 cosmic radiation and solar activity from ice cores and tree rings. Proc Natl Acad Sci USA 109: 5967-578 5971, 2012. 579 580 Stuiver, M., and Braziunas, T.F., Sun, ocean, climate and atmospheric ¹⁴CO₂: an evaluation of causal 581 and spectral relationships. Holocene 3: 289-305, 1993. 582 583 Thompson, J.E.S., A Commentary on the Dresden Codex, Am Philosophical Society, Philadelphia, 584 USA, 1972. 585 Torrescano-Valle, N., and Islebe, G.A., Holocene paleoecology, climate history and human influence 586 587 in the southwestern Yucatan Peninsula. Rev Palaeobot Palynol 217: 1-8, 2015. 588 589 Turner II, B.L., and Sabloff, J.A., Classic Period collapse of the Central Maya Lowlands: Insights 590 about human-environment relationships for sustainability. Proc Natl Acad Sci USA 109: 13908-13914, 591 2012. 592 593 USGS, Shuttle Radar Topography Mission (SRTM) 1 Arc-Second Global dataset. https://lta.cr.usgs.gov/SRTM1Arc, 2009. 594 595

Patrick, R., and Reimer, C.W., Diatoms of the United States, Vol. I, Monograph 13, Acad Nat Sci,

Patrick, R., Reimer, C.W., Diatoms of the United States, Vol. II, Part1, Monograph 13, Acad Nat Sci,





Valásquez Garciá, E., The Maya Flood Myth and the Decapitation of the Cosmic Caiman. The PARI
 Journal 7: 1-10, 2006.

598

Van Geel, B., Buurman, J., and Waterbolk, H.T., Archaeological and palaeoecological indications for
 an abrupt climate change in The Netherlands and evidence for climatological teleconnections around
 2650 BP. J Quat Sci 11: 451–460, 1996.

602

Velez, M.I., Curtis, J.H., Brenner, M., Escobar, J., Leyden, B.W., and Popenoe de Hatch, M.,
 Environmental and Cultural Changes in Highland Guatemala Inferred from Lake Amatitlán Sediments.

- 605 Geoarchaeology 26: 1-19, 2011.
- 606

Wahl, D., Byrne, R., and Anderson, L., An 8700 year paleoclimate reconstruction from the southern
 Maya lowlands. Quat Sci Rev 103: 19–25, 2014.

Wahl, D., Byrne, R., Schreiner, T., and Hansen, R., Palaeolimnological evidence of late-Holocene
 settlement and abandonment in the Mirador Basin, Peten, Guatemala. Holocene 17: 813-820, 2007.

612 613

614 Figure captions

615

Figure 1: The image on page 74 of the Codex Dresden depicts a torrential downpour probablyassociated with a destructive flood (Thompson, 1972).

618

619 Figure 2: A large part of the Central Maya Lowlands (outlined with a red dashed line) is drained by the 620 Usumacinta (Us.) River (A). During the Pre-Classic period this river was the main supplier of sand 621 contributing to the formation of the extensive beach ridge plain at the Gulf of Mexico coast (B). 622 Periods of low rainfall result in low river discharges and are associated with relatively elevated beach 623 ridges. The extend of the watersheds of the Usumacinta and Dulce River is calculated from SRTM 1-624 arc data (USGS, 2009). Indicated are archaeological sites (squares) and proxy records discussed in the 625 text; Tu= Lake Tuspan, Ch = Lake Chichancanab, PI = Lake Peten-Itza, MC = Macal Chasm Cave, and 626 PA = Lago Puerto Arturo. 627 628 Figure 3: Comparison of the Lake Tuspan and beach ridge record (A) with local and proximal records 629 from Macal-Chasm cave (Akers et al., 2016) and the Cariaco basin (Haug et al., 2001)(B). The Cariaco 630 record is conform updated age-depth model (Fig. A10). Climate records related to North Atlantic atmospheric-oceanic forcing are indicated in panel C, including the drift ice reconstruction from the 631 North Atlantic (Bond et al., 2001), the Northern Hemispheric residual atmospheric δ^{14} C content 632 633 (Reimer et al., 2013), the Northern-to Southern hemispheric temperature anomaly (Schneider et al., 634 2014) and reconstructed Total Solar Irradiance (TSI) (Steinhilber et al., 2012). 635 636 Figure 4:Wavelet Transform Coherence (WTC) analysis between the beach ridge record and the

Northern Hemispheric atmospheric δ^{14} C record (Reimer et al., 2013)(A) and the North Atlantic ice drift record (Bond et al., 2001)(B). The beach ridge record is significantly in anti-phase with both records at approximately 500 yr time scale, indicating an important role of North Atlantic atmospheric-oceanic forcing on precipitation in the Maya Lowlands during the Pre-Classic period. The 5% significance level against red noise is shown as a thick contour. Arrows indicate phase difference, with in-phase relationship between records if arrows point to the right.

643

644 Appendix: Additional figures

645

Figure A1: Location of proxy records indicated in figure A2 and/or mentioned in the main text. A:
 Northern Maya Lowlands (Tz=Tzabnah, PL=Punta Laguna, RS=Rio Secreto, Ch=Chichancanab and

648 Si=Silvituc), the Central and Southern Maya Lowlands (PA=Puerto Arturo, NRL=New River Lagoon,

649 Tu=Tuspan, PI/Sa=Peten-Itza and Salpeten, MC/CH=Macal Chasm and Chen Ha, and YB=Yok

Balum), the Maya Highlands (Oc/Na= Ocotalito and Naja, Am=Amatitlan, and Pet=Petapilla). B:

651 Central Mexico (Jua=Juanacatlan, CdD=Cueva de Diablo, Jx=Juxtlahuacan, and Alj=Aljojuca) and the

marine record from the Cariaco (C) basin. Annual precipitation (1950-2000) calculated with

- 653 WorldClim version 1.4 (release3); Hijmans et al, (2005). Long term (1958-1998) mean ITCZ position
- and wind at 925 hPa $(m.s^{-1})$ for July after Amador et al. (2006), based on NCED/NCAR Reanalysis

655 data (Kalnay et al., 1996).





656 657 Figure A2a: Palaeoprecipitation records from the Central Maya Lowlands and Yucatan; Beach ridge 658 elevation and Tuspan diatom record (this study), compiled record of Central Peten and Yucatan (Douglas et al., 2016), Salpeten and Chichancanab dD wax-corr. (Douglas et al., 2015), Salpeten δ^{18} O 659 (Rosenmeier et al., 2012), Peten-Itza δ^{18} O (Curtis et al., 1998), Puerto Arturo δ^{18} O (Wahl et al., 2014), 660 Macal Chasm δ^{18} O (Akers et al., 2016), Chen Ha δ^{18} O (Pollock et al., 2016), Yok Balum δ^{18} O (Kennett 661 et al., 2012), Rio Secreto δ^{18} O (Medina-Elizalde et al., 2016), Silvituc DV-pollen (Torrescano-Valle 662 and Islebe, 2015), Chichancanab S and $\delta^{18}O$ (Hodell et al., 1995), Punta Laguna $\delta^{18}O$ (Hodell et al., 663 2007), and Tzabnah δ^{18} O (Medina-Elizalde et al., 2010). 664 665 Figure A2b: Proxy records from the Central Maya Lowlands, the Maya Highlands and Central Mexico. 666 667 Peten-Itza charcoal (Schüpbach et al., 2015), Peten-Itza pollen (Islebe et al., 1996), Amatitlan 668 Aulacoseira and Pinus (Velez et al., 2011), Petapilla Pinus (McNeil et al., 2010), Naja Pinus 669 (Domínguez-Vázquez and Islebe, 2008), Ocotalito Sr (Díaz et al., 2017), Aljojuca δ^{18} O (Bhattacharya 670 et al., 2015), Cueva del Diablo δ¹⁸O (Bernal et al., 2011), Juxtlahuaca δ¹⁸O (Lachniet et al., 2015, 671 2017), and Juanacatlan Ti -15 point running mean (Jones et al., 2015). 672 Figure A3: Age-distance model for beach ridge transect B (after Nooren et al., 2017b). 673 674 675 Figure A4: Summarized proxy record of Lake Tuspan sediment core C. The 1-4 cm thick dark 676 palaeoflood-layers contrast with the predominantly light coloured calcareous deposits, and are 677 characterized by elevated detrital input, resulting in elevated concentrations of Si (cps = counts per 678 second), amorphous silica (% of dry weight), and charred plant fragments (number of particles/g dw). 679 Only the relative abundance of 'key' diatom species are shown here and the small and often dominant Denticula elegans and Nitzschia amphibia species were excluded from the diatom sum. The first 680 681 Principal Component axis (PC-1) is interpreted as a lake water salinity indicator, with low values 682 corresponding to high salinity waters, reflecting relatively dry conditions. Notice abrupt change around 683 1000 BCE. 684 685 Figure A5: Diatom record for lake Tuspan core C. Diatom concentration (*1000 valves/g dw) were 686 determined on 37 selected 1-cm samples and diatom percentages (only the 'key species' are shown 687 here) were determined on the 123 subsamples at 4-12 cm contiguous intervals. The small and often 688 dominant Denticula elegans and Nitzschia amphibia species were excluded from the diatom sum. 689 690 Figure A6: Detailed diatom record around one of the larger flood event ~1200 BCE 691 692 Figure A7: Age-depth model for Tuspan core C. The age-depth model is based on a lineair 693 interpolation between calibrated ages of radiocarbon dated terrestrial macroremains from core A (Galop et al., 2004) and core C (Fleury et al., 2014). The model is most reliable for ages between 694 ~2500 BCE and 1000 CE. 695 696 Figure A8: Wavelet Transform Coherence (WTC) analysis between the beach ridge record and the 697 698 Macal Chasm δ^{18} O record (Akers et al., 2016). The 5% significance level against red noise is shown as 699 a thick contour. Arrows indicate phase difference, with in-phase relationship between records if arrows 700 point to the right. 701 702 Figure A9: Mean annual discharge of the Usumacinta river at Boca del Cerro (Banco Nacional de 703 Datos de Aguas Superficiales, consulted in January 2017) compared with the total solar irradiance 704 (TSI). The TSI is comprised of the reconstruction from 1700-2004 (Krivovo at al., 2007), concatenated 705 with observations from the Total Irradiance Monitor (TIM) on NASA's Solar Radiation and Climate 706 Experiment (SORCE) from 2005-2011 (Kopp and Lean, 2011). 4.56 watts are added to the TIM 707 measurements as previous reconstructions were calibrated against less accurate measuring equipment, 708 compared with the TIM instrument, which led to an overestimation of TSI. 709 710 Figure A10: Updated age-depth model for Cariaco core 1002D. Original model (Haug et al., 2001) has 711 been based on a lineair interpolation of calibrated ages. We applied a 4th order polynomal fit through 712 modelled ages calculated with a P_sequence model (Oxcal 4.2) (Bronk Ramsey, 2009, 2016): 713 k = 10, Marine13 calibration curve, delta $R = 15 \pm 50$, one outlier: NSRL-13050. 714

715





Fig. 1

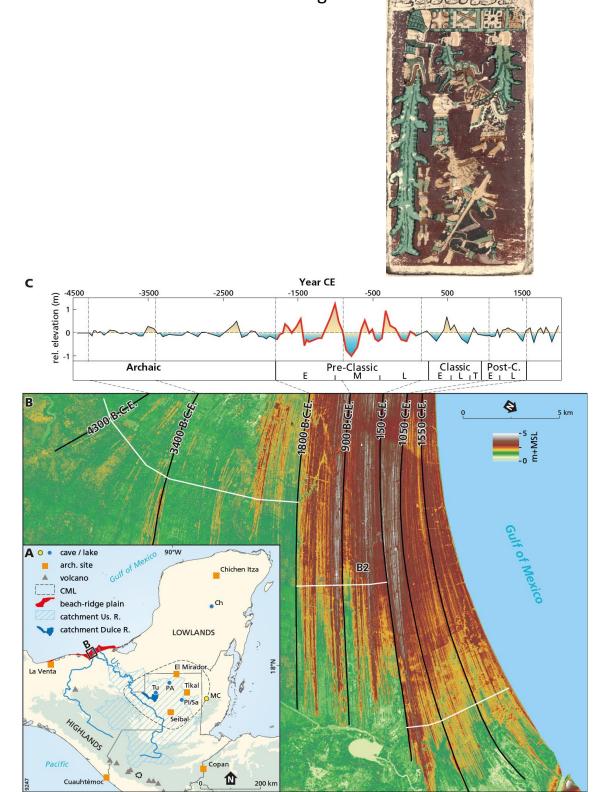


Fig. 2





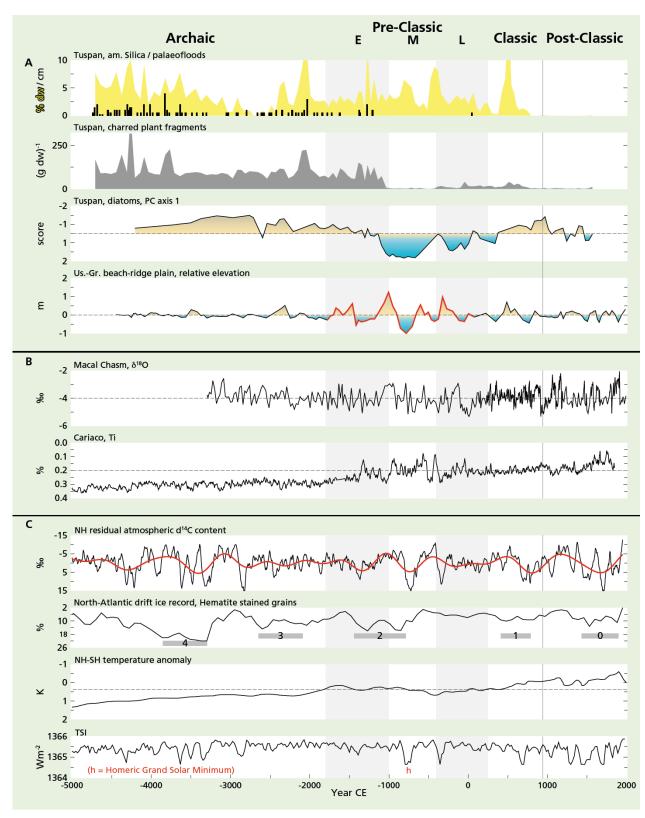
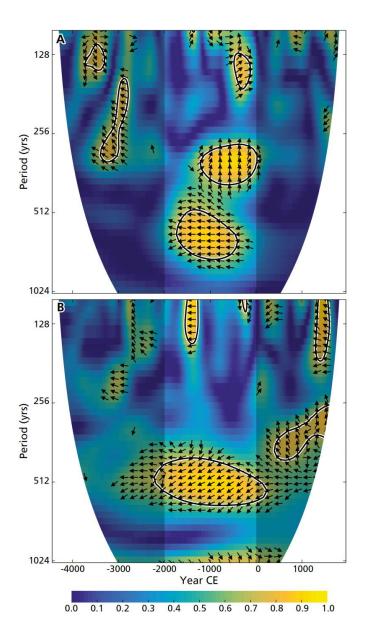


Fig. 3

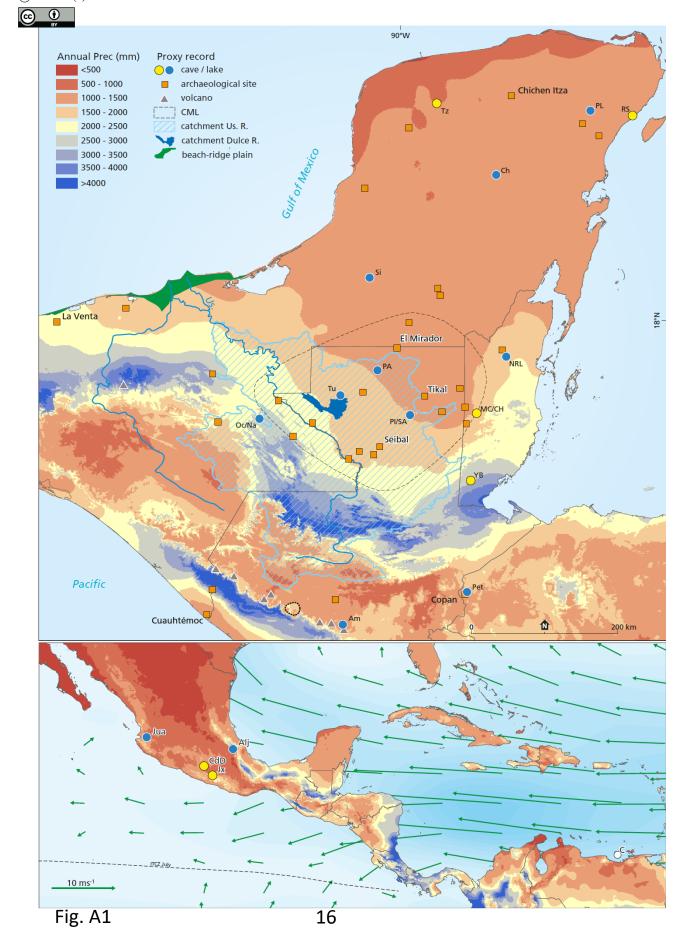
















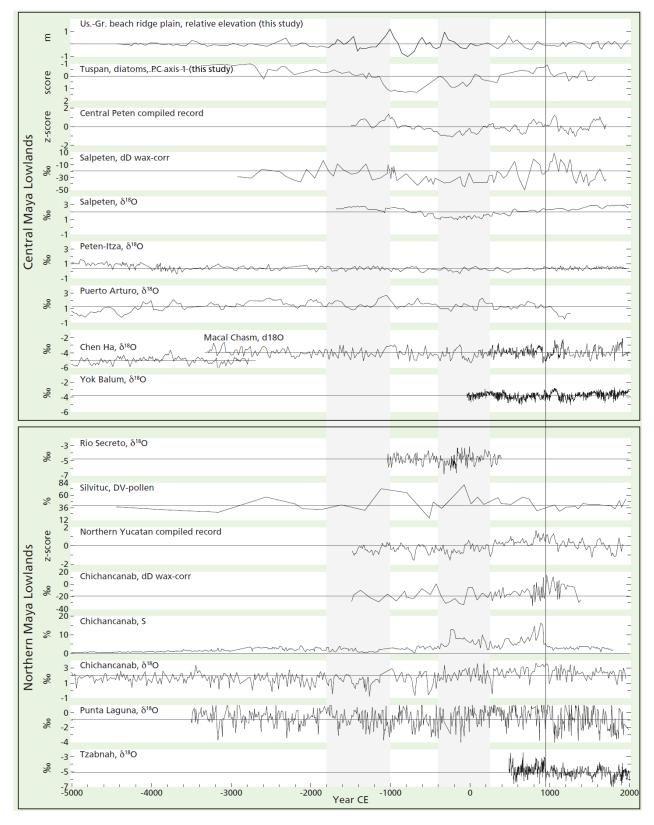


Fig. A2a





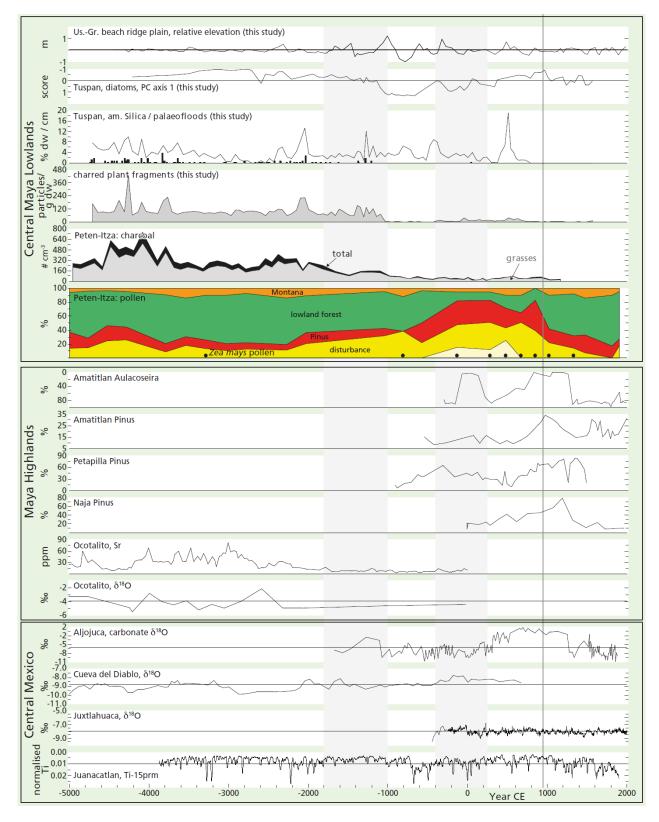


Fig. A2b





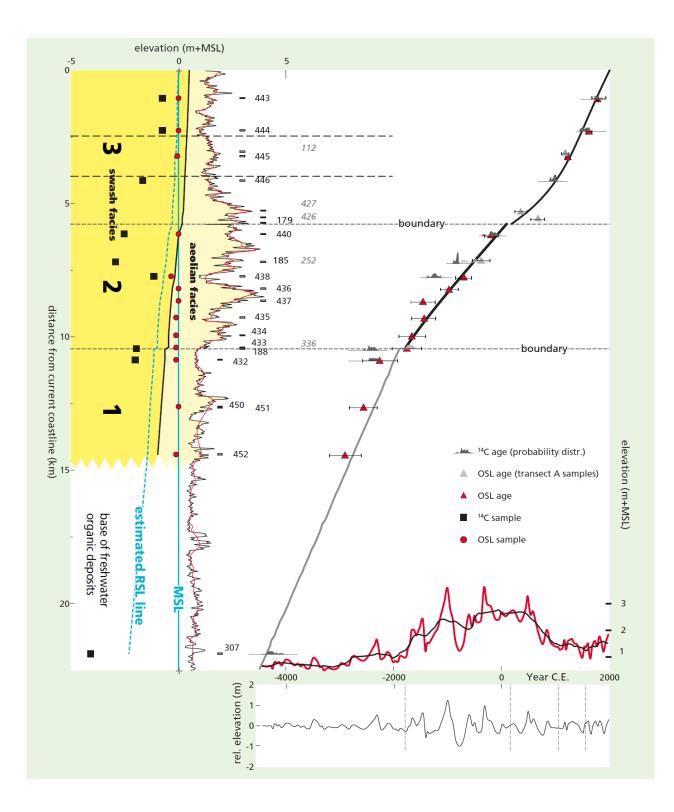
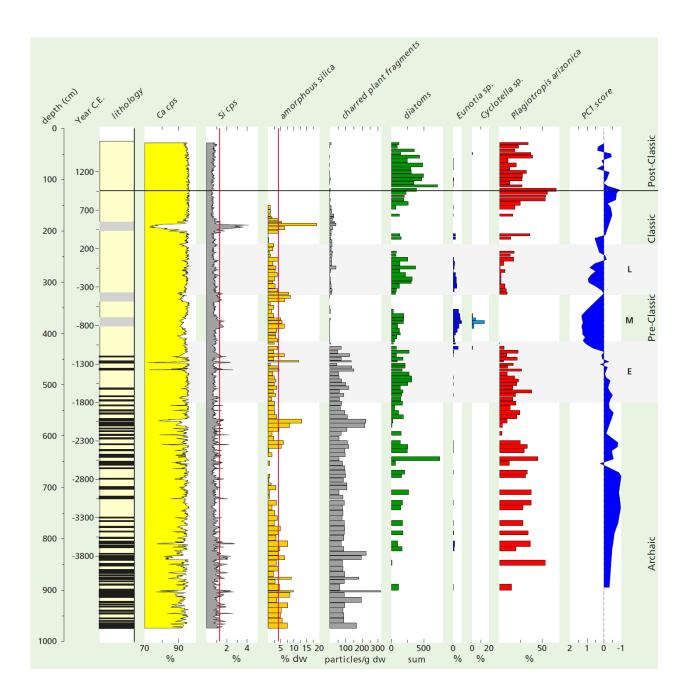


Fig. A3

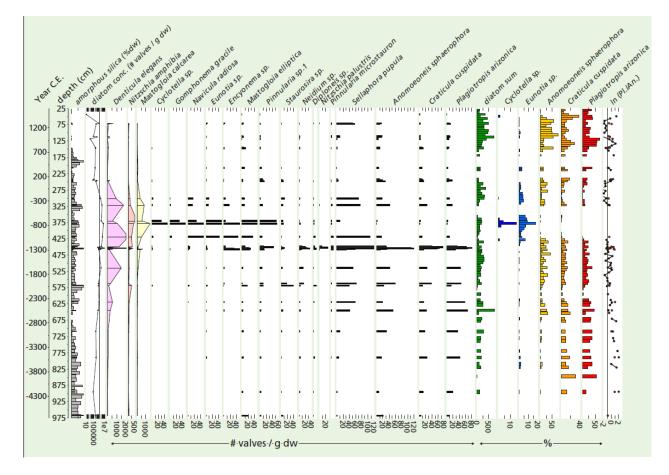













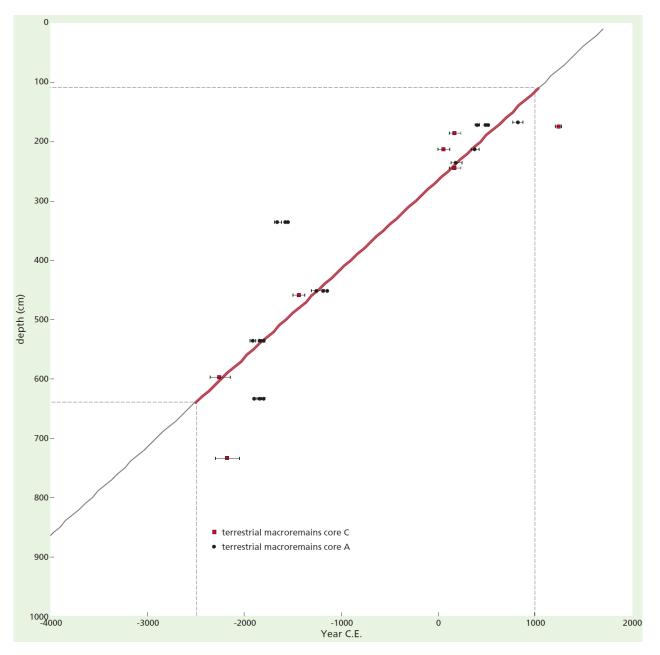








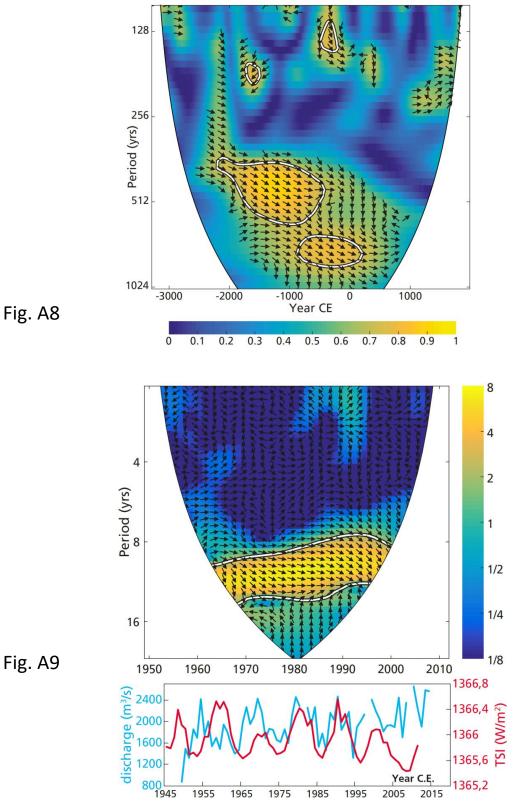


















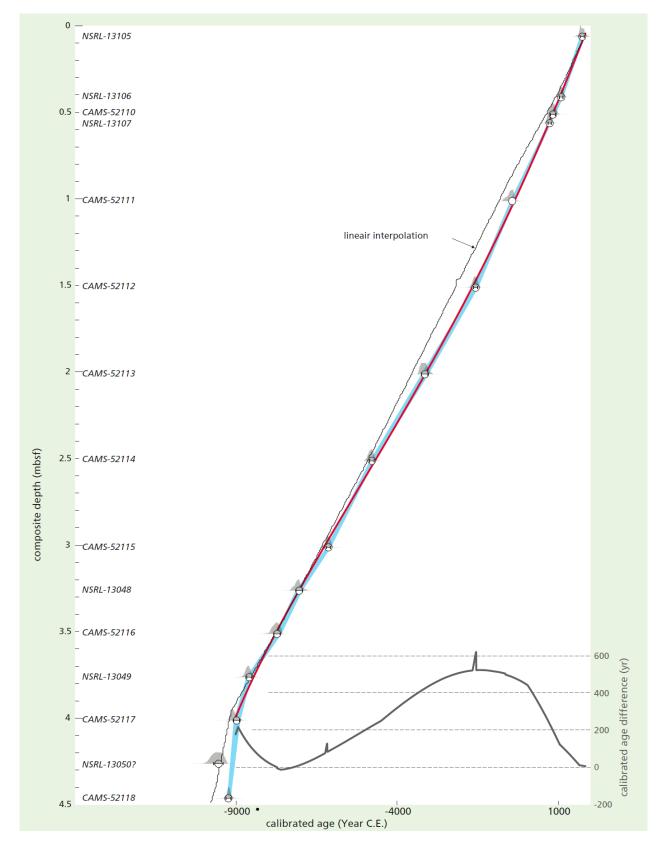


Fig. A10