

## Latin American Borders on the Lookout: Recreating borders through art in the Mercosul

Anne-Laure Amilhat Szary

## ▶ To cite this version:

Anne-Laure Amilhat Szary. Latin American Borders on the Lookout: Recreating borders through art in the Mercosul. Reece Jones & Corey Jonhson. Placing the Border in Everyday Life, Ashgate, pp.346-378, 2014, Border Regions Series, 978-1-4724-2455-6. halshs-01002993

## HAL Id: halshs-01002993 https://shs.hal.science/halshs-01002993

Submitted on 8 Jun 2014

**HAL** is a multi-disciplinary open access archive for the deposit and dissemination of scientific research documents, whether they are published or not. The documents may come from teaching and research institutions in France or abroad, or from public or private research centers.

L'archive ouverte pluridisciplinaire **HAL**, est destinée au dépôt et à la diffusion de documents scientifiques de niveau recherche, publiés ou non, émanant des établissements d'enseignement et de recherche français ou étrangers, des laboratoires publics ou privés.

## PLACING THE BORDER IN EVERYDAY LIFE



9781472424549.indb 1 2/3/2014 12:27:21 PM



9781472424549.indb 2 2/3/2014 12:27:21 PM

# Placing the Border in Everyday Life

## Edited by

## REECE JONES University of Hawai'i at Manoa, USA

COREY JOHNSON University of North Carolina at Greensboro, USA

## **ASHGATE**

9781472424549.indb 3 2/3/2014 12:27:21 PM

#### © Reece Jones and Corey Johnson 2014

All rights reserved. No part of this publication may be reproduced, stored in a retrieval system or transmitted in any form or by any means, electronic, mechanical, photocopying, recording or otherwise without the prior permission of the publisher.

Reece Jones and Corey Johnson have asserted their right under the Copyright, Designs and Patents Act, 1988, to be identified as the editors of this work.

Published by Ashgate Publishing Limited Wey Court East Union Road Farnham Surrey, GU9 7PT England

Ashgate Publishing Company 110 Cherry Street Suite 3-1 Burlington, VT 05401-3818 USA

www.ashgate.com

### British Library Cataloguing in Publication Data

A catalogue record for this book is available from the British Library

The Library of Congress has cataloged the printed edition as follows:

TO FOLLOW

ISBN ISBN ISBN



Printed in the United Kingdom by Henry Ling Limited, at the Dorset Press, Dorchester, DT1 1HD

9781472424549.indb 4 2/3/2014 12:27:22 PM

1		1
2		2
3	Contents	3
4		4
5		5
6		6
7		7
	List of Figures	vii 8
	List of Tables	ix 9
	Notes on Contributors	<i>xi</i> 10
	Acknowledgements	xv 11
12	4 W 1 1 D 1 0	12
13		1 13
14	Corey Johnson and Reece Jones	14
15	CECTION LEHEODIZING THE DODDED IN EVEDVO AVI HE	15
	SECTION I THEORIZING THE BORDER IN EVERYDAY LIFE	16 17
17 18	2 The Vernesylarization of Dordons	
18		15 18 19
	f	20
20 21		21
22	Policing Borders, Policing Bodies: The Territorial and Biopolitical Roots of US Immigration Control	33 22
23	Mathew Coleman and Angela Stuesse	23
24	Munew Coleman and Angela Staesse	24
	SECTION II BORDER WORK BY NON-STATE ACTORS	25
26		26
27		27
28		28
29	Contaminated Shellfish, and Transboundary Governance	67 29
30		30
31		31
32	5 A Basis for Bordering: Land, Migration, and Inter-Tohono	32
33	O'odham Distinction Along the US–Mexico Line	91 33
34	Kenneth D. Madsen	34
35		35
36	Whose Border? Border Talk and Discursive Governance	36
37	of the Salween River-Border	115 37
38	Vanessa Lamb	38
39		39
40	7 Crossing Lines, Crossed by Lines: Everyday Practices and	40
41	Local Border Traffic in Schengen Regulated Borderlands	135 41
42	Judith Miggelbrink	42
43		43
44		44

9781472424549.indb 5 2/3/2014 12:27:22 PM

1	SECT	ION III BORDER WORK BY NON-STATE ACTORS		1
2		AWAY FROM THE BORDER		2
3				3
4	8	Symbolic Bordering and the Securitization of Identity Markers		4
5		in Nigeria's Ethno-Religiously Segregated City of Jos	165	5
6		Yakubu Joseph and Rainer Rothfuss		6
7		Talling it observes and Talling Thoughts		7
8	9	Border Wars: Narratives and Images of the US-Mexico		8
9		Border on TV	183	9
10		Reece Jones	105	10
11		Tiecee voiles		11
	10	Latin American Borders on the Lookout:		12
13	10	Recreating Borders through Art in the Mercosul	203	
14		Anne-Laure Amilhat Szary	203	14
15		Anne-Edure Amundi Szary		15
	11	"No Place Like Home": Boundary Traffic through		16
17	11	the Prison Gate	225	
18		Jennifer Turner	223	18
		Jenniger Turner		
19	12	Conclusion	249	19
	12		249	
21		Corey Johnson		21
22	T 1		255	22
	Index		255	
24				24
25				25
26				26
27				27
28				28
29				29
30				30
31				31
32				32
33				33
34				34
35				35
36				36
37				37
38				38
39				39
40				40
41				41
12				42
13				43
14				44

9781472424549.indb 6 2/3/2014 12:27:22 PM

1 2	7.1		1
3	List of Figures		3
4	Č		4
5			5
6			6
7			7
8 4.1	Map of Boundary Bay Basin, British Columbia (Canada) and		8
9	Washington (United States)	68	9
10			10
11 5.1	Traditional and present-day Tohono O'odham territory	95	11
12			12
13 6.1	Map of the Salween River-border indicating location of		13
14	the proposed Hatgyi hydroelectric project and study site	116	
15			15
16 7.1	The Schengen area	138	
17			17
18 8.1	A church and school compound in Jos surrounded by		18
19	barriers to prevent bombers from getting close	174	
20			20
21 9.1	Map of US-Mexico border showing walled or fenced locations	187	
22			22
23 10.1	Marina Camargo, Tratado de Limites, overview of		23
24	the installation	214	
25 10.2	Marina Camargo, <i>Tratado de Limites</i> , 2011, atlas map		25
26	distributed to the visitors	216	
27 10.3	Marina Camargo, <i>Tratado de Limites</i> , 2011, detail of		27
28	the melting carved ice Mercosul borders	218	
29			29
30			30
31			31
32			32 22
33			33 34
34			35
35 36			36
36 37			30 37
38			38
39			39
40			39 40
40 41			40 41
42			+ 1 42
43			43
44			. o 44
•			

9781472424549.indb 7 2/3/2014 12:27:22 PM



9781472424549.indb 8 2/3/2014 12:27:22 PM

1			1
3		List of Tables	3
4			4
5			5
6 7			6
	4.1	Organizations and agencies currently or historically	8
9	4.1	represented at SWA	70 9
10		represented at 5 WA	10
	7.1	Steps of European integration, border policy and	11
12	7.1	local border traffic	145 12
13		Total Colder Maine	13
	11.1	Prison reception and discharge figures for England and Wales,	14
15		quarter ending September 2011	235 15
16			16
17			17
8			18
19			19
20			20
21			21
22			22
23			23
24			24
25			25
26			26
27			27
28			28
29			29
30			30
31			31
32			32 33
33 34			34
35			35
36			36
37			37
38			38
39			39
10			40
11			41
12			42
13			43
14			44

9781472424549.indb 9 2/3/2014 12:27:23 PM



9781472424549.indb 10 2/3/2014 12:27:23 PM

1		1
2		2
3	Notes on Contributors	3
4		4
5		5
6		6
7		7
	Anne-Laure Amilhat Szary (PhD University of Toulouse and Ecole Normale	
	Supérieure) is a professor at Université Joseph Fourier, Grenoble, France and a	
	researcher at the PACTE-CNRS unit. Her latest research concerns the interrelations	
	between art and culture, analyzed through various projects on artists' intervention	
	on borders and cultural production in and about contested places. She is the author	
	of "Après la frontière, avec les frontières: dynamiques transfrontalières en Europe,"	
	editions de l'Aube, La Tour d'Aigues, co-edited with MC. Fourny, as well as of	
	over 20 papers and other edited books and special issues of international journals.	
16	Mathew Colomon (DhD University of Colifornia Lee Angeles 2005) is Associate	16
	<b>Mathew Coleman</b> (PhD University of California, Los Angeles 2005) is Associate Professor of Geography at Ohio State University. He has research and teaching	
	interests in political and legal geography, with a special emphasis on biopolitics	
	and the politics of security. He has published in leading journals, such as <i>Antipode</i> ,	
	Political Geography, Annals of the Association of American Geographers,	
	Environment and Planning D: Society and Space, Geopolitics, and Law & Policy.	
23		23
	Anthony Cooper (PhD Royal Holloway, University of London 2012) teaches	
	in the department of Politics and International Relations at Royal Holloway	
	University of London. His research interests coalesce around the theoretical and	
27	multidisciplinary study of borders and processes of bordering. He has published in	27
28	leading journals on various aspects of border studies and associated subjects and	28
29	is currently writing a book-length research monograph titled "Rethinking Borders:	29
30	Globalization, Bordering, Connectivity," due to be published in 2014.	30
31		31
	Corey Johnson (PhD University of Oregon 2008) is Assistant Professor of	
	Geography at the University of North Carolina at Greensboro. His research interests	
	include borders, geopolitics of energy, and regional development policy, and his	
	regional specialty is Central and Eastern Europe. He has published in leading	
	journals such as The Annals of the Association of the American Geographers,	
	G. T. C. T.	37
38		38
	Reece Jones (PhD University of Wisconsin, Madison 2008) is Associate Professor	
	and Chair of Graduate Studies in the Department of Geography at the University	
	of Hawai'i at Mānoa. His book "Border Walls: Security and the War on Terror in the United States, India and Igrael" wan the 2013 Julian Minghi Outstanding	
	in the United States, India and Israel" won the 2013 Julian Minghi Outstanding	
	Research Award from the Association of American Geographers. He has published research articles in the journals <i>Environment and Planning D: Society and Space</i> ,	
++	research articles in the journals Environment and Flamming D. Society and Space,	-++

9781472424549.indb 11 2/3/2014 12:27:23 PM

1 2 3	The Annals of the Association of American Geographers, Political Geography, and Transactions of the Institute of British Geographers.	1 2 3
4	Yakubu Joseph is a PhD candidate and Research Assistant at the University of	4
5	Tübingen (Germany) and Research Coordinator of the International Institute for	5
6	Religious Freedom (Bonn, Cape Town, Colombo). He holds a BSc in Sociology	
7	and Anthropology, an MSc in Sociology, and an MA in International Peace Studies.	
8	In his PhD dissertation, Yakubu Joseph focuses on the subject of ethno-religious	
	conflicts, decentralization, and the national unity conundrum in Nigeria.	9
10	common, accommunication, and the national antity container and in 1961ia.	10
	Vanessa Lamb is a doctoral candidate in the graduate program in Geography	
	at York University, Toronto. Vanessa's research focuses on issues of nature,	
	conservation, and competing claims over and for water/rivers, particularly in	
	the context of Southeast Asia. Prior to commencing her PhD at York University,	
	Vanessa completed her Masters at the University of Wisconsin-Madison and has	
	also worked for Towards Ecological Recovery and Regional Alliance (TERRA), a	
	Thai-based non-governmental organization.	17
18		18
19	Kenneth D. Madsen (PhD Arizona State University 2005) is an assistant professor	19
20	of Geography on the Newark campus of Ohio State University. His research focuses	20
21	on the US-Mexico border with a particular emphasis on indigenous perspectives,	21
22	border barrier structures, and tensions between interest groups at different scales.	22
23	He has published in American Indian Culture and Research Journal, Cultural	23
	Geographies, Geopolitics, Human Ecology, The Journal of Borderlands Studies,	24
25	and Territory, Politics, Governance.	25
26		26
	Judith Miggelbrink (PhD University of Leipzig) is head of the research group	
	"The production of space: state and society" at the Leibniz Institute for Regional	
	Geography in Leipzig, Germany. She has led and carried out several research	
	projects concerning the role of spatiality and territoriality in society. She is author	
	of many publications, including a recent co-authored piece in <i>International</i>	
	Journal of Sociology and Social Policy and Nomadic and Indigenous Spaces.	
	Productions and Cognitions (2013), co-edited with Joachim Otto Habeck, Peter	
	Koch, and Nuccio Mazzullo.	34
35	Emma S. Nauman (DhD Hainasita of Daitish Calumbia 2000) is a malitical	35
	Emma S. Norman (PhD University of British Columbia, 2009) is a political	
	and environmental geographer who has published widely in the areas of water governance, political ecology, and transboundary environmental justice. She	
	is currently an assistant professor of Geography at Michigan Technological	
	University with the Environmental and Energy Policy Program and Great Lakes	
	Research Center. Her recent books include: Waters without Borders? Canada, the	
	U.S. and Shared Waters co-edited with Alice Cohen and Karen Bakker (University	
	of Toronto Press 2013) and Governing Transboundary Waters: Canada, the	
44		44

9781472424549.indb 12 2/3/2014 12:27:23 PM

	<i>United States and Indigenous Communities</i> (Routledge: Earthscan series in Water Resource Management).	1
3	Resource Management).	3
	<b>Chris Perkins</b> (PhD in International Relations from Royal Holloway, University of	4
	London) is Lecturer in Japanese Studies at the University of Edinburgh. His research	5
	interests include discursive institutional approaches to borders, nationalism, and	6
	the sociology of contemporary Japan. Among his publications, he is co-author,	7
	with Anthony Cooper, of "Borders and status-functions: An institutional approach	8
9	to the study of borders" in European Journal of Social Theory (2012) and co-	ć
10	author, with Chris Rumford, of the recently published "The Politics of (Un)fixity	10
11	and the Vernacularisation of Borders" in Global Society (2013).	11
12		12
	Rainer Rothfuss is Professor of Human Geography and Chair of the Examination	13
	Board at the Institute of Geography of the University of Tübingen. He leads	14
	a research team dealing with the issues of ethno-religious conflicts and	15
	development from the perspective of political geography. Other fields of research	16
	include participative planning and electric mobility as elements of sustainable	17
	urban development.	18
19		19
	Chris Rumford is Professor of Political Sociology and Global Politics at Royal	
	Holloway, University of London. Among his publications is <i>Cosmopolitan Spaces:</i>	
	Europe, Globalization, Theory (Routledge 2008), which won the Gold Award in	
23 24	the Association of Borderland Studies' Past Presidents' Book Award 2010.	23
	Angela Stuesse (PhD University of Texas, Austin 2008) is Assistant Professor	
	of Anthropology at the University of South Florida. Her research and teaching	
	interests include neoliberal globalization, migration, race, human rights, and	
	methodologies of activist research. Her current work investigates the intensification	
	of immigrant policing in Atlanta, Georgia. She has published in the journals	
	American Anthropologist, City and Society, Latino Studies, Southern Spaces,	
	and Human Organization, among others. Her book manuscript, "Globalization	
	'Southern Style': Immigration, Race, and Work in the Rural US South," explores	
	how new Latino migration into Mississippi's poultry industry has impacted	
34	communities and prospects for worker organizing.	34
35		35
36	Jennifer Turner is a doctoral student at Aberystwyth University where her	36
	research focuses upon the emergence and transformation of the political-	
	cultural formations associated with the penal system in the twenty-first century;	
	concentrating more implicitly on the personal relationships that exist between	
	offenders on the inside and the communities on the outside. She has authored	
	papers for Aether: The Media Geography Journal, Area, Geography Compass,	
	and Space and Polity. She holds a BA in Geography and an MA in Space, Place	
	and Politics from Aberystwyth University.	43
44		44

9781472424549.indb 13 2/3/2014 12:27:23 PM



9781472424549.indb 14 2/3/2014 12:27:23 PM

1		1
2	A -11 - 1 +-	2
3	Acknowledgements	3
4		4
5		5
6		6
7		7
	Finishing an edited volume would be impossible without the assistance of dozens	
	of people. We also want to thank our editor at Ashgate, Katy Crossan, the Border	
	Regions Series editor Doris Wastl-Walter, and the rest of the Ashgate editorial	
	team for supporting the project and helping with the publication process. Jill	
12	Williams read and provided valuable comments on the introduction to the book.	
13	3 37 37	
	his work and putting up with his many trips to the field for research. He thanks	
	Mat Coleman, Joe Heyman, Corey Johnson, Joshua Kurz, and Joe Nevins for	
	reading and commenting on earlier drafts of the paper. Julius Paolo created the	
	map. Chapter 10 was originally published in the journal ACME: An International	17
	, , , , , , , , , , , , , , , , , , , ,	18
19		
	and Prof. Ulrich Ermann for valuable assistance in Bulgaria. He also gratefully	
	acknowledges Candace Bernard and Robert Glickman for providing a dean's	
	professorship that enabled him to work on this project during the 2012–13	
		23
24		
	families, and elected officials who shared their experiences and insights with him	
	over the past decade. Their welcoming and ongoing support contributed to a more	
	complete understanding of bordering processes in southern Arizona and northern	
	Sonora. Special thanks is extended to Vivian Halton-Hedrington for providing	
	P	29
30		
	from the National Science Foundation and the University of South Florida Office	
	of Research and Innovation. Graduate students Nolan Kline (USF) and Austin	
		33
34		
	of Tübingen to their Working Group on Human Geography, which has made it	
	possible to undertake the field work and obtain relevant literature for this study.	
	They are also thankful to many respondents and key informants in Jos during	
	the field work for their cooperation and the invaluable insights gained from them	
	about the phenomena explored. They salute the courage and desire of men and	
	women of goodwill who are trying to build bridges of understanding and hold hands across the conflict divide.	41
+ 1 42	Anne-Laure Amilhat Szary would like to thank her friend Professor Adrian	
	Dorfman, distinguished Brazilian border geographer, who helped her a lot, first	
+3 44		44
7-7		7-7

9781472424549.indb 15 2/3/2014 12:27:24 PM

1 with the documentation of this text, then with her critical eye on it. It is dedicated 1

2	to Maira and Elflay. Research was undertaken with the funding of the FP7	2
3	EUBORDERSCAPES project (FP7-SSH-2011-1, 290775).	3
4	1 3 ( , , , , , , , , , , , , , , , , , ,	4
5		5
6		6
7		7
8		8
9		9
10		10
11		11
12		12
13		13
14		14
15		15
16		16
17		17
18		18
19		19
20		20
21		21
22		22
23		23
24		24
25		25
26		26
27		27
28		28
29		29
30		30
31		31
32		32 33
33 34		34
35		35
36		36
37		37
38		38
39		39
40		40
41		41
42		42
43		43
44		44

9781472424549.indb 16 2/3/2014 12:27:24 PM

1	Chapter 1	1
2	Wilsons in the Develop	2
3		3
4		4
5	, and the second	5
6		6
7		7 8
8 9		9
	The busiest land crossing into the European Union is at a remote place called	_
	Kapitan Andreevo, near the tripoint where Bulgaria, Turkey, and Greece meet. It is	
	a typical hectic border crossing scene, a place where dozens of trucks and a steady	
	lineup of cars and people on foot back up on either side of the border. The trucks,	
	loaded with Turkish tomatoes and consumer goods, and cars full of tourists and	
	migrants, await the mundane, technocratic processing so familiar to contemporary	
	border crossers.	16
17	The region around Kapitan Andreevo is a good place to study the past and	17
18	present of borders. At 100-years-old, this border is young by European standards,	18
	but makes up for its relative youth in its prominent position in the annals of	
	regional and national folklore. Unnoticed by most border crossers is a statue of	
	Captain Andreev—the namesake for the crossing—who was killed during the	
	First Balkan War (1912–13) and through his martyrdom helped to secure a victory	
	for Bulgaria over the mighty Ottoman Empire. Nearby towns and villages embody	
	Billig's (Billig 1995) "banal nationalism" with public art celebrating border guards' service to the nation. In a 1980 census, one county had 13 stone statues	
		26 26
27		
	world elevate the bravery of those who protect the Motherland from unwanted	
	incursions, which keeps the home pure and protects the sanctity of sovereign	
	borders between states. Romanticized statues of armed border guards, often	
31	accompanied by a canine companion, dot the borderscapes in many parts of the	31
32	world, and serve as reminders of the vaunted place in national mythologizing	32
33		33
34		
	took their toll on this mythology—the heroes became not the lone sentry with his	
	trusty dog, but the illicit border crossers themselves. The memory of these heroes	
	is enshrined in countless indelible black and white photographs of escapees as	
	they sought freedom on the other side of <i>die Todesstreife</i> (the death strip). All too often, of course, their treks ended in tragedy at the hands of border guards, who	
	were not perceived as protectors of the Motherland, but instead symbolized in the	
	public consciousness the cruelty of restricted human movement. The Berlin Wall	
	came to symbolize the violence and exclusion of the East German state and the	
		43
44		44

9781472424549.indb 1 2/3/2014 12:27:24 PM

28

These anecdotes of historical bordering, in spite of their key differences, share 2 two things in common. First, in each case the geographical location of the border was explicit. The border was materially marked and cartographically mapped. It 4 was patrolled by agents of the state who sought to control or prevent movement 5 across the line, and those agents' jurisdictions typically were limited to the zone 6 immediately adjacent to the border. The human experience with borders coincided with an encounter with the borderline itself, or the "razor's edge," across which 8 travel was difficult but the promise of unimpeded movement once on the other side an ample reward (Schofield and Blake 2002, Cox 2008). Second, for the 9 10 vast majority of people the experience was atypical; border crossing was an 10 11 exceptional, not an everyday, experience. Humans were less mobile over long 11 12 distances than they are today, a fact that globalization has changed for a substantial 12 13 percentage of the world's population. The state viewed the political border as the 13 14 key site to protect its sovereignty and thus the primary place where entry and 14 15 egress was controlled. 16

State borders were never as strictly patrolled as these romanticized stories 16 17 suggest. In many places borders were only firmly under the control of the state at 17 18 the crossing points and the vast stretches between them were unguarded or lightly 18 patrolled. The US-Mexico border, for example, was established in 1848 but the 19 20 Border Patrol was not created until 1924 (Hernández 2010). Even then it was a 20 small and underfunded force tasked with patrolling a 1969-mile border through 21 22 rough, arid terrain. As late as 1990, the US-Mexico border did not have any 22 fencing and the Border Patrol had just over 3,000 agents (Jones 2012). In 2013, 23 24 there are over 21,000 agents and 670 miles of fence. Despite the mythologizing 24 of a past golden era of borders, it is nevertheless true that in previous eras the vast 25 26 majority of border work happened at the borderline and was carried out by the 26 27 officers of the state. 27

Contrast these historical experiences of the border with a third anecdote from 28 29 November 2011 in the United States. In the town of Vance, Alabama, a traffic cop 29 made a routine stop because the license plate on a vehicle was not visible. The 30 vehicle was driven by Detlev Hager, a German Mercedes-Benz executive visiting 31 32 a factory in the town. In addition to checking the vehicle's license plate, the officer 32 33 was also obligated to check the immigration status of the driver who had a foreign 33 accent. Hager did not have his passport with him and was arrested and taken to jail 34 on an immigration violation. A few weeks later a Japanese Honda executive was 35 similarly arrested at a temporary police checkpoint in Alabama. 36

37 These stories about the auto executives made the news because the detained 37 38 individuals were part of the supposedly borderless world of global commerce, 38 39 but their experiences demonstrate a substantive shift in who does border work 39 40 and where they do it. Whereas encounters with an international border were once 40 exceedingly rare, today they are for many a daily occurrence, and increasingly 41 42 not at the actual borderline. Contemporary borders, and by consequence the study 42 43 of them, are decentered; the act of bordering happens far away from the border 43 44 itself, as well as beyond the traditional realm of securing territory from unwanted 44

9781472424549 indb 2 2/3/2014 12:27:25 PM

2

3

4 5

6 7

8

9

17 18

19

20

21

1 incursions. In addition, more actors are called upon—or see it as their calling—to 2 be the agents of the state in making the border. Indeed, the Alabama law and 3 traffic checkpoints are specifically designed to identify and detain undocumented 4 Latino workers in the state. The border checkpoint, in essence, briefly materializes 5 thousands of miles from the actual line on a road in rural Alabama and is manned 6 not by a federal agent but a local police officer. The border does appear to be 7 everywhere (Balibar 2004).

However, the contributions to this book demonstrate that Balibar's assertion 9 is only half right. There is no doubt that border work is now done at many new 10 sites and by many new people but the fact that the arrest of the auto executives 11 was newsworthy also demonstrates that these new borders are not designed to 12 ensnare everyone, everywhere. Instead, the arrests were remarkable specifically 12 13 because there is an assumption that there should not be a border for these wealthy 13 14 executives. The implication is that there indeed is, and should be, a border in 14 15 Alabama for poor undocumented workers. In this volume, we delineate precisely 15 16 where these new borders are implemented, who is doing the new border work, and 16

17 who specifically they are meant to locate.

18 19

21

## 20 The Everyday of Bordering: Conceptual and Theoretical Background

22 This book delves into the more recent geographies of border work, and it suggests 22 23 that the previous reality of bordering—although it was never as tidy as it was 23 24 represented or remembered—has nevertheless been both geographically displaced 24 25 and partially supplanted by a new, more variegated reality. For every dramatic, hair- 25 26 raising scramble across a wall or fence, there are multiple, mundane encounters with 26 27 the border and its agents. Contemporary border work is technocratic, bureaucratic, 27 28 and political—anything but romantic (though still sometimes romanticized). 28 29 Border work is directed not only at transgressions of borders in the narrow sense 29 30 of preventing a human from violating territorial sovereignty by crossing a line 30 31 at the margins of a state's sovereignty, but also at border crossing by particular 31 32 undesirable categories of goods and services, specific types of information, certain 32 33 classes of humans, and nature. Yet even if the actual site of the border is less in 33 34 focus than it was in pre-war Bulgaria or 1960s Berlin, for most people borders 34 35 have become a more, not less, prominent feature of everyday life. This is true not 35 36 only for the labor migrant or refugee, but also for the tourist, prisoner, protester, or 36 37 auto executive on the way to a factory. For border scholars, this presents a host of 37 38 new methodological and conceptual challenges: not only where do we go to find 38 39 the border at work, but how does the concept maintain any sense of coherence 39 40 once it is decentered.

41 This book offers some insights on these questions, but we acknowledge 41 42 that much border work is still done by agents of the state at the border. Fences, 42 43 walls, and even the lonely stone marker on an otherwise featureless landscape 43 44 continue to serve their function in demarcating sovereign states' territorial limits 44

9781472424549 indb 3 2/3/2014 12:27:25 PM

1 and impeding free movements, but globalization and other structural changes 2 altered the dynamic in notable ways (Johnson 2009, Newman 2001). Since the end of the cold war, the dominant way of conceptualizing borders has been as a dialectical relationship between the breaking down of borders and their increasing permeability on the one hand, and the maintenance and even fortification of 6 borders on the other (Jones 2009, Newman 2006). Initially, the end of the cold war and emergence of the process of globalization were thought to be creating an increasingly borderless world where the dominance of liberal democracies and advances in transportation and communication technologies would connect distant 9 places economically, culturally, and politically (Fukuyama 1992). The fall of the 10 11 Berlin Wall, the removal of border checkpoints within the EU, and the creation 11 12 of regional trade zones such as NAFTA all appeared to herald the possibility of a 12 borderless world (Ohmae 1995, 1990). 13 13 Many other scholars disputed the claim of a borderless world by demonstrating 14 14 15 that globalization was producing uneven boundary effects in which some 15 movements were facilitated while others were restricted (Newman 1999, Ó Tuathail 16 17 2000, Sparke 2006). These seemingly opposing processes are in fact intricately 17 18 interrelated: Some borders are opened to the movement of goods, capital, and 18 certain desirable classes of humans while other boundaries are erected specifically 19 20 to restrict undesirable classes of humans ("illegal immigrants," terrorists, etc.) 20 (Geddes 2003, Häkli 2007, Mountz 2004). Much like other changes brought 21 22 about by globalization, the shifting nature of political borders have both global 22 as well as local significance. It is no coincidence, for example, that the European 23 24 Commission calls their action plan on protecting its borders a "Global Approach to 24 25 Migration: Priority Actions in Africa and the Mediterranean." The US Homeland 25 26 Security strategy, meanwhile, advocates an extraterritorial approach to border 26 security by "pushing borders out" beyond US sovereign territory (Hobbing 27 and Koslowski 2009). Other scholars have also identified an inward gaze as 28 boundary work that reinforces the border—from creating identity documents to 29 raids to arrest undocumented immigrants—increasingly occurs away from the 30 border itself within a sovereign state's territory (Amoore 2006, Appadurai 2006, 31 32 Coleman 2005, 2009). 33 In the past 10 years the stigma associated with fortifying political borders 33 disappeared and at least 23 security barriers were initiated or expanded worldwide, 34 35 or more than double the number that were built during the entire Cold War (Hassner 35 and Wittenberg 2009, Jones 2012). These include well-known projects in the 36 United States (Nevins 2010) and Israel (Weizman 2007) but also in countries as 37 diverse as Botswana, Thailand, Saudi Arabia, and Uzbekistan. Many more borders 38 39 were hardened through the deployment of new security practices from increased 39 40 patrols to new surveillance systems. In 2013, we estimate approximately 20,000 km 40 41 (12,400 miles) of the world's borders are now marked with walls or barriers 41 42 (Foucher 2007). An additional 18,000 km are "hardened" but unfenced boundaries 42 43 (Rosière and Jones 2012). Contrary to expectations at the end of the Cold War, 43

9781472424549.indb 4 2/3/2014 12:27:25 PM

44 the current era of globalization has resulted in the most intensive and extensive 44

2

3 4

5

6 7

8 9

19

20

21

2 the process of globalization is accompanied by the rise of governance strategies, 3 which are designed to cope with the risks inherent to the increasing mobility of 4 humans and goods by patrolling beyond and within the territorial boundaries of 5 the state (cf. Beck 1999).

1 period of bordering in the history of the world. These examples demonstrate that

While border security at the line is an important aspect of the everyday of 7 bordering, we argue that sovereign bordering must be understood in a much 8 broader context. The geographies of borders are more expansive, and as a result 9 the conceptual tools we use to understand them must be expanded. This book, 10 therefore, builds on recent work in geography and allied disciplines that has 11 examined realignments in the relationship between concepts of territory, borders, 12 and sovereignty (Brown 2010, Elden 2010) and on governmentality and security 13 (Walters 2006, Bigo 2011). With the immigration reform debate in the US still 13 14 unresolved and comparable discussions occurring in countries across the globe, 15 border security is a topic of pressing concern in policy and academic communities 15 16 alike. At the heart of these discussions is not only a debate about whether strategies 16 17 by states to restrict access to its territory through barriers and expanded security 17 18 practices are effective, but also ethical and philosophical questions about how, 19 where, why, and by whom it is being done.

20 21

23

#### 22 Non-traditional Actors and Locations for Border Work

22 23

24 The book makes three central arguments. The first is to identify the rescaling and 24 25 expansion of border enforcement away from a top-down model of agents at border 25 26 lines to border work by multiple local actors within the state's territory. "The 26 27 implosion of border enforcement," as Mat Coleman and Angela Stuesse term it 27 28 in their contribution to this volume, makes it clear that, not only are many non-28 29 state actors involved in the process of defining the boundaries of the group, but in 29 30 many countries the work of patrolling the border often happens at sites away from 30 31 the line. This process is evident in the post-9/11 refrain of "if you see something, 31 32 say something," which deputizes every citizen to be the eyes and ears of the state 32 33 (Vaughan-Williams 2008). More formally, in the US, the federal government is 33 34 training local police officials in immigration enforcement which gives them the 34 35 authority to inquire about immigration status and check documents. Previously this 35 36 was solely the duty of the federal government but these new "secure communities" 37 agreements move this authority to other non-federal actors at a variety of scales. 37 38 This volume will analyze how and why sovereign states are expanding the power to 38 39 enforce immigration laws to local law enforcement officials and the consequences 39 40 this has for the lives of people within state territory. 40

41 In addition to the expansion of state border enforcement practices to interior 41 42 locations, there is a growing number of state, quasi-state, and non-state actors doing 42 43 the work of border making and enforcement at a range of locations that were not 43 44 previously associated with the border. We theorize a shift away from the state itself 44

9781472424549 indb 5 2/3/2014 12:27:25 PM

1 to the position that a range of non-traditional actors have an interest in making 2 borders and enforcing restrictions on movement both at the border and within the territory of the state (Parker and Vaughan-Williams 2009). The underlying argument is that borders are not just lines on the ground, but rather that they form 4 5 an important part of our political imaginary that is predicated on an idea that a 6 territory exists, that states inhabit it, and that people are bounded by it. As such, 7 these borders in our minds are a fiction that shapes our conception of the world, our place in it, and our relationship to other humans (Castells 2010). In so doing, this 9 fiction becomes a very powerful fact for the large numbers of people who encounter 10 borders in their multiple locations in their daily lives. At the core of this book is the 10 contested and often contradictory relationship between the narratives and practices 11 12 of bordering the nation-state—the creation of inside and outside—on the one hand, 12 and the real-life physical encounters with bordering practices on the other. 13 13 When the border is seen this way, as not simply a state artifact but a potent 14 14 15 symbol that is firmly in the hands of individuals and organizations engaged in group 15 making, it opens up a whole new range of actors who do border work every day for 16 a variety of purposes (Walters 2006). These non-traditional border workers often 17 18 have divergent goals that result in what Anthony Cooper, Chris Perkins, and Chris 18 Rumford call, in a contribution to this volume, "the vernacularization of borders." 19 Examples of this type of border work abound: right-wing organizations that want 20 to protect a particular version of the cultural identity of the state; corporations 21 22 involved in funding border security that rely on a narrative of insecurity and threat; 22 and, in the US, state level legislation such as Arizona's SB 1070 or Alabama's 23 24 HB 56 that complicate the lives of undocumented workers and result in a much 24 25 broader definition of who does not belong. In the case of both pieces of anti- 25 immigration legislation, one individual—a law professor, consultant, and later the 26 Secretary of State of Kansas named Kris Kobach—played a central role in drafting 27 28 the laws, himself becoming a border worker from his home in Kansas, as far from 28 29 the US border as one can be. Other acts of everyday bordering are evident in the 29 controversies over the construction of mosques in the US both near the World Trade 30 Center site in New York, but also in places like rural Tennessee where the site of 31 a proposed Islamic community center was protested and repeatedly vandalized, 32 or in "price tag attacks" by Jewish settlers directed at Muslim citizens in Israel. 33 Border work by non-traditional actors has multiple dimensions and functions and 34 is carried out by different people in particular moments. What these instances 35 36 share is a notion of insecurity in daily life that is projected onto the border. 36 37 The third contribution of this volume is to consider the concomitant devolution 37 of border work to local officials and citizens and the everyday reimagining of 38 the border in social practices through a critical geographic perspective that draws 39 on qualitative and ethnographic field work. These empirical chapters ground the 40 theoretical insights of border work done at multiple sites and scales by multiple 41 42 actors in an analysis that identifies who these individuals are but also why they are 42 engaging in this border work. These chapters range from investigations of how 43

9781472424549.indb 6 2/3/2014 12:27:25 PM

44 producers of television shows create a version of the reality on the US-Mexico 44

1 border to Native American resource management practices to border work by local 2 village councils along the Thai-Burma border. The diverse field sites in Africa, 2 3 Asia, Europe, and North and South America demonstrate the range of locations 3 4 4 and diversity of individuals engaging in contemporary border work. Informed by 5 5 the rich output of border and border-related research during the past decade, this 6 6 volume is an important guidepost to understand the rationale for examining the 7 7 everyday politics of the border. 8 8 9 9 10 Conclusion: The New Face of Border Work 10 11 11 12 In the villages near Kapitan Andreevo, locals barely take notice of the border 12 13 traffic, even the occasional illicit border crosser from Afghanistan or North Africa 13 14 who has chosen this route to find a better life in Europe. In Berlin, meanwhile, the 14 15 memory of the serious and lethal border work of the East German border guards 15 16 has been reduced in some places to Disney-like kitsch. Nostalgia-seeking tourists, 16 17 who have arrived in Berlin after breezing across Europe's Schengenland scarcely 17 18 noticing borders between states, pause briefly to pose for photos with border 18 19 19 guards dressed in authentic costume at Checkpoint Charlie. 20 Both Kapitan Andreevo and the former Berlin Wall symbolize the modern, 20 21 sovereign state "container space" of the post-seventeenth century, which was a 21 22 departure from prior forms of state bordering practices that were often overlapping 22 23 and discontinuous. The idea of the state as a container and the border as a line 23 24 on the map clarified belonging, compelled loyalties in all aspects of quotidian 24 25 life, and shaped economic, cultural, and political interactions (Tilly 1990, 25 26 Rokkan 1974). Much of the existing academic work on borders, in our view, has 26 27 tended to analyze border securitization by accepting the core tenets of exclusive 27 28 sovereign territory in the modern state system. In much of this work sovereignty 28 29 serves, in John Agnew's words, more as "a background assumption than as a 29 30 central theme of analysis" (Agnew 2009: 26). By showing how and in what forms 30 31 border security discourses reflect and inform practice in border spaces themselves, 31 32 and by tracing the networks security discourses and practices traverse, we argue 32 33 that recent developments are anything but sovereign states acting alone on behalf 33 34 of security. Instead, these changes represent a complex interplay of actors through 34 35 which sovereignty is contingent and mediated at multiple scales which require 35 36 new ways of thinking about who borders and how they do it. 36 Borders are key sites where sovereignty and territory, on the one hand, and 37 38 networks and flows, on the other, intersect: they are at one level the quintessential 38 39 manifestation of sovereignty and a territorial world, yet their very transformation 39 40 over the past decade has been brought about by the reorganization of human 40 41 migration, capital flows, and trade at the global scale. We need to move beyond 41 42 the simple binary of methodological territorialism (Scholte 2005) on the one 42

9781472424549.indb 7 2/3/2014 12:27:26 PM

43 hand, and a type of *methodological networkism* on the other. The most naïve post-43 44 Cold War narratives of a flat world and the death of geography have been largely 44

put to rest, but literature under a range of guises still maintains that globalization 2 deterritorializes socio-spatial relations; that states are in decline (Brown 2010); that a distance-less world is emerging along with possibilities for a cosmopolitan politics; and that the world is composed of positive linkages between nodes of economic and political power. Echoes of this end of the spectrum can be found in geography in the "relational turn" (Jones 2010); discussions of a "flat ontology" without scale (Marston, Jones, and Woodward 2005); and non-representational theory (Thrift 2008). At the other end of the spectrum, scholars have posited that a postmodern world is still deeply territorially linked, and not even particularly postmodern. Much of this literature is coming from a realist IR perspective 10 (e.g. Deudney 2007), but to some degree recent examinations of "territory" as an 11 analytical category within geography exhibit this as well (Elden 2009). As Paasi has 12 pointed out, territory versus network should not really be an "either—or" question 13 (Paasi 2009), and there are promising suggestions of how to hybridize these 14 positions such as the TPSN framework (Territories, Places, Scales, and Networks) 15 (Jessop, Brenner, and Jones 2008). The contributions to this book demonstrate that 16 17 border security is a spatial-territorial strategy of coping with the upheavals of an 17 18 increasingly globalized world and that it is but one of a series of tightly regulated, 18 19 19 seclusionary spaces of security humans have created in response. 20 The book is arranged into three sections. The first section makes the theoretical 20 21 case for how to locate the who and where of contemporary border work. Chapter 2 21 22 by Anthony Cooper, Chris Perkins, and Chris Rumford argues for understanding 22 the border work by non-state actors away from the border as the vernacularization 23 24 of borders. In Chapter 3, Mat Coleman and Angela Stuesse identify the connections 24 25 between a geopolitical approach to border policing at the line and a biopolitical 25 26 strategy of creating uncertainty in the daily lives of immigrants through the 26 devolution of border enforcement to local law enforcement. These two trends, 27 28 explained in detail above, come together to move the border to multiple sites in 28 29 our everyday lives. 30 The second section of the book analyzes border work by non-traditional 30 31 actors in border areas. In Chapter 4, Emma Norman describes the challenges of 31 32 transboundary governance of natural resources along the US-Canada border where 32 citizens and environmental activists tried to develop cross border associations to 33 34 regulate water pollution. Chapter 5 takes us south to the US-Mexico border where 34 35 Ken Madsen explains the challenges faced by the Tohono O'odham community, 35 36 whose ancestral lands cross both sides of the border and produce an array of 36 37 different borders between communities on both sides. In Chapter 6, Vanessa Lamb 37 38 describes how local residents and regional officials talk about the Thai-Burma 38 39 border as it is potentially transformed by a large dam project. Chapter 7, by Judith 39 40 Miggelbrink, wraps up the second section by describing how local small-scale 40

9781472424549.indb 8 2/3/2014 12:27:26 PM

41 traders negotiate the changing border regimes after the expansion of the European 41 42 Union in Eastern Europe. These chapters demonstrate the multitude of individuals 42 43 who do work that makes and unmakes the meaning and material existence of the 43

44

44 border in their lives at the borderline.

1	The third section of the book analyzes border work by non-traditional actors	1
2	away from the borderline. In Chapter 8, Yakubo Joseph and Rainer Rothfuss look at	2
3	how local practices create boundaries between different ethnic and religious groups	3
4	both in people's minds and in the urban landscape of Jos, Nigeria. In Chapter 9,	4
5	Reece Jones argues that the producers of the National Geographic television show	5
6	Border Wars create an imaginary story of the border in their television studio that	6
7	valorizes the Border Patrol while dehumanizing and criminalizing immigrants.	7
8	In Chapter 10, Anne-Laure Amilhat Szary discusses how the artists MT Ponce	8
9	and E Nassar reflect on the recent evolutions of Latin American borders to tackle	ć
10	the territorial contradictions between transnational flows and nationalist politics.	10
11	Chapter 11, by Jennifer Turner, points to prisons as another site where the inside	11
12	and outside of the border is created through social and political practices. These	12
13	chapters illustrate that the work of creating the border is often done far away the	13
14	line on the map and the border on the ground.	14
15	The terms "freedom" and "security" are central facets of the political discourse	15
16	in many parts of the world—perhaps even the defining concepts of these times.	16
	It is at borders, in the liminal spaces between polities, cultures, economies, and	17
18	natures, where these concepts find their fullest expression as states seek to cope	18
	with the flows and movements that characterize our increasingly global world, and	19
20	where humans are most exposed to the realities of our persistently territorial world.	20
	This book contends that there are very real symbolic and material consequences to	
	bordering which reify, reinforce, and rework the connections between a sovereign	
	state, a particular people, and a clearly defined bounded territory. However, the	
	border work of the state in the twenty-first century is just as often done by non-	
	state officials and at multiple sites within and beyond the territory of the state. This	
	book contributes to our understanding of these new bordering practices by asking	26
27	where the border is materialized and who makes borders in everyday life.	27
28		28
29		29
	References	30
31		31
	Agnew, J.A. 2009. Globalization and Sovereignty. Lanham: Rowman & Littlefield	
33	Publishers.	33
	Amoore, L. 2006. Biometric Borders: Governing Mobilities in the War on Terror.	
35	Political Geography, 25(3), 336–351.	35
	Appadurai, A. 2006. Fear of Small Numbers: An Essay on the Geography of	
37	Anger. Durham: Duke University Press.	37
	Beck, U. 1999. World Risk Society. Malden, MA: Polity Press.	38
	Bigo, D. 2011. Freedom and Speed in Enlarged Borderzones. <i>The Contested</i>	
40	Politics of Mobility: Borderzones and Irregularity, edited by V. Squire. New	
41	York: Routledge.	41
	Billig, M. 1995. Banal Nationalism. London: Sage.	42
	Brown, W. 2010. Walled States, Waning Sovereignty. New York: Zone Books.	43
44	Castells M 2010 The Power of Identity 2nd ed Malden MA: Wiley-Rlackwell	44

9781472424549.indb 9 2/3/2014 12:27:26 PM

1	Coleman, M. 2005. U.S. Statecraft and the U.SMexico Border as Security/	1
2	Economy Nexus. Political Geography, 24(2), 185–209.	2
3	Coleman, M. 2009. What Counts as the Politics and Practice of Security, and	3
4	Where? Devolution and Immigrant Insecurity after 9/11. Annals of the	4
5	Association of American Geographers, 99(5), 904–913.	5
6	Cox, M. 2008. The Razor's Edge: A Review of Contiguity in Conflict Studies	6
7	and an Argument for Redefining Neighbors. International Journal of Social	7
8	<i>Inquiry</i> , 1(2), 237–257.	8
9	Deudney, D. 2007. Bounding Power: Republican Security Theory from the Polis	9
10	to the Global Village. Princeton: Princeton University Press.	10
11	Elden, S. 2009. Terror and Territory: The Spatial Extent of Sovereignty.	11
12	Minneapolis: University of Minnesota Press.	12
13	Elden, S. 2010. Land, Terrain, Territory. Progress in Human Geography, 34(6),	13
14	799–817.	14
15	,	15
16		
17		17
18	Thousand Oaks, CA: SAGE Publications.	18
19	Häkli, J. 2007. Biometric Identities. <i>Progress in Human Geography</i> , 31(2), 139–141.	
20	Hassner, R. and J. Wittenberg. 2009. Barriers to Entry: Who Builds Fortified	
21	Boundaries and Are They Likely to Work? Paper to the annual meeting of the	21
22	American Political Science Association: Toronto, 6 September.	22
23	Hobbing, P. and R. Koslowski. 2009. The Tools Called to Support the "Delivery"	
24	of Freedom, Security, and Justice: A Comparison of Border Security	
25	Systems in the EU and in the US. Brussels: European Parliament, Document	
26	PE 410.681, February.	26
27	Jessop, B., N. Brenner, and M. Jones. 2008. Theorizing Sociospatial Relations.	
28	Environment and Planning D: Society and Space, 26(3), 389–401.	28
29	Johnson, C.M. 2009. Cross-border Regions and Territorial Restructuring in Central	
30	Europe: Room for More Transboundary Space. European Urban and Regional	
31	Studies, 16(2), 177–191.	31
32	Jones, M. 2010. Limits to "Thinking Space Relationally." <i>International Journal of</i>	
33	Law in Context, 6(3), 243–255.	33
34	Jones, R. 2009. Geopolitical Boundary Narratives, the Global War on Terror	
35	and Border Fencing in India. Transactions of the Institute of British	
36	Geographers, 34(3), 290–304.	36
37		
38	India and Israel. London: Zed Books.	38
	Marston, S.A., J.P. Jones, and K. Woodward. 2005. Human Geography without	
40	Scale. Transactions of the Institute of British Geographers, 30(4), 416–432.	40
41	Mountz, A. 2004. Embodying the Nation-state: Canada's Response to Human	
42	Smuggling. Political Geography, 23(3), 323–345.	42
	Nevins, J. 2010. Operation Gatekeeper and Beyond: The War on Illegals and the Remaking of the U.S.–Mexico Boundary. 2nd ed. New York: Routledge.	44
44	Remaking of the O.SMexico Doundary. Alla ca. New Tolk. Routleage.	74


9781472424549.indb 10 2/3/2014 12:27:26 PM

Т	Newman, D. 2001. Boundaries, Borders, and Barriers: Changing Geographic	ı
2	Perspectives on Territorial Lines. Identities, Borders, Orders: Rethinking	2
3	International Relations Theory, edited by M. Albert, D. Jacobson, and Y. Lapid.	3
4	Minneapolis: University of Minnesota Press.	4
5	Newman, D. 2006. The Lines That Continue to Separate Us: Borders in our	5
6	"Borderless" World. <i>Progress in Human Geography</i> , 30(2), 143–161.	6
7	Newman, D. ed. 1999. Boundaries, Territory and Postmodernity. London;	7
8	Portland, OR: Frank Cass.	8
9	Ó Tuathail, G. 2000. Borderless Worlds? Problematizing Discourses of	9
10	Deterritorialization. Geopolitics at the End of the Twentieth Century: The	10
11	Changing World Political Map, edited by N. Kliot and D. Newman, London;	11
12	Portland, OR: Frank Cass, 139–154.	12
13	Ohmae, K. 1990. The Borderless World: Power and Strategy in the Interlinked	13
14	Economy. New York: HarperBusiness.	14
15	Ohmae, K. 1995. The End of the Nation State: The Rise of Regional Economies.	15
16	London: HarperCollins.	16
17	Paasi, A. 2009. Bounded Spaces in a "Borderless World": Border Studies, Power	17
18	and the Anatomy of Territory. Journal of Power, 2(2), 213—234.	18
19		19
20	for Critical Border Studies. <i>Geopolitics</i> , 14(3), 582–587.	20
21		21
22	Hirschman model. Social Science Information, 13(1), 39–53.	22
23	Rosière, S. and R. Jones. 2012. Teichopolitics: Re-considering Globalisation	23
24	through the Role of Walls and Fences. <i>Geopolitics</i> , 17(1), 217–234.	24
25	Scarboro, C.A. 2007. Living Socialism: The Bulgarian Socialist Humanist	25
26	Experiment. Doctoral Dissertation, History, University of Illinois, Urbana-	
27	Champaign.	27
28	Schofield, C.H. and G.H. Blake. 2002. The Razor's Edge: International	28
29	Boundaries and Political Geography: Essays in Honour of Professor Gerald	29
30	Blake. London; New York: Kluwer Law International.	30
31	Scholte, J.A. 2005. Globalization: A Critical Introduction. 2nd ed. New York:	31
32	Palgrave Macmillan.	32
33	Sparke, M.B. 2006. A Neoliberal Nexus: Economy, Security and the Biopolitics of	33
34	Citizenship on the Border. <i>Political Geography</i> , 25(2), 151–180.	34
35	Thrift, N.J. 2008. Non-representational Theory: Space, Politics, Affect. London:	35
36	Routledge.	36
37	Tilly, C. 1990. Coercion, Capital, and European States, AD 990-1990. Cambridge,	37
38	MA: Blackwell.	38
39	Vaughan-Williams, N. 2008. Borderwork Beyond Inside/Outside? Frontex, the	39
40	Citizen-detective and the War on Terror. Space and Polity, 12(1), 63–79.	40
41	Walters, W. 2006. Border/Control. European Journal of Social Theory, 9(2), 187–203.	41
	Weizman, E. 2007. Hollow Land: Israel's Architecture of Occupation.	42
43	London: Verso.	43
44		44

9781472424549.indb 11 2/3/2014 12:27:27 PM



9781472424549.indb 12 2/3/2014 12:27:27 PM



9781472424549.indb 13 2/3/2014 12:27:27 PM



9781472424549.indb 14 2/3/2014 12:27:27 PM

1	Chapter 2	1
2	T1 V 1	2
3	The Vernacularization of Borders	3
4		4
5	Anthony Cooper, Chris Perkins, and Chris Rumford	5
6		6
7		7
8		8
9		9
		10
11		11
	A major shift in border studies in recent years has been away from an exclusive	
	and primary concern with conventional nation-state borders (the external edges	
	of a polity) to a concern with borders being dispersed throughout society and	
	found "wherever the movement of information, people and things is happening	
	and is controlled" (Balibar 2004: 1). This move towards the study of "diffused"	
	borders has been partially offset by the post-9/11 preoccupation with securitization	
	and surveillance. Rosière and Jones (2012) have noted the "hardening" of	
	diffused borders through the construction of walls or fences, a process they	
	term "teichopolitics." The resultant and somewhat contradictory dynamics of	
	contemporary border studies are summed up by Lyon (2013: 6) in the following the studies are summed up by Lyon (2013: 6) in the following the studies are summed up by Lyon (2013: 6) in the following the studies are summed up by Lyon (2013: 6) in the following the studies are summed up by Lyon (2013: 6) in the following the studies are summed up by Lyon (2013: 6) in the following the studies are summed up by Lyon (2013: 6) in the following the studies are summed up by Lyon (2013: 6) in the following the studies are summed up by Lyon (2013: 6) in the following the studies are summed up by Lyon (2013: 6) in the following the studies are summed up by Lyon (2013: 6) in the following the studies are summed up by Lyon (2013: 6) in the following the studies are summed up by Lyon (2013: 6) in the following the studies are summed up by Lyon (2013: 6) in the following the studies are summed up by Lyon (2013: 6) in t	
	terms, "Even national borders, which once had geographical locations—however are income and interest dictant from the 'edge' of the territory and more	
	arbitrary—now appear in airports distant from the 'edge' of the territory and, more aignificantly, in detabases that may not even be 'is' the country in question." The	
	significantly, in databases that may not even be 'in' the country in question." The 'biometric border' (Amoore 2006) is emblematic of these major shifts, as is the	
	idea of "remote control" (obliging airlines to conduct their own security checks	
	on passengers and their travel documents) (Guiraudon and Lahav 2000). The	
	study of borders which no longer only take the form of securitized perimeters,	
	and which are sometimes enacted by commercial agents, and can possibly be	
	controlled from a distant center suggests a radically transformed landscape of	
	borders and bordering. However, certain key aspects of borders (and the way)	
	we study them) remain largely untouched by much current thinking, including a	
	continued preoccupation with the borders of the state. Similarly, the role of citizens	
	in bordering activity remains largely the same in the border studies imagination	
	despite the ability of "remote control" to recruit a range of actors to carry out work	
		36
37	There is evidence of dissatisfaction with the state/security/mobility agenda	37
38	which continues to dominate the field of border studies. The need to identify new	
	meanings of the border not tied to the state (Bauder 2011) has emerged as a key theme	
	in the critical literature, as has its corollary, the inadequacy of conceptualizations	
	of the border (Rovisco 2010). In this chapter we seek to advance this emerging	
	agenda by shifting the focus in a particular direction, one that acknowledges both	
	the role of ordinary people in making, shifting, and removing borders—the idea	
44	of "borderwork" (Rumford 2007, 2008, 2012, forthcoming) and the variety of	44

9781472424549.indb 15 2/3/2014 12:27:27 PM

1 roles that borders can fulfill in addition to being markers of (state) division. A 2 border studies which embraces the vernacularization of borders allows for a shift of emphasis from state bordering, securitization, and the regulation of mobilities 4 to a concern both with the role of borders in "the politics of everyday fear" 5 (Massumi 1993) and bordering as a political resource for citizens who are able 5 6 to both contest nation-state bordering practices and institute their own versions of borders. Borders can be political resources in the sense that they can be drawn upon by a range of actors who seek to either selectively regulate mobility, use 9 the border as a staging post which connects to the wider world, or simply use the 10 border as a way of navigating the multiplicity of spaces which characterize a world 10 11 in perpetual motion. 11 Arguably the single most important conceptual development laying the ground 12 12 13 for the emergence of a vernacularized study of borders is Balibar's insight that 13 14 borders are increasingly diffused. To sit alongside this we propose a second key 14 15 innovation: the idea of borders as "engines of connectivity." Borders not only divide; 15 16 they also connect, both to the other side of the border and also, on occasions, far 16 17 beyond (see Cooper, forthcoming). To better understand how borders can be utilized 17 18 for connectivity, at various sites, by various actors in their everyday practices we 18 19 need to engage with the idea of "scale" in relation to borders, drawing upon van 19 20 Schendel's (2005) insight that borders make it possible for those at the border to 20 "jump scales," thereby making possible global connectivity. We develop this idea 21 22 at length later in the chapter. Before turning our attention to scales and connectivity 22 23 we must look at one other key factor in the emergence of a vernacularized border 23 24 studies, without which the conceptual advances represented by "diffused" borders 24 and "scale jumping" would have not found much purchase. This is the recognition 25 26 that borders have changed in significant ways in a "world in motion" and that 26 what is needed is a conceptual toolbox for apprehending this changed landscape 27 28 of borders and bordering. A good indicator that borders are changing is to be found 28 29 in the range of approaches that now exist in contemporary borders cartography. 29 30 Representing borderlands, diffuse borders and networked borders, for example, 30 31 in conventional cartographic terms is problematic (Walters 2009, Gschrey 2011, 31 32 Kopper 2012). Nevertheless, some very interesting work on alternative border 32 33 mapping has emerged (Multiplicity 2005, Casas-Cortes and Cobarrubias 2010, 33 34 Kramsch 2011). For example, Multiplicity's (2005) mapping of border flows and 34 35 categorization of the border (as funnels, pipes, folds, sponges, enclosures, and 35 "phantom limbs") creates a visually arresting depiction of human traffic in border 36 37 zones. It is an attempt to represent the changing nature of borders through non- 37 conventional mapping techniques. 38 39 39 40 40 41 The Changing Nature of Borders 41 42 43 It is important to outline the key changes in the nature of borders that have 43 44 emerged in the contemporary literature and the debates contained therein. The 44

9781472424549.indb 16 2/3/2014 12:27:27 PM

1 first change is the idea already mentioned above that "borders are everywhere." 1 2 Importantly, this is more than the recognition that multiple sites of bordering now 2 3 exist: at airports, Eurostar terminals, and maritime ports. It suggests that borders 3 4 exist at other locations, many of which would not be thought of as borders in the 4 5 5 conventional sense: in travel agencies and other offices where travel documents 6 are issued and databases checked, along motorways where trucks are scanned 6 7 7 and car number plates monitored (Walters 2006), and on the internet where 8 credit card shopping makes possible the "transaction mining" of information for 8 9 security purposes (Amoore and de Goede 2008). The border can even be said 9 10 to exist at private airfields and on farms where the security of small aircraft and 10 11 supplies of fertilizer is an anti-terrorist priority. In respect of the latter, in the UK 11 12 the National Counter Terrorism Security Office (NaCTSO) has urged farmers to 12 13 secure inorganic nitrogenous fertilizers against the possibility of appropriation by 13 14 terrorists (www.secureyourfertiliser.gov.uk). 14 The second change is the recognition that borders mean different things to 15 16 different people and act differently on different groups; borders are designed to 17 separate and filter. Taking up this theme in a recently published reference volume, 17 18 Wastl-Walter (2012) writes that borders: 18 19 19 20 20 are manifested in diverse ways, and have various functions and roles. They can 21 be material or non-material and may appear in the form of a barbed-wire fence, 21 22 a brick wall, a door, a heavily armed border guard or as symbolic boundaries ... 22 23 23 while a brick wall may represent security for some, for others, it may be a 24 24 symbol of suppression. 25 25 26 It could be argued that Wastl-Walter does not go far enough in this statement. 26 27 There are many kinds of borders that exist between brick walls and "symbolic 27 28 boundaries," such as e-borders and the "juxtaposed" borders found along the 28 29 Eurostar route, not to mention the non-state borders that we argue are increasingly 29 30 important. Nevertheless, what is particularly interesting about Wastl-Walter's 30 31 formulation is the recognition that borders can mean different things to different 31 32 people: security or suppression, walls or bridges, barriers or turnstiles. This 32 33 change is also captured by Balibar's (2002) idea of polysemy which suggests that 33 34 borders are becoming "asymmetrical membranes" (Hedetoft 2003) or acting like 34 35 "firewalls" (Walters 2006). All of these metaphors point to borders being designed 35 36 to allow the passage of "desirables" while keeping out "undesirables." The UK 36 37 has developed polysemic borders in an attempt to create "security in a global hub" 37 38 (Cabinet Office 2007) through e-borders designed to be "open to business but 38 39 closed to terrorists and traffickers." The border is polysemic precisely because it 39 40 works very differently on those who have "trusted traveler" status compared to 40 41 those upon whom suspicion falls on (or before) entry, e.g. those travelling on a 41 42 student visa, or those without adequate documentation. 42

9781472424549.indb 17 2/3/2014 12:27:28 PM

The third change is further recognition that the location of borders is changing, 43 44 away from the edges of a nation-state. It was a key element in a recent "state of 44

18

20

43

1 the debate" report published by the European Commission: "the study of borders 2 has moved away from an almost exclusive concern with the borders between 2 States in the international system, to the study of borders at diverse socio-spatial and geographical scales, ranging from the local and the municipal, to the global, 4 5 regional and supra-State ..." (Kolossov 2012: 3). In fact, borders can now be 5 6 remote and distant from the territory they are designed to protect. The UK is now developing "offshore borders all over the world" in order to prevent undesirables from starting their journey to the UK. The Eurostar train link has introduced "juxtaposed" borders so that UK passport control takes place at Gard du Nord and 9 10 French passport control at St Pancras. Paraphrasing Lahav and Guiraudon's (2000) 10 11 we can say that "borders are not always at the border." The fourth change follows 11 12 logically from the first three: borders are increasingly becoming mechanisms to 12 "control mobility rather than territory" (Dürrschmidt and Taylor 2007: 56). The 13 14 traditional idea that borders lock down territory or form a security perimeter for the 14 15 sovereign nation-state is supplemented with the idea of the border as a manageable 15 conduit, speeding up transit where necessary, blocking passage when required. 16 17 17

18

19

20

#### 19 Dimensions of Vernacular Borders

21 Having established the context for the emergence of, and need for, vernacularized 21 22 border studies let us now turn our attention to the research agenda to which it gives 22 rise. After outlining the three key dimensions of vernacularized border studies the 23 24 focus in subsequent sections will be on one of them; "bordering as connectivity," 24 25 the aim being to better establish the potential of this particular perspective. The 25 26 first dimension stems from the idea that bordering is no longer only the business of 26 27 the nation-state, which should not be taken to imply that only bottom-up bordering 27 28 is of interest. In Europe, the EU has emerged as a major actor in the business of 28 creating, relocating, and dismissing borders. The EU shifts the borders of Europe 29 every time it enlarges, it turns national borders into European borders, it regulates 30 and harmonizes European borders through Frontex, its borders agency, and it 31 32 has the power to decide where the important borders in Europe are to be found 32 (Rumford 2006). Elsewhere, one of us has argued that this is evidence that Europe 33 possesses "cosmopolitan borders" (Rumford 2007). It could be argued that EU 34 35 bordering is state bordering by a different name, and, as such, the EU's ability to re- 35 36 border Europe does not advance the vernacularization thesis. But as Papadopoulos 36 et al. (2008) point out, Europe's borders are constructed wherever they are needed 37 38 by the EU, not according to nation-state preferences. In any case, the key element 38 39 here is that bordering activity in Europe is increasingly conducted both above the 39 40 level of the state and below it. From the vernacularization perspective it is more 40 important to consider the activity of ordinary people in contributing to processes 41 41 42 42

Home Office Minister, Liam Byrne, quoted in Home Office News Release 43 44 44 (106/2007) issued by The Government News Network on 18 June 2007.

9781472424549 indb 18 2/3/2014 12:27:28 PM

2

3

4 5

6

7

8

9

1 of bordering, introduced here under the rubric of "borderwork." Good examples 2 of this phenomenon can be found in the UK: at Berwick-upon-Tweed, on the 3 English–Scottish border, where residents have sought to redraw the Scottish border 4 to include their town, and in a number of English towns (e.g. Totnes, Brixton, 5 Lewes, Bristol) where business people have championed the creation of local 6 currencies so as to stop money leaching away from the local economy (as part 7 of the wider Transition Towns initiative). The introduction of this local currency 8 effectively draws a new boundary around the town designed to (symbolically) 9 regulate capital flows and build confidence in the local economy. This dimension 10 of citizen bordering is largely absent from the regular border studies literature in 11 which it is understood that people can utilize borders for their own advantage, as 12 smugglers, tourists, and market traders frequently do, and that people are active in 12 13 marking the state border through shows of nationalist fervor or grass-roots protest, 13 14 for example. However, what is rarely considered is that citizens (and indeed 14 15 non-citizens) may be active in constructing or dismantling borders as a form of 15 16 political opportunism or self-empowerment. This borderwork may or may not take 16 17 place at the edge of a polity, but is in fact more likely to take the form of bordering 17 18 dispersed throughout society, as Balibar has theorized.

The second dimension is the importance of including a perspective from 19 19 20 the border. This builds upon existing work on the border as a potential site of 20 21 cosmopolitan activity. For example, Walter Mignolo has argued that "border 21 22 thinking" is a core component of critical cosmopolitanism. For Mignolo, critical 22 23 cosmopolitanism comes from the "exterior of modernity," in other words 23 24 coloniality (Mignolo 2000: 724). Border thinking—"the transformation of the 24 25 hegemonic imaginary" from the perspective of the excluded—is a tool of critical 25 26 cosmopolitanism (Mignolo 2000: 736-37). We can usefully extend this and 26 27 propose that "seeing from the border" is a key dimension of the vernacularization 27 28 of borders. "Seeing from the border" cannot be reduced to the idea that it is possible 28 29 to view a border from both sides (Rumford 2011). More than "looking both ways" 29 30 across a border we need to aspire to look from the border. As borders can be found 30 31 "wherever selective controls are to be found" (Balibar 2002: 84–85), seeing like 31 32 a border does not equate to "being on the outside and looking in" (or looking out 32 33 from the watchtower to the wilderness beyond). As we have seen, borders are not 33 34 necessarily always working in the service of the state. When seeing like a state 34 35 one is committed to seeing borders as lines of securitized defense (Scott 1998). 35 36 Borders do not always conform to this model. In a desire to shore up what may be 36 37 perceived as the ineffectual borders of the nation-state, borderworkers may engage 37 38 in local bordering activity designed to enhance status or regulate mobility: gated 38 39 communities, respect zones, resilient communities of CCTV watching citizens. 39 40 These borders are not necessarily designed to enhance national security.

41 The third dimension is borders as connective tissue, an idea, as we have already 41 42 seen, which builds upon van Schendel's (2005) notion that borderlanders are able 42 43 to "jump" scales (local, national, regional, global) through their everyday practices 43 44 and therefore do not experience the national border only as a limit: what forms a 44

9781472424549 indb 19 2/3/2014 12:27:28 PM

21

40

1 barrier to some can present itself as a gateway to others. People can "invoke" the 2 scale of the border themselves: as a "local" phenomenon, a nation-state "edge," 2 3 or as a transnational staging post, thereby allowing them to experience the border 4 as a conduit. This insight means that we can take issue with the more mainstream 5 idea, expressed for example by Häkli and Kaplan (2002: 7), that "cross-border 6 interactions are more likely to occur when the 'other side' is easily accessible, in contrast to when people live farther away from the border." People can not 7 only possess an interest in distant borders but have realistic expectations of 9 having a 'presence' there. Consider, for example, the locals in an Australian bar 9 10 who spend time online monitoring the US-Mexico border via live webcam links. 10 11 In fact the US-Mexico border can now be policed by anyone with an Internet 11 12 connection. "Once logged in the volunteers spend hours studying the landscape 12 13 and are encouraged to email authorities when they see anyone on foot, in vehicles 13 or aboard boats heading towards US territory from Mexico" (Luscombe 2009). 14 15 In this way, borders can work to provide transnational or global connectivity by 15 allowing people to project themselves beyond their locality by constructing new 16 17 networking opportunities. 17 18 18

19

20

21

## 20 Borders as Engines of Non-proximate Connectivity

22 We will now continue to look at connectivity as a key dimension of border 22 23 vernacularization in much more detail. More specifically, in this section we have 23 24 a particular interest in how border/ing can be utilized (or have the potential) to 24 25 connect well beyond localities within which the border may be situated. As well 25 26 as being a novel aspect of border vernacularization that merits detailed discussion 26 in its own right, looking at borders through a lens of non-proximate connectivity is 27 28 useful in the way it overlaps with the other two aspects detailed above. First, such 28 29 connectivity does not simply involve traditional state borders; on the contrary, 29 30 non-state borders, such as PGI (Protective Geographic Indication) designation, 30 31 UNESCO World Heritage designation, or monument sites (see Cooper and 31 32 Rumford 2013) can be used for connective ends just as much as state borders. 32 33 Secondly, this bordering connectivity can take place well away from state edges 33 and peripheries, providing a novel way in which important and tangible borders 34 35 are dispersed throughout society. A final advantage of such a focus is that non- 35 36 state actors produce and maintain this connectivity vis-à-vis borders. As discussed 36 in the introduction, this offers a particular aspect of borderwork in the sense that 37 ordinary people can use the connectivity potential afforded by particular borders 38 39 as political resources. 39

41 Conceptually, they connect an inside to some outside (van Houtum, Kramsch and 41 42 Zierhofer 2005), they can form "in-between" spaces of contact and negotiation 42 43 (Martinez 1994, Boer 2006, Konrad and Nicol 2008) and, particularly in the 43 44 context of securitization, have been described as "membranes" (Hedetoft 2003) 44

Certain aspects of borders have often been discussed in terms of connectivity. 40

9781472424549.indb 20 2/3/2014 12:27:28 PM

1 that simultaneously channel (connect) some while blocking others. Conceptual 2 geopolitical imagery and securitization aside, such connectivity relies on, or is 2 3 the product of, proximate crossing and contact, often further framed in terms of 3 4 the experiences of border crossers and borderland dwellers (see, for example, 4 5 Strüver 2004). In this sense the border, as Konrad and Nicol (1998: 32) put 5 6 it, becomes a "zone of interaction where people on one side of the border share 6 7 7 values, beliefs feelings and expectations with people on the other side of the 8 border." Although it is worth mentioning here that Martinez (1994: 2–4) would 9 qualify this level of "openness" as an example of an "interdependent borderland," 10 in which favorable international relations between two or more states conditions 10 11 cross-border interdependence, rather than the less favorable "alienated" or 11 12 "co-existent" borderlands within which cross-border interaction is severely 12 13 limited if at all present. Yet as far as this chapter is concerned, outlining as it does 13 14 a case for vernacular perspectives on borders, the connectivity briefly outlined 14 15 thus far—the crossing, interactions and encounters—tend to rely on what is 15 16 immediately on either side of the border. Likewise there is a sense that the state 16 17 (border) dominates and thus frames the type of connections taking place because 17 18 these connections tend to be situated within the close proximity of a recognizable 18 19 19 state border. 20 Looking at the relationship between borders and scale provides a good 20

Looking at the relationship between borders and scale provides a good 20 21 foundation upon which we can begin to understand *non-proximate* connectivity. 21 22 It has, of course, been observed that borders are "multi-scalar," operating and 22 3 transforming at different geographical levels and should be studied accordingly 23 24 (Newman and Paasi 1998: 200). That said common discussions concerning scale 24 25 and borders more often than not refer to, or at the very least privilege, the state as 25 26 the dominant frame in which to study borders (Kramsch 2010). When discussing 26 27 scale, for example, Newman and Paasi (1998: 197) posit that while borders should 27 28 be examined at all levels of scale it is the local sphere of everyday life "where the 28 meanings of (state) boundaries are ultimately reproduced and contested."

30 Scale is also implicit in van Schendel's work on the Bangladeshi borderlands in 30 31 which he acknowledges the importance of local everyday life but also departs from 31 32 it, at least in the way Newman and Paasi describe it. Placing his work in context, 32 33 van Schendel is keen to move away from previous/still dominant geopolitical 33 34 imaginaries that posit a neat and easy correlation between state, territory, society, 34 35 and nationhood. To this end, observing the spatiality of the border as a case in 35 36 point, van Schendel (2005: 44) argues that "borders not only join what is different 36 37 but also divide what is similar." Like Newman and Paasi, van Schendel (2005: 44) 37 38 looks at the ways in which border meanings are contested and reproduced within 38 39 the local sphere, but deviates from conventional interpretations in the sense 39 40 that international borders are "crucial localities" for observing "how global 40 41 restructuring affects territoriality." Unlike Newman and Paasi, therefore, borders 41 42 must be "understood as dynamic sites of transnational reconfiguration" (ibid.), 42 43 with the driving force being the ability for borderlanders to also "jump scales," 43 44 that is, to scale beyond the state rather than simply constructing, reaffirming, 44

9781472424549.indb 21 2/3/2014 12:27:28 PM

1 and contesting it from a local perspective. For van Schendel's borderlanders, 2 the state border is not an intermediary level between the local and the global, but rather represents both the local and the global giving borderlands the ability 4 to be involved in transnational processes in their everyday lives. Van Schendel 5 (2005: 49) sums this up thus:

2

4 5

6

7

8 9

10

11

12

13

14

15

16

17

6 7

8

9

10

11

12

13

14

15

For borderlanders, the state scale is not overarching and does not encompass the more 'local' scales of community, family, the household or the body. On the contrary, to them it is the state that, in many ways, represents the local and the confining, seeking to restrict the spatiality of borderlanders' everyday relations. Scales that most heartlanders experience as neatly nested within the state scale—face-to-face relations of production, marketing networks, or community identities—are experienced very differently by borderlanders. In their case, these scales are often less 'local' than the state: they breech the confines of that scale, spill over its limits, escape its mediating pretensions, and therefore set the scene for a specific borderland politics of scale.

16 17

33

18 It is useful to point out here that, for van Schendel, scale politics involves the 18 inability of the state scale to prevent clandestine (unauthorized) cross border 19 activity. The state scale, in other words, is unable to achieve complete hegemony 20 21 because it is constantly being challenged by the restructuring/rescaling capabilities 21 22 of borderlanders—what van Schendel (2005: 55) has summed up as "everyday 22 transnationality." A crucial component of this everyday transnationality is the 23 24 ability to construct internal cognitive maps, whereby borderlanders can envisage 24 25 and situate themselves across multiple scales of which the state is only one. Borders 25 26 for van Schendel, therefore, are defined as being more than barriers or limits 26 however much they are institutionalized by nation states. State borders represent 27 only one important scale amongst others and, in this regard, the state border does 28 not operate as an all-defining framework, which encompasses "lower" scales such 29 as the "local" or the "community" and so on. Acting as a staging post, the (state) 30 border can be utilized to project and connect identities and social relations outside 31 32 of and beyond the immediate border.

Importantly for us, van Schendel's work begins to move away from a 33 34 hierarchical model of scale, which is vital to discussing non-proximate connectivity 34 35 in relation to borders. In this regard, Leitner (2004) argues that conventional 35 approaches to observing scale—defined as level and size—fail to take into account 36 the relations amongst different scales, as well as the ways in which processes 37 supposedly operating at different scale levels influence each other. Leitner (ibid.) 38 argues that scale politics is about "relations of power and authority by actors and 39 40 institutions operating and situating themselves at different spatial scales." There 40 41 is a tendency for the reproduction of hierarchical imaginaries of scale—small, 41 42 large, and so on—to override more horizontal forms of social relations. Yet for 42 43 Leitner (2004: 252), the different spatiality of networks ruptures "the familiar 43 44

44

9781472424549 indb 22 2/3/2014 12:27:29 PM

1 scaled political map," and in doing so they "connect to places horizontally across 1 2 the bounded spaces of political territorial entities, which themselves are part of 2 3 scalar state structures." This is similar to what Brenner (2004: 605) has observed 3 4 as tangled scalar hierarchies: 4 5 5 6 6 The meaning, function, history and dynamics of any one geographical scale can 7 7 only be grasped relationally, in terms of upwards, downwards and sidewards 8 links to other geographical scales situated within tangled scalar hierarchies and 8 9 9 dispersed interscalar networks. 10 10 11 Importantly, we argue that borders have the capacity to "make horizontal" the 11 12 hierarchical scale structure they are often implicit within and/or the product 12 13 of. That is to say horizontal networks do not simply traverse borders—indicative 13 14 of what Bude and Dürrschmidt (2010) term "flow speak"—that rather borders 14 15 in and of themselves can function as "interfaces" that "level out" socio-spatial 15 16 relations (Cooper and Rumford 2013). The border, when theorized in terms of the 16 17 connection on offer here, reduces the verticality and compartmentalized nature of 17 18 scale traditionally understood, making it tangled, warped, and more horizontal, 18 19 and allowing contact with "Others" that would normally be hierarchically 19 20 separated and distant (see also Cooper, forthcoming). By seeing from the border, 20 21 non-proximate connectivity is brought to the fore, and we can begin to understand 21 22 that what appears to be distant, unfamiliar and "beyond" to some (a vertical 22 23 imposition of scale), can be equally local, similar and "near" to others (what 23 24 could be described as a more horizontal imposition of scale). 24 This way of looking at borders further resonates with the idea of vernacularization 25 25 26 because it also takes into account different types of border, constructed, maintained, 26 27 and/or performed by different people. Our understanding of borders as engines 27 28 of non-proximate connectivity, in other words, need not be limited to, or be 28 29 under the exclusive remit of, recognizable borderlands and borderlanders. The 29 30 residents of the English town of Berwick-upon-Tweed, for example, have shown 30 31 a remarkable capacity to use the close proximity of the English–Scottish border 31 32 to project their uniqueness—that is neither English nor Scottish—well beyond the 32 33 locality of the border by forging networks and creating cultural events of global 33 34 significance that would not be possible without the border. Likewise, but located 34 35 well away from more traditional national borders/borderlands, the English town 35 36 of Melton Mowbray has successfully established PGI (Protective Geographical 36 37 Indication) designation (bestowed by the European Commission) that extends its 37 38 identity well beyond the locality of the PGI border, projecting the town onto the 38 39 "global food map" (see Cooper and Rumford 2011). In the next section, we will 39 40 discuss a more detailed and nuanced example of border vernacularization taking 40 41 place in Japan which shows how non-state borders are not only being created and 41 42 dispersed, but also how "citizens" can move between institutional layers creating 42 43 new connections because of the borderwork taking place. 43

9781472424549.indb 23 2/3/2014 12:27:29 PM

44

Sakaguchi Kyōhei's Use of the Vernacularized Border 1 2 2 This final section offers a case study that illustrates the three different elements of 3 3 4 the vernacularized border detailed above. Taking cues from the work of Amoore 5 and Hall (2010, 2013), who have explored bordering practices, performance, and 6 artistic interventions, we focus on the work of Japanese activist and performance 7 artist Sakaguchi Kyōhei (2012), who set about constructing a new state as a critique of the Japanese government's response to Japan's March 2011 triple disaster. Sakaguchi's ad hoc state problematizes sovereignty, state territory, and 9 10 established bordering practices, and although Sakaguchi does not explicitly talk 10 about his work in terms of bordering, as we show in the following, he nevertheless 11 12 draws attention to the performative, connective, and scalar aspects of borders. 12 13 Sakaguchi's example also illustrates what Bauder (2011) refers to as "aspect- 13 seeing" in relation to the border. Bauder (2011: 1132) argues that the concept 14 15 of aspect-seeing draws attention to the different "uses of a border and border 15 practices," and that "various aspects of the border represent meanings and material 16 practices that cannot be unified into a stable and coherent concept." Sakaguchi 17 18 himself plays on this concept of aspect seeing, which he refers to as seeing different 18 19 layers (reyā) of action within public space. This forms and integral component of 19 20 his political project, which seeks to destabilize the routinized articulation of the 20 state and territorial sovereignty by drawing new borders both within and beyond 21 22 the Japanese state. 22 23 Finally this example illustrates another component essential to understanding 23 24 the conditions in which vernacularization of the border becomes possible, 24 namely the importance of changes in what Cooper and Perkins (2012) call the 25 "background assumptions" that naturalize particular institutional arrangements. 26 In other words, a bordering process that appears natural may been thrown into a 27 different light due to changes in the background conditions in which the bordering 28 process developed, and it is these changes that draw attention to different aspects, 29 meanings, and material practices of the border. Similarly, vernacularization of 30 the border also relies on particular background conditions that enable actors to 31

legitimize their borderwork. To draw on the example of Transition Towns discussed 32 above, Perkins and Rumford (2013: 278) have argued that the 2008 financial crisis 33 produced both discursive and material conditions that enabled residents of Stroud 34 to set up an economic border in the form of the Stroud Pound. Advocates of this 35 economic border justify it through appeals to generalized worries over capital 36 flight, jobs, and the continued salience of local practices, while simultaneously 37 linking their town to other Transition Towns running similar schemes both in the 38 UK and abroad (ibid.).

Japan's 2011 triple disaster provides the context for Sakaguchi's borderwork. 40 The earthquake, which struck on March 11, 2011, was the fourth biggest in 41 recorded history and produced a tsunami that devastated the northeastern 42 seaboard of Japan. This tsunami also breached the protective wall surrounding 43 the Fukushima Daiichi nuclear plant, causing damage that led to a meltdown. 44

9781472424549.indb 24 2/3/2014 12:27:29 PM

1 To date Japanese authorities have counted 15,854 dead from the earthquake and 1 2 tsunami (BBC 2012), while the impact of the nuclear meltdown remains uncertain. 2 3 Furthermore, the government's perceived weakness and poor policy response 3 4 led to large protests across the country. In the weeks and months following the 4 5 5 disaster, information regarding the structural links between the Japanese state and 6 6 Tokyo Electric Power Company (TEPCO), the electricity company that built the 7 Daiichi plant, emerged, and citizen's groups and "free" journalists have criticized 7 8 the mainstream media for what was perceived as overly conservative coverage of 8 9 the unfolding disaster and the protest movement. This event can be conceptualized 9 10 as producing a crisis of state legitimacy which enabled various actors in Japan to 11 "see" hitherto suppressed contradictions internal to the Japanese state, such as the 12 conflict between Japan's experience of nuclear devastation and its championing of 12 13 nuclear power in the postwar era (Shun'ya and Loh 2012). Sakaguchi has himself 13 14 recognized the importance of 3/11 in shifting the context for debate in Japan, 15 arguing that: 15 16 16 17 If you talked about these things in the past people would talk about you as if you 17 were crazy, but when something like 3.11 happens everything flips over ... It's 18 18 19 19 certainly the case that nature changes people. (Asahi Shimbun 2013: n.p.) 20 20 21 The gestalt shift enabled by 3/11 meshed with Sakaguchi's previous project, 21 22 which focused on housing to interrogate the relationship between work, home 22 23 ownership and social relationships in contemporary Japanese society. Drawing 23 24 inspiration from the self-reliance displayed by homeless men in Tokyo, Sakaguchi 24 25 constructed a number of mobile houses with low cost materials and exploited legal 25 26 loopholes, such as unresolved land claim disputes that effectively render pockets 26 27 of land ownerless, to extract himself from the traditional state-citizen relationship. 27 28 Arguing that this move enabled people to live within a different layer in the city, 28 29 Sakaguchi used his "Oyen" houses to look at how different approaches to housing 29 30 produces alternative frameworks for conceptualizing public space and ultimately 30 31 to alternative social relationships and value systems. In Lefebvre's terms, the 0yen 31 32 house project interrogated the ways in which lived space is produced through 32 33 the complex interaction of perceived (material, concrete) space, and conceived 33 34 (mentally constructed) space (Purcell 2002), and his independent state can be seen 34 35 as a radicalization of this initial investigation. 35 36 After the events of March 2011 Sakaguchi's activities scaled up to include 36 37 bordering processes. In response to the perceived failure of the state apparatus to 37 38 provide for people in the disaster zone, Sakaguchi declared a state of emergency 38 39 and relocated to the city of Kumamoto in Japan's southernmost island, Kyūshū. 39 40 Here he declared himself the head of an independent state (dokuritsu kokka) and 40 41 offered retreats for children displaced by the Fukushima meltdown. In order 41

9781472424549.indb 25 2/3/2014 12:27:29 PM

42 to legitimize this new polity he draws upon international legal conventions, 42 43 such as the Montevideo convention on the recognition of states, which, in 43 44 Article 1, declares that: "The state as a person of international law should possess 44

1 the following qualifications: a) a permanent population; b) a defined territory;

2

3

4

5

7

8

34

c) government; and d) capacity to enter relations with other states" (http://www.cfr. org/sovereignty/montevideo-convention-rights-duties-states/p15897). Sakaguchi 4 fulfills the conditions of the Montevideo convention, by designating his 31,248 (at time of writing) Twitter followers as the permanent population (a), setting up a seat of government from an old house in Kumamoto (c), and travelling abroad to give lectures on the 0yen and mobile house project (d). He has also released his contact details, including bank account details, via his website and Twitter.

To help facilitate shifts in conceptual space, Sakaguchi has set up a website 9 9 called "zeroPublic," and it is here that an important part of his borderwork takes 10 10 place. Here citizens can mark plots of land in Japan that, due to legally ambiguous 11 12 ownership status or simply by virtue of being empty, may be included in the new 12 state territory (http://www.zero-public.com/). This has the effect of diffusing 13 Sakaguchi's border throughout the physical space of Japan and the virtual space of 14 15 the Internet, which as a result offers a conceptual challenge to the state's monopoly 15 16 over the production of space. It also has the effect of connecting non-proximate 16 parcels of land distributed across Japan by virtue of the process of bordering, a 17 process radicalized by the fact that all of Sakaguchi's citizens are authorized to 18 speak in the name of his state and produce territory via bordering. Indeed, the 19 fact that the production of borders has been delegated to people spread across 20 Japan is a further indication of the potential for connectivity inherent in bordering 21 22 practices. This being said, Sakaguchi recognizes that expanding his territory is, at 22 least potentially, a challenge to the established Japanese state. However, again 23 drawing on his concepts of layers, he argues that by using the land but rejecting 24 25 the right to own it, his citizens can "escape from the current government's layer" 25 which takes the notion of property rights as a constitutive principle of the polity 26 (http://www.zero-public.com/). By rejecting property rights Sakaguchi's borders 27 28 become oxymoronic and can simply disappear if the state were to exercise its right 28 to territorial sovereignty. This neatly mirrors, and effectively parodies, state and 29 supra state bordering practices, whereby borders increasingly pop-up whenever 30 they are needed. But the borders also become connective in the sense that they 31 produce open public spaces for chance encounters by virtue of their designation 32 33 via the website. 33

In Japan's rapidly ageing, low birth-rate society this attempt to reclaim unused, 34 35 or as Sakaguchi terms it "left over," property is a significant challenge to the 35 normative life progression of the post-war years. Indeed, by using the border to 36 draw attention to property and land that has fallen through the cracks between 37 institutions involved in the production of lived space in Japan, Sakaguchi challenges 38 39 naturalized attitudes towards property ownership established in the post-war period 39 40 (Forrest and Hirayama 2009, Hirayama and Ronald 2008). Therefore this praxis 40 experiment (Perkins and Rumford 2013: 279) in borderwork also highlights the 41 42 relationship between borders, the production of space, and questions of justice, by 42 43 demonstrating how they combine to allocate value to people and things within a 43 44 polity. Returning to Lefebvre's idea of space introduced above, Sakaguchi's playful 44

9781472424549 indb 26 2/3/2014 12:27:29 PM

1 use of the border can be seen as facilitating a change in lived space by enabling 1 2 people within the territory of Japan to look again at the physical, perceived space 2 3 around them unencumbered by the cognitive category of Japan (Brubaker, Loveman, 3 4 and Stamatov 2004). For example, the goal of owning a new home became firmly 4 5 5 embedded within hegemonic life courses in the post-war period (Hirayama and 6 6 Ronald 2008), and the short term cycle of construction and destruction of housing 7 7 provides a large stimulus for Japan's construction industry. However, by shedding 8 the cognitive category of Japan, which has within it any number of naturalized 8 9 prescriptions regarding proper ways of interacting with and placing value on space, 9 10 the value of empty old property can be reassessed. It is here that concerns regarding 10 11 the state's response to 3/11 become fused with his previous project. 11 It is Sakaguchi's invocation of an independent state, and thus a border, that 12 12 13 facilitates this interface between different political projects at different scales, 13 14 making use of international legal frameworks to justify sub-national political 14 15 action. In this sense Sakaguchi's project is an example of the concept of bordering 15 16 being used as a political resource (Perkins and Rumford 2013) and to defamiliarize 16 17 the familiar and imagine different political articulations of space that cut across 17 18 established notions of state boundedness. But what is the status of the politics in 18 19 this example? As Amoore and Hall (2010: 311) argue, artistic interventions of 19 20 this kind raise tricky questions about "how one considers a particular intervention 20 21 to be political, or to have political effects, without engaging in an exercise of 21 22 'what counts' that simply authorizes certain forms of politics." As such it is 22 23 difficult to measure the impact of his project. He has certainly been successful 23 24 in terms of generating media interest. His 2012 book was a best seller, and he 24 25 has gained some traction with the mainstream media, with interviews and review 25 26 pieces appearing in major newspapers including both the Asahi and Yomiuri. In 26 27 an opinion piece for the Asahi, philosopher Takahashi Genichiro went as far as 27 28 likening Sakaguchi's claims to those made by famous figures of Japan's Meiji 28

33 www.yosizaka-award.org/).

34 But to return to the question of politics, it would be easy to dismiss Sakaguchi's 34
35 project as politically insignificant because it does not fit into "what counts" as 35
36 politics; similarly it would be easy to dismiss his project as bordering because it is 36
37 not part of Japan's state bordering practices. However we would be quick to reject 37
38 this evaluation. Sakaguchi's performative invocation of a state, and with it a border, 38
39 becomes not only a method of doing politics, but also a way of interrogating what 39
40 Mouffe (2006) refers to as the "ontological political": the constitutive principles 40
41 of politics itself. Sakaguchi's borderwork fulfills the important political role of 41
42 producing alternative imaginaries of public space and political arrangements, 42
43 which in turn provoke a reconsideration of the naturalized processes that sit in the 43
44 background of our daily lives.

29 restoration in 1868, who also called for a new state in a period of acute crisis 29 30 (Takahashi 2012). Also, Sakaguchi was recently awarded the Second Yoshizaka 30 31 Architecture Award for work that makes interventions in political and economic 31 32 life—quite an achievement for an architect who refuses to build anything (http:// 32

9781472424549.indb 27 2/3/2014 12:27:30 PM

10

11

11

12

13

14

1 Sakaguchi is also involved in imagining a new scalar politics. Sakaguchi's 2 state that rejects property rights, justifies itself via international conventions, and devolves bordering practices to its citizens (all of which go on within an already 4 established nation-state) subverts the nested hierarchies of the Westphalian system 5 by making horizontal connections and the spontaneous production of space 6 possible. Therefore Sakaguchi's ad hoc state draws attention to the contingency of sovereignty, state territory, and established bordering practices. To quote Amoore and Hall (2010: 314) once more, this interruption of the everyday is "the true potential of art's political provocation; to make us notice and look again so that 9 10 nothing is quite as it seems."

12 13 **Concluding Remarks** 14

15 This chapter has sought to bring attention to, and importantly push forward 15 an agenda for, a border studies that embraces vernacularization. Such an 16 agenda shifts emphasis away from the state as the primary borderer of choice 17 and draws attention to other, equally important, borders and actors doing their 18 19 borderwork well away from territorial edges and peripheries. Likewise, seeing 19 20 from the border, rather than looking across borders or seeing like a state, allows 20 21 researchers to take into account the integral relationship between less visible 21 22 and less traditional borders, borderers as well as those who are bordered. Such 22 an agenda also brings connectivity to the forefront of study in such a way that 23 departs from observations of contact and cooperation within what Martinez (1994) 24 25 would term "interdependent" or "integrated" borderlands defined and framed as 25 26 they are by recognizable (and benign) state borders. Taking into account non- 26 state borderworkers doing their borderwork in non-traditional locations, different 27 28 types of borders—state and non-state alike—can be conceptualized as engines 28 or tissues of non-proximate connectivity, placing borders more centrally within 29 30 wider processes of global connectivity. In the final section of the chapter, our 30 31 three dimensions of vernacularization cumulated with a focus on Sakaguchi's 31 32 borderwork in Japan. The example highlighted how borderwork could be 32 33 employed as a political resource in order to challenge institutional failings and 33 inadequacies by the Japanese government in light of the March 2011 triple disaster. 34 35 By evocatively promoting a diffuse and horizontal (non-)state—connecting non- 35 proximate parcels of land within and across the conventional state of Japan—and 36 37 rejecting the institutionalized bordering between public and private property 37 38 ownership often attributed to the traditional Westphalian state model, we showed 38 39 how Sakaguchi's borderwork challenges and subverts the ability of the state to fix 39 40 conventional space and associated scale hierarchies. In other words, focusing on 40 41 border vernacularization (and seeing from the border), has shown how Sakaguchi's 41 42 protest has used borderwork to produce alternative, more spontaneous imaginaries 42 43 of space that uncover and problematize seemingly naturalized and institutionalized 43 44 bordering processes that permeate our daily lives. Overall, and in this regard, we 44

9781472424549 indb 28 2/3/2014 12:27:30 PM

1	hope that putting forward vernacularization as an agenda or framework for border	1
2	studies creates a substantial foundation for researchers to engage in their own	2
3	borderwork across the discipline.	3
4		4
5		5
6	References	6
7		7
8	Amoore, L. 2006. Biometric Borders: Governing Mobilities in the War on Terror.	8
9	Political Geography, 25(3), 336–51.	9
10		10
11	face of the Preemptive Strike. Transactions of the Institute of British	11
12	·	12
13	Amoore, L. and Hall, A. 2010. Border Theatre: On the Arts of Security and	13
14		14
	Amoore, L. and Hall, A. 2013. The Clown at the Gates of the Camp: Sovereignty,	15
16		16
17	Asahi Shimbun. 2013. "Hen" 2013 Sakaguchi Kyōhei-san, Kijima Keiko-san,	17
18	Unno Motoo-san = Okotowariari. 10th June.	18
19	Balibar, E. 2002. <i>Politics and the Other Scene</i> . London: Verso.	19
	Balibar, E. 2004. We, the People of Europe? Reflections on Transnational	20
21	Citizenship. Princeton: Princeton University Press.	21
22	Bauder, H. 2011. Toward a Critical Geography of the Border: Engaging the	22
23		
24	Geographers, 101(5), 1126–39.	24
	BBC 2012. Japan Quake: Loss and Recovery in Numbers [online]. Available	25
26		26
27	Boer, I.E. 2006. Uncertain Territories: Boundaries in Cultural Analysis.	27
28		28
29	Brenner, N. 2004. New State Spaces: Urban Governance and the Rescaling of	29
30	Statehood. Oxford: Oxford University Press.	30
31	Brubaker, R., Loveman, M., and Stamatov, P. 2004. Ethnicity as Cognition. <i>Theory</i>	31
32		32
33	Bude, H. and Durrschmidt, J. 2010. What's Wrong with Globalization? Contra	33
34	Flow Speak—Towards an Existential Turn in the Theory of Globalization.	34
35	European Journal of Social Theory, 13(4), 482–500.	35
36	Cabinet Office 2007. Security in a Global Hub: Establishing the UK's New Border	36
37	Arrangements [online]. Available at: http://webarchive.nationalarchives.gov.	37
38	uk/20071204130052/http://cabinetoffice.gov.uk/upload/assets/www.	38
39	cabinetoffice.gov.uk/publications/reports/border review.pdf.	39
40	Casas-Cortes, M. and Corbarrubias, S. 2010. Drawing Escape Tunnels through	40
41	Borders. An Atlas of Radical Cartography, edited by L. Mogel and A. Bhagat.	41
42		42
43	Cooper, A. (forthcoming). Rethinking Borders: Globalization, Bordering,	43
44	Connectivity. London: Routledge.	44

9781472424549.indb 29 2/3/2014 12:27:30 PM

M. Rovisco and M. Nowicka. Aldershot: Ashgate, 236–255.  Cooper, A. and Perkins, C. 2012. Borders and Status-functions: An Ins Approach to the Study of Borders. European Journal of Social 15(1), 55–71.  Cooper, A. and Rumford, C. 2013. Monumentalising the Border: It through Connectivity. Mobilities, 8(1), 107–24.  Durrschmidt, J. and Taylor, G. 2007. Globalization, Modernity and Social Houndmills: Palgrave.  Forrest, R. and Hirayama, Y. 2009. The Uneven Impact of Neoliber Housing Opportunities. International Journal of Urban and Research, 33(4), 998–1013.  Gschrey, R. 2011. Borderlines: Surveillance, Identification and Artistic Expalong European Borders. Surveillance & Society, 9(1/2), 185–202.  Häkli, J. and Kaplan, D. 2002. Learning from Europe? Borderlands and Geographical Context. Boundaries and Place: European Border Geographical Context D, edited by D. Kaplan and J. Hakli. Lanham: and Littlefield.  Hedetoft, U. 2003. The Global Turn: National Encounters with the World. Aalborg University Press.  Hirayama, Y. and Ronald, R. 2008. Baby-boomers, Baby-busters and Generation: Generational Fractures in Japan's Homeowner Societ Policy and Research, 26(3), 325–342.  Kolossov, V. 2012. Euroborderscapes: State of the Debate. Report 1, Commission.  Konrad, V. and Nicol, H. 2008. Beyond Walls: Re-Inventing the Canada States Borderlands. Aldershot: Ashgate.  Kopper, A. 2012. The Imaginary of Borders: From a Coloring Book to Generations. International Political Sociology, 6, 277–293.  Kramsch, O. T. 2011. Along the Borgesian Frontier: Excavating the Neigh of "Wider Europe." Geopolitics, (16)1, 193–210.  Lahay, G. and Guiraudon, V. 2000. Comparative Perspectives on Border Away from the Border and Outside the State. The Wall Around the Walls Borders and Immigration Controls in North America and Europe, P. Andreas and T. Snyder. New York: Rowman and Littlefield.  Leitner, H. 2004. The Politics of Scale and Networks of Spatial Con Transnational Interurban Networks and the Rescaling of Political Geoin Europe. Scale and Geog	1	Cooper, A. and Rumford, C. 2011. Cosmopolitan Borders: Bordering as	1
4 Cooper, A. and Perkins, C. 2012. Borders and Status-functions: An Ins Approach to the Study of Borders. European Journal of Social 15(1), 55–71.  7 Cooper, A. and Rumford, C. 2013. Monumentalising the Border: In through Connectivity. Mobilities, 8(1), 107–24.  9 Durrschmidt, J. and Taylor, G. 2007. Globalization, Modernity and Social Houndmills: Palgrave.  11 Forrest, R. and Hirayama, Y. 2009. The Uneven Impact of Neoliber Housing Opportunities. International Journal of Urban and Research, 33(4), 998–1013.  12 Gschrey, R. 2011. Borderlines: Surveillance, Identification and Artistic Expansion and European Borders. Surveillance & Society, 9(1/2), 185–202.  13 Häkli, J. and Kaplan, D. 2002. Learning from Europe? Borderlands and Geographical Context. Boundaries and Place: European Border Geographical Context D, edited by D. Kaplan and J. Hakli. Lanham: and Littlefield.  14 Hedetoft, U. 2003. The Global Turn: National Encounters with the World. Alborg University Press.  15 Hirayama, Y. and Ronald, R. 2008. Baby-boomers, Baby-busters and Generation: Generational Fractures in Japan's Homeowner Societ Policy and Research, 26(3), 325–342.  15 Kolossov, V. 2012. Euroborderscapes: State of the Debate. Report 1, Commission.  16 Konrad, V. and Nicol, H. 2008. Beyond Walls: Re-Inventing the Canada States Borderlands. Aldershot: Ashgate.  17 Konrad, V. and Nicol, H. 2008. Beyond Walls: Re-Inventing the Canada States Borderlands. Aldershot: Ashgate.  18 Kopper, A. 2012. The Imaginary of Borders: From a Coloring Book to Canada, International Political Sociology, 6, 277–293.  18 Kramsch, O. T. 2011. Along the Borgessian Frontier: Excavating the Neigh of "Wider Europe." Geopolitics, (16)1, 193–210.  18 Lahav, G. and Guiraudon, V. 2000. Comparative Perspectives on Border Away from the Border and Outside the State. The Wall Around the Walls Borders and Immigration Controls in North America and Europe, P. Andreas and T. Snyder. New York: Rowman and Littlefield.  18 Leitner, H. 2004. The Politics of Scale and Networks of Spatial Co	2	Connectivity. The Ashgate Companion to Cosmopolitanism, edited by	2
Approach to the Study of Borders. European Journal of Social 15(1), 55–71.  Cooper, A. and Rumford, C. 2013. Monumentalising the Border: It through Connectivity. Mobilities, 8(1), 107–24.  Durrschmidt, J. and Taylor, G. 2007. Globalization, Modernity and Social Houndmills: Palgrave.  Forrest, R. and Hirayama, Y. 2009. The Uneven Impact of Neoliber Housing Opportunities. International Journal of Urban and Research, 33(4), 998–1013.  Gschrey, R. 2011. Borderlines: Surveillance, Identification and Artistic Expansions and Geographical Context. Boundaries and Place: European Border Geographical Context D, edited by D. Kaplan and J. Hakli. Lanham: and Littlefield.  Hedetoft, U. 2003. The Global Turn: National Encounters with the World. Alborg University Press.  Hirayama, Y. and Ronald, R. 2008. Baby-boomers, Baby-busters and Generation: Generational Fractures in Japan's Homeowner Societ Policy and Research, 26(3), 325–342.  Kolossov, V. 2012. Euroborderscapes: State of the Debate. Report 1, Commission.  Konrad, V. and Nicol, H. 2008. Beyond Walls: Re-Inventing the Canada States Borderlands. Aldershot: Ashgate.  Kopper, A. 2012. The Imaginary of Borders: From a Coloring Book to C Paintings. International Political Sociology, 6, 277–293.  Kramsch, O.T. 2011. Along the Borgesian Frontier: Excavating the Neigh of "Wider Europe." Geopolitics, (16)1, 193–210.  Lahay, G. and Guiraudon, V. 2000. Comparative Perspectives on Border Away from the Border and Outside the State. The Wall Around the W Borders and Immigration Controls in North America and Europe, P. Andreas and T. Snyder. New York: Rowman and Littlefield.  Leitner, H. 2004. The Politics of Scale and Networks of Spatial Con Transnational Interurban Networks and the Rescaling of Political Gein Europe. Scale and Geographic Inquiry, edited by E. Shep R.B. McMaster. Oxford: Blackwell.  Lyon, D.	3	M. Rovisco and M. Nowicka. Aldershot: Ashgate, 236–255.	3
15(1), 55–71.  7 Cooper, A. and Rumford, C. 2013. Monumentalising the Border: In through Connectivity. <i>Mobilities</i> , 8(1), 107–24.  9 Durrschmidt, J. and Taylor, G. 2007. <i>Globalization, Modernity and Social</i> Houndmills: Palgrave.  16 Forrest, R. and Hirayama, Y. 2009. The Uneven Impact of Neoliber Housing Opportunities. <i>International Journal of Urban and Research</i> , 33(4), 998–1013.  17 Goschrey, R. 2011. Borderlines: Surveillance, Identification and Artistic Expansions and Geographical Context. <i>Boundaries and Place: European Borderlands and Geographical Context D,</i> edited by D. Kaplan and J. Hakli. Lanham: and Littlefield.  18 Hedetoft, U. 2003. <i>The Global Turn: National Encounters with the World</i> . Alborg University Press.  29 Hirayama, Y. and Ronald, R. 2008. Baby-boomers, Baby-busters and Generation: Generational Fractures in Japan's Homeowner Societ <i>Policy and Research</i> , 26(3), 325–342.  29 Kolossov, V. 2012. Euroborderscapes: State of the Debate. Report 1, Commission.  17 Konrad, V. and Nicol, H. 2008. <i>Beyond Walls: Re-Inventing the Canada States Borderlands</i> . Aldershot: Ashgate.  29 Kopper, A. 2012. The Imaginary of Borders: From a Coloring Book to G. Paintings. <i>International Political Sociology</i> , 6, 277–293.  20 Kramsch, O. T. 2011. Along the Borgesian Frontier: Excavating the Neigh of "Wider Europe." <i>Geopolitics</i> , (16)1, 193–210.  21 Kramsch, O. T. 2011. Along the Borgesian Frontier: Excavating the Neigh of "Wider Europe." <i>Geopolitics</i> , (16)1, 193–210.  22 Lahay, G. and Guiraudon, V. 2000. Comparative Perspectives on Border Away from the Border and Outside the State. <i>The Wall Around the W Borders and Immigration Controls in North America and Europe</i> , P. Andreas and T. Snyder. New York: Rowman and Littlefield.  23 Leitner, H. 2004. The Politics of Scale and Networks of Spatial Con Transnational Interurban Networks and the Rescaling of Political Goin Europe. <i>Scale and Geographic Inquiry</i> , edited by E. Shep R.B. McMaster. Oxford: Blackwell.  24 Lyon, D. 2012. Introduction. <i>Liquid Surveillance: A</i>	4	Cooper, A. and Perkins, C. 2012. Borders and Status-functions: An Institutional	4
<ul> <li>7 Cooper, A. and Rumford, C. 2013. Monumentalising the Border: In through Connectivity. Mobilities, 8(1), 107–24.</li> <li>9 Durrschmidt, J. and Taylor, G. 2007. Globalization, Modernity and Social Houndmills: Palgrave.</li> <li>1 Forrest, R. and Hirayama, Y. 2009. The Uneven Impact of Neoliber Housing Opportunities. International Journal of Urban and Research, 33(4), 998–1013.</li> <li>14 Gschrey, R. 2011. Borderlines: Surveillance, Identification and Artistic Expalong European Borders. Surveillance &amp; Society, 9(1/2), 185–202.</li> <li>16 Häkli, J. and Kaplan, D. 2002. Learning from Europe? Borderlands and Geographical Context. Boundaries and Place: European Border Geographical Context D, edited by D. Kaplan and J. Hakli. Lanham: and Littlefield.</li> <li>10 Hedetoft, U. 2003. The Global Turn: National Encounters with the World. Aalborg University Press.</li> <li>11 Hirayama, Y. and Ronald, R. 2008. Baby-boomers, Baby-busters and Generation: Generational Fractures in Japan's Homeowner Societ Policy and Research, 26(3), 325–342.</li> <li>12 Kolossov, V. 2012. Euroborderscapes: State of the Debate. Report 1, Commission.</li> <li>12 Konrad, V. and Nicol, H. 2008. Beyond Walls: Re-Inventing the Canada States Borderlands. Aldershot: Ashgate.</li> <li>13 Konrad, V. and Nicol, H. 2008. Beyond Walls: Reventing the Canada States Borderlands. Aldershot: Ashgate.</li> <li>14 Kopper, A. 2012. The Imaginary of Borders: From a Coloring Book to Generations. International Political Sociology, 6, 277–293.</li> <li>13 Kramsch, O. T. 2011. Along the Borgesian Frontier: Excavating the Neigh of "Wider Europe." Geopolitics, (16)1, 193–210.</li> <li>13 Lahav, G. and Guiraudon, V. 2000. Comparative Perspectives on Border Away from the Border and Outside the State. The Wall Around the Wooders and Immigration Controls in North America and Europe, P. Andreas and T. Snyder. New York: Rowman and Littlefield.</li> <li>14 Leitner, H. 2004. The Politics of Scale and Networks of Spatial Con Transnational Interurban Networks and the R</li></ul>	5	Approach to the Study of Borders. European Journal of Social Theory,	5
through Connectivity. Mobilities, 8(1), 107–24.  burrschmidt, J. and Taylor, G. 2007. Globalization, Modernity and Social Houndmills: Palgrave.  Forrest, R. and Hirayama, Y. 2009. The Uneven Impact of Neoliber Housing Opportunities. International Journal of Urban and Research, 33(4), 998–1013.  Gschrey, R. 2011. Borderlines: Surveillance, Identification and Artistic Expansion and Geographical Context. Boundaries and Place: European Border Geographical Context Dediction and J. Hakli. Lanham: and Littlefield.  Hedetoft, U. 2003. The Global Turn: National Encounters with the World. Alborg University Press.  Hirayama, Y. and Ronald, R. 2008. Baby-boomers, Baby-busters and Generation: Generational Fractures in Japan's Homeowner Societ Policy and Research, 26(3), 325–342.  Kolossov, V. 2012. Euroborderscapes: State of the Debate. Report 1, Commission.  Konrad, V. and Nicol, H. 2008. Beyond Walls: Re-Inventing the Canada States Borderlands. Aldershot: Ashgate.  Kopper, A. 2012. The Imaginary of Borders: From a Coloring Book to Canada States Borderlands. Aldershot: Ashgate.  Kopper, A. 2012. The Imaginary of Borders: From a Coloring Book to Canada States Borderlands. Aldershot: Ashgate.  Kopper, A. 2012. The Imaginary of Borders: From a Coloring Book to Canada States Borderlands. Aldershot: Ashgate.  Kopper, A. 2012. The Imaginary of Borders: From a Coloring Book to Canada States Borderlands. Aldershot: Ashgate.  Kopper, A. 2011. Along the Borgesian Frontier: Excavating the Neigh of "Wider Europe." Geopolitics, (16)1, 193–210.  Lahav, G. and Guiraudon, V. 2000. Comparative Perspectives on Border Away from the Border and Outside the State. The Wall Around the Wall Borders and Immigration Controls in North America and Europe, P. Andreas and T. Snyder. New York: Rowman and Littlefield.  Leitner, H. 2004. The Politics of Scale and Networks of Spatial Con Transnational Interurban Networks and the Rescaling of Political Goin Europe. Scale and Geographic Inquiry, edited by E. Shep R.B. McMaster. Oxford: Blackwell.  Lyon, D. 2	6	15(1), 55–71.	6
9 Durrschmidt, J. and Taylor, G. 2007. Globalization, Modernity and Social Houndmills: Palgrave. 11 Forrest, R. and Hirayama, Y. 2009. The Uneven Impact of Neoliber Housing Opportunities. International Journal of Urban and Research, 33(4), 998–1013. 12 Gschrey, R. 2011. Borderlines: Surveillance, Identification and Artistic Expanding European Borders. Surveillance & Society, 9(1/2), 185–202. 13 Häkli, J. and Kaplan, D. 2002. Learning from Europe? Borderlands and Geographical Context. Boundaries and Place: European Border Geographical Context D, edited by D. Kaplan and J. Hakli. Lanham: and Littlefield. 14 Hedetoft, U. 2003. The Global Turn: National Encounters with the World. 15 Aalborg University Press. 16 Hirayama, Y. and Ronald, R. 2008. Baby-boomers, Baby-busters and Generation: Generational Fractures in Japan's Homeowner Societ Policy and Research, 26(3), 325–342. 16 Kolossov, V. 2012. Euroborderscapes: State of the Debate. Report 1, Commission. 17 Konrad, V. and Nicol, H. 2008. Beyond Walls: Re-Inventing the Canada States Borderlands. Aldershot: Ashgate. 18 Kopper, A. 2012. The Imaginary of Borders: From a Coloring Book to G. Paintings. International Political Sociology, 6, 277–293. 18 Kramsch, O.T. 2011. Along the Borgesian Frontier: Excavating the Neigh of "Wider Europe." Geopolitics, (16)1, 193–210. 18 Lahav, G. and Guiraudon, V. 2000. Comparative Perspectives on Border Away from the Border and Outside the State. The Wall Around the W. Borders and Immigration Controls in North America and Europe, P. Andreas and T. Snyder. New York: Rowman and Littlefield. 18 Leitner, H. 2004. The Politics of Scale and Networks of Spatial Con Transnational Interurban Networks and the Rescaling of Political Go. in Europe. Scale and Geographic Inquiry, edited by E. Shep R.B. McMaster. Oxford: Blackwell. 18 Lyon, D. 2012. Introduction. Liquid Surveillance: A Conversation, G. Z. Bauman and D. Lyon. Cambridge: Polity Press.	7	Cooper, A. and Rumford, C. 2013. Monumentalising the Border: Bordering	7
Houndmills: Palgrave.  Forrest, R. and Hirayama, Y. 2009. The Uneven Impact of Neoliber Housing Opportunities. International Journal of Urban and Research, 33(4), 998–1013.  Gschrey, R. 2011. Borderlines: Surveillance, Identification and Artistic Expalong European Borders. Surveillance & Society, 9(1/2), 185–202.  Häkli, J. and Kaplan, D. 2002. Learning from Europe? Borderlands and Geographical Context. Boundaries and Place: European Border Geographical Context D, edited by D. Kaplan and J. Hakli. Lanham: and Littlefield.  Hedetoft, U. 2003. The Global Turn: National Encounters with the World. Aalborg University Press.  Hirayama, Y. and Ronald, R. 2008. Baby-boomers, Baby-busters and Generation: Generational Fractures in Japan's Homeowner Societ Policy and Research, 26(3), 325–342.  Kolossov, V. 2012. Euroborderscapes: State of the Debate. Report 1, Commission.  Konrad, V. and Nicol, H. 2008. Beyond Walls: Re-Inventing the Canada States Borderlands. Aldershot: Ashgate.  Kopper, A. 2012. The Imaginary of Borders: From a Coloring Book to Comparatings. International Political Sociology, 6, 277–293.  Kramsch, O.T. 2011. Along the Borgesian Frontier: Excavating the Neigh of "Wider Europe." Geopolitics, (16)1, 193–210.  Lahav, G. and Guiraudon, V. 2000. Comparative Perspectives on Border Away from the Border and Outside the State. The Wall Around the Warders and Immigration Controls in North America and Europe, P. Andreas and T. Snyder. New York: Rowman and Littlefield.  Leitner, H. 2004. The Politics of Scale and Networks of Spatial Con Transnational Interurban Networks and the Rescaling of Political Goin Europe. Scale and Geographic Inquiry, edited by E. Shep R. McMaster, Oxford: Blackwell.  Lyon, D. 2012. Introduction. Liquid Surveillance: A Conversation, C. Z. Bauman and D. Lyon. Cambridge: Polity Press.	8	through Connectivity. <i>Mobilities</i> , 8(1), 107–24.	8
Forrest, R. and Hirayama, Y. 2009. The Uneven Impact of Neoliber Housing Opportunities. <i>International Journal of Urban and Research</i> , 33(4), 998–1013.  Geschrey, R. 2011. Borderlines: Surveillance, Identification and Artistic Expalong European Borders. <i>Surveillance &amp; Society</i> , 9(1/2), 185–202.  Häkli, J. and Kaplan, D. 2002. Learning from Europe? Borderlands and Geographical Context. <i>Boundaries and Place: European Border Geographical Context D</i> , edited by D. Kaplan and J. Hakli. Lanham: and Littlefield.  Hedetoft, U. 2003. <i>The Global Turn: National Encounters with the World</i> . Aalborg University Press.  Hirayama, Y. and Ronald, R. 2008. Baby-boomers, Baby-busters and Generation: Generational Fractures in Japan's Homeowner Societ <i>Policy and Research</i> , 26(3), 325–342.  Kolossov, V. 2012. Euroborderscapes: State of the Debate. Report 1, Commission.  Konrad, V. and Nicol, H. 2008. <i>Beyond Walls: Re-Inventing the Canada States Borderlands</i> . Aldershot: Ashgate.  Kopper, A. 2012. The Imaginary of Borders: From a Coloring Book to Compaintings. <i>International Political Sociology</i> , 6, 277–293.  Kramsch, O.T. 2011. Along the Borgesian Frontier: Excavating the Neigh of "Wider Europe." <i>Geopolitics</i> , (16)1, 193–210.  Lahav, G. and Guiraudon, V. 2000. Comparative Perspectives on Border Away from the Border and Outside the State. <i>The Wall Around the Wanders and Immigration Controls in North America and Europe</i> , P. Andreas and T. Snyder. New York: Rowman and Littlefield.  Leitner, H. 2004. The Politics of Scale and Networks of Spatial Con Transnational Interurban Networks and the Rescaling of Political Goin Europe. <i>Scale and Geographic Inquiry</i> , edited by E. Shep R. B. McMaster, Oxford: Blackwell.  Lyon, D. 2012. Introduction. <i>Liquid Surveillance: A Conversation</i> , 62.  Z. Bauman and D. Lyon. Cambridge: Polity Press.	9	Durrschmidt, J. and Taylor, G. 2007. Globalization, Modernity and Social Change.	9
Housing Opportunities. <i>International Journal of Urban and Research</i> , 33(4), 998–1013.  Gschrey, R. 2011. Borderlines: Surveillance, Identification and Artistic Expalong European Borders. <i>Surveillance &amp; Society</i> , 9(1/2), 185–202.  Häkli, J. and Kaplan, D. 2002. Learning from Europe? Borderlands and Geographical Context. <i>Boundaries and Place: European Borde Geographical Context D</i> , edited by D. Kaplan and J. Hakli. Lanham: and Littlefield.  Hedetoff, U. 2003. <i>The Global Turn: National Encounters with the World</i> . Aalborg University Press.  Hirayama, Y. and Ronald, R. 2008. Baby-boomers, Baby-busters and Generation: Generational Fractures in Japan's Homeowner Societ <i>Policy and Research</i> , 26(3), 325–342.  Kolossov, V. 2012. Euroborderscapes: State of the Debate. Report 1, Commission.  Konrad, V. and Nicol, H. 2008. <i>Beyond Walls: Re-Inventing the Canad States Borderlands</i> . Aldershot: Ashgate.  Kopper, A. 2012. The Imaginary of Borders: From a Coloring Book to Canada Paintings. <i>International Political Sociology</i> , 6, 277–293.  Kramsch, O. T. 2011. Along the Borgesian Frontier: Excavating the Neigh of "Wider Europe." <i>Geopolitics</i> , (16)1, 193–210.  Lahav, G. and Guiraudon, V. 2000. Comparative Perspectives on Border Away from the Border and Outside the State. <i>The Wall Around the W Borders and Immigration Controls in North America and Europe</i> , P. Andreas and T. Snyder. New York: Rowman and Littlefield.  Leitner, H. 2004. The Politics of Scale and Networks of Spatial Con Transnational Interurban Networks and the Rescaling of Political Goin Europe. <i>Scale and Geographic Inquiry</i> , edited by E. Shep R.B. McMaster. Oxford: Blackwell.  Lyon, D. 2012. Introduction. <i>Liquid Surveillance: A Conversation</i> , 62 2. Bauman and D. Lyon. Cambridge: Polity Press.	10	Houndmills: Palgrave.	10
Research, 33(4), 998–1013.  Gschrey, R. 2011. Borderlines: Surveillance, Identification and Artistic Expalong European Borders. Surveillance & Society, 9(1/2), 185–202.  Häkli, J. and Kaplan, D. 2002. Learning from Europe? Borderlands and Geographical Context. Boundaries and Place: European Border Geographical Context D, edited by D. Kaplan and J. Hakli. Lanham: and Littlefield.  Hedetoft, U. 2003. The Global Turn: National Encounters with the World. Aalborg University Press.  Hirayama, Y. and Ronald, R. 2008. Baby-boomers, Baby-busters and Generation: Generational Fractures in Japan's Homeowner Societ Policy and Research, 26(3), 325–342.  Kolossov, V. 2012. Euroborderscapes: State of the Debate. Report 1, Commission.  Konrad, V. and Nicol, H. 2008. Beyond Walls: Re-Inventing the Canada States Borderlands. Aldershot: Ashgate.  Kopper, A. 2012. The Imaginary of Borders: From a Coloring Book to Canada Paintings. International Political Sociology, 6, 277–293.  Kramsch, O. T. 2011. Along the Borgesian Frontier: Excavating the Neigh of "Wider Europe." Geopolitics, (16)1, 193–210.  Lahav, G. and Guiraudon, V. 2000. Comparative Perspectives on Border Away from the Border and Outside the State. The Wall Around the Walls Borders and Immigration Controls in North America and Europe, P. Andreas and T. Snyder. New York: Rowman and Littlefield.  Leitner, H. 2004. The Politics of Scale and Networks of Spatial Con Transnational Interurban Networks and the Rescaling of Political Goin Europe. Scale and Geographic Inquiry, edited by E. Shep R.B. McMaster. Oxford: Blackwell.  Lyon, D. 2012. Introduction. Liquid Surveillance: A Conversation, G. Z. Bauman and D. Lyon. Cambridge: Polity Press.	11	Forrest, R. and Hirayama, Y. 2009. The Uneven Impact of Neoliberalism on	11
Gschrey, R. 2011. Borderlines: Surveillance, Identification and Artistic Expalong European Borders. Surveillance & Society, 9(1/2), 185–202.  Häkli, J. and Kaplan, D. 2002. Learning from Europe? Borderlands and Geographical Context. Boundaries and Place: European Border Geographical Context D, edited by D. Kaplan and J. Hakli. Lanham: and Littlefield.  Hedetoft, U. 2003. The Global Turn: National Encounters with the World. Aalborg University Press.  Hirayama, Y. and Ronald, R. 2008. Baby-boomers, Baby-busters and Generation: Generational Fractures in Japan's Homeowner Societ Policy and Research, 26(3), 325–342.  Kolossov, V. 2012. Euroborderscapes: State of the Debate. Report 1, Commission.  Konrad, V. and Nicol, H. 2008. Beyond Walls: Re-Inventing the Canada States Borderlands. Aldershot: Ashgate.  Kopper, A. 2012. The Imaginary of Borders: From a Coloring Book to Capital Europe. Geopolitics, (16)1, 193–210.  Kramsch, O.T. 2011. Along the Borgesian Frontier: Excavating the Neigh of "Wider Europe." Geopolitics, (16)1, 193–210.  Lahav, G. and Guiraudon, V. 2000. Comparative Perspectives on Border Away from the Border and Outside the State. The Wall Around the Walls Borders and Immigration Controls in North America and Europe, P. Andreas and T. Snyder. New York: Rowman and Littlefield.  Leitner, H. 2004. The Politics of Scale and Networks of Spatial Con Transnational Interurban Networks and the Rescaling of Political Goin Europe. Scale and Geographic Inquiry, edited by E. Shep R.B. McMaster. Oxford: Blackwell.  Lyon, D. 2012. Introduction. Liquid Surveillance: A Conversation, G. Z. Bauman and D. Lyon. Cambridge: Polity Press.	12	Housing Opportunities. International Journal of Urban and Regional	12
along European Borders. Surveillance & Society, 9(1/2), 185–202. Häkli, J. and Kaplan, D. 2002. Learning from Europe? Borderlands and Geographical Context. Boundaries and Place: European Border Geographical Context D, edited by D. Kaplan and J. Hakli. Lanham: and Littlefield. Hedetoft, U. 2003. The Global Turn: National Encounters with the World. Aalborg University Press. Hirayama, Y. and Ronald, R. 2008. Baby-boomers, Baby-busters and Generation: Generational Fractures in Japan's Homeowner Societ Policy and Research, 26(3), 325–342. Kolossov, V. 2012. Euroborderscapes: State of the Debate. Report 1, Commission. Konrad, V. and Nicol, H. 2008. Beyond Walls: Re-Inventing the Canada States Borderlands. Aldershot: Ashgate. Kopper, A. 2012. The Imaginary of Borders: From a Coloring Book to C Paintings. International Political Sociology, 6, 277–293. Kramsch, O.T. 2011. Along the Borgesian Frontier: Excavating the Neigh of "Wider Europe." Geopolitics, (16)1, 193–210. Lahav, G. and Guiraudon, V. 2000. Comparative Perspectives on Border Away from the Border and Outside the State. The Wall Around the W Borders and Immigration Controls in North America and Europe, P. Andreas and T. Snyder. New York: Rowman and Littlefield. Leitner, H. 2004. The Politics of Scale and Networks of Spatial Con Transnational Interurban Networks and the Rescaling of Political Go in Europe. Scale and Geographic Inquiry, edited by E. Shep R.B. McMaster. Oxford: Blackwell. Lyon, D. 2012. Introduction. Liquid Surveillance: A Conversation, G. Z. Bauman and D. Lyon. Cambridge: Polity Press.	13	Research, 33(4), 998–1013.	13
<ul> <li>Häkli, J. and Kaplan, D. 2002. Learning from Europe? Borderlands and Geographical Context. Boundaries and Place: European Borded Geographical Context D, edited by D. Kaplan and J. Hakli. Lanham: and Littlefield.</li> <li>Hedetoft, U. 2003. The Global Turn: National Encounters with the World. Aalborg University Press.</li> <li>Hirayama, Y. and Ronald, R. 2008. Baby-boomers, Baby-busters and Generation: Generational Fractures in Japan's Homeowner Societ Policy and Research, 26(3), 325–342.</li> <li>Kolossov, V. 2012. Euroborderscapes: State of the Debate. Report 1, Commission.</li> <li>Konrad, V. and Nicol, H. 2008. Beyond Walls: Re-Inventing the Canada States Borderlands. Aldershot: Ashgate.</li> <li>Kopper, A. 2012. The Imaginary of Borders: From a Coloring Book to Comparitings. International Political Sociology, 6, 277–293.</li> <li>Kramsch, O.T. 2011. Along the Borgesian Frontier: Excavating the Neigh of "Wider Europe." Geopolitics, (16)1, 193–210.</li> <li>Lahav, G. and Guiraudon, V. 2000. Comparative Perspectives on Border Away from the Border and Outside the State. The Wall Around the Worders and Immigration Controls in North America and Europe, P. Andreas and T. Snyder. New York: Rowman and Littlefield.</li> <li>Leitner, H. 2004. The Politics of Scale and Networks of Spatial Con Transnational Interurban Networks and the Rescaling of Political Goin Europe. Scale and Geographic Inquiry, edited by E. Shep R.B. McMaster. Oxford: Blackwell.</li> <li>Lyon, D. 2012. Introduction. Liquid Surveillance: A Conversation, G. Z. Bauman and D. Lyon. Cambridge: Polity Press.</li> </ul>	14	Gschrey, R. 2011. Borderlines: Surveillance, Identification and Artistic Explorations	14
and Geographical Context. Boundaries and Place: European Border Geographical Context D, edited by D. Kaplan and J. Hakli. Lanham: and Littlefield. Hedetoft, U. 2003. The Global Turn: National Encounters with the World. Aalborg University Press. Hirayama, Y. and Ronald, R. 2008. Baby-boomers, Baby-busters and Generation: Generational Fractures in Japan's Homeowner Societ Policy and Research, 26(3), 325–342. Kolossov, V. 2012. Euroborderscapes: State of the Debate. Report 1, Commission. Konrad, V. and Nicol, H. 2008. Beyond Walls: Re-Inventing the Canada States Borderlands. Aldershot: Ashgate. Kopper, A. 2012. The Imaginary of Borders: From a Coloring Book to C Paintings. International Political Sociology, 6, 277–293. Kramsch, O.T. 2011. Along the Borgesian Frontier: Excavating the Neigh of "Wider Europe." Geopolitics, (16)1, 193–210. Lahav, G. and Guiraudon, V. 2000. Comparative Perspectives on Border Away from the Border and Outside the State. The Wall Around the W Borders and Immigration Controls in North America and Europe, P. Andreas and T. Snyder. New York: Rowman and Littlefield. Leitner, H. 2004. The Politics of Scale and Networks of Spatial Con Transnational Interurban Networks and the Rescaling of Political Go in Europe. Scale and Geographic Inquiry, edited by E. Shep R.B. McMaster. Oxford: Blackwell. Lyon, D. 2012. Introduction. Liquid Surveillance: A Conversation, of Z. Bauman and D. Lyon. Cambridge: Polity Press.	15	along European Borders. Surveillance & Society, 9(1/2), 185–202.	15
Geographical Context D, edited by D. Kaplan and J. Hakli. Lanham: and Littlefield. Hedetoft, U. 2003. The Global Turn: National Encounters with the World. Aalborg University Press. Hirayama, Y. and Ronald, R. 2008. Baby-boomers, Baby-busters and Generation: Generational Fractures in Japan's Homeowner Societ Policy and Research, 26(3), 325–342. Kolossov, V. 2012. Euroborderscapes: State of the Debate. Report 1, Commission. Konrad, V. and Nicol, H. 2008. Beyond Walls: Re-Inventing the Canada States Borderlands. Aldershot: Ashgate. Kopper, A. 2012. The Imaginary of Borders: From a Coloring Book to Comparation. International Political Sociology, 6, 277–293. Kramsch, O.T. 2011. Along the Borgesian Frontier: Excavating the Neigh of "Wider Europe." Geopolitics, (16)1, 193–210. Lahav, G. and Guiraudon, V. 2000. Comparative Perspectives on Border Away from the Border and Outside the State. The Wall Around the Wall Borders and Immigration Controls in North America and Europe, P. Andreas and T. Snyder. New York: Rowman and Littlefield. Leitner, H. 2004. The Politics of Scale and Networks of Spatial Con Transnational Interurban Networks and the Rescaling of Political Goin Europe. Scale and Geographic Inquiry, edited by E. Shep R.B. McMaster. Oxford: Blackwell. Lyon, D. 2012. Introduction. Liquid Surveillance: A Conversation, G. Z. Bauman and D. Lyon. Cambridge: Polity Press.	16	Häkli, J. and Kaplan, D. 2002. Learning from Europe? Borderlands in Social	16
and Littlefield. Hedetoft, U. 2003. The Global Turn: National Encounters with the World. Aalborg University Press. Hirayama, Y. and Ronald, R. 2008. Baby-boomers, Baby-busters and Generation: Generational Fractures in Japan's Homeowner Societ Policy and Research, 26(3), 325–342. Kolossov, V. 2012. Euroborderscapes: State of the Debate. Report 1, Commission. Konrad, V. and Nicol, H. 2008. Beyond Walls: Re-Inventing the Canada States Borderlands. Aldershot: Ashgate. Kopper, A. 2012. The Imaginary of Borders: From a Coloring Book to C Paintings. International Political Sociology, 6, 277–293. Kramsch, O.T. 2011. Along the Borgesian Frontier: Excavating the Neigh of "Wider Europe." Geopolitics, (16)1, 193–210. Lahav, G. and Guiraudon, V. 2000. Comparative Perspectives on Border Away from the Border and Outside the State. The Wall Around the W Borders and Immigration Controls in North America and Europe, P. Andreas and T. Snyder. New York: Rowman and Littlefield. Leitner, H. 2004. The Politics of Scale and Networks of Spatial Con Transnational Interurban Networks and the Rescaling of Political Go in Europe. Scale and Geographic Inquiry, edited by E. Shep R.B. McMaster. Oxford: Blackwell. Lyon, D. 2012. Introduction. Liquid Surveillance: A Conversation, of Z. Bauman and D. Lyon. Cambridge: Polity Press.	17	and Geographical Context. Boundaries and Place: European Borderlands in	17
Hedetoft, U. 2003. <i>The Global Turn: National Encounters with the World</i> . Aalborg University Press. Hirayama, Y. and Ronald, R. 2008. Baby-boomers, Baby-busters and Generation: Generational Fractures in Japan's Homeowner Societ <i>Policy and Research</i> , 26(3), 325–342. Kolossov, V. 2012. Euroborderscapes: State of the Debate. Report 1, Commission. Konrad, V. and Nicol, H. 2008. <i>Beyond Walls: Re-Inventing the Canad States Borderlands</i> . Aldershot: Ashgate. Kopper, A. 2012. The Imaginary of Borders: From a Coloring Book to Comparitings. <i>International Political Sociology</i> , 6, 277–293. Kramsch, O.T. 2011. Along the Borgesian Frontier: Excavating the Neigh of "Wider Europe." <i>Geopolitics</i> , (16)1, 193–210. Lahav, G. and Guiraudon, V. 2000. Comparative Perspectives on Border Away from the Border and Outside the State. <i>The Wall Around the W Borders and Immigration Controls in North America and Europe</i> , P. Andreas and T. Snyder. New York: Rowman and Littlefield. Leitner, H. 2004. The Politics of Scale and Networks of Spatial Con Transnational Interurban Networks and the Rescaling of Political Goin Europe. <i>Scale and Geographic Inquiry</i> , edited by E. Shep R.B. McMaster. Oxford: Blackwell. Lyon, D. 2012. Introduction. <i>Liquid Surveillance: A Conversation</i> , 622. Bauman and D. Lyon. Cambridge: Polity Press.	18	Geographical Context D, edited by D. Kaplan and J. Hakli. Lanham: Rowman	18
Aalborg University Press. Hirayama, Y. and Ronald, R. 2008. Baby-boomers, Baby-busters and Generation: Generational Fractures in Japan's Homeowner Societ <i>Policy and Research</i> , 26(3), 325–342. Kolossov, V. 2012. Euroborderscapes: State of the Debate. Report 1, Commission. Konrad, V. and Nicol, H. 2008. <i>Beyond Walls: Re-Inventing the Canad States Borderlands</i> . Aldershot: Ashgate. Kopper, A. 2012. The Imaginary of Borders: From a Coloring Book to Comparitings. <i>International Political Sociology</i> , 6, 277–293. Kramsch, O.T. 2011. Along the Borgesian Frontier: Excavating the Neigh of "Wider Europe." <i>Geopolitics</i> , (16)1, 193–210. Lahav, G. and Guiraudon, V. 2000. Comparative Perspectives on Border Away from the Border and Outside the State. <i>The Wall Around the Worders and Immigration Controls in North America and Europe</i> , P. Andreas and T. Snyder. New York: Rowman and Littlefield. Leitner, H. 2004. The Politics of Scale and Networks of Spatial Con Transnational Interurban Networks and the Rescaling of Political Goin Europe. <i>Scale and Geographic Inquiry</i> , edited by E. Shep R.B. McMaster. Oxford: Blackwell. Lyon, D. 2012. Introduction. <i>Liquid Surveillance: A Conversation</i> , 622. Bauman and D. Lyon. Cambridge: Polity Press.	19	and Littlefield.	19
Generation: Generational Fractures in Japan's Homeowner Society Policy and Research, 26(3), 325–342.  Kolossov, V. 2012. Euroborderscapes: State of the Debate. Report 1, Commission.  Konrad, V. and Nicol, H. 2008. Beyond Walls: Re-Inventing the Canada States Borderlands. Aldershot: Ashgate.  Kopper, A. 2012. The Imaginary of Borders: From a Coloring Book to Compaintings. International Political Sociology, 6, 277–293.  Kramsch, O.T. 2011. Along the Borgesian Frontier: Excavating the Neigh of "Wider Europe." Geopolitics, (16)1, 193–210.  Lahav, G. and Guiraudon, V. 2000. Comparative Perspectives on Border Away from the Border and Outside the State. The Wall Around the Worders and Immigration Controls in North America and Europe, P. Andreas and T. Snyder. New York: Rowman and Littlefield.  Leitner, H. 2004. The Politics of Scale and Networks of Spatial Con Transnational Interurban Networks and the Rescaling of Political Goin Europe. Scale and Geographic Inquiry, edited by E. Shep R.B. McMaster. Oxford: Blackwell.  Lyon, D. 2012. Introduction. Liquid Surveillance: A Conversation, of Z. Bauman and D. Lyon. Cambridge: Polity Press.	20	Hedetoft, U. 2003. The Global Turn: National Encounters with the World. Aalborg:	20
Generation: Generational Fractures in Japan's Homeowner Society Policy and Research, 26(3), 325–342.  Kolossov, V. 2012. Euroborderscapes: State of the Debate. Report 1, 2008. Seyond Walls: Re-Inventing the Canada States Borderlands. Aldershot: Ashgate.  Kopper, A. 2012. The Imaginary of Borders: From a Coloring Book to Canada Paintings. International Political Sociology, 6, 277–293.  Kramsch, O.T. 2011. Along the Borgesian Frontier: Excavating the Neigh of "Wider Europe." Geopolitics, (16)1, 193–210.  Lahav, G. and Guiraudon, V. 2000. Comparative Perspectives on Border Away from the Border and Outside the State. The Wall Around the Wall Borders and Immigration Controls in North America and Europe, P. Andreas and T. Snyder. New York: Rowman and Littlefield.  Leitner, H. 2004. The Politics of Scale and Networks of Spatial Con Transnational Interurban Networks and the Rescaling of Political Goin Europe. Scale and Geographic Inquiry, edited by E. Shep R.B. McMaster. Oxford: Blackwell.  Lyon, D. 2012. Introduction. Liquid Surveillance: A Conversation, G. Z. Bauman and D. Lyon. Cambridge: Polity Press.	21	Aalborg University Press.	21
Policy and Research, 26(3), 325–342.  Kolossov, V. 2012. Euroborderscapes: State of the Debate. Report 1, 2008. Commission.  Konrad, V. and Nicol, H. 2008. Beyond Walls: Re-Inventing the Canada States Borderlands. Aldershot: Ashgate.  Kopper, A. 2012. The Imaginary of Borders: From a Coloring Book to Canada Paintings. International Political Sociology, 6, 277–293.  Kramsch, O.T. 2011. Along the Borgesian Frontier: Excavating the Neigh of "Wider Europe." Geopolitics, (16)1, 193–210.  Lahav, G. and Guiraudon, V. 2000. Comparative Perspectives on Border Away from the Border and Outside the State. The Wall Around the Wash Borders and Immigration Controls in North America and Europe, P. Andreas and T. Snyder. New York: Rowman and Littlefield.  Leitner, H. 2004. The Politics of Scale and Networks of Spatial Con Transnational Interurban Networks and the Rescaling of Political Goin Europe. Scale and Geographic Inquiry, edited by E. Shep R.B. McMaster. Oxford: Blackwell.  Lyon, D. 2012. Introduction. Liquid Surveillance: A Conversation, G. Z. Bauman and D. Lyon. Cambridge: Polity Press.	22	Hirayama, Y. and Ronald, R. 2008. Baby-boomers, Baby-busters and the Lost	
Commission.  Konrad, V. and Nicol, H. 2008. Beyond Walls: Re-Inventing the Canada States Borderlands. Aldershot: Ashgate.  Kopper, A. 2012. The Imaginary of Borders: From a Coloring Book to Canada Paintings. International Political Sociology, 6, 277–293.  Kramsch, O.T. 2011. Along the Borgesian Frontier: Excavating the Neigh of "Wider Europe." Geopolitics, (16)1, 193–210.  Lahav, G. and Guiraudon, V. 2000. Comparative Perspectives on Border Away from the Border and Outside the State. The Wall Around the Wash Borders and Immigration Controls in North America and Europe, P. Andreas and T. Snyder. New York: Rowman and Littlefield.  Leitner, H. 2004. The Politics of Scale and Networks of Spatial Con Transnational Interurban Networks and the Rescaling of Political Goin Europe. Scale and Geographic Inquiry, edited by E. Shep R.B. McMaster. Oxford: Blackwell.  Lyon, D. 2012. Introduction. Liquid Surveillance: A Conversation, 6d Z. Bauman and D. Lyon. Cambridge: Polity Press.	23	Generation: Generational Fractures in Japan's Homeowner Society. Urban	23
Commission.  Konrad, V. and Nicol, H. 2008. Beyond Walls: Re-Inventing the Canada States Borderlands. Aldershot: Ashgate.  Kopper, A. 2012. The Imaginary of Borders: From a Coloring Book to Canada Paintings. International Political Sociology, 6, 277–293.  Kramsch, O.T. 2011. Along the Borgesian Frontier: Excavating the Neigh of "Wider Europe." Geopolitics, (16)1, 193–210.  Lahav, G. and Guiraudon, V. 2000. Comparative Perspectives on Border Away from the Border and Outside the State. The Wall Around the Wall Borders and Immigration Controls in North America and Europe, P. Andreas and T. Snyder. New York: Rowman and Littlefield.  Leitner, H. 2004. The Politics of Scale and Networks of Spatial Con Transnational Interurban Networks and the Rescaling of Political Goin Europe. Scale and Geographic Inquiry, edited by E. Shep R.B. McMaster. Oxford: Blackwell.  Lyon, D. 2012. Introduction. Liquid Surveillance: A Conversation, of Z. Bauman and D. Lyon. Cambridge: Polity Press.	24	Policy and Research, 26(3), 325–342.	24
<ul> <li>Konrad, V. and Nicol, H. 2008. Beyond Walls: Re-Inventing the Canada States Borderlands. Aldershot: Ashgate.</li> <li>Kopper, A. 2012. The Imaginary of Borders: From a Coloring Book to Canada Paintings. International Political Sociology, 6, 277–293.</li> <li>Kramsch, O.T. 2011. Along the Borgesian Frontier: Excavating the Neigh of "Wider Europe." Geopolitics, (16)1, 193–210.</li> <li>Lahav, G. and Guiraudon, V. 2000. Comparative Perspectives on Border Away from the Border and Outside the State. The Wall Around the Wall Borders and Immigration Controls in North America and Europe, P. Andreas and T. Snyder. New York: Rowman and Littlefield.</li> <li>Leitner, H. 2004. The Politics of Scale and Networks of Spatial Con Transnational Interurban Networks and the Rescaling of Political Goin Europe. Scale and Geographic Inquiry, edited by E. Shep R.B. McMaster. Oxford: Blackwell.</li> <li>Lyon, D. 2012. Introduction. Liquid Surveillance: A Conversation, G. Z. Bauman and D. Lyon. Cambridge: Polity Press.</li> </ul>	25	Kolossov, V. 2012. Euroborderscapes: State of the Debate. Report 1, European	25
States Borderlands. Aldershot: Ashgate.  Kopper, A. 2012. The Imaginary of Borders: From a Coloring Book to Coloring Paintings. International Political Sociology, 6, 277–293.  Kramsch, O.T. 2011. Along the Borgesian Frontier: Excavating the Neight of "Wider Europe." Geopolitics, (16)1, 193–210.  Lahav, G. and Guiraudon, V. 2000. Comparative Perspectives on Border Away from the Border and Outside the State. The Wall Around the Words Borders and Immigration Controls in North America and Europe, P. Andreas and T. Snyder. New York: Rowman and Littlefield.  Leitner, H. 2004. The Politics of Scale and Networks of Spatial Con Transnational Interurban Networks and the Rescaling of Political Goin Europe. Scale and Geographic Inquiry, edited by E. Shep R.B. McMaster. Oxford: Blackwell.  Lyon, D. 2012. Introduction. Liquid Surveillance: A Conversation, of Z. Bauman and D. Lyon. Cambridge: Polity Press.	26	Commission.	26
Kopper, A. 2012. The Imaginary of Borders: From a Coloring Book to Coloring Paintings. <i>International Political Sociology</i> , 6, 277–293.  Kramsch, O.T. 2011. Along the Borgesian Frontier: Excavating the Neight of "Wider Europe." <i>Geopolitics</i> , (16)1, 193–210.  Lahav, G. and Guiraudon, V. 2000. Comparative Perspectives on Border Away from the Border and Outside the State. <i>The Wall Around the Wall Borders and Immigration Controls in North America and Europe</i> , P. Andreas and T. Snyder. New York: Rowman and Littlefield.  Leitner, H. 2004. The Politics of Scale and Networks of Spatial Con Transnational Interurban Networks and the Rescaling of Political Goin Europe. <i>Scale and Geographic Inquiry</i> , edited by E. Shept R.B. McMaster. Oxford: Blackwell.  Lyon, D. 2012. Introduction. <i>Liquid Surveillance: A Conversation</i> , 622. Bauman and D. Lyon. Cambridge: Polity Press.	27	Konrad, V. and Nicol, H. 2008. Beyond Walls: Re-Inventing the Canada-United	27
Paintings. International Political Sociology, 6, 277–293.  Kramsch, O.T. 2011. Along the Borgesian Frontier: Excavating the Neight of "Wider Europe." Geopolitics, (16)1, 193–210.  Lahav, G. and Guiraudon, V. 2000. Comparative Perspectives on Border Away from the Border and Outside the State. The Wall Around the W. Borders and Immigration Controls in North America and Europe, P. Andreas and T. Snyder. New York: Rowman and Littlefield.  Leitner, H. 2004. The Politics of Scale and Networks of Spatial Con Transnational Interurban Networks and the Rescaling of Political Goin Europe. Scale and Geographic Inquiry, edited by E. Shep R.B. McMaster. Oxford: Blackwell.  Lyon, D. 2012. Introduction. Liquid Surveillance: A Conversation, 622. Bauman and D. Lyon. Cambridge: Polity Press.	28	States Borderlands. Aldershot: Ashgate.	28
Kramsch, O.T. 2011. Along the Borgesian Frontier: Excavating the Neight of "Wider Europe." <i>Geopolitics</i> , (16)1, 193–210.  Lahav, G. and Guiraudon, V. 2000. Comparative Perspectives on Border Away from the Border and Outside the State. <i>The Wall Around the Wall Borders and Immigration Controls in North America and Europe</i> , P. Andreas and T. Snyder. New York: Rowman and Littlefield.  Leitner, H. 2004. The Politics of Scale and Networks of Spatial Con Transnational Interurban Networks and the Rescaling of Political Goin Europe. <i>Scale and Geographic Inquiry</i> , edited by E. Shep R.B. McMaster. Oxford: Blackwell.  Lyon, D. 2012. Introduction. <i>Liquid Surveillance: A Conversation</i> , 622. Bauman and D. Lyon. Cambridge: Polity Press.	29	Kopper, A. 2012. The Imaginary of Borders: From a Coloring Book to Cezanne's	29
of "Wider Europe." <i>Geopolitics</i> , (16)1, 193–210.  Lahav, G. and Guiraudon, V. 2000. Comparative Perspectives on Border Away from the Border and Outside the State. <i>The Wall Around the W Borders and Immigration Controls in North America and Europe</i> , P. Andreas and T. Snyder. New York: Rowman and Littlefield.  Leitner, H. 2004. The Politics of Scale and Networks of Spatial Con Transnational Interurban Networks and the Rescaling of Political Go in Europe. <i>Scale and Geographic Inquiry</i> , edited by E. Shep R.B. McMaster. Oxford: Blackwell.  Lyon, D. 2012. Introduction. <i>Liquid Surveillance: A Conversation</i> , 6 Z. Bauman and D. Lyon. Cambridge: Polity Press.	30	Paintings. International Political Sociology, 6, 277–293.	30
Away from the Border and Outside the State. <i>The Wall Around the Wall Borders and Immigration Controls in North America and Europe</i> , P. Andreas and T. Snyder. New York: Rowman and Littlefield.  Leitner, H. 2004. The Politics of Scale and Networks of Spatial Con Transnational Interurban Networks and the Rescaling of Political Goin Europe. <i>Scale and Geographic Inquiry</i> , edited by E. Shep R.B. McMaster. Oxford: Blackwell.  Lyon, D. 2012. Introduction. <i>Liquid Surveillance: A Conversation</i> , of Z. Bauman and D. Lyon. Cambridge: Polity Press.	31	Kramsch, O.T. 2011. Along the Borgesian Frontier: Excavating the Neighbourhood	31
Away from the Border and Outside the State. <i>The Wall Around the W Borders and Immigration Controls in North America and Europe</i> , P. Andreas and T. Snyder. New York: Rowman and Littlefield.  Leitner, H. 2004. The Politics of Scale and Networks of Spatial Con Transnational Interurban Networks and the Rescaling of Political Go in Europe. <i>Scale and Geographic Inquiry</i> , edited by E. Shep R.B. McMaster. Oxford: Blackwell.  Lyon, D. 2012. Introduction. <i>Liquid Surveillance: A Conversation</i> , or Z. Bauman and D. Lyon. Cambridge: Polity Press.	32	of "Wider Europe." Geopolitics, (16)1, 193–210.	32
Borders and Immigration Controls in North America and Europe, P. Andreas and T. Snyder. New York: Rowman and Littlefield. Leitner, H. 2004. The Politics of Scale and Networks of Spatial Con Transnational Interurban Networks and the Rescaling of Political Go in Europe. Scale and Geographic Inquiry, edited by E. Shep R.B. McMaster. Oxford: Blackwell. Lyon, D. 2012. Introduction. Liquid Surveillance: A Conversation, of Z. Bauman and D. Lyon. Cambridge: Polity Press.	33	Lahav, G. and Guiraudon, V. 2000. Comparative Perspectives on Border Control:	33
P. Andreas and T. Snyder. New York: Rowman and Littlefield. Leitner, H. 2004. The Politics of Scale and Networks of Spatial Con Transnational Interurban Networks and the Rescaling of Political Go in Europe. Scale and Geographic Inquiry, edited by E. Shep R.B. McMaster. Oxford: Blackwell. Lyon, D. 2012. Introduction. Liquid Surveillance: A Conversation, of Z. Bauman and D. Lyon. Cambridge: Polity Press.	34	Away from the Border and Outside the State. The Wall Around the West: State	34
Transnational Interurban Networks and the Rescaling of Political Go in Europe. <i>Scale and Geographic Inquiry</i> , edited by E. Shep R.B. McMaster. Oxford: Blackwell. Lyon, D. 2012. Introduction. <i>Liquid Surveillance: A Conversation</i> , 6 Z. Bauman and D. Lyon. Cambridge: Polity Press.	35	Borders and Immigration Controls in North America and Europe, edited by	35
Transnational Interurban Networks and the Rescaling of Political Go in Europe. <i>Scale and Geographic Inquiry</i> , edited by E. Shep R.B. McMaster. Oxford: Blackwell. Lyon, D. 2012. Introduction. <i>Liquid Surveillance: A Conversation</i> , of Z. Bauman and D. Lyon. Cambridge: Polity Press.	36	P. Andreas and T. Snyder. New York: Rowman and Littlefield.	36
in Europe. <i>Scale and Geographic Inquiry</i> , edited by E. Shep. R.B. McMaster. Oxford: Blackwell. Lyon, D. 2012. Introduction. <i>Liquid Surveillance: A Conversation</i> , 622. Bauman and D. Lyon. Cambridge: Polity Press.	37	Leitner, H. 2004. The Politics of Scale and Networks of Spatial Connectivity:	
R.B. McMaster. Oxford: Blackwell. Lyon, D. 2012. Introduction. <i>Liquid Surveillance: A Conversation</i> , 62 Z. Bauman and D. Lyon. Cambridge: Polity Press.	38	Transnational Interurban Networks and the Rescaling of Political Governance	38
<ul> <li>Lyon, D. 2012. Introduction. <i>Liquid Surveillance: A Conversation</i>, 6</li> <li>Z. Bauman and D. Lyon. Cambridge: Polity Press.</li> </ul>	39	in Europe. Scale and Geographic Inquiry, edited by E. Sheppard and	39
Z. Bauman and D. Lyon. Cambridge: Polity Press.	40	R.B. McMaster. Oxford: Blackwell.	40
43	41	Lyon, D. 2012. Introduction. Liquid Surveillance: A Conversation, edited by	41
	42	Z. Bauman and D. Lyon. Cambridge: Polity Press.	42
44	43		43
	44		44

9781472424549.indb 30 2/3/2014 12:27:30 PM

1	Luscombe, R. 2009. "Patrol watches Texas–Mexico border from pub in Australia."	1
2	The Guardian, 23rd March. Available at: http://www.guardian.co.uk/world/	2
3	2009/mar/23/texas-mexico-patrol-webcam-australia.	3
4	Martinez, O.J. 1994. The Dynamics of Border Interaction: New Approaches	4
5	to Border Analysis. Global Boundaries: World Boundaries, edited by	5
6	C.H. Schofield. London: Routledge, 1–14.	6
7	Massumi, B. 1993. The Politics of Everyday Fear. Minneapolis: University of	7
8	Minnesota Press.	8
9	Mignolo, W.D. 2000. The Many Faces of Cosmo-polis: Border Thinking and	9
10	Critical Cosmopolitanism. Public Culture, 12(3), 721–48.	10
11	Multiplicity 2005. Borders: The Other Side of Globalisation. Empires, Ruins	11
12	+ Networks: The Transcultural Agenda in Art, edited by McQuire and	12
13	N. Papastergiadis. London: Rivers Oram Press.	13
14	Newman, D. and Paasi, A. 1998. Fences and Neighbours in the Postmodern	14
15	World: Boundary Narratives in Political Geography. Progress in Human	15
16	Geography, 22(9), 186–207.	16
17	Papadopoulos, D., Stephenson, N., and Tsianos, V. 2008. Escape Routes: Control	17
18	and Subversion in the 21st Century. London: Pluto Press.	18
19	Perkins, C. and Rumford, C. 2013. The Politics Of (Un)Fixity and the	19
20	Vernacularization of Borders. Global Society, 27(3), 267–282.	20
21	Purcell, M. 2002. Excavating Lefebvre: The Right to the City and its Urban	21
22	Politics of the Inhabitant. <i>GeoJournal</i> , 58(2–3), 99–108.	22
23	Rosière, S. and Jones, R. 2012. Teichopolitics: Re-considering Globalisation	23
24	Through the Role of Walls and Fences. <i>Geopolitics</i> , 17(1), 217–234.	24
25	Rovisco, M. 2010. Reframing Europe and the Global: Conceptualizing the	
26		26
27	1 ' ' ' ' ' ' ' ' ' ' ' ' ' ' ' ' ' ' '	27
28	Rumford, C. 2006. Borders and Rebordering. Europe and Asia Beyond	28
29	East and West: Towards a New Cosmopolitanism, edited by G. Delanty.	29
30	London: Routledge.	30
31	Rumford, C. 2007. Does Europe have Cosmopolitan Borders? Globalizations,	31
32		32
33	Rumford, C. 2008. Introduction: Citizens and Borderwork in Europe. Space and	
34	<i>Polity</i> , (12)1, 1–12.	34
35	Rumford, C. 2011. Seeing like a Border (contribution to symposium	
36	,	
37	8 1 77 (77	37
38	Rumford, C. 2012. Towards a Multiperspectival Study of Borders.	
39	1 ' ' ' ' ' ' ' ' ' ' ' ' ' ' ' ' ' ' '	39
40	Rumford, C. Towards a Vernacularized Border Studies: The Case of Citizen	40
41	Borderwork. Journal of Borderlands Studies, (forthcoming).	41
	Sakaguchi, K. 2012. Dokuritsu Kokka no Tsukurikata. Tokyo: Kōdansha.	42
43	Scott, J. 1998. Seeing like a State: How Certain Schemes to Improve the Human	43
44	Condition Have Failed. New Haven, CT: Yale University Press.	44

9781472424549.indb 31 2/3/2014 12:27:30 PM

2 3 4 5 6 7 8 9 10	Aldershot: Ashgate. van Schendel, W. 2005. How Borderlands, Illicit Flows, and Territorial States Interlock. <i>Illicit Flows and Criminal Things: States, Borders, and the Other Side of Globalization</i> , edited by W. van Schendel and I. Abraham. Bloomington:	11
12	Indiana University Press, 38–67.	12
13	Walters, W. 2006. Border/Control. European Journal of Social Theory, 9(2),	
14	187–204.	14
15	Walters, W. 2009. Anti-political Economy: Cartographies of "Illegal Immigration"	
16	and the Displacement of the Economy. Cultural Political Economy, edited by	16
17	J. Best and M. Paterson. London: Routledge, 113–138.	17
18	Wastl-Walter, D. 2011. The Ashgate Research Companion to Border Studies.	
19	Farnham: Ashgate Press.	19
20		20
21		21
22		22
23		23
24		24
25		25
26		26
27		27
28		28
29		29
30		30
31		31
32		32
33		33
34		34
35		35
36		36
37		37
38		38
39		39
40		40
41		41
42		42
43		43
44		44

9781472424549.indb 32 2/3/2014 12:27:31 PM

## Chapter 3 1 1 2 2 Policing Borders, Policing Bodies: 3 3 4 4 The Territorial and Biopolitical Roots of 5 5 6 6 **US Immigration Control** 7 7 8 8 Mathew Coleman and Angela Stuesse 9 9 10 10 11 11 12 12 13 13 14 14 Introduction: Lessons from IRCA 15 16 In 1981, the bipartisan US Select Commission on Immigration and Refugee Policy 16 17 (SCIRP)—also known as the Hesburgh Commission—published their much 17 18 anticipated US Immigration Policy and the National Interest. The report detailed the 18 19 impact of refugee policy, legal immigration quotas, and US-bound undocumented 19 20 immigration on what lawmakers described as "social, economic, and political 20 21 conditions in the United States," "demographic trends," "the conduct of foreign 21 22 policy," and "present and projected unemployment in the United States." The 22 23 report makes for strange reading on account of the many interests that were given 23 24 voice in the document. Martin (1982), for example, described the report shortly 24 25 after its release as a largely uncommitted "middle position" on what had been said 25 26 to date by both lawmakers and researchers on the topic of immigration and refugee 26 27 policy—a problem he attributed to the commissioners' broad disagreement over 27 28 key issues such as the demographic and economic consequences of US immigration 28 29 policy. And yet despite its rehashed and sometimes contradictory nature, the 29 30 report did maintain a clear focus on global population growth and on what global 30 31 population pressure could mean for the future of the US as a traditionally white, 31 32 Anglo-Saxon settler colony. For example, the report dwelled at length on "the fact 32 33 that we live in a shrinking and interdependent world" and that "tidal movements 33 34 of people ... propelled by economic forces" necessitate "closing the back door" to 34 35 undocumented immigration (US Select Commission on Immigration and Refugee 35 36 Policy 1981b: 3, 11). In order to make the case for "closing the back door," 36 37 the report enumerated "serious adverse effects" posed by a growing "fugitive 37 38 underground class" of undocumented immigrants driven to the US by population- 38 39 related economic dysfunctionality in Mexico and Central America. These included 39 40 ethnic tension, cultural enclavism, a possible loss of civic culture and cohesion, 40 41 job displacement, wage depression, and rising healthcare as well as education 41 42 costs (US Select Commission on Immigration and Refugee Policy 1981b: 11), 42 43 Most alarmingly, the report argued that widespread lawlessness was a likely effect 43 44 of uncontrolled undocumented migration: 44

9781472424549.indb 33 2/3/2014 12:27:31 PM

2

3

4

5

6 7

1

2

3

4

5

6

7

The presence of substantial numbers of undocumented/illegal aliens in the United States has resulted not only in a disregard for immigration law but in the breaking of minimum wage and occupational safety laws, and statutes against smuggling as well. As long as undocumented migration flouts U.S. immigration law, its most devastating impact may be the disregard it breeds for other U.S. laws. (US Select Commission on Immigration and Refugee Policy 1981b: 42)

8 As the commission wrote elsewhere, it was only via a comprehensive legalization 8 9 program that so-called "shadow" populations of undocumented immigrants 9 10 and the broader rule of law could be rescued (see "Out of the Shadows: The 10 11 Rule of Law Applied" in US Select Commission on Immigration and Refugee 11 12 Policy 1981a: 631–664).

The Hesburgh Commission's strong language on undocumented immigration 13 13 played a very important role in setting immigration legislation during the 1980s 14 15 (Zolberg 2006: 337-381). In particular, the Commission's endorsement of a 15 16 three-pronged approach to fending off the impending legal and demographic 16 17 consequences of US-bound undocumented immigration—enhanced border 17 18 policing, workplace enforcement, and selective legalization—prompted Senator 18 19 Alan Simpson (R-WY) and Representative Romano Mazzoli (D-KY) to re-open 19 20 the immigration reform effort spearheaded by Representative Peter W. Rodino 20 21 (D-NJ) during the Ford and Carter administrations. The Commission's triplet of 21 22 recommendations became the backbone of Simpson and Mazzoli's Immigration 22 23 Reform and Control Act (IRCA), signed into law by President Reagan in 23 24 November 1986. IRCA was notable on several grounds. It was the first major 24 25 immigration law reform bill to move successfully through both the House and the 25 26 Senate in the wake of the 1952 McCarran-Walter Act, and thus stands as one of the 26 27 legislative cornerstones of the post-Chinese Exclusion Act period of immigration 27 28 lawmaking in the US. IRCA was also the first piece of legislation in the US to 28 deal in a substantive fashion with undocumented immigration. But perhaps 29 30 most remarkable about the law was its nearly singular focus on population as a 30 problem deserving of sustained state intervention. As Chock (1995) argues, the 31 32 entire IRCA edifice hinged on the problem of population. Population was a catch- 32 33 all category used broadly by lawmakers during the lead up to IRCA to outline 33 34 the apparently biological—or asocial and ahistorical—nature of undocumented 34 35 immigrants' political, economic, and social practices, as well as the problem 35 of cultural discordance between immigrant and citizen groups and competition 36 37 between them for scarce resources. Although key lawmakers like Senator Simpson 37 38 may have championed the merits of race-free, class-free, and gender-free debate 38 about undocumented immigration, Chock shows that their engagement with 39 40 population in natural history terms, particularly when discussing the problem 40 41 of immigrant acculturation and lawfulness, provided a proxy vocabulary for an 41 42 oftentimes explicitly raced, classed, and gendered account of the various social ills 42 43 and disturbances associated with undocumented immigration. Indeed, as Coleman 43 44 (2008) has outlined elsewhere, IRCA was authored on the back of a wide-ranging, 44

9781472424549.indb 34 2/3/2014 12:27:31 PM

2

3

4

5 6

1 mostly conjectural, biopolitical inventory of resident undocumented immigrants' 2 use of scarce schooling, healthcare, and entitlements resources; resident 3 undocumented migrant populations as potential disease vectors; and, resident 4 undocumented migrants' ethnic and linguistic separatism as a threat to the so-5 called "melting pot" approach to citizenship, as well as to core public values and 6 practices associated with "American" culture.

7 7 It is now commonplace for both supporters and detractors of amnesty to recall 8 IRCA as an overly generous "clean slate" immigration bill. From this standpoint, 8 9 IRCA was an undiscriminating, quick fix legalization law whose major policing 9 10 focus was not on amnesty per se but on increasing the Border Patrol presence along 11 the US-Mexico border so as to prevent future growth in the resident undocumented 12 population. This is true to the extent that IRCA kicked off a period of substantial 12 13 growth in immigration enforcement budgets, most of which was directed at Border 13 14 Patrol resources along the US-Mexico border (Dixon and Gelatt 2005, Dávila, 14 15 Pagán, and Grau 1999). Indeed, IRCA can be understood as an important first major 15 16 salvo in the militarization of the US-Mexico border under the explicit banner of 16 17 immigration control. For example, in the spirit of the Hesburgh Commission's 17 18 emphasis on expanding Border Patrol resources as a necessary condition of 18 19 amnesty, IRCA legislated nearly a billion dollars of additional funding for the 19 20 Immigration and Naturalization Service (INS) for fiscal years 1986 and 1987 (see 20 21 budget data in US House of Representatives Judiciary Committee 1986). The bulk 21 22 of this budget, some 57 percent, was dedicated to border enforcement. This money 22 23 funded a major expansion in the ranks of the Border Patrol, new helicopters 23 24 for most Border Patrol sectors, new surveillance equipment at the US-Mexico 24 25 border, and additional Border Patrol stations, detention facilities, as well as road 25 26 checkpoint installations across the US Southwest (Meyers 2005). This said, IRCA 26 27 comprised much more than border enforcement. As Gonzalez-Baker (1997) 27 28 argues, IRCA struck a balance between the "clean slate" border-centric approach 28 29 and a "firm equities" approach to legalization, meaning that, in addition to beefing 29 30 up the border, the law engineered a carefully policed pathway to regularization, 30 31 and eventually citizenship, for resident undocumented immigrants. In other 31 32 words, IRCA's amnesty process was highly selective and corrective, rather than a 32 33 simple blanket reprieve. For example, the law did not apply to all undocumented 33 34 immigrants but only those deemed lawful, healthy, and economically productive. 34 35 IRCA barred legalization as well as employment authorization for immigrants 35 36 convicted of a crime of moral turpitude, a drug offense, any felony with a term 36 37 of imprisonment exceeding one year, and/or three misdemeanors at any point in 37 38 their lifetime. It also excluded a range of immigrants on public health grounds, 38 39 including HIV/AIDS, tuberculosis and syphilis. And perhaps most importantly, 39 40 the law was conspicuously shaped by what has been called "balanced budget 40 41 conservatism" (Calavita 1996). Significant congressional attention was given to 41 42 ensuring that migrants legalized under IRCA would be economically productive 42 43 and not a drain on taxpayers. This took two principal forms. On the one hand, 43 44 migrants likely to become a public charge—as measured by food stamp and other 44

9781472424549.indb 35 2/3/2014 12:27:32 PM

1 aid use—were for the most part denied legalization. Lawmakers also ensured 2 that "continuous work documentation preference," as it was termed, would be a threshold for legalization, which disadvantaged mostly female undocumented 4 workers employed in the underground domestic services industry (Arp. Dantico. 5 and Zatz 1990). Moreover, IRCA made it more or less impossible for migrants, once granted work authorization, to become a ward of the state, as it prohibited—with some exceptions for the elderly, pregnant, and disabled, and in the event of a life-threatening emergency—newly legalized migrants from drawing on aid and services for a five-year temporary residence trial period. In sum, what "firm equities" meant was that even if the initial steps in the legalization process were 10 11 based on a simple statutory requirement and were thus not per se discretionary, 11 12 later steps included important regulative caveats and bars-to-admission that first 12 13 effectively sorted the population of undocumented immigrants into those eligible 13 and ineligible for work permits, and second, closely regulated this population on 14 15 criminal, health, and economic grounds once admitted. 16 We start this chapter off with the above brief recap of the Hesburgh report and 16 17 IRCA on account of how we understand the immigration reform effort during 17 18 the early 1980s as focused on policing bodies rather than simply borders. For 18 19 us, IRCA highlights in a particularly clear manner the biopolitical aspects of US 19 20 immigration control. By biopolitics we mean techniques of government which 20 21 seek to minimize certain forms of risk or uncertainty at the level of dynamics 21 22 and exchanges within a population, and not simply territorially. This is not how 22 23 IRCA, and indeed US immigration control policy throughout the 1990s, is usually 23 24 interpreted. The dominant critical reading of post-IRCA US immigration policy is 24 25 that lawmakers, concerned about US borders as sites of uncontrolled undocumented 25 26 entry, funded their militarization. Political geographer Joseph Nevins makes this 26 point in his groundbreaking account of the rise of the "gatekeeper state" at the 27 28 US-Mexico border during the 1990s (Nevins 2002). As Nevins puts it, a general 28 29 consensus regarding the "geographical crime" of undocumented entry—literally, 29 migrants' disregard for the territorialization of the law—enabled lawmakers, 30 during the late 1980s and 1990s, to gradually militarize the US-Mexico border 31 32 as well as criminalize undocumented immigration (Nevins 2002: 141). From 32 33 this general theoretical position (see also Dunn 1996, Andreas 2000), IRCA and 33 the decade-long border build-up that the law helped spur is to be understood 34 35 primarily in geopolitical terms as a military-territorial partitioning and/or policing 35 of US borders. Geopolitics, as in controlling access to strategically occupied 36 compartments of topographical space, is clearly part of IRCA's genetic make-up, as 37 38 well as part of its legacy. For example, as noted above, IRCA reinvigorated a series 38 39 of externally-oriented interdiction activities at US borders, and specifically at the 39 40 US-Mexico border. Moreover, that US borders were overwhelmed by unpoliced, 40 41 undocumented entry was certainly a very common refrain for lawmakers 41 42 throughout the frenzied period of immigration lawmaking, bookended on the one 42 43 hand by the formation of SCIRP and on the other hand by IRCA in 1986. And 43

9781472424549.indb 36 2/3/2014 12:27:32 PM

44 still more generally, we agree firmly that the perceived sanctity of legal-territorial 44

2

3

4 5

6

7

8

9

11 12

1 borders in an abstract rule-of-law sense is an extremely important touchstone for 2 immigration reform lawmakers and their publics (Purcell and Nevins 2005). At 3 the same time, our brief summary of IRCA as concerned with the demographic 4 and legal impact of "out of control" undocumented immigrant populations is 5 meant to point out that less explicitly territorial concerns can be woven into legal-6 territorial justifications for immigration law reform. Indeed, what strikes us as 7 most important about IRCA is how the law, but certainly US immigration policy 8 more generally, focused on immigration control as doubly a problem of unpoliced 9 borders and unpoliced populations. This leads us to the position that geopolitics 10 and biopolitics, particularly in the context of research on US immigration 11 enforcement, need to be understood as deeply intertwined, as opposed to distinct, 12 technologies of governance.

In this chapter we seek to close the gap between what we see as competing 13 13 14 geopolitical and biopolitical analyses of US immigration control policy. We 14 15 see this debate as reflecting a more general impasse across the social sciences 15 16 and humanities which insists on biopolitics and geopolitics as opposed models 16 17 of power. Although both can be understood as mechanisms employed by states 17 18 to cope with threat and (in)security, geopolitics and biopolitics are usually 18 19 differentiated on account of their respective concerns for space and time, or what 19 20 we describe here as topography and topology. For example, whereas geopolitics 20 21 is typically characterized as a strategy of territorial control focused on the 21 22 fortification of state-territorial borders (see critique in Agnew 1994), biopolitics 22 23 is usually defined as an abandonment of spatial or territorial control per se due 23 24 to its focus on the "everywhere" management of populations. Indeed, in place of 24 25 the geopolitical focus on partitioning and policing territorial space, biopolitics is 25 26 usually conceptualized as a way of dealing with an anticipated but never quite 26 27 known calendar of possibly destabilizing and/or threatening events, anywhere. In 27 28 other words, whereas geopolitics has been conceptualized as a locational approach 28 29 to security—in terms of a defensive array of barriers to movement, membership, 29 30 exchange, circulation, etc.—biopolitics has been conceptualized non-locationally 30 31 as ensuring that over time certain practices—deemed undesirable—are made less 31 32 and less viable. We hope to undermine this distinction, and in so doing provide 32 33 a hybrid geopolitical and biopolitical account of US immigration control today. 33 34 Our chapter comprises two basic sections. In a first section, we review 34 35 two approaches to the study of borders, which we label "topographical" and 35 36 "topological." Our goal in this section is to point out that while each approach has 36 37 its merits they are largely missing out on what the other has to contribute to border 37 38 studies. In a second section, we focus our argument on present-day immigration 38 39 control policy in the US. We argue that the growth of interior enforcement, away 39 40 from US territorial borders such that any number of routine practices and/or 40

42 can be described as a form of biopolitics in the sense that its strategic goal is 42 43 to destabilize the lived everydays of immigrant laborers to the point that social 43 44 reproduction is impossible. But this does not mean that geopolitical borders 44

41 encounters can result in detention and deportation for undocumented immigrants, 41

9781472424549.indb 37 2/3/2014 12:27:32 PM

are unimportant to immigration enforcement. Indeed, our argument is that the 2 topographical/geopolitical tactic of making the US-Mexico border increasingly 2 hard to cross is an ongoing precondition for the topological/biopolitical strategy of radically increasing levels of day-to-day uncertainty for immigrant populations. 4 5 5 6 6 7 7 Theorizing Borders: Topography, Topology, and Biopolitics 8 8 9 Border studies is not a coherent enterprise. One reason why this is the case is 10 because the field is broadly interdisciplinary. As anthropologists Donnan and 10 11 Wilson suggest in a recent survey, the fact that border studies scholars come from 11 12 across the humanities and social sciences, and that they bring with them a large 12 13 variety of disciplinary best practices, has earned border studies a "fashionable 13 14 branding" in academia. But, as they go on to argue, border studies' interdisciplinarity 14 15 has also tended towards "an uncritical accumulation or juxtaposition of different 15 16 perspectives which in itself did not advance the study of borders very far" (Wilson 16 17 and Donnan 2012: 15). We would add to this problem that border studies has, 17 18 until quite recently, been a mostly empirical undertaking that has prioritized a 18 19 catalogue-style approach to border research at the expense of more theoretically-20 minded claims about how borders work, and why. There are some notable 20 21 exceptions to this claim. One very important case in point is Gloria Anzaldúa's 21 22 groundbreaking account of borders as infrastructures built from contradictory 22 moments of resistance and reconstruction—and moreover her insistence that 23 24 borderlands exceed state territorial borders as such (Anzaldúa 1987). We note also 24 25 Jean Gottmann's pioneering work on borders as psychosomatic geographies caught 25 26 between what he described as opposing geopolitical and geoeconomic logics of 26 closure and openness, respectively (Gottmann 1973). More generally, we recognize 27 28 the significant work of Mexican American/Chicano Studies scholars theorizing the 28 29 US-Mexico cultural borderlands and the power dynamics that saturate everyday 29 30 life there, too often overlooked by those ensconced in disciplinary silos (see, 30 31 for example, Flores 2002, Limón 1994, Paredes 1958, Pérez 1999, Rosas 2012, 31 32 Saldívar 1997, Trujillo 2009, Vélez-Ibañez 1996). But for the most part border 32 33 studies has shied away from this sort of theoretical work, and has instead adopted 33 an area studies approach (see discussion in Paasi 2005, Newman 2006, Newman 34 and Paasi 1998, Kolossov 2005). 36 Border studies' general neglect of theory is, of course, now very much in 36 37 question. Although the descriptive approach to borders remains an important part 37 38 of the field, border studies began to engage in much more theoretically-minded 38 39 research in the late 1990s (Newman 2002). A major theme during this period 39 40 was on the importance of borders as "socially constructed" by groups as well as 40 41 crucial to individual and group identity formation (e.g. Paasi 1996). As a result, it 41

9781472424549.indb 38 2/3/2014 12:27:32 PM

42 is now much more commonplace for border studies scholars to draw on a range 42 43 of theories regarding power, political economy, and social difference to generalize 43 44 about borders. It is also commonplace for border scholars to be at the forefront 44

3 4

5

6 7

8

9

1 of exciting new theoretical innovations on these topics, and moreover for border 2 theory to be at the center of broader debates about empire, law, neoliberalism, and 3 so on. What interests us specifically about the recent theoretical turn in border 4 studies is the disagreement that it has spawned about borders, which as objects of 5 academic scrutiny are arguably more in question today than they were during the 6 reign of descriptive research. Indeed, in the wake of its largely empiricist as well 7 as idiographic past, borders themselves have emerged as "essentially contested concepts" (Connolly 1974) in border studies scholarship.

Our point in raising the problem of borders as "essentially contested" is 9 10 not to clear ground in the name of a new general theory of borders, or to take 10 11 sides. Rather, we see the complexity and openness of the current debate around 11 12 borders (Jones 2009, Rumford 2006) as an opportunity to engage in creative work 12 13 across competing schools of thought concerning specifically how borders work, 13 14 and crucially where we might go about finding them (see various viewpoints on 14 15 offer in Johnson et al. 2011). Perhaps too crudely we see two primary theoretical 15 16 approaches to borders in border studies today. The first approach is topographical. 16 17 By this we mean that borders are theorized as territorially concrete and identifiable 17 18 measures of space. From this standpoint, borders are geopolitical-territorial lines 18 19 of division that describe units of space (or territories) in relation to one another, 19 20 which are themselves characterized by some form of measurable spatial extent or 20 21 reach. This is not to say that a topographical account of borders treats the latter, 21 22 or the spaces that they divide, as quasi-natural realities (Fall 2010). Rather, to 22 23 approach borders topographically is to insist that spaces of differentiation and 23 24 segmentation, if social as well as political economic, are nonetheless materially 24 25 locational in some robust sense. Indeed, a topographical approach to borders 25 26 would conceptualize them as relatively durable architectures without succumbing 26 27 to the "territorial trap" of seeing them as the fixed outer edges of some apparently 27 28 natural social, political, and/or economic container (Agnew 2008).

29 This important distinction between topography and spatial fixity reflects a 29 30 larger concern for the production of place inherent in the concept of topography. 30 31 For example, Katz explains topography as a way of conceptualizing the local and 31 32 non-local aspects of place-making as well as the ongoing conflicts integral to this 32 33 process—which, as she sees it, allows for a dynamic theorization of place amidst a 33 34 larger uneven geography of flows and connections (Katz 2001: 1214, for a similar 34 35 appreciation of topography, see Staeheli and Nagel 2006, Nagar et al. 2002, 35 36 Martin 2005). In this sense, topography does not embrace the idea of place as 36 37 an essential location, in contrast to the abstract place-spanning force field called 37 38 space (see Massey 1991). Nonetheless, in the border studies context, we would 38 39 argue that the topographical approach tends to conceptualize borders as some 39 40 of the most located, most concretized, and most durable of social geographies. 40 41 Even as this literature in general problematizes borders as "social constructions" 41 42 of "insideness" and "outsideness" rather than as natural entities and some have 42 43 insisted we recognize the hybridity and heteroglossia of borderlands, borders 43 44 are on the whole understood from the topographical standpoint in terms of a 44

9781472424549 indb 39 2/3/2014 12:27:32 PM 1 relatively straightforward territorial ontology of inside/outside—and as such are
2 remarkably muscular "social constructions." Moreover, the significant majority
3 of the topographical border studies research has, in our opinion, proceeded much
4 too narrowly in terms of what counts as a border. The focus in this work has been
5 overwhelmingly on one particular category of border and its affirmation of the
6 inside/outside binary: the geopolitical, and sometimes also geophysical, borders
7 separating states.

7

We understand the topographical tendency to see borders as constructed 8 and yet enduring points of division (and connection) between specifically state 9 10 territories as, in large measure, a knock-on effect of the critical geopolitics and 10 11 critical international relations revolutions, which started during the mid-1980s 11 12 (see overview in Kuus 2010). Critical geopolitics and critical international 12 13 relations, despite some considerable differences of opinion, collectively urged a 13 rethinking of, first, the state as a uniform and bounded space, and second, state 14 15 power as a rational enterprise. Although the emphasis in this debate was on 15 16 upsetting established models of state power in mainstream political geography 16 and international relations theory, the problem of state borders was always at 17 18 hand. For example, critical geopolitics and critical international relations scholars 18 pushed for borders to be recast not as simple pedagogic givens in the international 19 20 space "between" states but, crucially, as part of the performative infrastructure 20 of states (Newman 2003). Or, as Agnew noted in the aftermath of the critical 21 22 geopolitics revolution, borders "are not simply practical phenomena that can be 22 taken as a given. They are complex human creations that are perpetually open 23 24 to question" (Agnew 2008: 2). And yet, if we look at political geography and 24 political science literature on borders authored in response to these post-Cold 25 War theoretical innovations, we see very familiar objects of analysis rather than 26 geographies "open to question." A good example of this is the theoretically- 27 28 minded research identified with the "Territory, Identities, Movement" as well 28 as "Identities, Borders, Orders" research groups (Brock 1999, Albert and 29 Brock 1996, Agnew 1999, Albert, Jacobson, and Lapid 2001). This scholarship 30 very usefully undermined conventional approaches to the state and its borders by 31 32 insisting, among other things, that borders are socially created and maintained. 32 33 At the same time, this body of research re-centered our attention on precisely 33 34 inter-state landscapes as preeminently important locations for thinking through 34 35 the precarious materialization of "world-constituting distinctions ... such as 35 36 inside/outside, anarchy/hierarchy, domestic/foreign, self/other, here/there, and so 36 37 on" (Lapid 2001: 11). Put slightly differently, although this literature allowed 37 38 us to shake loose both an essentialist and primordialist approach to borders by 38 querying the unthought inside/outside ontology at the heart of disciplines like 39 40 political geography and international relations, its focus on criticizing this 40 41 "territorialist" ontology paradoxically led to a repetition of borders in terms of 41 42 the problem of state spatiality, albeit under the decidedly less glorious rubric 42 43 of "social construction." Moreover, we note more generally that some of the 43 44 most important work today in border studies theorizes borders primarily in terms 44

9781472424549.indb 40 2/3/2014 12:27:33 PM

2

3 4

5

6 7

8

9

10

11

1 of the external bounding processes constitutive of state spatiality (Diener and 2 Hagen 2010, Donnan and Wilson 2010, Brunet-Jailly 2007). This is, to be clear, 3 not to underplay the importance of borders as locationally robust infrastructures 4 which claim, rather than simply represent, an inside/outside threshold. For 5 example, in the US-Mexico case, which we know better than other cases, the 6 border between these two countries is without doubt a very significant marker 7 of social difference, belonging, and political economic privilege. But it is not 8 the only border at work in terms of the US-Mexico relationship. Moreover, we 9 would argue that the US-Mexico border is matched in its intensity and violence 10 by other sorts of more mobile borders "on the inside" of the US. We will look in 11 more detail at the US-Mexico case study in the following section.

A second, much less dominant, approach to the theoretical study of borders 12 12 13 foregrounds the problem of topology, Topology, broadly, refers to non-planar, 13 14 non-linear, non-territorial, and non-distance based accounts of space and place, 15 and their production (Belcher et al. 2008). A topological approach to the problems 15 16 space and place—the former usually interpreted as general and intrusive, and 16 17 the latter as grounded and bounded—de-differentiates the two such that the 17 18 inside/outside ontology at the heart of the space/place distinction dissolves. As 18 19 Amin explains it, topology concerns "geographies constituted through ... folds, 19 20 undulations, and overlaps that natural and social practices normally assume, 20 21 without any a priori assumption of relations nested in territorial or geometric 21 22 space" (Amin 2002: 389, see also Allen 2009). The concept of topology boils down 22 23 to three basic claims. First, the usual priority placed on propinguity, or nearness, 23 24 when it comes to understanding what happens in a certain site is replaced by 24 25 an emphasis on non-metric connectivity (Amin 2004). Second, topology draws 25 26 attention to the transductive or in-formation quality of social relations in specific 26 27 sites (Dodge and Kitchin 2005). Indeed, topology has been at the center of recent 27 28 debates in political geography on the relationship between power and space, 28 29 largely on account of the ascendency of Actor Network Theory's insistence on 29 30 the contingencies of socio-spatial practice in particular locations (Latour 2005, 30 31 Thrift 2008). Third, and most important for us, topology throws borders into 31 32 question as precisely located infrastructures. The basic point of the topological 32 33 approach, especially for those interested in the coupled problems of power and 33 34 bordering, is that there is indeed no necessary coupling. The concept of topology 34 35 suggests that there is no static and stable material domain called "the social" 35 36 which can be meaningfully divided into units or chunks of space, either vertically 36 37 in terms of "scale" or horizontally in terms of "regions," and which can then be 37 38 used to theorize either the deployment of power or its effects (Woodward 2010, 38 39 Marston, Jones, and Woodward 2005).

We note too that there has been an explosion of work on biopolitics in border 40 studies which has tried to destabilize borders in terms of state-based tactics of areal 41 differentiation and the practice of territorial capture. This trend is obviously of a 42 piece with the research on topology, as above, even if the latter is not always cited. 43 For example, borrowing heavily from Michel Foucault's work on the governance 44

9781472424549.indb 41 2/3/2014 12:27:33 PM

1 of sexuality, scholars have sought to shift the problem of state power away from 2 the surveillance and policing of territory to the mass surveillance and policing 2 of mobile populations. Some of this work uses population alongside territory, in 4 the sense that the governance of populations can be understood as a proxy for 4 5 territorial control and yet as a different way of calculating space (see, for example, Elden 2007). But by far the bulk of the biopolitics research has posed territory as 7 a disappearing object of governance, and territorial control as an outmoded art of governance. Dillon, to pick one of many possible scholars working in this area, 9 has argued, for example, that Foucault's work on biopolitics "opens up an entirely 10 different spatial configuration of security" based on the problem of circulation 10 11 rather than interdiction or distribution (Dillon 2007: 11). As Dillon explains, 11 12 whereas "distribution signals a world to be divided between sovereign territorial 12 political subjects and their competing hegemonies, circulation concerns a world 13 14 understood in terms of the biological structures and functions of species existence 14 15 together with the relations that obtain between species life and all of its contingent 15 local and global correlations" (Dillon 2007: 11). Dillon concludes by noting that 16 17 biopolitics has effected a "shift in the referent object of security from sovereign 17 18 territoriality to life" (Dillon 2007: 11). This basic Foucault-inspired distinction between power in terms of territory 19 19

20 and power in terms of population, as well as the similarly-spirited move noted 20 above towards topology in border studies, has fueled a range of research on the 21 22 changing spatial strategies of immigration enforcement, particularly in the US 22 and European contexts. This work points away from borders in terms of states' 23 territorial edges and to the proliferation of "everyday" borders and immigrant 24 policing within states (Walters 2006b, Walters 2006a, Vaughan-Williams 2009, 25 26 Huysmans 2000, Bigo 2002, Amoore 2005, Parker and Vaughan-Williams 2009). 26 In Bigo's (2001) very provocative turn of phrase, border control has become like 27 a Möbius strip in the sense that it is no longer simply located at states' inside/ 28 outside interface, which itself is increasingly difficult to locate. Importantly, the 29 shift from topography to topology, or from territory to population, does not imply 30 a softening of borders; this is not a cousin of the so-called "borderless worlds" 31 32 research that emerged in the immediate post-Cold War context. If anything, border 32 studies scholars working from the topological and/or biopolitical standpoints have 33 34 theorized borders as, unlike state-territorial borders, constantly consequential in 34 35 their prosaic, topological-biopolitical guise. However, it is certainly the case that 35 36 this research de-emphasizes states' so-called "hard" borders. And here we note a 36 37 difficult logic of substitution at work in much of the topological-biopolitical work 37 on borders. In our opinion too much of the topological research, in trying to carve 38 out room against a strictly topographical and/or geopolitical-territorial approach 39 40 to borders, replaces rather than supplements borders qua state-territorial "edges" 40 with the less located problem of topological and/or biopolitical division. We see 41 42 this logic of substitution more generally in the human geography literature insofar 42 as topographical space is seen more or less calendrically as an antiquated mode of 43 44 analysis for a now mostly defunct period of socio-spatial reality (see discussion 44

9781472424549.indb 42 2/3/2014 12:27:33 PM

2

3

4

5

6 7

8

1 in Coleman 2011, Elden 2011, Latham 2011, Paasi 2011). Rather than overdraw 2 the distinction between the topological and the topographical, and the territorial 3 and the biopolitical, we propose instead investigating their combination. This 4 seems an important move given that, despite the proliferation of new forms of 5 borders and bordering, topographical-territorial borders are far from obsolete 6 (Jones 2012). As Rosière and Jones argue (2012), the "hard" barrier function of 7 borders is arguably now more than ever at work both between and within states, 8 in the form of walls and fences along international borders as much as around 9 gated communities.

10 Our attempt to tack between a topographical tradition focused intently on 10 11 problematizing state-territorial borders and a topological tradition focused on 11 12 elucidating how biopolitical borders work beyond those topographical parameters 12 13 has been deeply influenced by the new mobilities turn in human geography. 13 14 In general this literature has insisted on theorizing the problem of enforced 14 15 immobilization and borders through both topographical and topological lenses, 15 16 or as a problem of geopolitics and biopolitics (Turner 2007). Rather than rehearse 16 17 that field and its debates (see Stuesse and Coleman forthcoming), we want to 17 18 briefly note here our debt on this question to Sandro Mezzadra and Brett Neilson's 18 19 work on the precarity of immigrant labor. We are particularly drawn to Mezzadra 19 20 and Neilson's understanding of immigrant policing as a geographically complex 20 21 strategy which blends external qua exclusive and internal qua modulating modes 21 22 of immigration control. The first thing to note is Mezzadra and Neilson's attention 22 23 to immigrant policing as an obviously geopolitical-topographical problem of state-23 24 territorial borders and interdiction practices. For example, Mezzadra and Neilson 24 25 (2008) emphasize state borders as exclusion-oriented legal-territorial barricades 25 26 which in a very real sense restrict the movement of laboring bodies between still 26 27 importantly territorialized labor markets. At the same time, Mezzadra and Neilson 27 28 note throughout their work that there has been a comprehensive "multiplication of 28 29 borders," and that as a result immigrant policing cannot be reduced to a geography 29 30 of walls and fences. Indeed, in addition to what we might think of as their more 30 31 traditional geopolitical function as spatial barricades, Mezzadra and Neilson 31 32 allow that borders work biopolitically, at the level of the population, and then 32 33 topologically, as in unevenly across space and time. 33

In order to unpack the problem of biopolitical-topological borders, as a 34 supplement to borders in a more straightforward sense, Mezzadra and Neilson 35 draw a parallel between the current detention and deportation regime in Fortress 36 Teurope and so-called "benching" in labor market "body shops." The latter 37 series to a process whereby Indian hi-tech workers abroad are held in reserve 38 by labor market brokers for a period of time so as to raise the price of labor and 39 thereby increase demand (Mezzadra and Neilson 2013: 131–166). Importantly, 40 "benching" is a temporary condition—a "time of forced suspension" or 41 controlled withdrawal"—which applies to select laborers rather than to an entire 42 population or cohort of workers (Mezzadra and Neilson 2013: 136–137). Indeed, 43 Mezzadra and Neilson characterize benching as a form of "differential inclusion" 44

9781472424549.indb 43 2/3/2014 12:27:33 PM

1 which selectively excerpts and then reinserts laborers into specific labor markets, 2 in order to manipulate demand. As they note: "Inclusion, in this perspective, 2 3 is not an unambiguous social good, but a differential system of filtering and 3 4 stratification that functions as a means of hierarchization and control" (Mezzadra 4 5 and Neilson 2008: no page numbers). Mezzadra and Neilson's overall point in 5 comparing immigrant policing in Europe with labor market "benching" is twofold. First, they use the example of labor withdrawal at the heart of the "body shop" 7 phenomenon to propose that the practice of detention and deportation does not 9 necessarily contradict the demand for undocumented labor (see also Mezzadra and 9 10 Neilson 2003 on detention as a "decompression chamber" which places controls 10 11 on labor market incorporation in the context of widespread capital mobility). 11 12 This recalls Nevins' earlier analysis of US-Mexico border enforcement as a sort 12 13 of demographic mop-up in the wake of the US-imposed neoliberalization of 13 14 Mexican labor markets post-NAFTA (Nevins 2002, see also Calavita 1992), and 14 as such suggests an uneasy intimacy—rather than a stark opposition—between 15 economy and security regarding the policing of borders and immigration more 16 generally. Second, and for our purposes perhaps most important, Mezzadra and 17 18 Neilson build on the example of "body shops" to propose a model of immigrant 18 19 labor control deployed within the most privileged spaces of global capitalism, or 19 otherwise in places typically (mis)understood as migrant destinations. As they 20 suggest, detention and deportation is a topological system of forced withdrawal 21 22 from national labor markets which mimics the dis-locating border-crossing 22 geographies of migrants rather than simply the legal-territorial geography of the 23 24 Westphalian state system (see also Mezzadra and Neilson 2003: 8). Indeed, in 24 25 the spirit of Balibar's analysis of borders as shifting zones rather than unbroken 25 26 lines (Balibar 2002: 75-103), Mezzadra and Neilson characterize borders as 26 "cut[ting] across and exceed[ing] existing political spaces." This emphasis on 27 28 the dis-location of border policing away from states' territorial edges leads to 28 a further suggestion that immigrant policing transcends a simple inside/outside 29 logic of interdiction, or of capture and geographic removal. To make this specific 30 point, Mezzadra and Neilson develop the notion of "temporal borders," which 31 32 is essentially the "body shop" equivalent of labor market withdrawal but in the 32 33 realm of detention and deportation (Mezzadra and Neilson 2013: 131-166). 33 34 Temporal borders are not about uniform and enduring interdiction practices and 34 35 infrastructures at states' territorial fringes which systematically sort migrating 35 populations according to what has elsewhere been called an "international police 36 37 of aliens" (Walters 2002). Rather, temporal borders are, like the temporary 37 38 withdrawal characteristic of "body shops," fitful in their enforcement, or not 38 39 always turned on. In sum, the comparison with "body shops" allows Mezzadra and 39 40 Neilson to model immigrant policing as, first, variously located "on the inside," 40 and second, as intermittent. The result is an on-and-off patchwork configuration 41 42 of immigrant policing aimed at resident immigrant populations which is broadly 42 43 consistent with the geopolitical policing of borders, even if thoroughly different 43 44 in its implementation. 44

9781472424549.indb 44 2/3/2014 12:27:34 PM

## 1 Immigration Control Policy in the US, Post-9/11 1 2 2 3 In August 1994 the Border Patrol announced a new border control strategy in the 3 4 US Southwest. The approach, dubbed "prevention through deterrence," expanded 4 5 the use of fencing, vehicle barriers, lighting, and surveillance technology along 5 6 6 the US-Mexico border in order to deter would-be undocumented migrants 7 7 from crossing into the US between official border ports of entry (Nevins 2002, 8 Dunn 1996, Cornelius 1998, Andreas 2000). The "prevention through deterrence" 8 9 strategy was in large part the product of a 1993 Sandia National Laboratories report 10 commissioned by the White House Office on National Drug Control Policy. The 10 11 White House had asked the Lockheed Martin subsidiary to complete a "systematic" 11 12 analysis of the security along the United States/Mexico border between the ports 12 13 of entry and to recommend measures by which control of the border could be 13 14 improved" (cited in US Government Accountability Office 1995: 11). In their 14 15 report, Sandia recommended that the Border Patrol build and manage a multiple 15 16 barrier fence along the most densely urbanized sections of the US-Mexico border 16 17 in order to discourage would-be border crossers as well as channel border crossers 17 18 to less built-up sites along the border where the Border Patrol could then engage in 18 19 mass detention and deportation operations. The Sandia study itself was not entirely 19 20 novel. For example, in 1990 the San Diego Border Patrol sector, in conjunction with 20 21 the Department of Defense, built a 14 mile steel fence along the most urbanized 21 22 section of the California border in order to funnel undocumented migrants away 22 23 from San Diego. Similarly, in 1993, the El Paso Border Patrol sector refocused its 23 24 efforts on so-called "linewatch" duty directly at the US-Mexico border. The El 24 25 Paso strategy was the outcome of a lawsuit against the Border Patrol by students 25 26 and teachers at Bowie High School, near the Bridge of the Americas linking El 26 27 Paso and Ciudad Juárez. The lawsuit alleged that Border Patrol officers were using 27 28 racial profiles to detain suspected undocumented migrants in working class Latino 28 29 neighborhoods adjacent to the border. As part of the settlement between the Border 29 30 Patrol and the school, the sector chief ended the practice of neighborhood patrols 30 31 and focused his resources on deterrent policing directly at the geopolitical border 31 32 between the US and Mexico (Dunn 2010). 32 33 The new "prevention through deterrence" strategy marked a major break with 33 34 past Border Patrol practice. With the exception of the small-scale experiments 34 35 in San Diego and El Paso, noted above, the US-Mexico border had not been a 35 36 priority enforcement site for the Border Patrol. For example, the wall and fence 36 37 infrastructure that is now all-pervasive at the border was more or less non-existent 37 38 when the Sandia report was published. Moreover, the Border Patrol's primary 38 39 enforcement focus had been on apprehending undocumented immigrants in 39 40 the US interior; preventive enforcement based on the massing of Border Patrol 40 41 officers and resources between ports of entry on the US-Mexico border was a 41 42 relatively untested strategy. Indeed, in addition to policing neighborhoods and bus 42 43 stops near the border for suspected undocumented migrants, the Border Patrol's 43

9781472424549.indb 45 2/3/2014 12:27:34 PM

44 primary focus had been on inspecting vehicles and passengers during roving traffic 44

1 enforcement operations away from the border, as well as at fixed and temporary
2 traffic checkpoints on key highways leading north from the US-Mexico border (this
3 continues to be an important aspect of Border Patrol strategy, see Stuesse 2010a,
4 Heyman 2010). The rationale for traffic enforcement-based border control was
5 that there were far fewer miles of road to patrol than miles of border, and that the
6 Border Patrol could concentrate its officers at strategic transportation chokepoints
7 north of the border, which a majority of undocumented crossers would be forced
8 to use in order to reach destinations in the US interior.
8

Other factors also encouraged the traffic enforcement approach to border 9 9 10 control. For example, the Border Patrol had been awarded an exceptionally broad 10 authority to stop cars and ask drivers as well as passengers about their legal 11 status. This power was rooted in a series of Supreme Court rulings in the mid- 12 1970s which significantly reinterpreted Fourth Amendment protections against 13 unreasonable search and seizure for drivers and passengers throughout a so-called 14 "border region" defined by the court as a 100-mile-deep swath of land adjacent to 15 16 the US-Mexico border. In the landmark case *United States v. Brignoni-Ponce*, the 16 court allowed Border Patrol officers to use "Mexican appearance" as a key factor 17 18 in deciding whether or not to stop a vehicle and ask the driver as well as passengers 18 about their legal status. The Border Patrol had been granted this authority on 19 account of their claim that traffic enforcement north of the US-Mexico border was 20 21 the lynchpin of US border control policy and that without race-based criteria for 21 22 making traffic stops—on the basis of an apparent correlation between "looking 22 Mexican" and legal status—US border control policy would effectively collapse. 23 The importance of the "prevention through deterrence" strategy is hard to 24 24 underestimate. As Nevins has explored in detail in his research, the shift away 25 from interior enforcement to border enforcement per se in the mid-1990s meant 26 that the earlier site-specific border control experiments in San Diego and El Paso 27 quickly morphed into officially sanctioned show-of-force operations in all major 28 urban centers along the US-Mexico border. This entailed a huge increase in the 29 annual US border control budget, which more than doubled during the 1990s 30 (Dixon and Gelatt 2005). One important knock-on effect of this change in policy 31 32 was a "balloon effect" in which undocumented migrants were forced away from 32 33 urban areas into more rugged terrain (Madsen 2007, Cornelius 2001). Indeed, by 33

34 the end of the 1990s undocumented immigrants crossing the US–Mexico border 34 were far more likely to do so at remote locations away from more traditional urban 35

40 border deaths due to exhaustion and dehydration, which by some accounts tripled 40 41 as a result of the new policy (Eschbach, Hagan, and Rodríguez 2003, Massey, 41

42 Durand, and Malone 2002, Androff and Tavassoli 2012).

Despite the significant changes in border control policy brought about by 43 the mid-1990s "prevention through deterrence" strategy, this period of border 44

9781472424549.indb 46 2/3/2014 12:27:34 PM

1 militarization was arguably but an opening act for a more recent round of fence 2 and wall construction at the US-Mexico border. Indeed, what happened during 2 3 the 1990s at the US-Mexico border pales in comparison to the fence- and wall-3 4 building spree that happened at the border in the wake of the September 11 terrorist 4 5 5 attacks, which, among other things, suggests that state borders as such are hardly 6 relics of some bygone era (O'Dowd 2010, Anderson 2002). The Border Patrol has, 6 7 7 since 2001, opted for a risk-based approach to border control in the US Southwest. 8 This strategy has focused on human resources, and in particular on intelligence 8 9 gathering as well as the mobile deployment of special operations teams to 9 10 manage challenges at the border as they develop (see, for example, US Border 10 11 Patrol 2012a, US Government Accountability Office 2012). The Border Patrol's 11 12 new risk-management approach in part reflects its now cautious endorsement of 12 13 "prevention through deterrence." For example, there is now compelling evidence 13 14 that, on the whole, the primary impact of "prevention through deterrence" has 14 15 been to increase the costs and dangers of undocumented entry rather than reduce 15 16 undocumented entry as such (Massey et al. 2002, Cornelius 2001). Moreover, 16 17 studies suggest that the strategy actually decreased the odds of being apprehended 17 18 by the Border Patrol, as a result of the increased use of professional smugglers 18 19 as well as the remoteness of passable parts of the border for both undocumented 19 20 migrants and Border Patrol officers (Massey and Singer 1995, Massey 2005, 20 21 Spener 2009). Nonetheless, the focus on preventive infrastructure started as a 21 22 result of the 1994 strategy, initially part of the glossy-format packaging of Border 22 23 Patrol strategy in the US Southwest (see, for example, Andreas 1998), is perhaps 23 24 24 more now than ever central to overall Border Patrol strategy. Since 2005 and the launch of the so-called "Secure Border Initiative" (SBI) 25 26 in the US Southwest, tactical infrastructure appropriations for fence- and wall- 26 27 building have reached historic highs (Rosenblum 2013: 15-16). As a result, 27 28 since 2005 the number of miles of pedestrian fences and vehicle barricades at 28 29 the US-Mexico border has more than quadrupled and tripled respectively (US 29 30 Government Accountability Office 2009, US General Accountability Office 2010). 30 31 Some version of a border wall or fence—from simple vehicle barriers and the 31 32 traditional "landing mat" fencing to comprehensive bollard-style walls and triple 32 33 layer Sandia-style fences (for an inventory, see Madsen 2011)—is now virtually 33 34 continuous across California, Arizona, and New Mexico, where the bulk of the 34 35 now nearly 700 miles of fencing and barriers has been installed. In other words, 35 36 whereas "prevention through deterrence" was mostly an urban practice during 36 37 the 1990s, it now has a much broader geographical reach. It is also important to 37 38 note that the ranks of the Border Patrol have grown massively since 2006 in order 38 39 to deal with unfenced and unwalled sections of the border. For example, Border 39 40 Patrol staffing in the US Southwest has roughly doubled since 2005, with the 40 41 large majority of this increase targeted for the Texas-Mexico border where border 41 42 fencing is not widely used (18,500 of 21,100 agents are assigned to the nine US 42 43 Southwest Border Patrol sectors, as of 2012; 7,700 of 14,700 agents stationed in 43

9781472424549.indb 47 2/3/2014 12:27:34 PM

44 the US Southwest are based in Texas; see US Border Patrol 2012b).

The newest component of "prevention through deterrence" at the US-Mexico 1 2 border is a practice that a recent comprehensive review of US Border Patrol strategy refers to as "consequences enforcement" (Meissner et al. 2012: 31–33). 4 The goal of this new program is to reduce future undocumented entry by increasing 5 the financial, psychological, and legal costs as well as social hardships associated 6 with apprehension by the Border Patrol in the US-Mexico border zone. The key components of the new "consequences enforcement" approach include: the criminal prosecution of repeat undocumented entrants as felony offenders in the federal court system (Slack et al. 2013); mandatory detention for non-Mexicans caught 10 at the border while they wait for a first immigration hearing; the expanded use of 10 expedited removal (which allows for the extra-judicial removal of undocumented 11 12 migrants caught within 100 miles of the border) (Coleman 2012a); increased 12 13 use of repatriation flights to Mexico; and among other aspects, so-called "alien 13 transfer" for first-time entrants (which allows undocumented Mexican nationals 14 15 to be deported through border ports of entry far removed from where they were 15 apprehended) (De León 2013). The major shift here is away from the practice 16 17 of so-called "voluntary return"—whereby those caught by the Border Patrol in 17 18 the US-Mexico border region are allowed to return to their countries of origin, 18 usually Mexico, without legal or other consequences if they waive their right to 19 appear before an immigration judge. In place of "voluntary return," which is now 20 21 increasingly limited to humanitarian cases and/or for unaccompanied minors, 21 22 the new "consequences enforcement" model makes expanded use of detention 22 and typically enforces the maximum discretionary legal penalties associated with 23 undocumented entry. "Voluntary return" cases have all but disappeared over the 24 past decade, from 77 percent of all border region enforcement cases in 2005 to 14 25 percent in 2012. Similarly, the percentage of border region enforcement cases 26 involving formal criminal charges, formal deportation, as well as lateral or remote 27 28 repatriation jumped from 23 percent of all cases in 2005 to 86 percent of all cases 28 in 2012 (Rosenblum 2013: 6–10). 30 US immigration control strategy is still very much about the practice 30 of border control at the US-Mexico border, an important reminder that the 31 32 regulation of migrant mobility is an enduring component of states' geopolitical- 32 33 territorial authority. Yet, we should not assume a simple identity between border 33 enforcement and immigration enforcement in the US case. Indeed, a geopolitical- 34 35 territorial focus on the border and the problem of border control cannot come at 35 36 the expense of an analysis of what we see as perhaps the most important trend 36 37 in US immigration strategy since 2001: the implosion of immigration policing 37 38 into the US interior as well as its dispersal across an uneven patchwork of state 38 39 and local law enforcement agencies (LEAs) (Coleman 2007b, Coleman 2007a, 39 40 Coleman 2009, Chavez and Provine 2009, Gilbert 2009, Golash-Boza 2013, 40 41 Heyman 2010, Hiemstra 2010, Manges Douglas and Sáenz 2013, Nuñez and 41 42 Heyman 2007, Varsanyi 2008a, Varsanyi 2008b, Wells 2004, Stuesse 2010b, 42 43 Walker and Leitner 2011). This development mirrors a similar de-bordering (or 43

9781472424549.indb 48 2/3/2014 12:27:34 PM

44 re-bordering) of immigration enforcement in the European context (e.g. Bigo and 44

3

4 5

6 7

8

9

1 Guild 2005, Castañeda 2010), and in general demonstrates that everyday spaces 2 away from state borders are increasingly important sites of immigrant surveillance 3 and regulation immigration authorities.

There is not the space to go into great detail about these developments, so 5 instead we offer a quick bird's eye view of this process over the past two decades 6 or so. The growth of US immigration enforcement in formally non-border spaces 7 can be traced to federal laws passed in the 1990s, co-terminus with the growth 8 in prison-building in the US, which restructured civil immigration penalties for 9 convicted non-citizens. By the end of the 1990s lawmakers mandated detention and 10 deportation for a range of non-citizen felony, misdemeanor, and minor infraction 11 offenders newly defined in immigration statute in the aggregate as "aggravated" 11 12 felons." The result was a significant growth in the number of non-citizen 12 13 administrative detainees and a spike in deportations in the late 1990s. However, 13 14 much more important for the expansion of interior immigration enforcement 14 15 has been the post-2001 devolution of immigration authority to non-federal law 15 16 enforcement agencies. Prior to 2001, even if localities enforced the criminal 16 17 provisions of the Immigration and Nationality Act (INA) (i.e. crimes triggering 17 18 deportation by federal authorities), the civil aspects of the INA (i.e. relating to 18 19 immigration status) were deemed off-limits to non-federal authorities (Seghetti, 19 20 Viña, and Ester 2006). This is no longer the case. For example, a range of programs 20 21 now allow non-federal officers to act as proxy immigration enforcement agents in 21 22 the interior on behalf of federal immigration authorities. The two most important 22 23 are the 287(g) and the Secure Communities programs. Although hard detention 23 24 and deportation data on these programs is difficult to nail down, the data that is 24 25 available suggests that since 2002, but for the most part since 2006, millions of 25 26 individuals have been identified as deportable under these programs and that, of 26 27 this total, several hundred-thousand individuals, at a minimum, have been formally 27 28 deported (Immigration and Customs Enforcement 2013b, Rosenblum 2012, 28 29 Immigration and Customs Enforcement 2013a). The 287(g) authority, available 29 30 in theory since 1996 but implemented only as of 2002, allows state and local 30 31 police to investigate immigration cases and make immigration arrests on behalf 31 32 of federal authorities. Since 2002, 287(g) has taken two basic forms: roving 32 33 operations in which police ask for immigration status during the course of 33 34 routine patrolling or, more commonly, an interview procedure for suspected 34 35 undocumented immigrants booked into state and/or local jails as a result of routine 35 36 police work. The Secure Communities program is a variation on this second form 36 37 of 287(g) policing in that it allows non-federal police to run a biometric status 37 38 check on suspected undocumented immigrants booked into custody.

38 39 There are some important differences between the 287(g) and Secure 39 40 Communities programs. The biggest operational difference is that the Secure 40 41 Communities program does not ensure that identified undocumented individuals 41 42 will be deported; the 287(g) program, in contrast, more or less guarantees a closed 42 43 custody chain between local and/or state police and federal officials. Another 43 44 important difference is coverage. For example, the 287(g) program is currently 44

9781472424549 indb 49 2/3/2014 12:27:35 PM

1 operative in just 36 jurisdictions, which represents approximately a 50 percent 2 reduction from the program's high point several years ago (Coleman 2009). In 3 contrast, the Secure Communities program is now operational in each of the 3,144 4 counties in the US, mostly via sheriff's offices. But despite these differences there 5 are some important consistencies between the two programs. We will emphasize 6 three. First, what is important about both the 287(g) and Secure Communities programs is that they allow local authorities to hold an individual so that even when local charges run their course the individual in question is not released. 9 Indeed, an important operational characteristic shared by 287(g) and Secure 9 10 Communities is that they allow individuals to be held by the state continuously, in 10 11 relation to first, criminal charges, and second, civil immigration charges, in a way 11 12 that was literally unheard of 10 years ago. A second important characteristic that links the two programs is their focus 13 13 14 on non-criminal arrests. This is apparently contradictory in the sense that both 14 15 programs now require some form of criminal suspicion and arrest on local or 15 16 state charges, i.e. not on immigration grounds alone, before an immigration 16 17 investigation can be started. However, being booked into custody by local and/17 18 or state police with either 287(g) or Secure Communities authority should not be 18 confused with conviction or criminality per se. For example, since 2006 regularly 19 20 more than 50 percent of the deportee population arrested under the 287(g) program 20 21 has not had any criminal charges pending when they were deported. Moreover, 21 22 if we were to include other lesser offenses such as public order crimes, illegal 22 entry, false citizenship claims, non-payment of alimony, resisting arrest, driving 23 24 without a license, and such, we would see that those charged with serious crimes 24 25 rarely exceeds 35 percent of the 287(g) program's total deportee population 25 26 (Rosenblum 2012: 32). This trend holds also for Secure Communities, although 26 given its nationwide operability far more individuals are affected. For example, 27 28 cumulative data for 2008 through 2012 shows that less than 50 percent of the 28 29 individuals deported under Secure Communities can be characterized as 29 serious offenders. Moreover, nationwide nearly 25 percent of the program's 30 deportees are removed under non-criminal grounds (Immigration and Customs 31 32 Enforcement 2013b). 33 Third, and for us by far most important, 287(g) and Secure Communities 33 34 partners regularly use traffic violations and traffic enforcement to stop individuals 34 35 and ask about their status (Coleman 2012b). This represents a return, but in a much 35 36 more spatially extensive way, to the Border Patrol's traffic-based enforcement 36 in the US-Mexico border region prior to the "prevention through deterrence" 37 policy, as discussed above. Indeed, it is while undocumented immigrants are on 38 39 the move, between non-work spaces (shops, churches, homes, child care centers, 39 40 recreational facilities, etc.) and worksites, that programs like 287(g) and Secure 40 41 Communities make their largest impact (Stuesse and Coleman forthcoming, 41

9781472424549.indb 50 2/3/2014 12:27:35 PM

42 Coleman and Kocher 2011). Accordingly, we characterize the focus on immigrant 42 "automobility" under both 287(g) and Secure Communities enforcement as an 43 "entrapment" strategy (Nuñez and Heyman 2007, Ortiz 2000, Stuesse 2010a) 44

3

4 5

6

7

8

14

1 focused on immigrant social reproduction, and with class/race stratification 2 as an outcome. By entrapment we mean that traffic enforcement is saturated in 3 immigrant neighborhoods over long periods of time, deployed on feeder roads 4 connecting significant immigrant communities to larger cross-town arteries during 5 commuting hours, and is more concerned with alienage than motoring infractions. 6 As a result, simple social reproduction—the unpaid work required to literally 7 stay alive, which in most US cities today is intimately dependent on automobile 8 use—is recast as an increasingly risky set of practices, with detention and 9 deportation by local and/or state proxies an ever-present possibility. Gilbert refers 10 to this sort of re-bordering away from state borders per se, we think productively, 11 as a strategy of "incapacitation" (Gilbert 2009, see also Coutin 2010b on the 11 12 increasing "inviability" of immigrant life in the US); De Genova refers to this 12 13 problem slightly differently as the everyday grind of deportability for resident 13 14 undocumented communities (De Genova 2002).

Our overall point in this overview is that contemporary US immigration control 15 16 is constituted through two important sets of practices. On the one hand, since 16 17 the mid-1990s, border control in a topographical sense has become an important 17 18 part of overall US immigration control strategy, with the US-Mexico border a 18 19 particular point of focus. It should be stressed that this is a recent development, 19 20 which is indeed part of a global trend towards hardened geopolitical territories 20 21 since the end of the Cold War (Jones 2012). On the other hand, in the wake of 21 22 the militarization of the US-Mexico border, brought about by the "prevention 22 23 through deterrence" doctrine, US immigration control has also become a much 23 24 more general topological, or unlocatable, problem focused on everyday immigrant 24 25 life in the US interior. As we hinted at briefly above, this is suggestive of earlier 25 26 policing tactics by the Border Patrol in the US-Mexico border zone, but taking 26 27 place at an unprecedented scale. However, there is far more to this than simply 27 28 two discrete undercurrents to US immigration control. Indeed, we propose that 28 29 the geopolitical and biopolitical, or topographical and topological, aspects of US 29 30 immigration control together constitute a condition that might be best referred to 30 31 as "borders behind a border" (Leerkes, Leach, and Bachmeier 2012). For example, 31 32 the geopolitical fortification of the US-Mexico border has a generally "hard" 32 33 carceral function: in making the border much more dangerous, the "prevention 33 34 through deterrence" strategy has effectively turned the US into a "zone of 34 35 confinement" (Coutin 2010a) which is both difficult to enter and exit (if re-entry is 35 36 intended). It is within this generally geopolitical or territorial mode of immigration 36 37 control qua confinement that we think the more recent turn to interior enforcement 37 38 is best theorized. Here we think the appropriate analogy is to the relationship 38 39 between border control and legalization during the early 1980s, as we explored 39 40 briefly in our introduction, in which amnesty was understood as dependent on 40 41 border enforcement. But today this relationship is turned inside out and upside 41 42 down in the sense that the very immigrant enclave communities that laws like 42 43 IRCA sought to regularize are now being created by the confluence of border 43 44 and interior enforcement working together. Indeed, we see the relatively new turn 44

2/3/2014 12:27:35 PM 9781472424549 indb 51

1 to interior enforcement, as benchmarked by programs like 287(g) and Secure 2 Communities, as promoting irregularization. The 287(g) and Secure Communities 2 programs encourage the growth of what was referred to during the lead-up to 4 IRCA as "shadow populations"—that is undocumented communities cut 5 off in social reproduction terms from the rest of the US, and as such largely 6 invisibilized, even as they remain confined in the US as a crucial constituent of the 7 contemporary American workforce. In this sense, we see the growth of "shadow populations" largely as an instance of immigrant social control, rather than, for example, a concerted attempt to reach down into the social ganglia of the US population and deport all undocumented migrants—and then keep them out via 10 11 fortified geopolitical borders. Much has been made of the apparent US strategy 11 12 to deport 100 percent of the resident undocumented immigrant population (see, 12 13 for example, the so-called "Endgame" strategy sketched out in Department of 13 Homeland Security 2010), but for us this is a rhetorical flourish. 15 What we understand is transpiring today at the crossroads of geopolitical and 15 biopolitical immigration control is the production of a "softer" form of social, 16 economic, and political deportation within the US interior—at least in relation 17 18 to the "hard" cement and steel of the US-Mexico border. We are not saying that 18 deportation no longer takes the classic form of territorial banishment, but that 19 20 interior enforcement in the main works by using the looming threat of territorial 20 banishment as a result of traffic enforcement and other social reproduction-specific 21 22 policing, in conjunction with the specter of lethal geopolitical infrastructures like 22 23 the US-Mexico border, to regulate the ways in which resident undocumented 23 24 immigrant communities learn to socially reproduce as well as work. Insofar as the 24 25 result is a form of deportation within which targets immigrant social reproduction, 25 26 this is a paradoxical mode of deportation without the usual emphasis on physical 26 27 territorial removal. In sum, the geopolitical and biopolitical designs at the heart 27 28 of US immigration control come together to produce a sort of exteriorized inside 28 rather than a simply exteriorized outside. 29 30 30 31 31 32 Conclusion: Borders are Not Everywhere 32 33 33 34 In this chapter, we have argued that topography and topology, as well as geopolitics 34 and biopolitics, should not be read as opposed and antithetical "rule sets" for 35 modeling how borders work, and why. We have explored this question theoretically, 36 with reference to the split between topographical and topological research on 37 38 borders, but also empirically in terms of the US-Mexico case study, which shows 38 39 that US immigration control leans heavily on both geopolitical and biopolitical, 39

40 or topographical and topological, borders. Moreover, the increased reliance on 40 enforcement of topological borders in the current era depends crucially upon the 41 continued enforcement and escalating militarization of the topographical border. 42 In a phrase, US immigration control since at least IRCA has policed both borders 43 and bodies, operating interdependently in the US–Mexico borderlands and beyond. 44

9781472424549.indb 52 2/3/2014 12:27:35 PM

2

3

4 5

6

7

8

9

20

We want to conclude by cautioning against what we see as a now relatively 2 common refrain in the humanities and social sciences literature on borders and 3 border control: that borders are, now, everywhere. This refrain is obviously more 4 germane to the topological approach to borders studies. Balibar, for example, notes 5 provocatively that borders "are being thinned out and doubled, becoming border 6 zones, regions, or countries where one can reside and live" (Balibar 2002: 92). 7 Balibar suggests, usefully, that the "quantitative relation between border and 8 territory is being inverted" (Balibar 2002: 92). To be clear, our reading is not that 9 Balibar substitutes the topological for the topographic, or the biopolitical for the 10 geopolitical. Rather, his point is to explore borders not as perimetrical limit points 11 but also as spaces of (policed) residence. In terms of immigration control, this 12 suggests very usefully that border patrol is a police of "things" and "people" as much 12 13 as it might be a police of "edges." This is indeed why we use the phrase immigrant 13 14 policing rather than immigration enforcement in our research—in order to signal 14 15 that in addition to border control in a narrow topographical sense, immigration 15 16 control is also about policing what immigrants do (in the interior), and how. But 16 17 Balibar's provocation nonetheless risks becoming a simple "rule set" about how 17 18 to see and understand borders—and indeed we have seen multiple instances of the 18 19 "borders are everywhere" trope used as a somehow commonsensical shorthand to 19 20 talk about borders generally at our national conferences.

21 The challenge here is twofold. First, we see in the "borders are everywhere" 21 22 approach a tendency, no doubt unintended, to forget about the now hyper- 22 23 militarization of state territorial borders. For example, we note that the topographical 23 24 and topological approaches to borders are too often explained calendrically, as if 24 25 the era of border militarization was an immediate post-Cold War phenomenon and 25 26 that now we are on to something new. The big problem here is that a border such as 26 27 the militarized interface between the US and Mexico cannot simply be folded into 27 28 a general "borders are everywhere" narrative (here we are inspired by the work of 28 29 Anzaldúa 1987, Lugo 2000, and Rosaldo 1989, among others). That border is very 29 30 much not everywhere in the sense that it is exceptionally locationally robust and, 30 31 we would add, lethal in its territorial rootedness. Indeed, this border is entirely 31 32 unlike interior borders—such as traffic checkpoints in immigrant neighborhoods 32 33 by sheriffs enrolled in the Secure Communities program—in the sense that it is a 33 34 permanent feature of the landscape whose primary goal is to blockade and control 34 35 entry, in a classical, geopolitical-territorial or topographical sense. To insist that 35 36 this border be seen as one among other kinds of borders, to us, underplays what it 36 37 means to cross this international boundary. Second, any generalized claim about 37 38 interior borders being "everywhere" is fundamentally incorrect. If the US-Mexico 38 39 border is resolutely somewhere, interior borders are, as Mezzadra and Neilson 39 40 note in their work, both temporally and spatially intermittent; their overall 40 41 goal is to modulate in fits and starts rather than to permanently scrutinize. This 41 42 means that interior borders are sometimes not in play; they are not everywhere, 42 43 but sometimes everywhere. This is not to suggest that interior borders are 43 44 somehow less meaningful than geopolitical-territorial borders. Indeed, we see the 44

2/3/2014 12:27:35 PM 9781472424549 indb 53

	intermittent and patchwork-like quality of interior borders as posing very serious	
	challenges to resident undocumented immigrant communities in the sense that	
3	they can loom over social reproduction practices and spaces, and in this way can,	3
4	as above, be described as social control governance. We also want to stress that	4
5	interior borders, in their fitfulness, are far from totalizing; the capture performed	5
6	by interior borders, and the constant social reproduction threat they pose, is far	6
7	from complete. In particular, there are ample opportunities for creative acts by	7
8	immigrant communities in the face of these borders (Nelson and Hiemstra 2008,	8
9	Cravey 2003, Ridgley 2008, Lewis et al. 2013, Marrow 2009, Stuesse and	9
10	Coleman (forthcoming), Stuesse (in progress), Stuesse, Grant-Thomas, and Staats	10
11	(under review)), and we would add that the local and state apparatus which directs	11
12	these borders is far from a coherent machinery (see, more broadly, Soguk 2007,	12
13	Campbell and Heyman 2007).	13
14		14
15		15
16	References	16
17		17
18	Agnew, J.A. 1994. The Territorial Trap: The Geographical Assumptions of	18
19	International Relations Theory. Review of International Political Economy, 1(1),	19
20	53–80.	20
21	Agnew, J.A. 1999. Mapping Political Power Beyond State Boundaries: Territory,	21
22	Identity, and Movement in World Politics. Millennium-Journal of International	22
23	Studies, 28(3), 499–521.	23
24	Agnew, J. 2008. Borders on the Mind: Re-Framing Border Thinking. Ethics &	24
25	Global Politics, 1(4), 175–191.	25
26	Albert, M. and L. Brock. 1996. Debordering the World of States: New Spaces in	26
27	International Relations. New Political Science, 18(1), 69–106.	27
28	Albert, M., Jacobson, and Y. Lapid, eds. 2001. Identities, Borders, Orders: Rethinking	28
29	International Relations Theory. Minneapolis: University of Minnesota Press.	29
30	Allen, J. 2009. Three Spaces of Power: Territory, Networks, plus a Topological	30
31	Twist in the Tale of Domination and Authority. <i>Journal of Power</i> , 2(2):197–212.	31
32	Amin, A. 2002. Spatialities of Globalisation. Environment and Planning D: Society	32
33	& Space, 34(3), 385–399.	33
34	Amin, A. 2004. Regions Unbound: Towards a New Politics of Place. Geografiska	34
35	Annaler Series B: Human Geography, 86(1), 33-44.	35
36	Amoore, L. 2005. Biometric Borders: Governing Mobilities in the War On Terror.	36
37	Paper read at the Workshop of the British International Studies Association,	37
38	May, at Aberystwyth, Wales.	38
39	Anderson, J. 2002. Borders After 11 September 2001. Space and Polity, 6(2),	39
40	227–232.	40
41	Andreas, P. 1998. The U.S. Immigration Control Offensive: Constructing an	41
12	Image of Order on the Southwest Border. Crossings: Mexican Immigration	42
43	in Interdisciplinary Perspectives, edited by M.M. Suárez-Orozco. Cambridge,	43
14	MA: Harvard University Press, 341–361.	44

9781472424549.indb 54 2/3/2014 12:27:36 PM

1	Andreas, P. 2000. Border Games: Policing the US–Mexico Divide. Ithaca: Cornell	1
2	University Press.	2
3	Androff, D.K. and K.Y. Tavassoli. 2012. Deaths in the Desert: The Human Rights	3
4	Crisis on the U.S.–Mexico Border. Social Work, 57(2), 165–173.	4
5	Anzaldúa, G. 1987. Borderlands/La Frontera: The New Mestiza. Second edition.	5
6	San Francisco: Aunt Lute Books.	6
7	Arp, W., M.K. Dantico, and M. Zatz. 1990. The Immigration Reform and Control	7
8	Act of 1986: Differential Impact on Women? Social Justice, 17(2), 23–39.	8
9	Balibar, É. 2002. <i>Politics and the Other Scene</i> . London: Verso.	9
10	Belcher, O., L. Martin, A. Secor, S. Simon, and T. Wilson. 2008. Everywhere	10
11	and Nowhere: The Exception and the Topological Challenge to Geography.	11
12	<i>Antipode</i> , 40(4), 499–503.	12
13	Bigo, D. 2001. The Möbius Ribbon of Internal and External Securities. <i>Identities</i> ,	13
14	Borders, Orders: Rethinking International Relations Theory, edited by	14
15	M. Albert, D. Jacobson, and Y. Lapid. Minneapolis: University of Minnesota	15
16	Press, 91–116.	16
17		17
18	, , , , , ,	18
19	Bigo, D. and E. Guild, eds. 2005. Controlling Frontiers: Free Movement Into and	19
20		20
	Brock, L. 1999. Observing Change, "Rewriting" History: A Critical Overview.	21
22		22
23	Brunet-Jailly, E. 2007. Borderlands: Comparing Border Security in North America	23
24	1	24
	Calavita, K. 1992. <i>Inside the State</i> . New York: Routledge.	25
	Calavita, K. 1996. The New Politics of Immigration: "Balanced Budget	
27	i i	
28		28
29		
30		
	Castañeda, H. 2010. Deportation Deferred: "Illegality," Visibility, and Recognition	
32		
33		
34		34
	Chavez, J.M. and D.M. Provine. 2009. Race and the Response of State Legislatures	
36		
37		37
	Chock, P.P. 1995. Ambiguity in Policy Discourse: Congressional Talk about	
39	2 , ( ),	39
	Coleman, M. 2007a. A Geopolitics of Engagement: Neoliberalism, the War	
41	on Terrorism, and the Reconfiguration of US Immigration Enforcement.	41
42	1 , , , ,	42
	Coleman, M. 2007b. Immigration Geopolitics Beyond the Mexico–US Border.	
44	Antipode, 38(2), 54–76.	44

9781472424549.indb 55 2/3/2014 12:27:36 PM

1	Coleman, M. 2008. Between Public and Foreign Policy: US Immigration Law	1
2	Reform and the Undocumented Migrant. Urban Geography, 29(1), 4–28.	2
3	Coleman, M. 2009. What Counts as the Politics and Practice of Security, and	3
4	Where? Devolution and Immigrant Insecurity after 9/11. Annals of the	4
5	Association of American Geographers, 99(5), 904–913.	5
6	Coleman, M. 2011. Topologies of Practice. Dialogues in Human Geography,	6
7	1(3), 308–311.	7
8	Coleman, M. 2012a. Immigrant Il-legality: Geopolitical and Legal Borders in the	8
9	US, 1882–present. <i>Geopolitics</i> , 17(2), 402–422.	9
10	Coleman, M. 2012. The "Local" Migration State: The Site-Specific Devolution of	10
11	Immigration Enforcement in the U.S. South. Law & Policy, 34(2), 159–190.	11
12	Coleman, M. and A. Kocher. 2011. Detention, Deportation, Devolution and	12
13	Immigrant Incapacitation in the U.S., Post 9/11. Geographical Journal,	
14	177(3), 228–237.	14
15	Connolly, W.E. 1974. Essentially Contested Concepts in Politics. The Terms of	15
16	Political Discourse. Oxford: Blackwell, 9–44.	16
17	Cornelius, W.A. 1998. Appearances and Realities: Controlling Illegal Immigration	17
18	in the United States. Temporary Workers or Future Citizens? Japanese and US	
19	Migration Policies, edited by M. Weiner and T. Hanami. New York: New York	
20	University Press, 384–428.	20
21	Cornelius, W.A. 2001. Death at the Border: Efficacy and Unintended	21
22	Consequences of US Immigration Control Policy. Population and Development	
23	Review, 27(4), 661–685.	23
24	Coutin, S. 2010a. Confined Within: National Territories as Zones of Confinement.	24
25	Political Geography, 29(2), 200–208.	25
26	Coutin, S. 2010b. Exiled by Law: Deportation and the Inviability of Life. The	26
27	Deportation Regime: Sovereignty, Space, and the Freedom of Movement,	
28	edited by N.P. De Genova. Durham: Duke University Press, 351–370.	28
29	Cravey, A.J. 2003. Toque una ranchera, por favor. <i>Antipode</i> , 35(3), 603–621.	29
30	Dávila, A., J.A. Pagán, and M.V. Grau. 1999. Immigration Reform, the INS,	30
31	and the Distribution of Interior and Border Enforcement Resources. Public	
32	Choice, 99(3-4), 327-345.	32
33	De Genova, N.P. 2002. Migrant "Illegality" and Deportability in Everyday Life.	33
34	Annual Review of Anthropology, 31(1), 419–447.	34
35	De León, J. 2013. The Efficacy and Impact of the Alien Transfer Exit Programme:	35
36	Migrant Perspectives from Nogales, Sonora, Mexico. <i>International Migration</i> ,	
37	51(2), 10–23.	37
	Department of Homeland Security. 2010. Endgame: Office of Detention and	38
39	Removal Strategic Plan, 2003–2012. Washington, DC: Department of Homeland	
40	Security.	40
41	Diener, A.C. and J. Hagen, eds. 2010. <i>Borderlines and Borderlands</i> . Lanham:	41
42	Rowan and Littlefield.	42
43	Dillon, M. 2007. Governing Terror: The State of Emergency of Biopolitical	
44	Emergence. <i>International Political Sociology</i> , 1(1), 7–28.	44
-	5	

9781472424549.indb 56 2/3/2014 12:27:36 PM

1	Dixon, D. and J. Gelatt. 2005. Immigration Enforcement Spending Since	1
2	IRCA. MPI Immigration Facts. Washington, DC: Migration Policy Institute.	2
3	Dodge, M. and R. Kitchin. 2005. Code and the Transduction of Space. Annals of	3
4	the Association of American Geographers, 95(1), 162–180.	4
5	Donnan, H. and T.M. Wilson, eds. 2010. Borderlands: Ethnographic Approaches	5
6	to Security, Power, and Identity. Lanham: University Press of America.	6
7	Dunn, T.J. 1996. The Militarization of the U.SMexico Border, 1978–1992:	7
8	Low-Intensity Conflict Doctrine Comes Home. Austin: Center for Mexican	8
9	American Studies Books, University of Texas at Austin.	9
10	Dunn, T.J. 2010. Blockading the Border. Austin: University of Texas Press.	10
11	Elden, S. 2007. Governmentality, Calculation, Territory. Environment and	11
12		12
13	Elden, S. 2011. What's Shifting? <i>Dialogues in Human Geography</i> , 1(3), 304–307.	13
14	Eschbach, K., J. Hagan, and N. Rodríguez. 2003. Deaths during Undocumented	14
15	Migration: Trends and Policy Implications in the New Era of Homeland	15
16	Security. In Defense of the Alien, 26, 37–52.	16
17	Fall, J.J. 2010. Artificial States? On the Enduring Geographical Myth of Natural	17
18	Borders. Political Geography, 29(3), 140–147.	18
19	Fernández-Kelly, P. and D.S. Massey. 2007. Borders for Whom? The Role of	19
20	NAFTA in Mexico-US Migration. Annals of the American Academy of	20
21	Political and Social Science, 610, 98–118.	21
22	Flores, R.R. 2002. Remembering the Alamo: Memory, Modernity, and the	
23	Master Symbol. Austin: Center for Mexican American Studies, University of	23
24	Texas Press.	24
25	Gilbert, L. 2009. Immigration as Local Politics: Re-bordering Immigration and	
26	Multiculturalism through Deterrence and Incapacitation. International Journal	26
27	of Urban and Regional Research, 33(1), 26–42.	27
28	Golash-Boza, T. 2013. Mapping the Shift from Border to Interior Enforcement	28
29	of Immigration Laws during the Obama Presidency. Social Scientists on	29
30	Immigration Policy. Available at: http://stopdeportationsnow.blogspot.com/	
31	2013/01/mapping-shift-from-border-to-interior_7232.html. Accessed: 9/10/2013.	31
32	Gonzalez Baker, S. 1997. The "Amnesty" Aftermath: Current Policy Issues	32
33	Stemming from the Legalization Programs of the 1986 Immigration Reform	
34	and Control Act. <i>International Migration Review</i> , 31(1), 5–27.	34
		35
36		36
	Heyman, J.M. 2010. The State and Mobile People at the US-Mexico Border.	37
38	, ,	38
39	Barber. New York: Berghahn Press, 58–78.	39
	Hiemstra, N. 2010. Immigrant "Illegality" as Neoliberal Governmentality in	
41	Leadville, Colorado. <i>Antipode</i> , 42(1), 74–102.	41
	Huysmans, J. 2000. The European Union and the Securitization of Migration.	
43	Journal of Common Market Studies, 38(5), 751–777.	43
44		44

9781472424549.indb 57 2/3/2014 12:27:36 PM

1	Immigration and Customs Enforcement. 2013a. Fact Sheet: Delegation of	1
2	Immigration Authority Section 287(g) Immigration and Nationality Act [cited	2
3	September 6, 2013].	3
4	Immigration and Customs Enforcement. 2013b. Secure Communities:	4
5	Nationwide Interoperability by Conviction Report (Monthly Statistics through	5
6	May 31, 2013). Washington, DC: Department of Homeland Security [online].	6
7	Available at: http://www.ice.gov/doclib/foia/sc-stats/nationwide interop stats	7
8	-fy2013-to-date.pdf.	8
9	Johnson, C., R. Jones, A. Paasi, L. Amoore, A. Mountz, M. Salter, and	9
10	C. Rumford. 2011. Interventions on Rethinking "The Border" in Border	
11	Studies. Political Geography, 30(2), 61–69.	11
12	Jones, R. 2009. Categories, Borders and Boundaries. Progress in Human	12
13	<i>Geography</i> , 33(2), 174–189.	13
14	Jones, R. 2012. Border Walls: Security and the War on Terror in the United States,	14
15	India and Israel. London; New York: Zed Books.	15
16	Katz, C. 2001. On the Grounds of Globalization: A Topography for Feminist	16
17	Political Engagement. Signs, 26(4), 1213–1234.	17
18	Kolossov, V. 2005. Border Studies: Changing Perspectives and Theoretical	18
19	Approaches. Geopolitics, 10(4), 606–632.	19
20	Kuus, M. 2010. Critical Geopolitics. The International Studies Encyclopedia,	20
21	edited by R.A. Denemark. Available at: http://www.isacompendium.com/	21
22	subscriber/tocnode?id=g9781444336597_yr2011_chunk_g97814443365975_	22
23	201 = 01 = 01 = 01 = 01 = 01	23
24	Lapid, Y. 2001. Identities, Borders, Orders: Nudging International Relations Theory	
25	in a New Direction. Identities, Borders, Orders: Rethinking International	25
26	Relations Theory, edited by M. Albert, D. Jacobson, and Y. Lapid. Minneapolis:	26
27	University of Minneosta Press, 1–20.	27
28	Latham, A. 2011. Topologies and the Multiplicities of Space-Time. <i>Dialogues in</i>	28
29		29
30	Latour, B. 2005. Reassembling the Social: An Introduction to Actor Network	30
31	Theory. Oxford: Oxford University Press.	31
32		
33	An Exploration of State-Level Differences in Migration Control and	
34	their Effects on US Migration Patterns. Journal of Ethnic and Migration	
35		35
36	Lewis, P.G., D.M. Provine, M.W. Varsanyi, and S.H. Decker. 2013. Why Do	
37	(Some) City Police Departments Enforce Federal Immigration Law? Political,	
38	Demographic, and Organizational Influences on Local Choices. Journal of	
39	,,,	39
	Limón, J.E. 1994. Dancing with the Devil: Society and Cultural Poetics in	
41	Mexican—American South Texas. Madison: The University of Wisconsin Press.	
	Lugo, A. 2000. Theorizing Border Inspections. <i>Cultural Dynamics</i> , 12(3), 353–373.	
	Madsen, K.D. 2007. Local Impacts of the Balloon Effect of Border Law	
44	Enforcement. Geopolitics, 12(2), 280–298.	44

9781472424549.indb 58 2/3/2014 12:27:37 PM

1	Madsen, K.D. 2011. Barriers of the U.SMexico Border as Landscapes of	1
2	Domestic Political Compromise. Cultural Geographies, 18(4), 547–556.	2
3	Manges Douglas, K. and R. Sáenz. 2013. The Criminalization of Immigrants and	3
4	the Immigration-Industrial Complex. Daedalus, the Journal of the American	4
5	Academy of Arts and Sciences, 142(3), 199–227.	5
6	, ,	6
7	Professional Missions and Government Policies. American Sociological	7
8	<i>Review</i> , 74(5), 756–776.	8
9	Marston, S.A., J.P. Jones, and K. Woodward. 2005. Human Geography without	9
10	Scale. Transactions of the Institute of British Geographers, 30(4), 416–432.	10
11	Martin, P.L. 1982. Select Commission Suggests Changes in Immigration Policy: A	11
12	Review Essay. Monthly Labor Review, 105(2), 31–39.	12
13	Martin, P.M. 2005. Comparative Topographies of Neoliberalism in Mexico.	13
14	Environment and Planning $A$ , $37(3)$ , $203-220$ .	14
15	Massey, D. 1991. The Political Place of Localities Studies. Environment and	15
16	<i>Planning A</i> , 23(2), 267–281.	16
17	Massey, D.S. 2005. Backfire at the Border. CATO Institute Center for Trade Policy	17
18		18
19	Massey, D.S., J. Durand, and N.J. Malone. 2002. Beyond Smoke and Mirrors:	19
20	Mexican Immigration in an Era of Economic Integration. New York: Russel	
21	Sage Foundation.	21
22	Massey, D.S. and A. Singer. 1995. New Estimates of Undocumented Migration	
23	and the Probability of Apprehension. <i>Demography</i> , 32(2), 203–213.	23
	Meissner, D., D.M. Kerwin, M.A. Chishti, and C. Bergeron. 2012. Immigration	
25		25
26	Washington, DC: Migration Policy Institute.	26
	Meyers, D.W. 2005. US Border Enforcement: From Horseback to Hi-Tech. MPI	
28	Insight. Washington, DC: Migration Policy Institute.	28
	Mezzadra, S. and B. Neilson. 2003. Né qui, né altrove—Migration, Detention,	
30	Desertion: A Dialogue. <i>Borderlands e-journal</i> , 2(1). Available at: http://www.	30
31	borderlands.net.au/vol2no1_2003/mezzadra_neilson.html.	31
	Mezzadra, S. and B. Neilson. 2008. Border as Method, or, the Multiplication	
33	1 11	33
34	draneilson/en.	34
	Mezzadra, S. and B. Neilson. 2013. Border as Method, or the Multiplication of	
36	Labor. Durham: Duke University Press.	36
	Nagar, R., V. Lawson, L. McDowell, and S. Hanson. 2002. Locating Globalization:	37
38		38 39
39	0 1 1 7 7 7 7	
	Nelson, L. and N. Hiemstra. 2008. Latino Immigrants and the Renegotiation of Place and Belonging in Small Town America. <i>Social &amp; Cultural</i>	
41 42		41
42 43	Nevins, J. 2002. Operation Gatekeeper: The Rise of the Illegal Alien and the	
43 44	Making of the US-Mexico Boundary. London: Routledge.	44
~~	Mannie of the OD MENICO DOMINALV. LONGON. NOUNCASE.	77

9781472424549.indb 59 2/3/2014 12:27:37 PM

1	Newman, D. 2002. From "Moribund Backwater" to "Thriving into the Next	1
2	Century": Political Geography at the Turn of the New Millennium. The	2
3	Razor's Edge: International Boundaries and Political Geography, edited by	3
4	C. Schofield, D. Newman, A. Drysdale, and J. Allison Brown. London: Kluwer	4
5	Law International, 3–19.	5
6	Newman, D. 2003. On Borders and Power: A Theoretical Framework. Journal of	6
7	Borderland Studies, 18(1), 13–25.	7
8	Newman, D. 2006. Borders and Bordering: Towards an Interdisciplinary Dialogue.	8
9	European Journal of Social Theory, 9(2), 171–186.	9
10	Newman, D. and A. Paasi. 1998. Fences and Neighbors in the Postmodern	10
11	World: Boundary Narratives in Political Geography. Progress in Human	11
12	Geography, 22(2), 186–207.	12
13	Nuñez, G. and J.M. Heyman. 2007. Entrapment processes and immigrant	13
14	communities in a time of heightened border vigilance. Human Organization,	14
15	66(4), 354–365.	15
16	O'Dowd, L. 2010. From a "Borderless World" to a "World of Borders":	16
17	Bringing History Back In. Environment and Planning D: Society &	17
18	<i>Space</i> , 28(6), 1031–1050.	18
19	Paasi, A. 1996. Territories, Boundaries, and Consciousness: The Changing	19
20	Geographies of the Russian-Finnish Border. London: John Wiley & Sons.	20
21	Paasi, A. 2005. Generations and the "Development" of Border Studies.	21
22	Geopolitics, 10(4), 663–671.	22
23		23
24	Dialogues in Human Geography, 1(3), 299–303.	24
25	Paredes, A. 1958. With His Pistol in His Hand: A Border Ballad and its Hero.	25
26	Austin and London: University of Texas Press.	26
27	Parker, N. and N. Vaughan-Williams. 2009. Lines in the Sand? Towards an Agenda	27
28	for Critical Border Studies. <i>Geopolitics</i> , 14(3), 582–587.	28
29		29
30	Bloomington: Indiana University Press.	30
31	Purcell, M. and J. Nevins. 2005. Pushing the Boundary: State Restructuring,	
32	State Theory, and the Case of US-Mexico Border Enforcement in the 1990s.	
33	Political Geography, 24(2), 211–235.	33
34	Ridgley, J. 2008. Cities of Refuge: Immigration Enforcement, Police and	
35	the Insurgent Genealogies of Citizenship in US Sanctuary Cities. Urban	
36	Geography, 29(1), 53–77.	36
37	Rosaldo, R. 1989. Culture and Truth: The Remaking of Social Analysis. Boston:	
38	Beacon Press.	38
39	Rosas, G. 2012. Barrio Libre: Criminalizing States and Delinquent Refusals of the	
40	New Frontier. Durham: Duke University Press.	40
41	Rosenblum, M.R. 2012. Interior Immigration Enforcement: Programs Targeting	
42	Criminal Aliens. Washington, DC: Congressional Research Service.	42
43	Rosenblum, M.R. 2013. Border Security: Immigration Enforcement between	
44	Ports of Entry. Washington, DC: Congressional Research Service.	44

9781472424549.indb 60 2/3/2014 12:27:37 PM

1	Rosière, S. and R. Jones. 2012. Teichopolitics: Re-considering Globalisation	1
2	through the Role of Walls and Fences. Geopolitics, 17(1), 217–234.	2
3	Rumford, C. 2006. Theorizing Borders. European Journal of Social Theory,	3
4	9(2), 155–169.	4
5	Saldívar, J.D. 1997. Border Matters: Remapping American Cultural Studies.	5
6	Berkeley: University of California Press.	6
7	Seghetti, L.M., S.R. Viña, and K. Ester. 2006. Enforcing Immigration Law:	7
8	The Role of the State and Local Enforcement. CRS Report for Congress.	8
9	Washington, DC: Congressional Research Service, Library of Congress.	9
10	Slack, J., D.E. Martinez, S. Whiteford, and E. Peiffer. 2013. In the Shadow of the	10
11	Wall: Family Separation, Immigration Enforcement and Security. Preliminary	11
12	Data from the Migrant Border Crossing Study. Tucson: Center for Latin	12
13	American Studies, University of Arizona.	13
14	Soguk, N. 2007. Border's Capture: Insurrectional Politics, Border-Crossing	14
15	Humans, and the New Political. Borderscapes: Hidden Geographies and	15
16	Politics at Territory's Edge, edited by P.K. Rajaram and C. Grundy-Warr.	16
17	Minneapolis: University of Minnesota Press, 283–308.	17
18		18
19	Mexico Border. Ithaca: Cornell University Press.	19
	, 8	20
21	Arab-American Activists in the United States. Environment and Planning	21
22	<i>A</i> , 38(9), 1599–1614.	22
	Stuesse, A. and M. Coleman. Forthcoming. Automobility, Immobility,	
24	Altermobility: Surviving and Resisting the Intensification of Immigrant	
25	$\mathcal{E}$	25
	Stuesse, A., A. Grant-Thomas, and C. Staats. Under Review. As Others Pluck Fruit	
27	Off the Tree of Opportunity: Immigration, Racial Hierarchies, and Intergroup	
28	Relations Efforts in the United States. Submitted to Du Bois Review.	28
	Stuesse, A. 2010a. Challenging the Border Patrol, Human Rights and	
30	Persistent Inequalities: An Ethnography of Struggle in South Texas. <i>Latino</i>	30 31
31	Studies, 8(1), 23–47. Stuesse, A. 2010b. What's "Justice and Dignity" Got to Do with It? Migrant	
		33
33	Vulnerability, Corporate Complicity, and the State. <i>Human Organization</i> , 69(1), 19–30.	34
34	Stuesse, A. In Progress. Globalization "Southern Style": Immigration, Race,	35
36	and Work in the U.S. South. Manuscript in preparation for submission to the	
37	University of California Press.	37
	Thrift, N. 2008. <i>Non-representational Theory: Space, Politics, Affect.</i> London:	38
39	Routledge.	39
	Trujillo, M.L. 2009. Land of Disenchantment: Latina/o Identities and	
41	Transformations in Northern New Mexico. Albuquerque: University of New	
42	Mexico Press.	42
	Turner, B.S. 2007. The Enclave Society: Towards a Sociology of Immobility.	
44		44

9781472424549.indb 61 2/3/2014 12:27:37 PM

1	US Border Patrol. 2012a. 2012–2016 Border Patrol Strategic Plan. Washington,	1
2	DC: US Customs and Border Patrol Protection.	2
3	US Border Patrol. 2012b. US Border Patrol Sector Profile Fiscal Year 2012,	3
4	ed. Available at: http://www.cbp.gov/linkhandler/cgov/border_security/bord	4
5	er_patrol/usbp_statistics/usbp_fy12_stats/usbp_sector_profile.ctt/usbp_	5
6	sector_profile.pdf. Washington, DC: US Border Patrol.	6
7	US Government Accountability Office. 1995. Border Control: Revised	7
8	Strategy is Showing Some Positive Results. Washington, DC: Government	8
9	Accountability Office.	9
10	US Government Accountability Office. 2009. Immigration Enforcement: Controls	10
11	over Program Authorizing State and Local Enforcement of Federal Laws Should	11
12	be Strengthened. Washington, DC: US Government Accountability Office.	12
13	US General Accountability Office. 2010. Secure Border Initiative: DHS Has Faced	13
14	Challenges Deploying Technology and Fencing Along the Southwest Border.	14
15	Washington, DC: General Accounting Office.	15
16	US Government Accountability Office. 2012. Border Patrol Strategy: Progress	
17	and Challenges in Implementation and Assessment Efforts. Washington,	
18	DC: Government Accountability Office.	18
19	US House of Representatives Judiciary Committee. 1986. House Report (Judiciary	
20	Committee) No. 99–682 (I). Washington, DC.	20
21	USSelectCommissiononImmigrationandRefugeePolicy.1981a.USImmigration	
22	Policy and the National Interest: Staff Report of the Select Commission on	
23	Immigration and Refugee Policy. Washington, DC.	23
24	US Select Commission on Immigration and Refugee Policy. 1981b. US Immigration	
25	Policy and the National Interest: The Final Report and Recommendations of	
26	the Select Commission on Immigration and Refugee Policy to the Congress	
27	and the President of the United States. Washington, DC.	27
28	Varsanyi, M.W. 2008a. Immigration Policing through the Backdoor: City	
29	Ordinances, the "Right to the City," and the Exclusion of Undocumented Day	
30	Laborers. <i>Urban Geography</i> , 29(1), 29–52.	30
31	Varsanyi, M.W. 2008b. Rescaling the "Alien," Rescaling Personhood:	
32	Neoliberalism, Immigration, and the State. Annals of the Association of	33
33	<i>American Geographers</i> , 98(4), 877–896. Vaughan-Williams, N. 2009. The Generalised Bio-political Border? Re-conceptualising	
34	the Limits of Sovereign Power. <i>Review of International Studies</i> , 35(4), 729–749.	
35	Vélez-Ibañez, C. 1996. Border Visions: Mexican Cultures of the Southwest United	
36 37	States. Tucson: University of Arizona Press.	37
	Walker, K.E. and H. Leitner. 2011. The Variegated Landscape of Local Immigration	
39	Policies in the United States. <i>Urban Geography</i> , 32(2), 156–178.	39
40	Walters, W. 2002. Deportation, Expulsion, and the International Police of Aliens.	
<del>4</del> 0	Citizenship Studies, 6(3), 265–292.	41
42	1	
43	187–203.	43
44		44

9781472424549.indb 62 2/3/2014 12:27:38 PM

	Walters, W. 2006b. Rethinking Borders Beyond the State. Comparative European	1
2	, \ //	2
3 4	Wells, M.J. 2004. The Grassroots Reconfiguration of US Immigration Policy. <i>International Migration Review</i> , 38(4), 1308–1347.	3 4
5	Wilson, T.M. and H. Donnan. 2012. Borders and Border Studies. <i>A Companion to</i>	5
6	Border Studies. Oxford: Wiley-Blackwell, 1–25.	6
	Woodward, K., John Paul Jones III, and Sallie A. Marston. 2010. The Eagle and	7
8	the Flies, a Fable for the Micro. Area, 42(3), 271–280.	8
9	Zolberg, A.R. 2006. A Nation by Design. Cambridge: Harvard University Press.	9
10		10
11		11
12		12
13		13
14		14
15		15
16		16
17		17
18		18
19		19
20 21		20 21
22		22
23		23
24		24
25		25
26		26
27		27
28		28
29		29
30		30
31		31
32		32
33		33
34		34
35		35
36 37		36 37
38		38
39		39
40		40
41		41
42		42
43		43
44		44

9781472424549.indb 63 2/3/2014 12:27:38 PM



9781472424549.indb 64 2/3/2014 12:27:38 PM

## **SECTION II**

## Border Work by Non-State Actors Near the Border

9781472424549.indb 65 2/3/2014 12:27:38 PM



9781472424549.indb 66 2/3/2014 12:27:38 PM

Chapter 4 1 1 2 2 Locating the Border in Boundary Bay: 3 3 4 4 Non-Point Pollution, Contaminated 5 5 6 6 Shellfish, and Transboundary Governance 7 7 8 8 Emma S. Norman 9 9 10 10 11 11 12 12 13 13 14 14 Introduction 15 15 16 Locating the border in everyday life is, perhaps, slightly easier if you are perched 16 17 on its edge. The people that live around the waters of Boundary Bay—an inlet of 17 18 the Strait of Georgia between British Columbia and Washington—are reminded 18 19 daily of the tensions between the "borderlessness" of nature (particularly water) 19 20 and the processes and acts of "bordering." Looking out from its shores, the 20 21 beautiful waters of Boundary Bay may appear indistinct from other bays in North 21 22 America. However, the difference becomes clear when those living along the Bay 22 23 try to visit with the neighbors on the opposite side. Travelling the short distance 23 24 requires a commitment in time and resources to cross from one sovereign state, 24 25 Canada, into another, the United States. The uncertainty of long borderlines and 25 26 the increased police scrutiny at the checkpoints makes the once easy jaunt across 26 27 the border increasingly difficult—particularly post-9/11. In this chapter, I explore how one group attempts to transcend the divisions of 28 29 the international border through ongoing collaboration. The Shared Waters Alliance 29 30 (SWA) is a transboundary, multi-stakeholder group that was organized to reduce 30 31 pollution inputs in Boundary Bay (see Figure 4.1 for a map and Table 4.1 for a list 31 32 of participants). The analysis of this regional, yet transboundary, environmental 32 33 organization grapples with questions regarding scale, borders, and governance. 33 34 Similar to other chapters in this volume, the narrative complicates the connection 34 35 between borders and the sovereign state. The analysis provides the opportunity to continue the engagement with 36 37 Balibar's concept of the "everyday border" (2004). In this chapter, I engage with 37 38 this theme by querying how actors are able to "locate the border in everyday life." 38 39 In the Boundary Bay context, I examine the extent to which local actors are able 39 40 to participate actively, engage, and affect the governance of transboundary waters. 40 41 The case of Boundary Bay is an important contribution to this volume because 41 42 it explores how a connected ecosystem can be politically fragmented and the 42 43 consequences of that fragmentation in terms of water quality and environmental 43 44 governance. In addition, the case highlights how citizen actors are able to align 44

9781472424549.indb 67 2/3/2014 12:27:38 PM

32

33

34

35

38

41

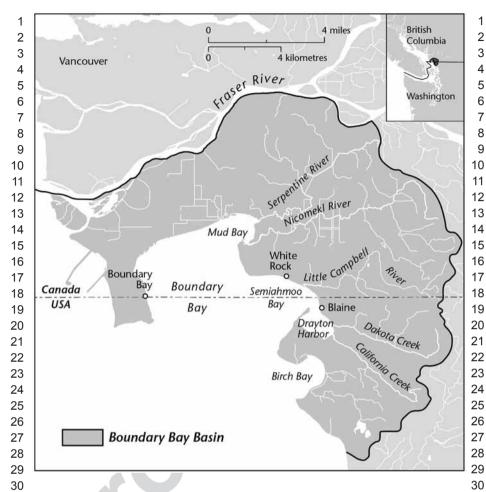


Figure 4.1 Map of Boundary Bay Basin, British Columbia (Canada) and **Washington (United States)** 

31

32

33

34

35

Source: Original map. Cartography by Eric Leinberger, University of British Columbia.

36 themselves through place (the Bay), rather than through stratified jurisdictions to 36 meet shared goals.

Drawing on empirical evidence from interviews and participant observation, <sup>1</sup> 38 39 I analyze how the members of the Shared Waters Alliance mobilize to govern 39 water across the international border. To aid in this analysis, I explore the specific 40 41

9781472424549 indb 68 2/3/2014 12:27:39 PM

<sup>42</sup> This is part of a wider project that looked at changing transboundary water 42 governance patterns along the Canada-US border. Overall, 75 interviews were conducted 43 44 between 2006 and 2009. Approximately 10 of those were affiliated with Boundary Bay. 44

	techniques that the SWA employs to govern transboundary water. I also show	
2	how the SWA's environmental education campaigns utilize both a nature–society	2
3	approach and a cultural, economic approach to promote their cause. Analyzing	3
4	these specific techniques helps to engage in concepts of social construction of	4
5	borders and borderland identities. Thereby, I explore how the SWA constructs a	5
	discourse of "borderless" or "boundless" nature in terms of "nature" and "resource	6
	use," while experiencing a very "bordered" environment, organizationally.	7
8	ase, while experiencing a very bordered environment, organizationally.	8
9		ç
	Dealessand	
	Background	10
11		11
	In the Northwestern continental United States and Southwestern Canada lies a	12
	small body of water, aptly named Boundary Bay. Historically, Boundary Bay was	13
	one of the most productive shellfish harvesting locations on the Pacific coast.	14
	Indigenous communities relied successfully on these waters for centuries as	15
16	primary sources of food. Between 1920 and 1950, the bay provided upwards of 50	16
17	percent of annual commercial oyster harvesting in British Columbia in the early	17
18	years of commercial harvesting (MacKenzie 1996). However, degraded upland	18
19	environments, bacterial contamination, and excess fecal coliform prompted	19
	governmental officials to close the area for harvesting in 1962. <sup>2</sup> In Washington, the	20
	bay only recently opened for restricted use; it remains closed in British Columbia.	
22		
23	identifying the source of the contamination challenging. Initially, the closures of	
	the shellfish beds led to finger pointing across the border; the dirty water was	
	assumed to be the <i>other</i> country's responsibility. Americans blamed the Canadians	
	and the Canadians blamed the Americans for the polluted waters. When asked	
	about the accountability of the pollution, David, a Canadian stakeholder involved	
	in the environmental stewardship of Boundary Bay reflected in an interview:	28
29		29
30		30
31	on the US side was <i>soooo</i> bad that it had to be coming over to the Canadian side.	31
	· ·	32
32		33
33		
34	impacting what is happening.	34
35		35
	Water quality studies indicated, however, that the primary sources of the	
	contamination were from sources on both sides of the border and included:	
	increased population pressures, agricultural runoff, increased urbanization and a	
	faulty sewage system in Blaine, Washington (Cheung 2003, Hay and Co 2003). In	
	addition, a survey of outfalls along the Bay (Cheung 2003) indicated that the Little	
41		41
42	2 Fecal coliform bacteria is found in the digestive tracts of warm-blooded animals	42
43	and is used as an indicator of pathogens such as the virus hepatitis and the bacteria E. coli.	43
44	If ingested, it could be a potentially serious human health risk (Picot et al. 2011).	44

9781472424549.indb 69 2/3/2014 12:27:39 PM

17

18

20

21

41

42

Campbell River (LCR) in British Columbia was a significant contributor of fecal contamination to Boundary Bay.

2

18

19

20

21

In response to the water pollution and the subsequent closure of the shellfish 3 4 beds, a group called the Shared Waters Roundtable mobilized in 1999. This group, renamed the Shared Waters Alliance (SWA) in 2005, is part of the surge of 6 interest in regional, binational coordination (Norman and Bakker 2009). Initially, this group consisted of a few civil servants from British Columbia.<sup>3</sup> However, as word spread about the on-the-ground efforts to deal with the pollution inputs in 9 the bay, the group grew to include indigenous representatives, local stakeholders, 10 civil servants, and environmental organizations from both the province of British 10 11 Columbia and state of Washington. The focus of the group has also broadened 11 12 to reflect wider issues such as storm water runoff and community outreach.<sup>4</sup> 12 13 Overall, there are approximately 45 people listed as members of the roundtable, 13 14 although on average about 12 people—representing various levels of government, 14 15 Environmental Non-governmental Organizations (ENGOs), or citizen groups 15 attend meeting. Table 4.1 lists the members that are, or have been, part of the SWA: 16 17

Organizations and agencies currently or historically 19 Table 4.1 represented at SWA

22 23 24 25	Governments Agency (Federal/ Provincial)	Governments Agency (Regional/ Local)	Indigenous groups	Private	Education	Non-profit/ ENGO	22 23 24 25
26	Environment	Metro Canada	Semiahmoo	Hirsch	University	Delta	26
27	Canada		First Nation	Consulting	College of the	Farmland and	27
28	TO: 1	T 1: 6	N 1 1	m 1 1	Fraser Valley	Wildlife Trust	28
29	Fisheries and	Township of	Nooksack	Tynehead	Kwantlen	A Rocha	29
30	Oceans Canada	Langely	Tribe	Hatchery	Polytechnical Institute		30
31	US Environmental	City of Surrey		Bay		BIEAP/	31
32	Protection Agency			Reality		FREMP	32
33	BC Ministry of	Whatcom		Delta Corp		Nicomekl	33
34	the Environment	County				Enhancement	34
35						Society	35
36	BC Ministry of	Whatcom					36
37	Agriculture, Food and Fisheries	Conservation District					37
38	and Fisheries	District					38
39							39
40	2 The foundi	– na mambara ran	magantad Envi	ironmont Co	anda Eragar Va	llav Haalth and	40

<sup>40</sup> The founding members represented Environment Canada, Fraser Valley Health and 41 City of Surrey.

9781472424549 indb 70 2/3/2014 12:27:39 PM

As the focus of the group changes, the membership base of the group is also 42 43 changing (i.e. less involvement of private industry as the focus moves away from the 43 44 closure and into outreach).

```
1 The SWA is a multi-stakeholder organization working towards the general health
 2 of the Boundary Bay ecosystem. Representatives include state and non-state actors
                                                                                     2
 3 from both Canada and the US (including federal, provincial, state, and municipal
                                                                                      3
 4 employees as well as local, NGO, public, and private stakeholders). As a provincial
                                                                                     4
 5 employee and member of the SWA commented in an interview, "The experiences
                                                                                      5
                                                                                      6
 6 of the SWA reflect how a multi-jurisdictional watershed with numerous non-point
 7 sources of pollution can be managed through a coordinated effort among different
                                                                                      7
 8 stakeholders." The SWA (2007) describe their primary goal as:
                                                                                      8
 9
                                                                                     9
        To meet shellfish harvesting standards through working with other jurisdictions,
10
                                                                                     10
11
        whether dealing with water quality, education or changes in practice initiatives.
                                                                                     11
                                                                                    12
12
13 To meet this goal, they outline the following objectives:
                                                                                    13
                                                                                     14
14
15
       1. To characterize and identify key sources of contamination to Boundary
                                                                                    15
16
          Bay; and
                                                                                     16
      2. To undertake outreach and pollution prevention projects which reduce 17
17
18
          contamination levels in tributaries and the Bay itself.
                                                                                     18
                                                                                    19
19
20 One of the initial contributions of the group is the facilitation of the Boundary 20
21 Bay Circulation Study, which helped identify the point sources of pollution for 21
22 the marine system. The study suggested that the greatest benefit to increasing 22
23 the water quality would be to reduce fecal coliform levels in the Little Campbell 23
24 River, which feeds into Semiahmoo Bay, and Dakota Creek, which feeds into 24
25 Drayton Harbor.<sup>6</sup>
                                                                                    25
26
      Participating members of the SWA are all volunteers—there are no paid staff 26
27 members or central office. Rather, the members try to streamline their workload 27
28 to participate in this project and coordinate grants to run specific projects (such as 28
29 the creation of the Boundary Bay Circulation Study and the Boundary Bay Habitat 29
30 Atlas) and in-kind contributions (such as alliance members' time and use of 30
31 meeting rooms). The majority of the active participants of the SWA live within the 31
32 Boundary Bay basin or—to a lesser degree—in the nearby metropolitan areas of 32
33 Vancouver and Seattle. The group holds bimonthly meetings designed to encourage 33
34 information exchange and coordination of stewardship and educational activities. 34
35
       The creation of the SWA occurred at a time where the political climate has 35
36 been amenable to the creation of regional, subnational transboundary groups. The 36
37 development was part of a wider shift related to shifting patterns of water governance 37
38 along the Canada-US border (see Norman and Bakker 2009). In the Pacific 38
39 Coast context, the signing of the British Columbia-Washington Environmental 39
40 Cooperation Agreement in 1992, and later the formation of the Puget Sound 40
41
                                                                                    41
                                                                                    42
42
          At the regional level (i.e. Seattle-based and Vancouver-based agencies).
                                                                                    43
43
          See Shared Waters Alliance website for more details of the organization:
                                                                                    44
44 http://www.sharedwaters.net/.
```

9781472424549.indb 71 2/3/2014 12:27:39 PM

1 Action Team in 1996 and the Georgia Basin Ecosystem Initiative in 1998, provided 2 the political momentum for the development of a group such as the SWA. The 3 founding members, in effect, were riding a wave of interest (and subsequent 4 funding) in regional, transboundary governance. This approach departs from the 4 government-government approach found in organizations such as the International 5 Joint Commission (IJC) and represents a wider trend in environmental governance 7 where multi-jurisdictional actors, at a subnational scale, are increasingly engaged in transboundary governance activities (Norman et al. 2013). 8 9 9 10 10 11 Shared Waters Alliance and the "Local Trap" 11 12 12 13 The increase of local, non-governmental actors in transboundary water issues 13 14 reflects a broad shift from "government" to "governance" of natural resources 14 15 (Rhodes 1996; Herod et al. 1998; Swyngedouw 2000a, 2000b; Gibbs et al. 2001; 15 16 Jessop 2003, 2004). This change in governance patterns applies to a wide range 16 17 of water issues, from the protection of marine habitat to equitable access to and 17 18 distribution of water. For the latter, international organizations such the World 18 19 Water Council (WWC) consider local authorities as critical to the fulfilment 19 20 of community water needs through the provision of water services and access 20 21 to water and sanitation. However, limited institutional capacity and few 21 22 federal-local partnerships continue to impede the impact of local governance 22 activities (WWC 2007). Some proponents of governance deploy the concept to 23 24 assert the importance and/or necessity of involving actors at local scales. Others 24 25 express doubt about the concept's usefulness, for example querying the conceptual 25 26 limits to scalar concepts (such as "the local scale") as a means of inquiry into 26 governance issues (Marston 2000; Brenner 2001; Marston et al. 2005; Jonas 2006; 27 28 Norman, Bakker, and Cook 2013). Some scholars, however, have challenged the uncritical acceptance of the 29 29 30 rhetoric of the local in environmental policy (Evans 2004). This fits with Brown and 30 31 Purcell's (2005) description of the "local trap," which assumes that organization, 31 32 policies, and action at the local scale are inherently more likely to have desired 32 33 social and ecological effects than activities organized at other scales. <sup>7</sup> This raises 33 34 the risk of treating the involvement of local actors in water management in a 34 35 relatively uncritical fashion, particularly with respect to assumptions of equitable 35 and meaningful participation, significant influence over decision-making, and 36 accountability or capacity (Van Rooy 1997, 2004, Taylor 2004). 38 The SWA case provides insight into the role of local actors in regional, 38 39 transboundary water governance. Specifically, the case explores the role of local 39 actors as either "active participants" and "agents of change," as scholars such 40 41 41 42 This concept, although originally applied to political ecology, is transferable to the <sup>42</sup>

work within environmental governance, as both have limited engagement with politics of 43
 scale literature.

9781472424549.indb 72 2/3/2014 12:27:40 PM

1 as Ostrom (1990) suggest, or as political pawns used for political cachet, which 2 scholars such as Cochrane (1986) suggest. 2 Within this context, I discuss techniques employed by the SWA to govern 3 4 transboundary water. Specifically, I analyze their governance structure and their 4 5 5 environmental education programs. 6 6 7 7 8 Bordered Spaces and Asymmetrical Governance 8 9 10 On the surface, the SWA looks like a truly balanced binational committee. However, 10 11 after closer investigation, it becomes apparent that the physical make-up of the 11 12 committee remains decidedly asymmetrical (and "bounded" by state). For example, 12 13 although the group's mandate is binational, the meetings are primarily held in 13 14 British Columbia (mostly Surrey), leading to significantly more participants from 14 15 Canada than from the US. The official roster has an equal number of participants 15 16 listed; however, in a sampling of the past six meetings only one member from the 16 17 US attended (with an average participation rate of 12 people). Not surprisingly, 17 18 when the meetings are held in the US, the number of US participants increases. In 18 19 order to help mitigate this asymmetry, the group leaders recently agreed to meet 19 20 at the border. Although the change in venue provided a neutral setting, minimized 20 21 the amount of travel for the US participants, and eliminated the need to cross 21 22 through customs, the asymmetry continued: only one US participant attended. 22 23 This asymmetrical participation of actors exemplifies wider trends reported by 23 24 transboundary governance actors, where inconvenient meeting venues created a 24 25 barrier to fluid borders and a limiting factor for civic engagement. 25 Furthermore, internal boundaries within the committee contributed to divisive 26 27 politics. Although the discourse describing the ecosystem omits the political 27 28 borders, national divides remain pronounced in the imagination of the actors. 28 29 When discussion turns to governing the shared ecosystem, national biases and "us 29 30 and them" terms often prevail, particularly as the SWA committee attempted to find 30 31 the cause of the pollution in Boundary Bay. Before the circulation study, which 31 32 generally showed how (and where) the pollution was distributed, participants 32 33 consistently looked to one another to blame. However, after the study found a 33 34 relatively even distribution of pollution, the national biases were slightly tempered 34 35 and the groups could focus their energy on working collaboratively. For example, 35 36 the group worked on creating a Boundary Waters Atlas, coordinated an annual 36 37 waterway cleanup, and worked to influence decision-makers to support projects 37 38 that focus on improving water quality of the Bay. 38 39 The reification of borders also occurred beyond the nation-state level. Members 39 40 made clear distinctions between members of the SWA. These internal boundaries 40 41 served to position people within the governance process. The most pronounced 41 42 included governmental and non-governmental; however, other boundaries were 42 43 also present, including indigenous-non-indigenous and federal-local. The 43 44 collaborative process in some ways attempts to create an even playing field for the 44

9781472424549.indb 73 2/3/2014 12:27:40 PM

```
1 actors. However, this process shows that erasing the distinctions between groups of
 2 people is difficult (if not impossible) even in these binational, multi-jurisdictional
                                                                                     2
   fora, which strive to create neutral spaces for negotiation and collaboration.
                                                                                     3
       In the section below, I illustrate how the SWA attempts to imagine (and enact)
                                                                                     4
 4
   a region based on hydrological rather than political borders. Matthew Sparke's
                                                                                     5
                                                                                     6
   conceptualization of Cascadia helps with this comparison.
                                                                                     7
 7
   Social Construction of Landscape: Cascadia, the Salish Sea, and the SWA
                                                                                     8
 8
                                                                                     9
 9
10 This faltering construction of a borderless bioregion is reminiscent of the Cascadia 10
   project, often employed by environmental movements as a symbol for nature- 11
   based politics. Sparke (2002b: 12) defines Cascadia as:
                                                                                    12
13
                                                                                    13
                                                                                    14
14
        [A] concept cross-border region, an idealized transnational space on the Pacific
15
                                                                                    15
        coast of North America, bridging the 49th parallel and linking the Canadian
16
        Province of British Columbia and the United States of Washington and Oregon.
                                                                                    16
17
                                                                                    17
18 Like the SWA, Cascadia has failed to mobilize in the general population's 18
19 imagination as a singular region despite two decades of promotion by environmental 19
   advocates and, more recently, business elite. Interestingly, proponents of Cascadia 20
   still tout the region as an emerging transitional region-state (and a distinct cross- 21
22 border region) despite its lack of economic and political integration and the lack 22
   of tangible outcomes prophesized by its ardent supporters. Part of the drive is the 23
   powerful metaphor based on images of a singular, beautiful bioregion. This idea 24
25 has also emerged with the new term of Salish Sea, which in 2010 became the 25
26 official name to refer to the waters between the Strait of Juan de Fuca and Haro 26
   Strait. The name had been used for more than two decades by environmentalist, 27
28 indigenous groups, and scholars, however the official naming was deemed an 28
29 important step to publicly recognize the pre-colonial boundaries of the region and 29
   to begin to conceive the region as a connected ecosystem (Tucker 2013).
                                                                                    30
31
       The popularization of the Ernest Callenbach's (1975) book Ecotopia partly 31
32 contributes to the creation of the concept of Cascadia and arguably, the Salish 32
33 Sea as a regional identity. The widespread readership of Ecotopia helped create 33
   an imagined geography that portrayed the Pacific Northwest as a united (and 34
35 uniform) geographic area whose residents were environmentally-minded. Joel 35
36 Garreau's 1980s bestseller the Nine Nations of North America also puts forward 36
37 the idea of Ecotopia—stretching from Santa Barbara, California to Southeast 37
38 Alaska—in which a shared conservationist ethic and acceptance of alternative 38
39 lifestyles fostered a regional society which transcended national differences 39
40 (Coates 2002). These conceptualizations of the Pacific Northwest as a unified 40
   geographic continuum, whose residents, arguably, share a strong environmental 41
42 ethic helped lay the groundwork for the idea of a shared binational bioregion. 42
43 This ideology transformed into an idiom in the late 1980s when environmentalists 43
44 started characterizing the coastal Pacific as "Cascadia."
                                                                                    44
```

9781472424549.indb 74 2/3/2014 12:27:40 PM

2

3

4 5

6 7

8

9

16

22

25 26

31

The idea of Cascadia aims to be emotive, a geographic imagining that helps 2 to conjure up images of a "natural landscape." Cascadia, as Sparke (2002b) notes, 3 is a long-running project based on continually constructing images of a shared 4 geography. The branding of Cascadia as a trans-border bioregion is based on the 5 physical mountain range that runs north-south between British Columbia and 6 Washington, spanning the Canada–US border (Alper 1996, 1997). Although rooted 7 in bioregional idealism, the notion of Cascadia has grown to include neoliberal 8 entrepreneurial projects.

In fact, Sparke contends that the geoeconomic aims of the region have actually 10 replaced the earlier environmentally based geopolitical aims. He suggests that 10 11 conservative business forces and politicians who view the bioregion as a way 11 12 to build economic strongholds now replace the environmental Cascadia of 12 13 Callenbach's imagining. As with the SWA's positioning of the shellfish industry 13 14 (discussed below), this reinvention is part of wider trends, in which "a new 15 vocabulary of geoeconomics has replaced the old vocabulary of geopolitics" 15 16 (Sparke 2002a: 216).

Thus, despite the constructed discourse of "borderless" or "boundless" nature 17 18 in terms of "nature" and "resource use," both the Cascadia and the SWA projects 18 19 experience a very "bordered" environment. Within this context, I explore the 19 20 variable techniques the SWA employs to govern transboundary water at a local 20 21 scale. In particular, I explore how the relative fluidity and fixity of the border 21 22 influence the actors' ability to govern the shared waters.

23 23 24 24

## 25 Local Representation in Multi-Jurisdictional Committees

27 As discussed above, the environmental governance literature tends to position 27 28 the local actor in a privileged position without a critical engagement with their 28 29 actual capacity to govern. Looking closely at the SWA, it becomes clear that while 29 30 local actors have many positive contributions, their decision-making capacity is 30 31 decidedly limited.

32 Local NGO actors provide a number of valuable contributions such as the role 32 33 of environmental educator and advocate. Those that work within the SWA, report 33 34 that the local ENGO's played a pivotal role in the organizational structure of the 34 35 group through an assumed role of group liaison. For example, the local actors help 35 36 to provide momentum for the committee and help to keep the meetings running. 36

37 They also relay information between governmental and non-governmental sectors. 37 38 As groups often have the tendency to work within "institutional silos," these 38 39 multi-stakeholder forums help to widen the discussion and perpetuate practices of 39 40 inclusive governance. Several respondents involved in environmental governance 40 41 noted the importance of information sharing in their work. This is particularly 41 42 true in transboundary cases, where asymmetrical governance structures between 42 43 Canada and the US governments (as in other border geographies) benefit from 43 44 neutral platforms to help "level" the playing field. 44

9781472424549 indb 75 2/3/2014 12:27:40 PM

11

12

13

14

15

16

17

18

19

20

38

39

40

41

1 Within the SWA committee, the local organizations tend to function as a 2 connector of people, ideas, and issues. For example, Margaret Cuthbert, one of 3 the founding members of the SWA described her role as a "switchboard operator" 4 where she and her husband. David, were "basically conducting traffic" between groups. When there was an institutional lull in the committee, she was able to 6 help prod the governmental employees into assuming different roles. Margaret reflected in an interview at her home in White Rock, British Columbia on the early stages of the committee and her role in getting the group organized. 9

4

8 9

10

11

12

13

14

15

16

17

18

19

20

39

40

41

[At that point] there were no action items—no leadership, nothing. At that meeting, I went over to [one member of the committee] because she is a real go-getter. If we can get a chair for this committee, would you be willing to donate the minutes. She said 'yes.' And then, I went over to the province and I took [the committee member] aside—because I knew his skills—and I said 'would you be willing to chair the meeting if someone else took the minutes' and he said, 'I will think about it.' And, so, I got them to talking to each other. And then ... there was suddenly a change in the committee ... and the whole dynamic changed. And everyone now knew that we would have real minutes. Before ... everyone was quite frustrated and yet [the governmental agencies] weren't prepared to do it.

21 21 22 Here, Margaret drew on personal experience and connections to foster leadership 22 within the committee. Knowledge of the participants' personalities and their 23 professional capacity (i.e. whether they were "action-oriented," driven by 24 25 this specific issue, or had the time to invest in committee work) helped in the 25 26 coordination of a new committee structure. Orchestrating the logistical fabric 26 of the SWA—such as who would be the note-taker, who could provide meeting 27 28 venues, and who could chair the meetings—proved a huge asset. The initiative, 28 29 local knowledge, and passion for the issues enhance the capacity of the committee. 29 30 Leadership also plays a significant role in the governance process and helps 30 31 lesson the impacts of a "bordered" environment. Passionate (and often out-spoken) 31

32 local stakeholders provide momentum for the maintenance of the committee. For 32 33 example, one state employee involved in the SWA described Geoff—Founder 33 34 of Drayton Harbor Community Shellfish—as an "enviro-warrior" who brought 34 35 unfaltering determination to the issue of water quality. Geoff was described 35 as "determined, driven and a true leader" in the environmental field. The state 36 37 employee reflected in an interview: 37 38

With watershed planning, you always need leadership and you need spark plugs gave both like few I have ever seen. And he is still going.

42 Another role of citizen actors in the SWA members is to maintain momentum 42 43 with committee work. The local stakeholders assume the role of advocates for 43 44 the environment by instigating action (and warding off complacency) in the 44

9781472424549 indb 76 2/3/2014 12:27:41 PM

3

4

5

6

7

8

9

10

11 12

13 14

15

22

23

24

25

26 27

33

34

36

37

40

41

42

43

44

1 governance process. They also propel the process by asking questions and probing 2 governmental employees to take their action further. As Margaret noted:

3 4

5

6

7

8

9

10

11

12

13

I think that the real impetus [of the SWA] has been from the grassroots. I think that the agencies went along because there was an opportunity through the Georgia Basin Ecosystem Initiative. Then, after the five years the Georgia Basin Action Plan, there was a motivating factor in terms of funding that gave staff in Canada something to work with and they wanted to appear to be doing something. But the real impetus came from [stakeholders] ... And then when we came along—and we were just mouthy—we were the non-profit kind-of trying to figure out what the heck's going on, mouthy volunteers. And slowly and surely we got to figure out a lot more of what was going on. And I think that our role has not changed that much. I think we still are the thorn that prods action and I think that's a valid description.

14 15

16 Here, Margaret describes the role of citizen actors as "thorn that prods action." She 16 17 suggests that by being visible or "mouthy" they were able to solicit action within 17 18 the group. Conversely, she suggests that mandates and the need to "appear" to meet 18 19 public expectations largely drive the work of civil servants. A range of respondents 19 20 (both governmental and non-governmental actors) made this distinction between 20 21 "mandated work" and "principled work," For example, one Washington state 21 22 employee said:

23

I wish that the government entities could be more like [the environmental groups]—passionate and dedicated. However, the government employees are often more conservative—more timid.

28 Sustaining energy in the group, therefore, proved to be a key role for citizen actors. 28

29 The ability for a local group to focus on a specific project (rather than directed by 29 30 multiple and sometimes conflicting mandates) helped the group to maintain focus. 30 31 This role was particularly important as governmental employees reported that 31 32 over-extended schedules, demanding workloads, and a shifting political climate 32 33 tended to limit their participation in the stakeholder process.<sup>8</sup>

A tangible example of the local contribution of the SWA is the habitat-mapping 35 project, which ultimately led to the production of the Boundary Bay Habitat

36 37 38

41

9781472424549 indb 77 2/3/2014 12:27:41 PM

This is not to say that the characterization of governmental employees as "passive" should be extended across the board. Many of the governmental actors interviewed across the Canada-US border have similar characterizations of those described for the NGOs (passionate and dedicated) and have made significant gains in transboundary water governance approaches. However, scale and authorship tend to temper individual laureates in governmental cases. For example, within the governmental sector individual authorship 43 is less common (i.e. your work is *for* the Province, the State, the City, or the Nation, writ 44 large, rather than a more specific—smaller scale—local group).

1 Atlas. The multi-level connections served to bring volunteers together to map the 2 shoreline using Global Positioning System devices and then enter the information 2 3 into digital databases. The local groups organized the mapping project by drawing 4 on a large volunteer base—in both Washington and British Columbia—through 4 5 community outreach campaigns and personal contacts. In the end, funding and 5 6 expertise from various levels of governance—both governmental and nongovernmental—and in both Canada and the US helped to complete the project. 7 The ability of local actors to remain active participants in multi-jurisdictional 9 and international issues is, in large part, a matter of timing and the type of issue 9 10 addressed. As Van Rooy (1997: 92) finds in her work on civil society, NGOs tend 10 11 to have the most influence on "highly salient, low policy issues accompanied by 11 12 early and continuous access to decision-makers." This matches the conditions of 12 13 the SWA Boundary Base case, where there is great public interest in the issue, but 13 14 it remains a "low-policy issue" because the issue lacks crisis status (ibid.). This 14 15 situation tends to foster greater involvement at the subnational level, as crises—at 15 16 the international level—are likely to attract the attention of federal-level employees. 16 17 The involvement of local actors in the early stages of the SWA development 17 18 contributed to benefits associated with a vertically integrated governance structure. 18 19 19 20 20 Information Sharing and Access to Policy Makers 21 21 22 Information sharing is another benefit of these regional binational groups. SWA 22 respondents consistently reported this as one of the greatest strengths of the group. 23 24 Through the roundtable process, actors gleaned information from different sectors 24 and different jurisdictions. This information exchange occurs through a variety 25 of mediums, including: bimonthly meetings, digital listserves, co-investigation of 26 studies, co-production of reports, field trips, and shared work parties. For example, 27 28 the SWA meeting minutes document this type of multi-jurisdictional exchange: 28 29 29 30 30 Environment Canada is in discussions with the Semiahmoo First Nation regarding 31 water quality in Semiahmoo Bay and Little Campbell River. Through the Beach 31 32 Hero program, we realize that poaching is a big issue, and we are collecting data 32 33 on poaching. There is a new regulation in place now that prohibits discharge of 33 34 sewage from recreational boaters. There is a possibility of Environment Canada 34 35 35 being able to fund outreach activities through the Georgia Basin Action Plan. 36 Please contact AC or JB for more information. (October 4, 2006) 36 37 37 38 Another example of the multi-jurisdictional exchange: 38 39 39 40 40 IJC is working with 4 other Semiahmoo band members to argue against the 41 new treaties that Gordon Campbell is attempting to establish. They are also 41 42 working toward claim for access to marine animals as part of aboriginal right 42 43 for sustenance, and also pursuing avenues to facilitate the cleanup of the water 43 quality in the estuary so that it may be re-opened for the band/public. 44 44

9781472424549.indb 78 2/3/2014 12:27:41 PM

1	MC voiced concerns regarding the dog off-leash concerns in the East White	1
2	Rock beach area. JB noted that she recently received a phone call from a	2
3	citizen regarding the issue, and that signage in the area may help with foreshore	3
4	education. (August 2, 2006)	4
5		5
6	In the first case, the Semiahmoo First Nation representative shared information	6
7	regarding their work on treaty-rights as well as access to marine mammals.	7
8	Grounding these complex issues of treaty-rights to the site of Boundary Bay	8
9	helps other members of the SWA connect with the issues and increase the scope	9
10	of its relevance beyond the immediate parties. In the second case, the need for	10
11	educational signage regarding off-leash dogs makes its way from a concerned	11
	citizen to the committee. The item, flagged for action, goes through the appropriate	12
13	jurisdictional channels. Whether this comes to fruition, is largely dependent	13
14	on the priority (and funding possibilities) of the responsible office. However,	14
15	documenting the concern helps to initiate this process of action.	15
16		16
17	minutes (1999):	17
18		18
19		19
20		20
21	tour was a good opportunity to discuss the methodology used in Washington	21
22	State for watershed analysis and similar challenges on both sides of the border of	22
23		23
24	their approach to watershed analysis and a case study of Drayton Harbor and is	24
25	now undertaking a case study of Birch Bay.	25
26		26
		27
	parallel research studies in Canada and the United States. However, as discussed	
	below, the coordination of field trips has markedly declined in recent years.	29
30		30
	Mitigating Asymmetry	31 32
32	The stalesholders' forum also halve to neutralize (although not completely) the	
	The stakeholders' forum also helps to neutralize (although not completely) the	
	political asymmetries of the actors. In this process, the ENGO group reported that	
	access to the governmental employees was a tremendous asset to their cause. As one ENGO participant reflected:	36
37	one ENGO participant renected.	37
38	What we find at those meetings, by sharing and having the dialog, they hear from	38
39		39
40		40
41	are allowed to talk about within a certain mandate and they have to be careful	41
42	•	42
43		43
44		44
. 7	needs to be done in reminds them of the things that are not getting dolle. They	

9781472424549.indb 79 2/3/2014 12:27:41 PM

1 then have the opportunity to take that back, which I think performs a function 1 2 2 which is a really nice opportunity—a nice opportunity for them to really get the 3 goods and it is a really good opportunity for the community to be inputting. 3 4 4 5 In the above passage, the local stakeholders view direct access to policy makers 5 6 as a way to advance the community voice into decision-making processes. This is consistent with Van Rooy's (2004) findings that access to policy makers was an essential component of building institutional capacity for the NGOs. Dialog with different scales of government allows the transfer of ideas from "the ground" 9 10 up." The multi-stakeholder format opens up space for a dialog between different 10 11 stakeholder groups and agencies that would not necessarily be in conversation 11 12 otherwise. This mixing of groups helps to stave off the silo effect, in which the 12 13 decision-making process omits the consideration of other sectors. In this case, 13 14 the local groups have political agency—the access to the governmental decision- 14 15 makers gives them a sense of power. This agency counters the "local trap" concept 15 16 in which local groups tend to be present in name only. 16 Access to governmental employees was particularly salient in a transboundary 17 17 18 setting, as local groups received unprecedented access to policymakers from 18 19 across the border. The respondents considered this important because the groups 19 20 were not as familiar with the political structure or governance processes of the 20 21 "other country." Having a forum where the officials and stakeholders from both 21 22 sides of the border were present helped the members mitigate the asymmetry of 22 governance structure and reduce the perceived "impenetrable" bureaucracy of an 23 unfamiliar government process. 24 One group indicated that they, "perhaps naively," thought that the presence of 25 25 26 US governmental officials in the SWA could provide some political advantage for 26 greater action on the Canadian side. They reflected: 27 28 28 29 29 Maybe the Americans ... maybe if it is proven that there is something that comes 30 30 from the Little Campbell and crosses the border—maybe the Americans can 31 say something to the Canadians that can get us motivated. But, it really has not 31 32 been proven in any way, shape, or form and it has become obvious to us that 32 33 neighbors at this level—don't make those demands of each other. 33 34 34 35 The local NGO stakeholders had envisioned transboundary work to provide 35 more opportunities to place political pressures at a federal level. This group was 36 disappointed to find regional governance (i.e. "neighbors at this level") had limited 37 access to "higher-level" decision-making power (i.e. a direct line to Ottawa or 38 Washington, DC). More specifically, they were frustrated that US delegates did 39 40 not have the capacity (or at least they did not employ that capacity) to pressure 40 41 the Canadian government to act more resolutely on the cleanup of Boundary Bay. 41 42 42 43 This "silo effect" continually came up in the interviews and the transboundary 43 44 workshop as a barrier to transboundary cooperation and local engagement in governance issues. 44

9781472424549.indb 80 2/3/2014 12:27:41 PM

2

3

4

5 6

7

8

9

39

1 This point challenges the governance literature, which often champions local 2 participation as the most appropriate scale to govern water. However, rarely is 3 it postulated that the local might engage in this process to have better access 4 to the federal or supranational scale of governance. This is salient particularly 5 within a transboundary setting, where the watershed is simultaneously "local" and 6 "international" and the managers transect across several political jurisdictions.

Although the SWA members did not always realize the full advantages of 7 8 a transboundary forum in terms of politicking, information sharing produced 9 tangible benefits. For example, the three most common barriers to transboundary 10 cooperation reported by respondents include: mismatched governance structures, 11 different governance cultures, and different mandates. Providing a forum where 11 12 actors meet on a regular basis and in relatively informal manner provides a great 12 13 opportunity to remove these barriers. In general, the meetings foster an information 13 14 exchange about current issues (environmental, policy, economic, social) facing 14 15 Boundary Bay. For example, every meeting starts with an educational presentation 15 16 on environmental or policy issues surrounding Boundary Bay. These presentations 16 17 serve multiple purposes. First, it provides the members with up-to-date information 17 18 regarding the scientific and policy efforts that are occurring throughout the region. 18 19 Second, it provides a chance for a specific actor to discuss his/her individual role, 19 20 as well as the role of his/her office, in protecting the Boundary Bay habitat. This 20 21 information provides a way to navigate the bordered geographies and complexities 21 22 of multi-jurisdictional governance. Even those that are not present at the meeting 22 23 receive the meeting minutes in a digital Listserve, which often includes a copy of 23 24 the presentation and the presenter's contact information. This governance structure 24 25 fosters an information exchange that contributes to closing the knowledge-gap 25 26 between transboundary actors. 26

Another asset of the SWA meetings is the dialogue that occurs between 27 27 28 members. The group discussion contributes more than just exchange of facts 28 29 and information; it also helps to create a shared vocabulary around the issues. 29 30 The SWA members represent a wide range of disciplines, such as: civil servant, 30 31 tribal representative, water technician, municipal manager, water engineer, and 31 32 environmental education volunteer. Each of these participants comes to the table 32 33 with a distinct professional culture, which is rooted in its own nuanced language 33 34 and worldview. Several of the SWA members that I interviewed suggested that 34 35 having a multi-disciplinary, multi-jurisdictional organization helps members 35 36 break down these institutional silos. These reflexive opportunities occur as actors 36 37 meet outside of their everyday institutional framework—e.g. while at multi- 37 38 stakeholder meetings, workshops, or conferences. The quote below from an 38 39 ENGO representative highlights the importance of this interchange:

40 40 41 41 You know, we were sitting around, and I think I mentioned this to you, that 42 one of the provincial folks—I think she was from up North. She said, 'well, 42 43 we dialog with the local community' and when I asked her 'who?'—she named 43 these groups that are, you know, at such a remote level—I said, 'well that is not 44 44

9781472424549 indb 81 2/3/2014 12:27:42 PM

- 1	the grassroots, that is <i>not</i> the local community—those are interests that are so	
2	far removed from the real community—how did you ever get real community	2
3	input?' 'Oh,' she said, 'I never thought of it that way.'	3
4		4
5	In this case, the provincial employee was referring to working with a non-profit	5
6	organization that operates at a province-wide scale, rather than at a local scale.	6
	In the discussion, the provincial employee's conflation of "non-governmental"	7
	with "local" troubled the ENGO representative. The interchanging of "local,"	8
	"regional," or "watershed" scales by both the practitioners and theoreticians of	ç
	environmental governance also illustrates the ambiguity between jurisdiction and	
11	scale (Paquerot 2007) and the social construction of scale itself (Marston 2005).	11
12	One way to mitigate this ambiguity is through dialogue. The governmental and	
	non-governmental actors were able to negotiate a common understanding of the	
	term "local" through dialogue, thereby decoupling the assumed local scale with	
	non-profit status. This reflexive process provided space for a new understanding	
	of a common term, which held very different meanings to each of the participants.	
17		
18		18
	The SWA helps to create a neutral setting, where actors representing multiple	
19	scales and multiple professions, can come to the table to discuss issues of shared	
21		
22		23
23 24	replace political borders for the purpose of management.  In this section, I illustrated how local actors contribute to the transboundary	
	·	
	governance process. In the next section, I turn to the specific techniques that	
	the SWA use to enact environmental governance. I then present the limitations	
	(barriers) to governance—particularly in a post-9/11 context.	27
28		28
29	Environmental Educations Civing Voice to Dist. Water	29 30
	<b>Environmental Education: Giving Voice to Dirty Water</b>	31
31	A common relative la feel a calanda de la circa circa con decida common con esta con la circa la circa common con esta circa con decida circa common con esta con la circa con decida con d	
	Acommon role for local ENGOs is to give voice to, and raise awareness of, ecological	
	systems (Van Rooy 1997; Tvedt 2004). Normalizing the concept of "saving" the	
	environment achieves this heightened awareness by employing techniques of eco-	
35	governmentality <sup>10</sup> and ethopolitics. <sup>11</sup> For Boundary Bay, this voice is enacted both	
36		36
37		37
38	10 The idea of ecological governmentality builds on Foucault's idea of biopolitics;	38
39	marshing the consent femaled has applicated it to non-branch female. For on-in-denth discussion,	40
40	of eco-governmentality, see Darier (1999).	
41	11 Rose (1999) defines emoporates as a way to characterize the ways which these	41
42	reductes of name individual and concentre existence. Sentiments, values, benefits individual	42
43	to provide the interior which the ben governing of autonomous marviaum	43
44	can be connected up with the imperatives of good government" (477).	44

9781472424549.indb 82 2/3/2014 12:27:42 PM

3

4 5

6

7

8

9

20

21

22

23

24

28

1 within the wider community, through environmental education campaigns, and 2 within the stakeholders group meetings as environmental advocates.

ENGOs often employ environmental education campaigns to impress upon the 4 public the importance of protecting their communities' ecosystem. The SWA uses 5 two methods in their education campaign for clean water: a nature society approach 6 and a cultural, economic approach. The former champions the protection of the 7 environment for "nature's sake," while resource protection, specifically shellfish 8 harvesting, drives the latter. The latter conflates economic and environment 9 terminology, thus folding resource economy into the natural world.

10 SWA members such as Geoff Menzies take the position that protecting water 10 11 quality helps to revitalize a local, resource economy. However, unlike other 11 12 more public/visible resources (i.e. forestry), part of the education effort requires 12 13 normalizing the idea that shellfish harvesting is "worthy" of saving. Because 13 14 shellfish harvesting is often outside of the experience (and discourse) of many of 14 15 the residents, it is sometimes difficult to obtain wide support. In the SWA case, the 15 16 environmental education programs attempt to contextualize the shellfish by using 16 17 the (in)ability to harvest as an indicator of the general health of the ecosystem. As 17

18 one member of the SWA reflected: 18 19 19

20

21

22

23

24

We like to talk with people about how the shellfish themselves are an indicator. You can't eat the shellfish, then your water is dirty. People might say, no, no, as long as you can swim in it it's clean—but that is like saying next year, as long as you can wash your feet in it, it is clean.

25 Here, the stakeholder voices concern that people's expectations for clean water 25 26 (and expectations for a viable shellfish population) are continually degraded. 26 27 The bay then suffers from continuous neglect as the population views shellfish 27 28 harvesting as remnant of the past.

This is particularly challenging in a politically bifurcated watershed, because 29 29 30 the policies towards shellfish beds and water quality are notably different on the 30 31 US and Canadian sides of the watershed. In Canada, when Boundary Bay closed 31 32 in 1962, the Canadian government in essence turned its back on the problem. The 32 33 government closed the shellfish to harvesting; therefore, it became a non-issue. 33 34 In the US, however, different political mandates to protect marine waters drove 34 35 an effort to address the shellfish closure. The different governmental approaches 35 36 to the problem perpetuate different cultural attitudes (see Norman 2013 for full 36 37 discussion of this). The work of the SWA helps neutralize the asymmetrical 37 38 governance structures—bringing the parties into conversation with each other.

39 The education campaigns, then, serve multiple purposes: to modify behavior 39 40 to improve water quality standards, maintain a (political-economic) culture of 40 41 shellfish harvesting, and construct the waterscape as shared (beyond the political 41 42 boundary). However, keeping up with the education campaigns proves trying 42 43 particularly due to the rapid growth rate in the area. Many of the people moving 43 44 to the Boundary Bay region have no historical connection to the place or nostalgia 44

9781472424549 indb 83 2/3/2014 12:27:42 PM

1	for shellfish harvesting (as a resource commodity or cultural practice). As one	1
2	environmental stakeholder noted:	2
3		3
4	I would say at least half of the population of White Rock here now never lived in	4
5	White Rock at a time when you could do recreational harvest [pre-1962], let alone	5
6	there was commercial harvest—so they can't even relate to it as an issue. So, you	6
7	talk with these people, and they say, well it's like talking to people about	7
		8
8	having fish this big that you could catch in a river. Well, that's the past—There is	
9	no point in talking about this, so they are not really interested and then, when we	9
10	take it a step further, and, yeah, but it is a total perfect indicator of general health,	10
11	so, if you are willing to let it go, you are willing to let everything go. Is that what	11
12	you really want to do? Then maybe people think about it a little bit.	12
13		13
	In an effort to raise awareness of the water quality issues in Boundary Bay,	
	one environmental group uses a community shellfish farm to engage the public	
16	and attempt to construct a shared ecological bioregion. This effort, as one state	
17		
18	we are all in this together." By making shellfish farming a public event—and	18
19	creating an embodied experience through the physical act of harvesting—the	19
20	community of participants is more likely to support measures to protect its habitat	20
21	(Taylor 2004; Van Rooy 2004). Their investment of time and experience translates	21
22	into an investment of concern for the wider ecosystem. One state official advocates	22
23	for the community shellfish:	23
24		24
25	Let's do the work, let's keep it open, let's sell the product, let's reinvest the money	25
26	in the community and the projects and make it a really positive cycle of success.	26
27		27
	In this case, the respondent employs political economic terminology to advocate	28
	for the maintenance of clean water and the protection of a resource industry.	
	Conflating economic and environment terminology commonly occurs in	
31		
	"competitive" to describe ecological systems has appeared in environmental	
	literature since Darwin's <i>Origin of Species</i> . This collapse of disciplinary discourse	
	is unsurprising considering the over-arching and far-reaching influence of	
	the Industrial Revolution. In Darwin's case, his marriage into one the largest	
	· · · · · · · · · · · · · · · · · · ·	
	industrialist families in England, certainly had an impact on how he framed his	
	reflections on nature (Worster 1977). Some suggest that the conflation of natural	
	and economic terminology is part of a wider neoliberal approach to environmental	
	issues (Sparke 2002a). The caption under the EPA's shellfish education page	
40	supports this claim:	40
41		41
12	Protecting shellfish as a culture, a community investment and an economic	42
13	sector is a joy and responsibility that belongs to all of us as community members,	43
14	shoreline property owners, businesses and government agencies.	44

9781472424549.indb 84 2/3/2014 12:27:42 PM

1	This trend is observable in other resource industries as well. Mansfield (2003a, 2003b),	1
2	for example, draws on the imitation crab industry to show how biophysical	2
3	discourses are folded into economic geographies. This process occurs "by making	3
4	distinctions about the world that then become important for how economic activity	4
5	can work" (2003a: 176). Similarly, Bridge and McManus (2000) explore how the	5
6	resource sectors of mining and forestry adopt discourses of sustainability in order to	6
	avoid crises of environmental criticism. They argue, "regulation of the forestry and	7
	mineral sectors in contemporary market economies is increasingly achieved through	8
	the deployment and co-optation of narratives of sustainability" (2000: 11).	9
10		10
	"nature's sake" or for the revitalization of a resource economy based on shellfish	11
	·	12
	the main community environmental education programs for the area was born	13
	from the remnants of a private shellfish business, as discussed in the next section.	14
15		15
	The Business of Saving Shellfish	16
17	The Business of Surring Streetyless	17
	In 1992, an eager entrepreneur and trained agriculturist purchased a shellfish	
	farm on Boundary Bay (specifically Drayton Harbor). The new owner was ready	
	to make the business investment a life-long pursuit. However, three years after	
	the purchase, Washington State closed down several shellfish sites due to excess	
	bacterial contamination, including Drayton Harbor. Thus, the new owner closed	
	the business prematurely.	23
24		
	years to cleaning the water. Through a lot of hard work and multi-jurisdictional	
	coordination between city, NGO, private, and tribal actors, a small portion of the	
	bay (on the US side) reopened for shellfish harvesting with conditional permitting	
	(excluding rain events, from which the water quality significantly declines).	
	Although the opened area was too small to sustain a business operation, it attracted	
	the attention of a non-profit environmental group interested in using the site as an	
	educational model.	31
32		
	knowledge, facilities, and passion for shellfish harvesting, to turn the operation	
	into a community education site. This site, which is still in operation today, aims	
	to bring shellfish harvesting back into the fabric of the community by creating	
	widespread socio-economic—political buy in. They publicize their work through	
	weekly appearances at the local farmers' market and through occasional write-ups	
	in the regional newspapers. Several of the actors involved in the clean-up efforts	
	now participate in the SWA.	39
		40
40		
	Environmental Education Along the Bay	41
42		42
	The stakeholders on the Canadian side of the bay participate in a more traditional	43
44	model of environmental education which champions the environment—as	44

9781472424549.indb 85 2/3/2014 12:27:42 PM

```
1 "nature"—through programs such as Ocean Days, Stream Keepers, and Birds on the
 2 Bay. They distinguish their interests as a "matter of principle," rather than "mandates
 3 that are of their own interest." Because the actors do not personally benefit (i.e. "we
   don't live, we don't swim, we don't harvest" on the bay) they see themselves as
                                                                                      4
   enacting a voice for the ecosystem. As one Canadian member of the SWA reflected:
                                                                                      5
                                                                                      6
 6
 7
                                                                                      7
        We come at it as a point of principle. To us, the water should be clean. It is that
 8
        simple. It should be clean, it should be swimmable. It should be clean for the
                                                                                      8
 9
        critters' sake. Let alone if we want to eat them or not.
                                                                                      9
                                                                                     10
10
11 However, as they engage in dialogue with other groups and individuals involved 11
12 in Boundary Bay stewardship, they also recognize the cultural and economic 12
13 importance of shellfish harvesting. Both of these approaches, the nature society 13
   and the cultural-economic, attempt to modify community behavior for the same 14
15 result—fostering a natural environment clean enough to sustain a harvestable 15
16 shellfish population.
                                                                                     16
17
       Although both of the above-mentioned approaches situate their cause within a 17
18 wider transboundary landscape, the specific activities rarely span the Canada–US 18
19 border. The Drayton Harbor shellfish project is less than a mile from the border; 19
20 however, the volunteers primarily are US-based. Similarly, the education projects 20
21 based in the greater White Rock region rarely capture volunteers from beyond 21
22 the border, despite framing their project with hydrological rather than political 22
23 borders. Occasions do exist where the White Rock and Blaine communities 23
   coordinate projects (such as the digital mapping project described above).
25
       However, this sharing of activities has reportedly declined due to increased 25
26 security measures at the border. A recent study of transportation trends in North 26
   American ports of entry post-9/11 details these changes (Olmedo and Soden 2005). 27
28 They estimate that border wait times have increased from an average of 20 to 30 28
29 minutes to two to three hours. These delays reflect the material consequences of 29
   the increased security for living along, and/or frequently crossing, the Canada-US 30
   border. They also show, more generally, how the Canada–US border has become 31
32 less "passenger friendly" post-9/11, revealing a shift of national priorities from 32
33 expediting entry to securing borders. A 2007 article in the Globe and Mail 33
34 (Nov. 14, 2007) suggests that the increased security is straining diplomatic 34
35 relationships between Canada and the US. The headline reads, "U.S. security turning 35
36 border into parking lot, envoy warns." More recently, a comprehensive study by the 36
37 Fraser Institute finds that "security first" orientation within many branches of the 37
38 US government have led to a thickening of the border, which has damaged the 38
39
   economic relationship between Canada and the US (Moens and Galber 2012).
40
       For those involved in transboundary activities the increased border wait times 40
41 have material consequences. As one resource manager in British Columbia reflects: 41
42
                                                                                     42
43
                                                                                     43
        Post-9/11 the infrastructure to continue coordinating binationally just began
                                                                                     44
44
        to decline.
```

9781472424549.indb 86 2/3/2014 12:27:43 PM

1	Another SWA member from Washington State shared the sentiment:	1
2		2
3	,	3
4	attending these binational meetings—it ends up being a whole day.	4
5		5
	Stakeholders are increasingly reluctant to commit to meetings that require border	6
	crossing with conditions described repeatedly as "difficult" and "unfriendly." The	7
	long delays and increased security policies influence volunteers groups and NGOs	8
	who are less likely to get financial compensation for their time traveling. The	9
	increased security also affects the volunteer base and coordination of activities.	10
11	Respondents also reported a tempering of coordination because border guards	11
	increasingly interpret old border policies with greater stringency. As another SWA	12
	member reflects:	13
14		14
15	1 0 1	15
16		16
17	, ,	17
18		18
19	difficult to coordinate projects across the border.	19
20		20
	Even the physical transferring of educational material from one border town to	
	the next has become tenuous. As one respondent reported, "Quick jaunts to the	
	tourism office have become half day ordeals." Thus, the SWA respondents suggest	
	that increased border security influences the institutional capacity of these regional,	
	transboundary groups. The tendency of the SWA to hold their meetings primarily	
	in Canada, rather than switching venues between countries, aggravates these issues.	
27		
	employed more virtual communications to augment its meetings. Although, they	
	have Listserves, the group could really benefit from other technologies (such as	
	Adobe Connect or Google Hangout) to facilitate virtual groups meetings. Since the	
	Beijing Conference in 1995, virtual tools increasingly support the collaboration	
	of long distance (Smith 2003) and intra-state (Weerasinghe 2004) networks with	
	noted success. The possibilities to increase this collaboration using online tools	
	such as Second Life (Polischuk 2007, Sawyer 2007) and gaming and digital simulation programs are noteworthy (Gerson 2007). The fact that the SWA has,	
	to date, failed to employ these tools raises questions regarding the ability for the	
	SWA to maintain cohesion (and a transboundary bioregion identity) without the	
	physical act of meeting.	38
39	The isolated activities and the noted impacts of increased security post 9/11	39
	suggest that although the SWA members may view the Boundary Bay region as a	40
	porous and connected border region, the border remains fixed in terms of practical	41
	operations. It also suggests that the border bounds local actors more than their	42
	governmental counterparts, contrary to the environmental governance literature,	43
	which often depicts the local as more flexible.	44
	sepreto me rous uo more mentore.	- •

9781472424549.indb 87 2/3/2014 12:27:43 PM

1	Conclusion	1
2		2
3	In this chapter, I used the SWA to consider how the border is located in everyday	3
4	life, as it relates to transboundary ecosystem management. The SWA example	4
5	highlights the potential of local actors participating in transnational governance	5
6	activities. The passion and local knowledge of the local actors create a dynamic	6
7	institutional body, which may strengthen multi-jurisdictional governance	7
8	mechanisms. However, inadequate institutional capacity and divergent political	8
9	systems limit the participation of local actors in the SWA case. In particular, the	9
10	ability for the actors to coordinate projects and the binational cohesion-more	10
11	broadly—has come under increasing strain post-9/11. As discussed in this chapter,	11
12	as in other chapters in this volume—particularly Lamb's and Miggelbrink's	12
13	chapters, working within an international setting greatly accentuates the barriers	13
14	to achieving goals of shared governance.	14
15	This chapter shows how the SWA members interact with the border in	
16	attempts to transgress it for ecosystem conservation. Similar to other chapters	16
	in this volume, the narrative complicates the connection between borders and	
	the sovereign state. Although the shared vision of maintaining a viable shellfish	
	industry drove several of the actors to navigate through bordered spaces, the	
	political force of the border ultimately thwarted the members attempt to create	
	a "blurred" bioregion with hydrological borders. This analysis provides two	
	main insights into the governance of transboundary water. One, the way the	
	SWA presents itself (and its causes) in the education campaigns are indicative	
	of how they perceive and construct transboundary space. Secondly, the design	
	(and outcomes) of their projects provides insight into the material impacts of	
	the border.	26
27	In the next chapter, Madsen continues this discussion through an engagement	
	with actors along the US-Mexico border. Although the geopolitical and	
	sociopolitical situation is different from the Canada–US border context, similarities	
	of tensions at the border is found, especially within the scope of the individual, the	
	body. Ultimately, it is the transgressions of these geopolitical borders that provide	
	interesting—and at times surprising—similarities across contexts.	32
33		33
34	D. C	34
	References	35
36	Almor D.V. 1006 The Idea of Coscodia: Emergent Transharder Degionalisms	36
37 38	Alper, D.K. 1996. The Idea of Cascadia: Emergent Transborder Regionalisms in the Pacific Northwest Western Canada, January of Paragraphy & Studies	
	in the Pacific Northwest-Western Canada. <i>Journal of Borderlands Studies</i> ,	39
39	10(2), 1–22.  Alar D. V. 1007. Transhaundary Environmental Palations in Pritish Columbia and	
40 41	Alper, D.K. 1997. Transboundary Environmental Relations in British Columbia and the Pacific Northwest. <i>American Review of Canadian Studies</i> , 27(3), 359–83.	
	Bridge, G. and McManus, P. 2000. Sticks and Stones: Environmental Narratives	
+2 43	and Discursive Regulation in the Forestry and Mining Sectors. <i>Antipode</i> ,	
+3 14	32(1), 10–47.	44
. T		

9781472424549.indb 88 2/3/2014 12:27:43 PM

1	Brown, C.J. and Purcell, M. 2005. There's Nothing Inherent about Scale: Political	1
2	Ecology, the Local Trap, and the Politics of Development in the Brazilian	2
3	Amazon. <i>Geoforum</i> , 36(5), 607–24.	3
4	Callenbach, E. 1975. Ecotopia. Berkeley: Banyan Tree Books.	4
5	Cheung, A. 2003. Semiahmoo Bay Water Quality Project. Prepared for Environment	5
6	Canada.	6
7	Darier, E. 1998. Discourses of the Environment. Malden, Penn: Blackwell.	7
8	Evans, J. 2004. What is Local about Local Environmental Governance?	8
9	Observations from the Local Biodiversity Action Planning Process. Area,	9
10	36(3), 270–79.	10
11	Garreau, J. 1980. Nine Nations of North America. Boston: Houghton Mifflin.	11
12	Gerson, S. 2007. Possibilities for Market-based Environmental Governance via	12
13	Second Life. Washington, DC: Woodrow Wilson International Center for Scholars.	13
14	Gibbs, D.C., Jonas, A.E.G., Reimer, S., and Spooner, D.J. 2001. Governance,	14
15	Institutional Capacity and Partnerships in Local Economic Development:	15
16	Theoretical Issues and Empirical Evidence from the Umber Sub-region.	16
17	Transactions of the Institute of British Geographers, 26(1), 103–19.	17
18	Hay & Co. Consultants. 2003. Semiahmoo Bay Circulation Study—Technical	18
19	Report. Prepared for Environment Canada. 20pp. + Appendices.	19
20	Herod, A., O'Tuathail, G., and Roberts, S.M. 1998. An Unruly World: Globalization,	20
21	Governance, and Geography. London: Routledge.	21
22	Jessop, B. 2004. Hollowing out the "Nation-state" and Multilevel Governance. A	22
23		23
24	UK: Edward Elgar Publishing, 11–25.	24
	Jessop, B. 2003. The Limits to Capital. <i>Antipode</i> , 36(3), 480–96.	25
26	MacKenzie, C. 1996. History of Oystering in the United States and Canada, Featuring	26
27		27
	Mansfield, B. 2003a. From Catfish to Organic Fish: Making Distinctions about	28
29		29
	Mansfield, B. 2003b. "Imitation Crab" and the Material Culture of Commodity	30
31	Production. Cultural Geographies, 10(2), 176–95.	31
	Marston, S.A., Jones, J.P., and Woodward, K. 2005. Human Geography without	32
33		33
	Moens, A. and Gabler, N. 2012. Measuring the Costs of the Canada–US Border.	34
35	Calgary: Fraser Institute, 45. Available at: www.fraserinstitute.org.	35
	, , , , , , , , , , , , , , , , , , , ,	36
37		
38		38
	Norman, E.S., Cohen, A., and Bakker, K. 2013. Water without Borders? Canada,	39
40	j	40
	Norman, E.S., Bakker, K., and Cook, C. 2013. Introduction to Themed Section:	41
42	, \ //	42
	Ostrom, E. 1990. Governing the Commons: The Evolution of Institutions of	43
44	Collective Action. Cambridge: Cambridge University Press.	44

9781472424549.indb 89 2/3/2014 12:27:43 PM

1	Paquerot, S. 2007. The Challenges of a Legitimate Governance of the Great Lakes	1
2	and the St. Lawrence: Between Ecosystem Considerations, Diversity, and	2
3	Fragmentation. Quebec Studies, 42(Winter), 111–31.	3
4	Picot, C., Nguyen, T.A., Roudet, A.C., and Parent-Massin, D. 2011. A Preliminary	4
5	Risk Assessment of Human Exposure of Phytotoxins in Shellfish: A Review.	5
6	Human and Ecological Risk Assessment, 17, 328–66.	6
7	Polischuk, P. 1996. Second Life: Options and Opportunities for EPA in a Virtual	7
8	World. Washington, DC: Woodrow Wilson International Center for Scholars.	8
9	Rhodes, R. 1996. The New Governance: Governing without Government. Political	9
10	Studies Review, 44(4), 652–57.	10
11	Rose, N. 1999. Inventiveness in Politics. <i>Economy and Society</i> , 28(3), 467–493.	11
12	Sawyer, B. 2007. Executive Summary of Serious Games: Improving Public Policy	12
13	through Game-based Learning and Simulation. Washington, DC: Woodrow	13
14	Wilson International Center for Scholars.	14
15	Sparke, M. 2002a. Between Post-colonialism and Cross-border Regionalism.	15
16	<i>Space &amp; Polity</i> , 6(2), 203–13.	16
17	Sparke, M. 2002b. Not a State, but More than a State of Mind: Cascading	17
18	Cascadias and the Geoeconomics of Cross-border Regionalism. Globalization,	18
19	Regionalization and Cross-border Regions, edited by M. Perkmann and	19
20	N. Sum. New York: Palgrave Macmillan, 212–40.	20
21	Shared Waters Alliance (SWA). 2007. The Shared Waters Alliance: Proactively	21
22	Addressing Water Quality in an International and Multi-Jurisdictional	
23	Watershed. Paper presented at The Georgia Basin Puget Sound International	23
24	Conference, Seattle, WA.	24
25	Swyngedouw, E. 2000a. Authoritarian Governance, Power, and the Politics of	25
26	Rescaling. Environment and Planning D: Society and Space, 18, 63–76.	26
27	Swyngedouw, E. 2000b. Elite Power, Global Forces and the Political Economy	
28	of "Global" Development. Oxford Handbook of Economic Geography,	
29	edited by G. Clark, M. Feldman, and M. Gertler. Oxford: University Press	29
30	Oxford, 541–58.	30
31	Taylor, R. 2004. Creating a Better World: Interpreting Global Civil Society.	31
32	Bloomfield, CT: Kumarian Press.	32
33	Tucker, Brian. 2013. Inventing the Salish Sea: Exploring the Performative Act of	
34	Place Naming off the Pacific Coast of North America. MA Thesis, Department	34
35	of Geography, Victoria: University of Victoria.	35
36	Tvedt, T. 2004. Development NGOs: Actors in a Global Civil Society or in a New	
37	International Social System? Creating a Better World: Interpreting Global	
38	Civil Society, edited by R. Taylor. Bloomfield, CT: Kumarian Press.	38
39	3, C	39
40	the 1974 World Food Conference, the 1992 Earth Summit and Beyond. World	
41	- · · · · · · · · · · · · · · · · · · ·	41
42	Worster, D. 1977. Nature's Economy: A History of Ecological Ideas. Cambridge:	42
43	Cambridge University Press.	43
44		44

9781472424549.indb 90 2/3/2014 12:27:43 PM

## Chapter 5 1 1 2 2 A Basis for Bordering: Land, Migration, 3 3 4 4 and Inter-Tohono O'odham Distinction 5 5 6 6 Along the US–Mexico Line 7 7 8 8 Kenneth D. Madsen 9 9 10 10 11 11 12 12 13 13 14 14 Introduction 15 15 16 The evolution of distinction among previously cohesive border communities is an 16 17 important bordering process, but one that remains largely hidden from view. Social 17 18 and cultural changes are often an inadvertent by-product of greater political and 18 19 economic divisions between states, but in turn they also further facilitate border- 19 20 based distinctions. With a strong social and cultural basis differences along borders 20 21 have the potential to become even more enduring than explicit law enforcement 21 22 and border-reinforcing activities undertaken by state actors themselves. This 22 23 process of social and cultural bordering is in large part effectively implemented and 23 24 ultimately perpetuated by non-state actors along the border—local communities 24 25 and cross-border relationships that are reluctantly and/or unwittingly drawn into 25 26 the bordering process. In this chapter I consider the case of the indigenous Tohono O'odham. The 27 27 28 division of their traditional land base between Mexico and the United States 28 29 in 1854 was not initially a barrier to interaction between the two sides, but over 29 30 time national distinctions developed within Tohono O'odham society. One of the 30 31 most important foundations for divergence was the Tohono O'odham relationship 31 32 to land, which was detached from traditional usage and encroached upon by 32 33 outsiders in two very different ways on either side of the border. In understanding 33 34 how variation in Tohono O'odham relationship to the land served as a basis for 34 35 internalizing the border to the point that today it serves as an us-them reference 35 36 point with profound cultural and political resonance, insight is gained into the 36 37 bordering process as carried out in local societies. 38 Many of the driving forces for bordering are often state-centric in nature, of 38 39 course. Whether motivated by economic or security interests, perceptions of state-39 40 level costs and benefits dominate decisions regarding when, where, and how to 40 41 control the international flow of goods and people. The fortification of sovereignty 41 42 against violation or encroachment is similarly dominated by national passions. 42 43 Although at the extremities of the state, borders are often "at the heart of nationalist 43 44 discourse about the meaning of the nation, of arguments about who should be 44

9781472424549.indb 91 2/3/2014 12:27:44 PM

30

37

38

39

40

41

included in the nation and who should be excluded" (Megoran 2004: 736). They are also important institutions and symbols in perpetuating a state's territorial power in an era of globalization (Paasi 2009). The Border Patrol often takes a particularly notorious function on the front line of these processes from the perspective of US local border populations.<sup>1</sup> 6

4 5

37

38

6 Yet concepts of central standardized control are both challenged and 7 perpetuated in the borderlands themselves by communities on the receiving end of state-level policies. It is in the borderlands where the nation-state as outlined by external boundaries is most tested and the alignment of nation and state most 9 questioned. The identities of those living in borderland communities spans or 10 11 ignores borders even as local residents are pushed to align more exclusively with 11 12 one side or the other (Hardwick and Mansfield 2009, Martinez and Hardwick 2009, 12 13 Konrad and Nicol 2011, Jones 2012). It is also in the borderlands that bordering 13 processes designed to ensure a minimum level of national homogenization are 14 15 frequently made transparent as border communities provide a basis for direct 15 16 international comparison. 16

In the present case study I take a regional and cultural approach to the political 17 18 geography of borders. By integrating the dynamics of land tenure and indigenous 18 19 relations with an understanding of what comprises a geographic unit of identity 19 and interaction I seek to connect the physical and legal dimensions of bordering 20 21 with its impact on the socio-spatial consciousness of border residents. Land and 21 22 territory may provide a basis for bordering in a technical sense, but it is related 22 cultural experiences and the internalization of distinction beyond the level of the 23 24 state that accomplishes the task of social bordering. Not all who live in border 24 25 regions experience the re-orientation of their land base in the way that the Tohono 25 26 O'odham have, of course, but other local processes may equivalently serve as a basis 26 for distinction and a catalyst for division. Similarly, it would be unwise to depend 27 on a single attribute in defining an identity (Prokkola 2011: 22). Nonetheless, land 28 has certainly played a critical role in the Tohono O'odham situation.

Semi-structured interviews with elected officials and community members 30 31 undertaken as part of my dissertation research (Madsen 2005) and related research 31 projects cumulatively provide insights on how contemporary individuals feel about 32 33 the international border. Supplemental primary sources included tribal newspapers 33 and archives at Venito Garcia Library in Sells, Arizona.<sup>2</sup> Several years of residence 34 and employment on the reservation and ongoing visits and contact with individuals 35 in the area provide a context for these issues on a more personal level. 36

39 For discussion of the Border Patrol's presence among the Tohono O'odham see 40 Luna-Firebaugh (2005), Madsen (2005), Spears (2005), Madsen (2007), Singleton (2008), 41 and Van Otten (2009).

9781472424549 indb 92 2/3/2014 12:27:44 PM

<sup>42</sup> In 2010, these files were transferred to the Tohono O'odham Cultural Center and 42 43 Museum, Himdag Ki: Hekĭhu, Hemu, Im B I-Ha'ap (Culture House: Yesterday, Today, 43 44 44 Tomorrow) in Topawa, Arizona.

2

3 4

5

6 7

8

9 10

11 12

13

Field research on this topic was informally authorized through the Tohono 2 O'odham Nation's Executive Office in 2001 and more formally reviewed and 3 approved by the Cultural Preservation Committee of the Tohono O'odham 4 Legislative Council in May of 2003. I also interacted with and received approval 5 in various forms from many of the districts (see Madsen 2005: 29–34, 223–4) that 6 make up the US reservation political system on the US side, as well as individual 7 communities which comprise each district. It should not be inferred, however, that 8 the results interpreted here represent an official position of the tribal government 9 or tribal members.

11

## 12 Bordering as a Local Process

10

13

27

44

14 Whether protecting territory against intrusion by others, regulating patterns of 14 15 interaction, or inspiring national allegiance, borders provide a legal justification 15

16 for control. But while on a national level they may command respect as an inherent 16 17 component of the contemporary nation-state (Agnew 2007), in the borderlands 17 18 many residents balance borders as conceived in an absolute sense nationally against 18

19 local cross-border connections. Given legal, economic, and political associations, 19

20 borderland residents are influenced by their respective countries in important ways. 20

21 National relationships exert constant pressure to re-direct associations that span 21 22 the border and compel borderland residents to identify in more substantial ways 22

23 with their domestic interiors, a process particularly noticeable among indigenous 23 24 populations. Sometimes this is to the point of even writing local borderland 24

25 societies out of a nation-state's history as happened with the indigenous Western 25

26 Abenaki of Vermont, New Hampshire, and Quebec (Manore 2011). A particularly elusive aspect of the alignment of nation and state is the process 27 28 by which borders come to have meaning to local residents based on fundamentally 28 29 different national understandings of territory and belonging. To more fully and 29 30 accurately conceptualize bordering, it is incumbent to recognize the ways in 30 31 which borders influence the daily lives of residents and come to be respected 31 32 as authoritative among local communities. The means by which borders are 32 33 internalized—not just as a legal phenomenon but as part of one's personal ethos 33 34 in terms of how the world is and should be organized—is crucial to understanding 34 35 the power that they possess. Nonetheless, the question remains as to where to 35 36 look for evidence of bordering practices outside of state-initiated processes, how 36 37 they impact particular places, and who takes part in such processes (Johnson 37 38 et al. 2011: 62). Processes of distinction between "us" and the "other" are often 38

39 hidden from view (Newman and Paasi 1998: 201) as part of a nebulous package 39 40 of cultural bordering and recognizing some of its component parts is critical to a 40 41 fuller comprehension of bordering practices. 41

In his biography of the Kyrgyzstan-Uzbekistan boundary, Megoran alludes 42 43 to the "gradual divergence" of political and macroeconomic redirection that led 43 44

9781472424549 indb 93 2/3/2014 12:27:44 PM

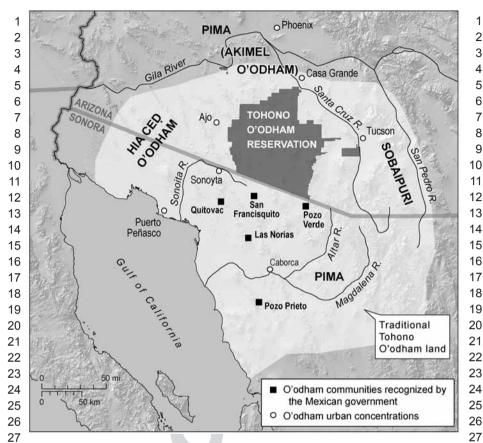
32

to a differentiation between those two countries (2012: 472). Such factors are 2 major driving forces in the bordering process, but differences between countries are eventually further and more forcefully manifest in the thought processes and group identities of border residents and in the mental maps with which people 5 make sense of their surroundings. In this way culture—an agglomeration of a group's history, practices, beliefs, and material manifestations thereof—becomes 7 a bordering process in its own right. Culture has long been used as justification for aligning nation and state, but in this chapter I refer not just to the meeting of two sets of traditions at borders as is commonly understood, but to the emergence of differences within a relatively homogenous society. Equally critical is how a 10 society holds onto past experiences vis-à-vis international borders. By analyzing 11 12 the content of a theatre play and audience reactions to its discussion about borders, 12 13 Strüver (2005) argued that internal European boundaries have persisted in people's 13 minds well past their geopolitical utility. Alternatively, Jones (2012) argues that 14 despite an outward acceptance of the sovereign authority of India and Bangladesh, 15 16 many Bengalis continue to think about national belonging in ways that transcend 16 17 state boundaries half-a-century after the emergence of that particular border and 17 despite a substantial ratcheting up of enforcement in recent years. Taking the 18 persistence of differences and similarities between people and places as a point 19 20 of departure, this chapter explores how border-based processes of distinction 20 21 between states become internalized in the first place despite deeply-held notions 21 22 of continuity within local communities. 22 23

For the Tohono O'odham in what is today southern Arizona and northern Sonora, 23 as with many indigenous groups, relationship to the land is a defining component 24 of their identity and one that often persists despite temporary absence or permanent 25 26 removal. The tribe's territory is a contemporary communal expression of that 26 relationship and is something integrally intertwined with traditional ecological 27 28 knowledge, language, and even social responsibility. Territory is central to many 28 people's national identity, of course, but for non-indigenous groups it is often in an 29 abstract sense more removed from everyday experience and lacks association with 30 a history which has stripped them of their greater territorial land base.

Despite significant cross-border linkages that endure to the present day (Weir 32 and Azary 2001, Spears 2005) the Tohono O'odham relationship to the land began 33 to be incrementally impacted by two very different concepts of native land tenure 34 and indigenous cultural rights when traditional Tohono O'odham territory was 35 divided between two countries with the Gadsden Purchase of 1854. As a result land 36 37 has been a driving force in shifting interactions among the Tohono O'odham and 37 38 re-orienting relations in two different directions. This was illustrated in a domestic 38 context by Henderson (1991) who showed that the political relationship between 39 40 American Indians and the US government was also an important component in the 40 divergent settlement patterns of Chiricahua Apache as they were settled in distinct 41 42 geographic contexts under varying social and political constraints. By contrast, the 42 43 Tohono O'odham relationship to the land became differentiated in situ, but divided 43 44 among two distinct national governments. Given an understanding of territory as a 44

9781472424549 indb 94 2/3/2014 12:27:44 PM



28 Figure 5.1 Traditional and present-day Tohono O'odham territory (after Erickson 1994: 17)

30 Note: Cartography by B. Trapido-Lurie.

33 political technology (Elden 2010), varying application of that technology claimed 33 34 and molded Tohono O'odham land and society on either side of the border in very 35 particular ways.

## 38 Seasonal Land Use and its Legacy

40 The manner in which O'odham-speaking people have been named and categorized 40 41 and their territory constrained in scope by successive Spanish, Mexican, Anglo, 41 42 and even Apache regimes provides a brief introduction to the dynamics of 42 43 indigenous regional identity in the Sonoran Desert. Translated into English the 43 44 term "Tohono O'odham" refers to "Desert People." This group was historically 44

9781472424549 indb 95 2/3/2014 12:27:46 PM

41

known throughout most of its post-Contact history as the Papago, a term that can be traced to initial contact with Spaniards. The availability of water defined seasonal migration of the Tohono O'odham and this was a dynamic not easily constrained in an arid climate with the arrival outside groups accustomed to more permanent settlement patterns. In the winter, "well" (natural spring) villages were 6 inhabited at the base of mountains. Upon arrival of the summer monsoon rains that provided moisture for crops and residents, settlements would relocate to basin "field" villages (Underhill 1939: 57, Lopez, Reader, and Buseck 2002). A village's traditional role in this seasonal arrangement is easily discerned based on 10 its placement within the basin and range topography of the Sonoran Desert and 10 11 institutionalized in many of the names by which many places are known yet today: 11 12 Gu Oidak (Big Field(s)), Newfield, Ak Chin (Arroyo Mouth, where summer rains 12 can be put to use for agriculture), Pozo Verde (S-cedagĭ Wahia, or Green Well), Sif 13 14 Oidak (Bitter Field), Covered Wells, Vaya Chin (Well Mouth), and even Tucson 14 15 (S-cuk Son, Black Water Spring). Substantial branching might occur as a group 15 16 broke up into multiple villages only to reunite several months later or as settlements 16 grew larger than a single village could support (Hoover 1935, Jones 1969: 171). 18 The Pima (also known as "Akimel O'odham" or "River People") were 18 differentiated through their association with more permanent settlements along 19 20 rivers, while the Hia-Ced O'odham ("Sand Papago") to the west identified with 20 21 more nomadic movement across starker desert landscapes. The later setting aside 21 22 of reservation lands and regulation of membership and identity in the US reinforced 22 these divisions. Also O'odham-speaking, but later to lose a unique identity, the 23 Spanish recognized Sobaipuris to the east along the San Pedro and Santa Cruz river 24 valleys. Although differences between the Pima and the Papago were probably no 25 greater than internal variation within each group, such categories became engrained 26 in the era of European colonization. In the reduction of traditional lands to their 27 present extent on the US side, Papago/Tohono O'odham took over as the dominant 28 identity of south central Arizona and northern Sonora even in areas where Pima 29 and Sobaipuri had been dominant. The Hia-Ced O'odham, retaining a unique 30 31 identity, were consigned to the Papago Reservation at the time of its creation.<sup>4</sup> 31 32 32 33 For a brief listing of O'odham place names see Saxton, Saxton, and Enos 33 (1983: 128–38). A more complete but older listing is available in an internal report by 34 the Papago Indian Agency (c. 1942). Confusing the issue for many outsiders is the use of 35 multiple names for single villages using different languages, translations, orthographies, 36 and dialects. Some locations may also have traditional, modern, or Saint names by which 37 they are known. On occasion a "well" name may refer to a government-dug variety rather 38 than a natural spring. 39 39

4 Fontana and Owens (2004) provide a brief introduction to the diversity and consolidation of various O'odham groups. For an excellent and in-depth discussion of the consolidation of Tohonon O'odham identity, see Booth (2000). The official tribal history (Erickson 1994) is also a good source. Not previously acknowledged within the formal political structure of the Tohono O'odham Nation, a new Hia-Ced District was approved by 43 the tribe in October 2012.

9781472424549.indb 96 2/3/2014 12:27:46 PM

3

4

5

7

8

9 10

32

39

40

41

42

44

Their seasonal pattern of residence provided the Tohono O'odham with 2 identity and sustenance. Field villages allowed the cultivation of tepary 3 beans, corn, squash, melons, chilies, and sorghum to supplement hunting and 4 gathering, whereas the latter dominated during time spent in the well villages 5 (Underhill 1939: 57, Nabhan 1985, Erickson 1994: 8-10, Lopez, Reader, and 6 Buseck 2002, Buseck 2003, Fazzino 2008). The harvesting of fruit from saguaros, 7 probably the single most important food to Tohono O'odham identity, took place 8 in early summer to a certain degree in both locations. Occasional visits were also 9 made to more permanent Akimel O'odham settlements along major rivers to 10 exchange goods and labor, especially in times of drought (Erickson 1994: 17).

11 Seasonal interactions between villages were disrupted during the Apache 11 12 threat in the late 1800s when many villages on the eastern edge of traditional 12 13 O'odham territory were left empty for extended periods of time as the 13 14 O'odham contracted into fewer villages for defensive purposes. After this 14 15 time, however, seasonal "village systems" once again began to disperse 15 16 (Hoover 1935: 262, Hackenberg 1964: 291-9). Traditional seasonal migration 16 17 patterns and accompanying village system expansion began to wane once again 17 18 in the 1900s (Wilson 1972: 115, 131) as locations with access to permanent 18 19 water and additional utility connections became accepted and even favored. By 19 20 the time the Papago Tribe was recognized as a domestic political entity with 20 21 a defined land base in 1937, for several decades the federal government had 21 22 been digging permanent wells and establishing and improving *charcos* (ponds) to 22 23 retain rain water (Erickson 1994: 103, 135, Lewis 1994: 149, Booth 2000: 118). 23 24 These efforts altered the need for migration and changed settlement patterns to 24 25 give rise to new village place names like Wainomi Ke:k (Iron Pipe Standing) 25 26 and Charco 27.5 Roads and other infrastructure are less determinative in Tohono 26 27 O'odham settlement patterns than in many places in the US but they are still 27 28 important. The lack of modern infrastructure in some locations resulted in 28 29 a gradual or even complete loss of population in "permanent" or "primary" 29 30 residents. While these two words may seem straightforward to outsiders, they 30 31 are loaded with misleading cultural assumptions not necessarily shared by 31 32 the O'odham.

33 Although residences were not fixed in the same sense that they are in many 33 34 other societies (Hoover 1935, Oblasser 1936, Hackenberg 1964) for the Tohono 34 35 O'odham a place's intrinsic importance as home was and is maintained despite 35 36 absence. This was true not only between seasons, but over years and even 36 37 generations. Current and formerly-occupied villages remain bound to each other 37 38 through history and culture. To others cycles of absence have the appearance of 38

39

2/3/2014 12:27:46 PM 9781472424549 indb 97

<sup>40</sup> Although in general agreement with the field-well dichotomy, Jones (1969) alternatively identifies many locations as charcos for the period he studied, 1900–1920. 42 Charcos certainly pre-dated this era, but increased in importance at this time. Place 43 names utilizing the O'odham terms "Wo'o" or "Vo" indicate an attachment to this type of 43 44 water source.

1 permanence but they were never an indication of abandonment for the Tohono 1 O'odham themselves. Nonetheless, Mexicans and Americans often viewed it 2 as such (Jones 1969: 103, Nabhan 1982: 69–71, Erickson 1994: 77) and that 3 4 perception was accentuated as seasonal migration gave way to longer periods of 4 absence. Even today a location does not have to be lived in on a permanent basis 5 to maintain the significance of home and traditional experiences with seasonal 6 residences continue to color contemporary Tohono O'odham settlement and 7 commuting patterns, a pattern also observed by Henderson (1991: 12–14) with 8 regard to the history of the Chiricahua Apache.

10 Today, with long distances to travel to the center of political, educational, and 10 11 economic activity in the reservation capital of Sells, a number of people maintain 11 12 two places of residence—one in Sells during the week and one at "home" for 12 13 weekends, family events, and cultivation of community and identity. Other tribal 13 14 members prefer to live in Tucson from where they commute into Sells daily, even 14 15 if they have a house on the reservation that remains vacant or is watched over by 15 someone else. Although a shortage of viable housing on the reservation exists, 16 17 having two homes is not considered unusual and when opportunities arise for new 17 18 housing or government infrastructure to be built community pressure exists to 18 19 have it dispersed across the reservation rather than centralized for easy access. This 19 20 dynamic has not translated into a renaissance of village migration in the seasonal 20 21 sense, but it does reflect a tradition of preferred settlement dispersal based on 21 22 community identity rather than concentration for convenience and often results 22 in daily, weekly, or career-cycle movements that straddle modern and traditional 23 demands for living arrangements.

This pattern was recognized a half-century ago when Kelly wrote "Many of 25 25 26 the villagers in San Miguel, Vamori and the settlement of Tecolote have temporary 26 27 homes in these villages and thus spend most of their time living in Sells where 27 28 they work for wages. Oftentimes the 'temporary' residence in Sells is in fact 28 29 the 'permanent' one" (1963: 62). Nonetheless, Kelly imposed an outsider's 29 understanding of the situation when he wrote of Comobabi that there were "fifteen 30 houses here in good condition and at least six to eight of these are inhabited 31 32 seasonally. This village is best described as seasonally 'vacant'" (1963: 66). 32 33 If forced to put it in terms comprehensible to an outsider, a Tohono O'odham 33 individual would probably describe the figurative glass as half-full rather than 34 35 half-empty! One's home village is vastly more important than where one lives 35 (spends most of their time) when introductions are made to others and, even if 36 someone has never lived there, until recently it was one's only option for voting 37 38 in tribal elections. Tohono O'odham personal and political identity is rooted in 38 39 family and history rather than contemporary geographic proximity. Among my 39 40 own contacts on the Tohono O'odham reservation, I have known some individuals 40 41 for years before realizing that for the most part they lived somewhere other than 41 42 their declared home.

The traditional Tohono O'odham dual-residence arrangement also clashed 43 with patterns of US and Mexican land use. How land was used or not used by the 44

9781472424549.indb 98 2/3/2014 12:27:46 PM

1 Tohono O'odham was a critical issue in establishment of the main ("Sells") body 2 2 of the reservation. As debate flared after the initial declaration establishing this 3 section by presidential proclamation in 1916, the Arizona Legislature questioned 3 4 4 the move to create such a vast reservation. The state land commissioner reported 5 that "altogether there were only about 4,500 of the Indians, many if not most 5 6 of them resided in Sonora, moving back and forth across the line. They could 6 7 7 not utilize the land—it could not be said that they could occupy it" (The Arizona 8 Republican 1917). Ironically, a new type of seasonal land use led to one of the 8 9 Tohono O'odham's largest allies in the fight for substantial reservation lands. 9 10 The cotton industry lobbied forcefully for a reservation that would provide a 11 base for its many Papago employees during the off-season (Erickson 1994: 110, 11 12 Booth 2000: 124-7, Meeks 2007: 56-7). Reservation advocates went to great 12 13 lengths to justify rights to the land by demonstrating that Papagos at the time 13 14 "were not nomadic but possessed fixed homes" (Booth 2000: 137), an argument 14 15 necessitated by outsiders' belief that the two village Papago somehow did not 15 16 deserve land because of their seasonally itinerant lifestyle. Partly as a result of 16 17 debates over permanent occupancy, for many years the Papago were granted 17 18 a reservation much smaller than originally proposed (Erickson 1994: 107, 18 19 19 Booth 2000: 142-55). 20 Eventually active seasonal migration in its various incarnations faded and 20 21 Tohono O'odham families settled into the villages with which they were familiar. 21 22 Absence has yet to become synonymous with abandonment in O'odham culture, 22 23 however, and close personal and territorial relationships between locations 23 24 historically related as part of the same village system continue to exist. While 24 25 some young people today may not immediately recognize the personal connections 25 26 as remnants of an earlier seasonal migration pattern, they make up a significant 26 27 element of 'i:migi, traditional family and social relationships that are critical to 27 28 O'odham identity. Although seasonal migration spanned the border and acted 28 29 to blur its sharpness historically, these relationships have been overshadowed in 29 30 recent years by a focus on enforcement of the official boundary itself in what I 30 31 have elsewhere described as an alignment of borders as functionally interpreted 31 32 on the local scale (Madsen 2014). 32 33 Seasonal and other forms of circular migration historically served to attach 33 34 Tohono O'odham individuals and communities to each other as well as distinguish 34 35 them from other O'odham groups. In terms of interactions with non-O'odham, 35 36 however, the legacy of these patterns ultimately had very different impacts on either 36 37 side of the border. Most significantly and to the detriment of Tohono O'odham 37 38 occupancy, seasonal usage provided openings for outside encroachment as land 38 39 was perceived as abandoned. Seasonal land use dynamics were controversial when 39 40 allocating land use for exclusive Tohono O'odham usage in the United States, but 40 41 encroachment was largely halted with the formal creation of the reservation on the 41 42 US side. On the Mexican side the perception of land abandonment lingers today 42

9781472424549.indb 99 2/3/2014 12:27:47 PM

43 and Mexicans continue to settle on and utilize traditional O'odham territory—a 43

44 perception aggravated by out-migration.

Out-migration, Residential Tenure, and the Cultural Importance of Land

2 2 3 Like many Native Americans, the Tohono O'odham have an affinity for the 3 4 land that borders on spirituality and does not lend itself well to a brief academic 5 analysis. It is O'odham ha-jewedga, land that belongs to the O'odham and where 6 the Creator I'itoi roams. The importance of land goes beyond just a place for 7 O'odham to live or earn a living; it harbors cultural heritage sites and common 8 O'odham legends are set in both Arizona and Sonora. Stories told in the wintertime 9 share lessons based on the geography of the region. As Basso (1996) observed 9 10 with the Western Apache, wisdom does indeed reside in these places. Even if 10 11 an O'odham individual has never been to these locations, he or she knows of 11 12 their importance. Communities are comforted knowing that the land is still in 12 13 O'odham hands. Today permanent legal rights are ideal, but informal possession 13 is also useful. Heritage locations can remain central places to the O'odham even 14 as they appear to outsiders as underutilized land. As a consequence, protections 15 over such places are weakened as O'odham migrate out. In one interview a person 16 17 with an O'odham grandparent from Imuris, Sonora—a town that no longer has an 17 18 identifiable O'odham presence—lightheartedly reminded me that O'odham place 18 19 connections are not just in passing. 20 20 21 [W]e went to Mexico with my wife, her niece and her nephew, and my nephew. 21 22 22 And I was telling them about it and when we got to cross the border, going into 23 23 Mexico and we stopped at Imuris and I told them ... 'we're home, we're home.' 24 And they were all laughing because they understood at the time that I knew there 24 25 25 was a record of their family coming from Imuris. 26 26 27 Accustomed to seasonal migration, O'odham movement across the border was 27 28 historically not an uncomfortable leap for many. Seasonal or permanent migration 28 was often undertaken to whichever side provided the best living conditions 29 30 (Nolasco A. 1965: 447). Although Papagos had been drawn to Spanish missions or 30 31 Mexican settlements as laborers for centuries and in the late 1800s some O'odham 31 32 went south into Mexico to work in the fields and get away from the arrival of 32 33 Anglo settlers (Erickson 1994, Fontana n.d.: 191–2), dominant flows eventually 33 34 turned north and much of it became permanent. Several have already written 34 35 about how many O'odham migrated across the border to Arizona over time as 35 36 Papagos were crowded out of Sonora and job opportunities became more plentiful 36 37 in the United States (Joseph, Spicer, and Chesky 1949: 22, Spicer 1962: 133, 138, 37 38 Gomezcésar Hernández 1997: 52-3, Booth 2000: 87-9). Whereas O'odham from 38

42 reservation to look for work (Meeks 2003), suggesting that on-reservation areas 42 43 were not viable destinations in the mid-1900s for O'odham coming from Mexico. 43 44 O'odham from Mexico migrating to non-reservation destinations in the US did 44

39 Mexico went to work in a variety of locations north of the reservation, the flow 39 40 to the area east of Casa Grande to work as agricultural laborers was particularly 40 41 strong (Waddell 1969). Many O'odham from the US side were also departing the 41

9781472424549.indb 100 2/3/2014 12:27:47 PM

1 not generally establish substantial and lasting geographic connections with the 2 reservation base on the US side. 2 3 4 4 Relationship to the Land as a Bordering Process 5 5 6 Among O'odham populations of Mexican origin three distinct groups developed 7 based on their heritage, geography, and perceived levels of acculturation. Those 8 who maintained connections across the international border within shared village 8 9 systems were the most integrated with their US counterparts. Less connected were 10 those who undertook migration to off-reservation locations in the United States 10 11 or to predominantly non-O'odham urban areas in Mexico. Among tribal members 11 12 today the acronym "OIM" as shorthand for O'odham in Mexico is used to refer 12 13 to all three groups and their descendants, although some OIM who end up on the 13 14 US reservation may shed that affiliation by establishing themselves as long-term 14 15 members of one of the reservation districts. 15 16 These distinctions have repercussions today as both O'odham residing in or 16 17 with origins in Mexico comprise a large segment of the membership which is 17 18 designated as having a "no district" land base. This status came with a certain 18 19 degree of political disenfranchisement within the tribe in the past given that the 19 20 only way to vote was through one's district of membership (Runner 2003) but this 20 21 situation appears to be changing. Although application to the OIM situation is not 21 22 yet clear, a new election ordinance passed in August 2013 now allows members 22 23 to register to vote outside of their district of membership (Tohono O'odham 23 24 Legislative Branch 2013). Nonetheless, there is still no direct representation of 24 25 the tribe's Mexican membership as an identifiable unit in the Tohono O'odham 25 26 Legislative Council. 27 In contrast, US O'odham who migrate off reservation are likely to maintain an 27 28 affiliation with their district of origin. This bifurcation has its origins in the lack of 28 29 a geographic base for O'odham originating in Mexico within the constitutionally-29 30 based tribal government and has contributed to a deeper us-them dichotomy 30 31 between O'odham in Mexico and US Tohono O'odham members. Although they 31 32 may live in what was traditional Tohono O'odham territory, O'odham in Mexico 32 33 (whether physically in Mexico or living in the US) are a people without a formal 33 34 land base in the contemporary Tohono O'odham political sense. Given the cultural 34 35 importance of land in Tohono O'odham society this serves as the subtle but 35 36 significant basis for distinction between the two sides. 36 37 37 38 38 39 39 40 40 According to a 2001 tribal publication, approximately 1,400 tribal members 41 resided in Mexico at that time (Castillo and Cowan 2001: 10). In 2007 just over 2,000 42 or 8 percent of the tribal enrollment of 28,000 members was designated as "no district" 42 43 43 (Tohono O'odham Nation 2013). While there is substantial overlap between these two 44 44 categorizations, however, they are not equivalent.

9781472424549.indb 101 2/3/2014 12:27:47 PM

Relationship to the Land in Sonora 1 2 2 Historically O'odham land immediately south of the border remained relatively 3 3 4 unsettled by non-O'odham Mexicans due in part to the O'odham presence there. Also serving as a deterrent was the area's relative isolation in terms of roads, proximity to other settlements, and in some places water. Although roads remain poor and infrastructure such as modern wells and utilities is often lacking even today, demand for land by Mexican ranchers has increased. Smugglers also see 9 the area as desirable for illicit staging operations with certain infrastructural 9 10 shortcomings and jurisdictional isolation from both the US and the rest of 10 11 Mexico recast as advantages. Land not actively in use is a relatively easy target 11 12 and squatters are able to file for title after a few years of occupation. As a result, 12 13 informal and communal usage of the land by O'odham living in Mexico has been 13 14 usurped by comparatively more aggressive and individually-oriented Mexicans. 14 15 Confrontation, furthermore, is not a traditional O'odham approach to conflict and 15 16 interlopers are sometimes left to themselves while they reside in an O'odham 16 village to establish their claim. A handful of O'odham villages and their land in Mexico were organized 18 18 communally under land reform programs over the last century as Papago ejidos 19 and comunidades. This compensates somewhat for the lack of a larger political 20 land base but these are relatively small areas and the protection offered is less 21 22 comprehensive than the reservation's status in Arizona. Furthermore, neoliberal 22 23 reforms in 1992 lessened their protection by allowing for privatization of ejidos, 23 24 even though in the past such lands technically provided only usufruct rights and 24 25 were not expected by the Mexican government to sit idle for cultural and historical 25 26 value anyway. Rather they were intended to be occupied and actively productive 26 economically. In this way Mexican land tenure laws conflict with the O'odham 27 philosophy of land being valuable in its own right, without having to serve as a 28 permanent residence or be economically productive (Barnett 1989: 17). 30 Although the *mestizo* bloodline has traditionally been idealized, ideas about 30 31 autonomy and a protected land base for indigenous people in Mexico are relatively 31 32 new given that almost all Mexicans believe themselves to be descended from an 32 indigenous past. If the average citizen were to ponder the topic of ethnic identity, 33 34 he or she might wonder why anyone deserves to be recognized as more indigenous 34 35 than the rest of the country. Everyone, after all, is part indio by virtue of being 35 mestizo, and many so-called indigenous people have a mixture of non-native 36 37 blood anyway. In the US, by contrast, for all its bureaucratic faults and economic 37 challenges, the reservation system has fostered a tight sense of community for 38 a relatively sovereign Tohono O'odham government and a secure land base 39 40 regardless of use or economic productivity. In the US the O'odham also have 40 a unique government-to-government relationship with increasingly strong legal 41 42 standing. Many US O'odham have come to take such protection for granted on 42 43 both sides of the border and this has led to frustration over Mexican land issues for 43

9781472424549.indb 102 2/3/2014 12:27:47 PM

44

44 some and a misleading sense of security for others.

3 4

5

6 7

8

9

18 19

20

21

39

40

Though many Mexican O'odham have a basic understanding of their 2 government's system of land ownership, few on the United States side of the 3 line—and sometimes even those with heritage in Mexican border villages—are 4 aware of the related details (Barnett 1989: 8). Despite a desire to help protect 5 Mexican O'odham lands from further encroachment, incomplete understandings 6 of the political and legal environment in Mexico hampers effective cooperation 7 between the two sides on this issue. Furthermore, lacking the political organization 8 and clout of the tribal government which is based on the US side, O'odham 9 possession of land in Mexico has been diminished and remaining locations are 10 at risk. Some transplants now residing elsewhere remain in touch with their 10 11 rural Mexican origins, but the reservation or the city increasingly defines their 11 12 existence and land left behind is vulnerable to outright appropriation by others. In 12 13 the context of O'odham geography, families and individuals may remain within 13 14 their larger village kinship grouping (interpreted and adapted to include nearby 14 15 urban areas) but the result has been a void of ongoing residents in many rural 15 16 O'odham villages that lie within Mexican territory. While these places continue to 16 17 be important ceremonial sites and part-time residences, fewer and fewer O'odham 17 18 live in them on a regular basis. 19

20 Relationship to the Land in Arizona

21

40

22 Reservation status means that rural-to-urban migration on the Arizona side is 22 23 experienced very differently. Together with local economic pressures to urbanize 23 24 and off-reservation economic opportunities, official relocation programs were 24 25 sponsored by the US federal government starting in the 1950s. These forces were 25 26 tempered by the tax-free status of reservation land, strong cultural ties to the land, 26 27 the communal orientation to O'odham society, and the importance of 'i:migi, but 27 28 nonetheless today the number of off-reservation individuals rivals that of the on- 28 29 reservation population. As in Mexico, what it means to live away from one's 29 30 traditional land base and still be Native is a point of contention, but socially and 30 31 morally the center of Tohono O'odham culture and government in the United 31 32 States remains rural and reservation-based. Some tribal members have gone to the 32 33 city only temporarily for education and work, others commute back on a regular 33 34 basis. Even among those who move farther afield, reservation lands await their 34 35 return should they make the decision to do so. Much reduced from pre-Contact 35 36 times, US land that remains in O'odham hands today is watched over culturally 36 37 by members who remain and legally by virtue of the area's trust status with the 37 38 federal government. It remains solidly protected from further encroachment by 38 39 non-O'odham settlers.

41 41 7 In 2007, only 48 percent of the tribe's membership resided on US reservation lands 42 (Tohono O'odham Nation 2013). Counting only US members from the calculation, by 42 43 43 removing Mexican-based members (as enumerated in Castillo and Cowan 2001: 10), raises 44 44 that to 50 percent.

9781472424549 indb 103 2/3/2014 12:27:47 PM

If it is true that places can hold different meanings for diverse groups 2 simultaneously (Toupal 2001, Ferguson and Colwell-Chanthaphonh 2006), possession by others does not inherently break the bond which links the O'odham 4 to significant places in southern Arizona and northwestern Sonora. It is, however. 5 a serious challenge. Landscapes in southern Arizona which are not under direct O'odham control today are still O'odham places to a certain degree, made 7 acceptable by the preservation of a large amount of land and a number of important sites within the reservation. In addition, US public land administrators are obligated to consider Native perspectives through specific formal channels 9 10 when developing land use plans and under many circumstances even private 10 11 developers are duty-bound to watch out for and take care of archaeological sites 11 12 they encounter. There is a legal obligation to repatriate uncovered human remains 12 13 to the tribe deemed to be their closest living relatives. Recourse by the Tohono 13 14 O'odham Nation is available through the courts and can be done in a familiar 14 15 legal environment. Culturally and legally, historical villages such as Arivaca and 15 Tumacácori (see Wilbur-Cruce 1987, Sheridan 2006), long since taken over by 16 17 non-O'odham, remain more accessible than do lands in Sonora. 17 18 18 19 Relationship to the Land in National Context 19 20 21 Tohono O'odham seasonal land use, urbanization, and other forms of connecting 21 22 and remaining connected to the land have been situated in two very different 22 national contexts over the last century and a half. Political, economic, and cultural 23 systems manipulated and constrained the Tohono O'odham and their relationship 24 25 to the land in two very different ways. From the US O'odham perspective, there is 25 26 even an undertone of being more responsible in this respect whereas their Mexican 26 27 brethren have failed to adequately protect their land. When understood this 27 28 way, land and migration—two central concepts of traditional Tohono O'odham 28 29 identity—have served to differentiate the two sides and isolate them from each 29 other rather than serving as common experiences. 30 31 By comparison to the US, protections over historic and cultural sites are not 31 32 as extensive in Mexico, there is no tribal-wide organization based there with 32 political influence comparable to the US-based Tohono O'odham Nation, and the 33 unfamiliar international legal environment hampers efforts by the US side to fight 34 35 for such protection. Remaining O'odham sites in Sonora are more critical than 35 one might imagine because their loss would mean the outward disappearance of 36 a traditional presence in that state. Efforts have been made to preserve access to 37 land in Mexico, and feelings of stewardship over<sup>8</sup> Mexican O'odham lands remain 38 strong on both sides of the border. In the end, however, legal protections are not as 39 40 vibrant or enduring as on the US side. Together with Mexican members' isolation 40 41 41 42 The Western terminology of "ownership" is also used sometimes although formal 42 title may not always be held. In return, from an indigenous perspective, many O'odham also 43

9781472424549.indb 104 2/3/2014 12:27:48 PM

44 consider themselves as belonging to the land.

44

3 4

5

6

7

22

36

37

40

41

42

43

44

1 from the tribe's greater contemporary territorial base and its US-based governing 2 structure, these differential legal relationships to the land figure prominently in 3 distinguishing between the two sides.

4 5

## 6 Cultural Distinction and Furtherance of the Bordering Process

8 Given local seasonal migration patterns certain remnant villages along the 9 border in Mexico remained largely integrated with and indirectly sustained by 10 contact with US-based O'odham while at the same time gradually becoming 10 11 isolated from other O'odham communities in Mexico. Internal village system 11 12 migration patterns served as an alternate and more organic basis for international 12 13 distinctions (Madsen 2014). In general border OIM followed the acculturation 13 14 patterns of the rest of their US-based village systems, even as non-border 14 15 OIM became differentiated by US-based O'odham as more acculturated to 15 16 non-O'odham Mexican society.9 From a more neutral perspective, each group 16 17 has been heavily influenced to varying degrees by non-O'odham society and 17 18 might simply be described as different. Such broad generalizations certainly 18 19 do not hold up in all situations, but they are nonetheless useful indicators in 19 20 understanding the dominant orientation of each side. Furthermore, some 20 21 individuals may transcend this division and the categories are fluid depending 21 22 on the context considered.

23 Intermarriage and the lack of a solid land base in Mexico were important 23 24 contributing factors to *mestizaje*, the process of becoming biologically and 24 25 culturally integrated into broader Mexican society. Some individuals in northern 25 26 Sonora know they have Papago forebears but feel no cultural affiliation to the 26 27 tribe and have never considered that they might be able to apply for membership. 27 28 Not considered Papago by themselves or anyone else, they are today simply 28 29 Mexican with a slightly identifiable Indian heritage. Others have lost track of that 29 30 element of their past completely. Although the mestizo is valorized in Mexican 30 31 history, there has also been a tendency to look down on *indios* proper, and it was 31 32 convenient for many generations to simply let go of that part of one's history. 32 33 Today towns and cities with O'odham-inspired place names like Tubutama 33 34 (probably Jewed Dam or earth above, mountaintop), Oquito (perhaps derived 34 35 from Giho Do'ag or Burden Basket Mountain), Bamuri (Vamori or swamp), and 35

36 37 38

41

9781472424549 indb 105 2/3/2014 12:27:48 PM

OIM who have migrated to off-reservation locations in Arizona fall somewhere between these two (depending on specific circumstances) and are not within the scope of this chapter. It should be noted that I use acculturation to refer to an increase in ties between the O'odham and the dominant culture, economy, and political life of each country. Similar to Nagel's (2009) understanding of assimilation of immigrant groups, my emphasis is on the process of making sameness—the establishment of a common bond or 43 experience—rather than an end product of "Americans" and "Mexicans" who no longer see 44 themselves as O'odham.

1 Caborca (*Ga:wolk* or hill) to the east and south of today's Tohono O'odham core are already overwhelmingly *mestizo* in identity.

2

Even among communities in Sonora that do retain an explicit O'odham 3 4 identity, there are acculturation challenges. Today preservation of the O'odham 4 5 language is one of the most critical identity issues being fought on the US side, 5 6 but this battle is commonly perceived by those living on the reservation to have 6 7 already been lost in Mexico where language frequently serves as a defining factor 7 8 of who is *indigena* and who is *mestizo*. Among members living on the reservation 8 9 itself, a decline in O'odham language use is also clearly evident but still several 9 10 generations removed from approaching the situation in Sonora (Lopez 2004, 10 11 Madsen 2005: 81, Naranjo 2011: 17).

The English–Spanish divide is also problematic and contributes to an inability 12 to communicate, further increasing the social distance US O'odham feel with 13 those across the border. Even if a Sonoran member meets the political and legal 14 (i.e. blood quantum) criteria for official tribal enrollment, cultural belonging can 15 be brought into question with the lack of a common language. Individuals who 16 have lived in Phoenix for generations might not speak O'odham either, but they 17 do speak a common language (English) and can be understood—they are not 18 as "foreign." The same could be said for someone who lives in Sells but does 19 not speak O'odham. These individuals have the alternate qualification of being 20 physically present on land which remains in O'odham hands and participating in 21 everyday local activities which, by their geographic nature of happening on the 22 reservation, are O'odham activities.

When Mexican members speak Spanish at the local Indian Health Services, 24 tribal offices, or the Basha's grocery store in Sells they stand out as different. 25 Even OIM mannerisms are unfamiliar and their attitudes and actions come 26 across as distinctively assertive. These individuals do not see themselves as any 27 less O'odham because they are Mexican, just as those living on the US side do 28 not consider themselves any less O'odham because they are American. As the 29 ones who are visitors to the Nation's center-of-operations, however, Mexican 30 O'odham are more likely to be evaluated in a critical light, especially when a 31 familial connection is not clearly present. In Martínez's (1994) border typology, 32 the Mexican O'odham visiting Sells are binational consumers, perhaps unaware 33 that most US O'odham they meet are exhibiting uniculturalist or even nationalist 34 borderlander characteristics in response to the encounter.

Beyond interactions with their respective fellow citizens and outward behavior, 36
deeper differences are also manifest in social recognition of the other as the same 37
kind of O'odham. Whereas most O'odham in the US look to the Baboquivari 38
Mountains as the home of I'itoi, in Mexico the Black Mountains north of Puerto 39
Peñasco fill this role. A few people are familiar with these varying understandings 40
and the existence of I'itoi's "second home" (depending on one's perspective) 41
across the border but do not give it much thought unless queried.

The border became a convenient marker for distinction in other ways as well. In 43 one version of a traditional story as published by Saxton and Saxton, the legend of 44

9781472424549.indb 106 2/3/2014 12:27:48 PM

3

4 5

6

7

8

9

11

12

31

39

1 Ho'ok Oks ("Monster Lady") is closed with the phrase "We Tohono O'odham end 2 the story here, but the Sonoran O'odham go on" (1973: 261). 10 Although difficult 3 to generalize from such a short statement, this is a subtle indication that indeed 4 there is a process of internal distinction based on the presence of the international 5 border. There are also situations where last names have been changed as O'odham 6 families moved from Sonoran border villages to the United States. Some of this 7 may be attributed to the utilization of two family names according to Mexican 8 tradition and the need to fit this into a US model, but this does not explain all 9 situations. Such name adjustments further reflect the process of differentiation 10 that some underwent as they crossed the border—even as they stayed within 11 the Tohono O'odham context—and an example of how that border reinforced a 12 perception of difference between the two sides.

13 Among the Tohono O'odham "The Gate" is a well-known traditional border 13 14 crossing for traveling from one country to the other and where the two sides meet 14 15 and interact. Similar to border towns elsewhere fulfilling an entertainment role and 15 16 experience with the "other," The Gate serves as a bridge between cultures while 16 17 simultaneously reinforcing difference. Although certainly less contrived than 17 18 border tourist districts described by Arreola and Curtis (1993: 90–96), peddlers 18 19 and food vendors from Mexico sell their goods to US O'odham without their 19 20 guests ever losing sight of the borderline. As a toponym "The Gate" reflects a link 20 21 between the two sides, but in the Tohono O'odham language the term used—Kolhai 21 22 Ki:jg—refers more specifically to an opening in the fence. The defining factor 22 23 is the existence of the broader fence along the border, initially constructed for 23 24 keeping cattle in place (Erickson 1994: 116) and more recently rebuilt to serve as 24 25 a vehicle security barrier. Although targeted at outsiders this fence now serves as 25 26 a manifestation of outside political control over traditional Tohono O'odham land 26 27 and the social distinctions that have sprung from this reality. Access for O'odham 27 28 is generally open but even this is subject to changing interpretations of native 28 29 sovereignty and central control as if to emphasize distinctions between the two 29 30 sides, the marginal nature of cross-border community, and the ultimate authority 30 31 of the state.

32 Participation in cultural and religious activities is another internal distinguishing 32 33 characteristic. Reservation residents are well attuned to the geographic subtleties 33 34 of acculturation. Cases which illustrate differential attachments to the land and 34 35 interaction with non-O'odham society include living on the north side where the 35 36 children go to school off the reservation in Casa Grande, working in Sells where 36 37 the contemporary sometimes overshadows the traditional and non-O'odham 37 38 have a greater presence, living in the relatively conservative western districts, or 38 39

9781472424549 indb 107 2/3/2014 12:27:48 PM

<sup>40</sup> 40 Translation by the author with assistance from O'odham friends and colleagues. 41 The original phrase on which it was based is "Ahchim Tohono O'othham ach ia kuhugith. 42 K washaba g So-nohla t am o'othham ba'ich ha'ichu ep a'aga." This is translated by Saxton 42 43 43 and Saxton as "We Desert People end the story here, but the people on the Mexican side of 44 44 the border go on."

participating in certain ceremonies that are maintained in Big Fields or Santa Rosa. 2 These are all examples of various levels of acculturation, non-acculturation, and 2 3 even resistance to the outside world within those who live on the reservation. Above 4 all, however, non-border OIM are often seen as having lost the most O'odham 4 5 cultural identifiers. This may be unfair to a group which exists on the margins 5 of reservation-based Tohono O'odham society, but nonetheless such perceptions reflect parallel lives and do little to preserve or build up a common existence. 7 There are strong feelings by some on the US side that non-border OIM are 8 simply too far removed from contemporary definitions of what it means to be 10 O'odham to be effectively incorporated under a common identity. The comments 10 of one O'odham individual living on the US side summarizes this feeling in 11 12 respect to OIM who are seeking to become official members of the US-recognized 12 13 tribal structure: 13 14 14 15 15 Yes, they are just different. I mean, they are human beings too. I realize that, but 16 as far as cultures being that they mainly grew up as Mexican and now they are 16 17 trying to be members of this Nation, how are they going to know, or how are 17 18 they going to learn, you know, this is a lot of questions. 18 19 19 20 Quitovac stands out as a Mexican village that retains a substantial O'odham 20 identity, a status sustained in part due to its continued occupancy, the presence of 21 22 a school catering to indigenous students, and views of US-resident tribal members 22 toward this place and its ceremonial importance. Proximity to a major road would 23 24 seem to be a challenge in terms of maintaining a unique indigenous identity within 24 25 broader Mexican society, but also provides a regional and international connection 25 26 to other O'odham. Even so, cultural heritage and legitimacy are provided as much 26 by place as population. Members living in the western part of the reservation in the 27 28 US play an important role in the leadership of cultural events in Quitovac (Weir 28 and Azary 2001), a phenomenon in keeping with US-based Tohono O'odham 29 generally assuming the tribe's cultural mantle. Even more significantly this 30 particular village serves as a central gathering place for a larger village system 31 32 wherein migration was not historically facilitated through easy connections to the 32 33 US side. In this way Quitovac serves a connecting role among OIM who continue 33 34 to identify as Papago/Tohono O'odham. 35 OIM also have their concerns about those on the US side. Almost half- 35 36 a-century ago, a Mexican anthropologist noted that Sonoran Papagos were 36 concerned about their US counterparts being pressed into national military service 37 and suffering "las restricciones de vivir en una reservación, lo cual no es de su 38 agrado" (Nolasco A. 1965: 447). 11 Understanding how the US tribal government 39 40 operates and relates to them as Mexican members, communicating their concerns 40 effectively across national contexts, and even understanding such issues as why 41 42 the reservation prohibits alcohol sales are puzzling. Based on years of interaction 42 43 43 44

9781472424549 indb 108 2/3/2014 12:27:48 PM

"the restrictions of living on a reservation, which is not to their liking."

1 focused in different directions, today O'odham living in Arizona and Sonora have 2 fundamentally different ways of looking at the issues with which each side is faced. 2 The Festival of St Francis in early October is one of the more significant 3 4 4 cultural events in the O'odham calendar. This festival's origins and strength 5 originate from and remain based out of Magdalena, Sonora, and it is a major 5 6 cultural event common to O'odham on both sides of the border that involves 7 7 travel and pilgrimage into Mexico (Fontana 1981: 82–4, Nabhan 1982: 111–19, 8 Griffith 1992: esp. Ch. 3). Even so, in some ways US O'odham here are like 8 9 Hispanic attendees from nearby Tucson: connected to the specific site by various 10 intensities of heritage, geography, history, and spirituality, but culturally they 10 11 remain visitors to the country. As early as 1947, US O'odham traveling beyond 11 12 the border on pilgrimage to Magdalena would use their trip as "a time for recalling 12 13 when the Sonora lands belonged to their ancestors" (Arizona Daily Star 3 13 14 October 1947 as cited in Schulze 2008: 202). Today when celebrating in Mexico 14 15 the two groups often interact in separate spheres and it is less common for OIM 15 16 to reciprocate by participating in celebrations on the Arizona side. Language is 16 17 a contributing factor, but travel restrictions and the perception of each other as 17 18 outsiders are also important issues. Even in a setting where one might expect to 18 19 find remnants of cross-border unity, division and distinction based upon different 19 20 experiences on either side of the US-Mexico border has crept into and now define 20 21 intra-O'odham relationships. 21 22 22 23 23 24 24 Conclusion 25 25

With the creation of a reservation in the US after half-a-century of control and 26 non-Native encroachment, Tohono O'odham identity in Arizona coalesced around 27 a secure, territorially fixed land base. For all the shortcomings of the reservation 28 system, and indeed there are many, this system of indigenous land tenure 29 eventually came to serve as a mechanism to buffer Tohono O'odham culture and 30 identity from excessive outside cultural and economic influences. By contrast, 31 Mexican Tohono O'odham land was broken up into small isolated communities 32 and as a result their identity as indigenous people became less centralized and 33 therefore less easily recognizable by others, including Tohono O'odham on the 34 US side. Lacking an equivalent means of protecting indigenous lands, expansion 35 of Mexican settlements continues to encroach on O'odham residences in Sonora 36 today. Land is not the only reason Tohono O'odham on either side of the border 37 grew apart, but it is a major factor in their respective re-orientation.

grew apart, but it is a major factor in their respective re-orientation.

38

39

Traditionally, Tohono O'odham identity was more based on local communities

40 than pan-Tohono O'odham categorizations. As tribal identities those categories

41 were solidified post-Contact, so it is not a surprise that Tohono O'odham sub
42 groups evolved independently based on the international border and a diverging

43 relationship the land. As an indigenous population the Tohono O'odham did

44 not come to the table with a proclivity to favor one side or the other. Instead,

9781472424549.indb 109 2/3/2014 12:27:48 PM

1	national systems of land ownership and forces of political integration and	1
2	isolation influenced each side independently. As changes became manifest in	2
3	Tohono O'odham society, culture became a bordering process in its own right	3
4	and exacerbated the differences the two sides saw in each other. At a certain level	4
5	O'odham in the US and O'odham in Mexico both maintain a unique indigenous	5
6	identity reflecting the persistence of native presence within the nation-state	6
7	system, but a closer inspection reveals that in general these two groups have been	7
8	increasingly re-oriented toward their respective external national identities to	8
	the point that some question the indigeneity of fellow O'odham across the line.	
	Even though both sides remain uniquely O'odham within their own countries,	
11	divergent experiences as a component part of two very different nation-states has	11
12	exacerbated the otherness the two sides see in each other.	12
13	While the case of the Tohono O'odham is unique, it provides insight to the	13
14	bordering process of differentiating between distinctive national identities. The	14
15	situation also helps us understand colonially-imposed divisions around the world	15
16	where the status quo of borders is staunchly defended. It also highlights the role of	16
17	non-state entities (in this case local social norms and experiences) in the bordering	17
18	process. Even where historically imposed borders egregiously cut across culturally	18
19	unified groups, significant differences often subsequently develop beyond those	19
20	undertaken directly by the state. These differences may be overlooked by outsiders	20
21	and even remain un-prioritized by some border groups or individuals themselves,	21
22	but over time can serve as a basis reifying distinctions once prioritized only by	22
23	state actors.	23
24		24
25		25
26	References	26
27		27
28	Agnew, J. 2007. No Borders, No Nations: Making Greece in Macedonia. Annals	28
29	of the Association of American Geographers, 97(2), 398–422.	29
30	Arizona Republican, The. 1917. More Space Needed at Capitol; Legislature Talks	30
31	Appropriation. 13 January: 1.	31
32	Arreola, D.D. and Curtis, J.R. 1993. The Mexican Border Cities: Landscape	32
33	Anatomy and Place Personality. Tucson: University of Arizona Press.	33
34	Barnett, G.S. 1989. Report Regarding the Tohono and Hia-Ced O'odham of Mexico	34
35	Indigenous Peoples' Loss of Their Land, Violations of Convention 107 of the	35
36	ILO, Violations of Treaty Rights, and The Lack of Protection for Cultural and	
37	Religious Rights of The O'odham of Mexico and the United States. Tucson,	37
38	Arizona. 9 October.	38
39	Basso, K.H. 1996. Wisdom Sits in Places: Landscape and Language Among the	39
40	Western Apache. Albuquerque: University of New Mexico Press.	40
41	Booth, P.M. 2000. Creation of a Nation: The Development of the Tohono	
42	O'odham Political Culture, 1900-1937. PhD Diss., History. West Lafayette:	42
43	Purdue University.	43
	,	

9781472424549.indb 110 2/3/2014 12:27:49 PM

1	Buseck, P.M. 2003. Tohono O'odham Agriculture and Traditional Foods:	1
2	Revitalizing a Community Food System to Help Prevent and Treat Diabetes.	2
3	Thesis, International Agricultural Development. Davis, CA: University	3
4	of California.	4
5	Castillo, G. and Cowan, M. (eds). 2001. It's Not Our Fault—The Case for Amending	5
6	Present Nationality Law to Make All Members of the Tohono O'odham Nation	6
7	United States Citizens, Now and Forever. Sells, Arizona: Tohono O'odham	7
8	Nation, Executive Branch.	8
9	Elden, S. 2010. Land, Terrain, Territory. Progress in Human Geography,	9
10	34(6), 799–817.	10
11	Erickson, W.P. 1994. Sharing the Desert: the Tohono O'odham in History. Tucson:	11
12	University of Arizona Press.	12
13	Fazzino II, D.V. 2008. Traditional Food Security: Tohono O'odham Traditional	13
14	Foods in Transition. PhD Diss., Anthropology. Gainesville: University	14
15	of Florida.	15
16	Ferguson, T.J. and Colwell-Chanthaphonh, C. 2006. History is in the Land: Multivocal	16
17	Tribal Traditions in Arizona's San Pedro Valley. Tucson: University of	17
18	Arizona Press.	18
19	Fontana, B.L. n.d. The Papago Tribe of Arizona v. United States of America.	19
20	As reprinted in <i>Papago Indians III</i> (1974), edited by D.A. Horr. New York:	20
21	Garland Publishing Inc., 151–226.	21
22	Fontana, B.L. 1981. Of Earth and Little Rain: The Papago Indians. Flagstaff:	22
23	Northland Press.	23
24	Fontana, B.L. and Owens, M.U. 2004. An Annotated Bibliography of the Tohono	24
25	O'odham (Papago Indians). [Online: Tumacácori National Historic Park,	25
26	May 2004]. Available at: http://home.nps.gov/applications/tuma/bibliography/	26
27		27
28	Griffith, J.S. 1992. Beliefs and Holy Places: A Spiritual Geography of the Pimería	28
29	Alta. Tucson: University of Arizona Press.	29
30	Gomezcésar Hernández, I. 1997. Marco histórico de la migración Sonorense a	30
31	Arizona. Sonorenses en Arizona: Proceso de Formación de una Región	
32	Binacional, edited by F. Lozano Ascencio. Hermosillo, Sonora, Mexico:	32
33		33
34	Hackenberg, R.A. 1964. Aboriginal Land Use and Occupancy of the Papago	34
35	Indians. As reprinted in <i>Papago Indians I</i> (1974), edited by D.A. Horr. New	35
36	York: Garland Publishing, Inc., 23–308.	36
37	Hardwick, S.W. and Mansfield, G. 2009. Discourse, Identity, and "Homeland	37
38	as Other" at the Borderlands. Annals of the Association of American	38
39	Geographers, 99(2), 383–405.	39
40	Henderson, M.L. 1991. Duality in Modern Chiricahua Apache Settlement Patterns.	40
41	Traditional Dwellings and Settlements Review, 2(2), 7–16.	41
42	Hoover, J.W. 1935. Generic Descent of the Papago Villages. American	42
43	Anthropologist, 37(2), 257–64.	43
44		44

9781472424549.indb 111 2/3/2014 12:27:49 PM

1	Johnson, C., Jones, R., Paasi, A., Amoore, L., Mountz, A., Salter, M., and Rumford,	1
2	C. 2011. Interventions on Rethinking 'the Border' in Border Studies. Political	2
3	<i>Geography</i> , 30(6), 61–9.	3
4	Jones, R.D. 1969. An Analysis of Papago Communities 1900-1920. PhD Diss.,	4
5	Anthropology. Tucson: The University of Arizona.	5
6	Jones, R. 2012. Spaces of Refusal: Rethinking Sovereign Power and Resistance	6
7	at the Border. Annals of the Association of American Geographers,	7
8	102(3), 685–99.	8
9	Joseph, A., Spicer, R.B., and Chesky, J. 1949. The Desert People: A Study of the	9
10	Papago Indians. Chicago: University of Chicago Press.	10
11	Konrad, V. and Nicol, H.N. 2011. Border Culture, the Boundary between Canada	11
12	and the United States of America, and the Advancement of Border Theory.	12
13	Geopolitics, 16(1), 70–90.	13
14	Kelly, W.H. 1963. The Papago Indians of Arizona: A Population and Economic	14
15	Study. As reprinted in Papago Indians III (1974), edited by D.A. Horr. New	15
16	York: Garland Publishing Inc., 9–149.	16
17	Lewis, D.R. 1994. Neither Wolf nor Dog: American Indians, Environment, and	17
18	Agrarian Change. New York: Oxford University Press.	18
19	Lopez, D. 2004. O'odham Culture and Heritage: T-Ni'oki (our language). The	19
20	Runner 23 June: 11.	20
21	Lopez, D., Reader, T., and Buseck, P. 2002. Community Attitudes toward Traditional	
22	Tohono O'odham Foods. Sells, Arizona: Tohono O'odham Community Action	22
23	and Tohono O'odham Community College.	23
24	Luna-Firebaugh, E. 2005. 'Att hascu 'am 'i-oi? What Direction Should We Take?	
25	The Desert People's Approach to the Militarization of the Border. Washington	25
26	University Journal of Law and Policy, 19, 339–63.	26
27	Madsen, K.D. 2005. A Nation across Nations: the Tohono O'odham and the	
28	U.SMexico Border. PhD Diss., Geography. Tempe: Arizona State University.	
29	Madsen, K.D. 2007. Local Impacts of the Balloon Effect of Border Law	29
30	Enforcement. Geopolitics, 12(2), 280–98.	30
31	Madsen, K.D. 2014. The Alignment of Local Borders. Territory, Politics,	31
32	Governance, 2(1).	32
33	Manore, J.L. 2011. The Historical Erasure of an Indigenous Identity in the	
34	Borderlands: the Western Abenaki of Vermont, New Hampshire, and Quebec.	34
35	Journal of Borderlands Studies, 26(2), 179–96.	35
36	Martinez, O.J. 1994. Border People: Life and Society in the U.SMexico	36
37	Borderlands. Tucson: University of Arizona Press.	37
	Martinez, A.E. and Hardwick, S.W. (2009). Building Fences: Undocumented	
39	Immigration and Identity in a Small Border Town. FOCUS on	
40	Geography, 52(4), 48–55.	40
41	Meeks, E.V. 2003. The Tohono O'odham, Wage Labor, and Resistant	
42	Adaptation, 1900–1930. Western Historical Quarterly, 34(4), 468–89.	42
43		
44	in Arizona. Austin: University of Texas Press.	44

9781472424549.indb 112 2/3/2014 12:27:49 PM

1 Megoran, N. 2004. The Critical Geopolitics of the Uzbekistan–Kyrgyzstan Ferghana Valley Boundary Dispute, 1999–2000. Political Geography, 23(6), 731–64. 2 2 3 Megoran, N. 2012. Rethinking the Study of International Boundaries: a Biography 3 of the Kyrgyzstan-Uzbekistan Boundary. Annals of the Association of 4 5 American Geographers, 102(2), 464–81. 6 6 Nabhan, G.P. 1982. The Desert Smells like Rain: A Naturalist in Papago Indian 7 Country. New York: North Point Press. 8 Nabhan, G.P. 1985. *Gathering the Desert*. Tucson: University of Arizona Press. 8 9 Nagel, C.R. 2009. Rethinking Geographies of Assimilation. The Professional 9 Geographer, 61(3), 400–407. 10 10 11 Naranjo Jr., R.V. 2011. Hua a'aga: Basket Stories from the Field, the Tohono O'odham Community of A:l Pi'ichkiñ, Sonora, Mexico. PhD Diss., 12 13 Interdisciplinary Program in American Indian Studies. Tucson: The University 13 14 14 of Arizona. 15 Newman, D. and Paasi, A. 1998. Fences and Neighbours in the Postmodern 15 16 World: Boundary Narratives in Political Geography. Progress in Human 17 Geography, 22(2), 186-207. 17 18 Nolasco, A.M. 1965. Los Pápagos, Habitantes del Desierto [The Papagos: 18 19 Inhabitants of the Desert]. Anales del Instituto Nacional Antropología e Historia 19 [Annals of the National Institute of Anthropology and History], 17, 375–448. 20 21 Oblasser, B. 1936. Papagueria, The Domain of the Papagos. Arizona Historical 21 22 Review, 7(2), 3-9. 22 23 Paasi, A. 2009. Bounded Spaces in a "Borderless World": Border Studies, Power, 23 24 and the Anatomy of Territory, Journal of Power, 2(2), 213–34. 24 25 Papago Indian Agency. c.1942. Place names on the Sells Gila Bend and San Xavier 25 Indian Reservations. US Department of the Interior. 26 26 27 Prokkola, E.-K. 2009. Unfixing Borderland Identity: Border Performances 27 28 and Narratives in the Construction of Self. Journal of Borderlands 28 29 Studies, 24(3), 21–38. 29 30 Runner, The. 2003. Bid by O'odham in Mexico to Stop General Election is Turned 30 Away by Court. 20 May: 1. 31 31 32 Saxton, D. and Saxton, L. (eds). 1973. O'otham Hoho'ok A'agitha: Legends and 32 Lore of the Papago and Pima Indians. Tucson: University of Arizona Press. 33 33 34 Saxton, D., Saxton, L., and Enos, S. 1983. Dictionary: Papago/PimaEnglish, O'othham-Mil-gahn; English-Papago/Pima, Mil-gahn-O'othham, edited by 35 R.L. Cherry. Second ed. Tucson: University of Arizona Press. 36 36 37 Schulze, J.M. 2008. Trans-nations: Indians, Imagined Communities and Border 37 38 Realities in the Twentieth Century. PhD. Diss., History. Dallas: Southern 38 39 39 Methodist University. 40 Spears, A.L. 2005. Sociopolitical Boundaries and the Communication of Collective 40 41 Identity on the Tohono O'odham Reservation. MA thesis, Anthropology. 41 42 Edmond: The University of Oklahoma. 42 43 Spicer, E.H. 1962. Cycles of Conquest: The Impact of Spain, Mexico, and the 43 United States on Indians of the Southwest. Tucson: University of Arizona Press. 44 44

9781472424549.indb 113 2/3/2014 12:27:49 PM

1	Singleton, S. 2008. "Not our Borders": Indigenous People and the Struggle to	1
2	Maintain Shared Cultures and Polities in the Post-9/11 United States. Journal	2
3	of Borderlands Studies, 23(3), 39–54.	3
4	Tohono O'odham Legislative Branch. 2013. Tohono O'odham Code,	4
5	Title 12—Elections. Available at: http://www.tolc-nsn.org/docs/Title12Ch1.	5
6	pdf [accessed: September 20, 2013].	6
7	Tohono O'odham Nation. 2013. Districts. Available at: http://www.tonation-nsn.	7
8	gov/districts.aspx [accessed: September 6, 2013].	8
9	Toupal, R.S. 2001. Landscape Perceptions and Natural Resource Management:	9
10	Finding the "Social" in the "Sciences." PhD diss., Landscape Architecture.	10
11	Tucson: The University of Arizona.	11
12	Sheridan, T.E. 2006. Landscapes of Fraud: Mission Tumacácori, the Baca Float,	12
13	and the Betrayal of the O'odham. Tucson: University of Arizona Press.	13
14	Strüver, A. 2005. "Everyone Creates One's Own Borders": The Dutch-German	14
15	Borderland as Representation. <i>Geopolitics</i> , 9(3), 627–48.	15
16	Underhill, R.M. 1939. Social Organization of the Papago Indians. New York:	16
17	Columbia University Press.	17
18	Van Otten, G.A. 2009. Illegal Immigration and Smuggling on the Tohono	
19	O'odham Reservation of Arizona: Opportunities for Applied Intelligence	
20	Training. Military Intelligence Professional Bulletin, 25(2), 38–45. Available	
21	at: http://www.fas.org/irp/agency/army/mipb/2009_02.pdf [accessed:	21
22	September 9, 2013].	22
23	Waddell, J.O. 1969. <i>Papago Indians at Work</i> . Tucson: University of Arizona Press.	
24	Weir, D.R. and Azary, I. 2001. Quitovac Oasis: A Sense of Home Place and the	
25		25
26	Wilbur-Cruce, E.A. 1987. A Beautiful, Cruel Country. Tucson: University of	
27		27
28	Wilson, C.R. 1972. Migration, Change, and Variation: A Papago Case Study. PhD	
29	, 1 65	29
30		30
31		31
32		32
33		33
34		34
35	<b>▼</b>	35
36		36
37		37
38		38
39		39
40		40
41		41
42		42
43		43
44		44

9781472424549.indb 114 2/3/2014 12:27:50 PM

1	Chapter 6	1
2	Whose Border? Border Talk and Discursive	2
3 4	whose border! Border Talk and Discursive	3 4
5	Governance of the Salween River-Border	5
6		6
7	Vanessa Lamb	7
8		8
9		9
10		10
11		11
	Introduction	12
13		13
	A coalition of developers in Thailand, China, and Burma are working to gain political approval for the Hatgyi dam, one of 16 large hydroelectric projects	
	proposed on the transboundary Salween River. The dam is proposed in Burmese	
	territory, with anticipated impacts in Burma as well as upstream in Thailand and	
	China. If built, Hatgyi would be the first dam on this river, one of the longest	
	free-flowing rivers in Asia, threatening the livelihood and food source for the six	
20	million people who live in the river basin (Wong et al. 2007). The dam also poses	20
21	challenges for the river's political geographies. Within a short distance upstream of	21
	the Hatgyi dam site, the river comprises 120 kilometers of the political border that	
	separates Thailand and Burma (see map, Figure 6.1). The proposed construction	
	of the dam and the contemplated water management schemes associated with its	
	installation will transform the river's flow and water levels. As a consequence, a	
	whole host of questions have emerged from activists, government officials, border	
	residents, and military officers about how these physical changes will affect the political border.	28
29		
	by the dam's construction, I argue that these miss a significant element of the way	
	that the political border is transformed. Instead, the planning and participatory	
	development processes of Hatgyi dam are reconfiguring the political border before	
33	the actual construction of the dam. This is a consequence of discursive work by	33
34	the proponents, government agents, villagers, and activists to remake the political	34
	border for specific aims and particular narratives and histories, in order to influence	35
	the project's decision-making processes.	36
37		
	of borders in everyday life conducted at the Salween River where it comprises the	
	Thai-Burma border in 2010–11, I argue that "border talk" is an overlooked part of	
	the process of shaping questions about who borders and how (Johnson et al. 2011). This approach illustrates that the border is not simply imposed nor is it a "natural"	
	line that development crosses, but the border is continually rearticulated in the	
		43
44	•	44

9781472424549.indb 115 2/3/2014 12:27:50 PM

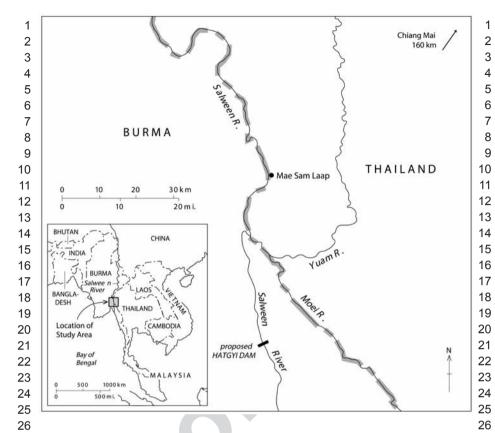


Figure 6.1 Map of the Salween River-border indicating location of the proposed Hatgyi hydroelectric project and study site

*Note:* Original cartography by Carolyn King, York University.

30 31 32

41

27

28

29

For instance, in interviews and meetings in Thailand many residents 32 33 emphasized that, in addition to the impacts on livelihood and food, what was at 33 stake for them in the project was the loss of their understanding and knowledge 34 35 of the area and of the river-border in particular. As one local leader said, many 35 36 residents are concerned about their security and about the river-border's place 36 37 in their lives, questioning "will it be the same as before?" In this, he highlighted 37 the uncertainty about whether the river-border area would go back to the way it 38 39 was 30 years ago, when these communities considered themselves more "cut off" 39 40 from Thailand and saw their lives as "less secure."

27

28

29

30

31

Because the border is such a fraught political idea, calls to take note of and 41 42 secure the border are a way for residents and other actors to claim a place in 42 43 decision-making from which they might otherwise be excluded. At the same time, 43 44 official talk about the border can serve to restrict the discursive space for the 44

9781472424549 indb 116 2/3/2014 12:27:51 PM

1 same residents whose compliance these decision-making processes seek to enroll. 2 Overall, I argue that the ways that people talk about the border, as part of a larger 2 3 project of discursive governance, are significant in that they both influence and 3 4 open up possibilities for how the political border can be remade. 4 5 5 6 6 7 7 Talk of Borders 8 8 9 As part of a long-standing conversation in Southeast Asia about the creation of 10 political borders and nation-states (Winichakul 1994, Leach 1960, Rajah 1990, 10 11 Wijeyewardene 1991, Grundy-Warr and Wong 2002, Duncan 2004, Dean 2005, 11 12 Walker 1999, Baird 2010, Sturgeon 2004, Scott 1998, 2009, Horstmann 2011), 12 13 Peter Kunstadter argued that "the present political borders in Southeast Asia 13 14 represent a series of events" (1967: 18). His work productively intersects with 14 15 recent arguments by border scholars that borders are not lines but represent spatial 15 16 and temporal processes, that can be remade, resisted, or undone through practice and 16 17 performance (Norman 2012, Jones 2012, Salter 2010, 2011, Doevenspeck 2011, 17 18 Prokkola 2008, 2009, Rumford 2008, Doty 2007, Balibar 2002, Newman and 18 19 Paasi 1998, Paasi 1996; see also Mountz 2010 on state as performance). 19 Building on this work, my findings highlight how the making and remaking 20 20 21 of these borders, through "border talk," includes (but is not limited to) the 21 22 very communities and individuals that reside at the border. This complements 22 23 the assessments of Kunstadter and other scholars of Southeast Asia 23 24 (i.e. Leach 1960, Winichakul 1994), which posit that border events were the work 24 25 of "outsiders"—western colonizers and central governments—imposed on local 25 26 populations living at, around, and across those borders. Through analysis of border 26 27 talk, I address how the border is presently positioned and enacted in the lives and 27 28 narratives of border residents, and I also demonstrate that what is considered the 28 29 "border" shifts over time and place for a variety of actors. 29 The concept of border talk has been employed in existing literature to elucidate 30 30 31 shifting identities (i.e. Pickering 2006, Friedman 2002; see also Doevenspeck 2011 31 32 who examines border talk as part of border narratives at the Congo-Rwanda 32 33 border). Building on this scholarship, which highlights the multifaceted and 33 34 shifting identities of borderlanders as articulated through their own border talk, 34 35 my analysis focuses on how the border is positioned, repositioned, and put at 35 36 stake in and through the words, lives, and narratives of a variety of actors. Border 36 37 talk represents part of the discursive governance of the political border, it both 37 38 influences the way that the political border is remade and also opens up possibilities 38 39 for how the political border is remade or undone. In other words, it shapes what 39 40 is possible and what is less possible. What I highlight through instances of border 40 41 talk at the Salween is how these articulations of the border are part of shaping 41 42 nature-state-society relationships. 42 In particular, I address the implications of border talk for the political and 43 44 the sub-political relationships between the border and its residents, authorities, 44

9781472424549.indb 117 2/3/2014 12:27:51 PM

1 developers, and activists. In the context of this case at the Salween River-border, 2 the policing of citizenship, the management of cultural and national identities, 2 and the maintenance of local structures of authority and resource distribution are 3 4 complicated by the imposed specter of large-scale river development. I also position this case as useful for thinking about the conflated institutional 5 6 and ecological functions of the river-border and the ways that nature-state-society relationships are forged through border talk. Rivers "used" as borders number approximately 200 globally (Varis et al. 2008: 6–7; see also Fall 2010). In this case 9 where the river comprises the political border, it is conceivably more obvious how 10 the political border is at stake in conversations because of concerns that changes 10 11 to the river will have very real material implications for the border. At the same 11 12 time, talking about the border when it is also a river makes discussion of the border 12 13 more complicated. It may obscure an acknowledgement of the border within 13 economic, ecological or geophysical language. To address these complications, I 14 15 also pay attention to gaps, absences, or silences as part of border talk. Variations 15 16 in representations of the river, the border, and their common position can reveal 16 17 relationships among those speaking (or not speaking as the case may be), and 17 18 between individuals and the border, the nation-state and nature. To make these arguments, I draw on data generated through 12 months of 19 19 20 multi-sited ethnographic fieldwork, both at and away from the border. Following 20 21 Megoran's (2006) call for an ethnographically informed political geography, this 21 22 chapter draws on interviews and participant observation carried out with over 100 22 individuals including border residents, activists, developers, and government 23 officials in Thailand from September 2010 to August 2011. I conducted a multi-site 24 ethnography, tracing the unfolding development planning process of the Hatgyi 25 26 dam in the daily life of the villages at the river-border, but also in the meetings 26 of government and activists at the border and at other locations in Thailand. This 27 28 research and analysis also draw from preliminary fieldwork conducted in 2009 and 28 work experience in the region over the past decade. 30 One of the ways that I present the "border talk" of multiple actors is through 30 31 explication of the dialogue between residents, activists, government officials, 31 32 and military soldiers at the dam's public information hearing. Here, the dialogue 32 simultaneously invokes visions and experiences of a porous border and of one 33 34 that is well-demarcated and secure; I pay attention to how speakers' operational 34 35 roles drive the ideas, images and concerns that they raise at the meetings, as well 35 as their places within that dialogue. Before I present this ethnographic data, I first 36 introduce my site of research in order to provide a context for the border talk of 37 residents, government officials and others. 38 39 39 40 40 41 41 Histories of the Border: Placing the Salween River-border in Context 42 42 43 The Salween River comprises approximately 120 kilometers of the political border 43

9781472424549.indb 118 2/3/2014 12:27:51 PM

44 between Thailand and Burma (see map, Figure 6.1). According to Thongchai 44

1 Winichakul, the Salween River-border was demarcated in 1849 (1994: 69) and was

41

2 negotiated between the British administration in Burma and the northern kingdom 2 3 of Chiangmai, part of present-day Thailand. The negotiations were conducted by the 3 4 British in order to secure their claim to teak timber on the west bank of the Salween. 4 5 5 That this site for the border was chosen and then delimited according to the British 6 interest in teak, highlights the intersection of the historical development of natural 6 7 resources as tied to territory-making (see also: Vandergeest and Peluso 1995). This 7 8 means that the planned site of the Hatgyi dam is part of present-day Burma. 8 More broadly, Winichakul (1994) argued that such negotiations with European 9 9 10 colonizers transformed "indigenous" understandings of the border, for whom it was 11 overlapping and ambiguous, to represent the colonizer's Cartesian understanding 11 12 of the border as a fixed line on a map. Interestingly, Winichakul (1994: 69) noted 12 13 that in the case of the Salween: 13 14 14 15 Within two years, [the British] had surveyed every fork of the Salween River in 15 16 order to identify the main stream which would be regarded as the boundary. And 16 17 with the assistance of the five oldest Karen along the river, they finished the job 17 18 of marking the modern-style boundaries in 1849. 18 19 19 20 This description is one of multiple historical works which draw attention to the 20 21 Karen people residing at the river prior to the making of the present-day "modern" 22 boundary (see also Wilson and Hanks 1985). In this instance, Winichakul also 22 23 highlights how their knowledge and experience at the river was invoked to assist 23 24 24 in the fixing of the boundary. Today, a large number of people residing here identify as Karen, and the 25 26 landscape of the Salween River-border still shows evidence of its timber- 26 27 producing history. Rows of planted teak trees still mark multiple points along the 27 28 river where the land was used by various companies and by the Thai state for 28 29 timber extraction, even though timber is no longer legally extracted in this area 29 30 since the 1989 logging ban in Thailand.<sup>1</sup> 30 31 Because the river is a border, much of the everyday riverine livelihood 31 32 activities are entangled in the institutional functions and maintenance of the 32 33 border. For instance, the river-border is policed from both banks. In order to travel 33 34 between two villages on the Thai side of the river, boats heading either up or 34 35 downstream from the main pier (located at Mae Sam Lap, see Figure 6.1) may 35 36 pass through a number of checkpoints on either side of the river. Thai border 36

42 1 Illegal timber harvests continue, but do not approach the scale of past forestry. Old
43 teak plantations now represent outposts of state regulation along the river, off-limits to local
44 and regional economic activity.
45

41

37 guards, the Karen National Union (KNU), and the Democratic Karen Buddhist 37 38 Army (DKBA) under the Burmese Border Guard Force all maintain intermittent 38 39 check points. In addition, boat traffic is only allowed on the river from 8 or 9 am 39 40 until 5 pm. Traders, fisherpersons, and tourist or other transport launches, are not 40

9781472424549.indb 119 2/3/2014 12:27:51 PM

13

25

allowed to be on the river outside of these hours. This river-border, with all of its expectations, constraints and violations, is now at the center of discussion in the decision-making processes of the Hatgyi hydroelectric dam proposal. The project, if it goes ahead, would be a large 1200 megawatt hydroelectric 4 dam located near the political border just where the river flows into Karen

3

4

25

State, Burma (see Figure 6.1). Ninety percent of the electricity would be sold 7 to Thailand; the remaining 10 percent is to remain in Burma. The Memorandum of Understanding to develop the Hatgyi project was agreed to and signed by the international arm of the Electricity Generating Authority of Thailand (EGAT), along with China's Sinohydro Company and two Burmese investors: Burma's 10 11 Ministry of Hydropower, and IGE, a privately held Burmese company. 11

Among the many actors involved in this development, Thailand's state 12 electrical authority has perhaps the most at stake in the way that the political border 13 is defined. Part of the debate over whether this project will proceed focuses on 14 15 whether the dam, a short distance downstream of the length of the river that serves 15 as the international boundary, will flood that border. Following Article 190 of the 16 Thai constitution, any project that proposes to disrupt the country's political border 17 18 requires parliamentary approval. Questions raised about the dam's impacts to the 18 political border resulted in repeated modification and extension of the decision 19 20 making process that must precede the development. The 2009 establishment by 20 21 the Thai Prime Minister's Office of a Hatgyi Subcommittee occurred largely as a 21 22 result of continuing concerns about the development's cross-border effects. The 22 subcommittee was mandated to address those questions; in 2011 it organized 23 public information hearings meant to provide project details to stakeholders in 24

three Thai districts adjacent to the river-border. 26 Some of the key examples of border talk that I describe in this chapter occurred 26 27 during these hearings. In these public information hearings, residents emphasized 27 the significance of the river-border to their everyday activities, as well as to the 28 position and security of their villages.

30 The potential for economic hardship and population displacements has driven 30 project developers, anti-dam activists and border residents to produce a host of claims 31 32 and representations about the impacts that will accrue from the dam. An important 32 33 component of how these claims about the Karen are made by all sides in the debate 33 relates to their position in Thailand as an ethnic minority group. In Thailand, many 34 35 ethnic minorities, but particularly the Karen, are often positioned as living close to 35 nature and far from modernity (Forsyth and Walker 2008, Delang 2003). In these 36 stereotypes and narratives, the Karen are responsible for taking care of "nature," but 37 38 they are also blamed for any deforestation and other environmental degradation that 38 occurs (Forsyth and Walker 2008, Walker 2003). The popular accounts of the Karen, 39 40 not only in media and historical scholarship but also in environmental campaigns, 40 also place them as living at the political-cultural edges of Thailand, far from those 41 42 who would be considered to be politically or ethnically "Thai" (Winichakul 2000, 42 43 Vandergeest 2003, Keyes 2003, Forsyth 2007, Forsyth and Walker 2008). Instead, 43 44 they are more frequently associated with the Burmese nation-state. 44

9781472424549 indb 120 2/3/2014 12:27:52 PM

This contested positioning of Karen people intensifies the discussion of what is at stake when talking about the border, about which side of the border residents belong (even when living in villages with long standing within Thailand), and about whose jurisdiction they may represent. Border talk is important because it facilitates analysis of the ways that the border is invoked by residents and other actors, revealing contrast between different individuals' articulations of the political border and helping us to understand their contributions to development outcomes.

9 In the next three sections, I illustrate examples of border talk by residents, 10 military officers, activists, and government officials. The aim of presenting this 11 range of border talk is to highlight precisely how the border's meaning shifts through 12 the statements of multiple stakeholders in the cross-border development process.

## 15 Developing the Border: The Hatgyi Subcommittee and 16 Environmental Governance

18 Border talk was an integral part of the Hatgyi public information hearings which 18 19 represented an opportunity for exchange between residents, officials, soldiers, 19 20 and activists. The hearings were held in early 2011, and the meeting that I draw 20 12 from here was held in one district capital in northwestern Thailand adjacent to the 21 22 river-border. The mandate for these hearings was to present in the words of one 22 3 subcommittee member "the truth" about the project, particularly on the question 23 24 of whether or not the dam would inundate parts of Thailand, or would otherwise 24 impact the political border. The border talk in these meetings demonstrates the 25 discursive work of multiple actors to remake the border in ways intended to 26 27 either facilitate the development and to argue against its approval. In turn, their 27 discussions highlight how articulations of the 'border' shift.

The Hatgyi subcommittee was composed of 19 members, including EGAT 29 officials, Ministry officials, the environmental consultant who carried out the EIA, 30 five civil society representatives including NGO staffers and a member of the 31 National Human Rights Commission of Thailand, and a military officer named 32 Khet.<sup>2</sup> The audience was mostly comprised of village headmen and residents 33 from affected districts in northwestern Thailand. In addressing the audience, Khet 34 referred to the project as an opportunity to finish what the British started in the 35 late 1800s: marking out the 'official' border. He explained that in the past, "They 36 [Siam and British] decided that Thai would have one bank, and the British the 37 other ... but in the present, ... there are only 500 kilometres that are clear; there are 38 still 2,400 kilometres that have not yet been surveyed. This is just the beginning ..." 39 (Feb 9, 2011). According to his presentation, cross-border development and 40 official demarcation of the border were directly linked; the development project, 41 whatever its impacts, represented an unprecedented opportunity to improve the 42

2 All names used for interviewees are pseudonyms.

9781472424549.indb 121 2/3/2014 12:27:52 PM

1 fixity and order of the existing border. EGAT officials and the environmental 2 consultants they hired also presented their reassurances that the dam project 3 would not inundate the political border. One of the presenters frankly stated that 4 those concerned about flooding or the political border "should not worry" (hearing 4 5 transcript February 2011), underlining the message that the project did not pose 5 significant consequences for the border. 6 There were no presentations by village representatives. There was an 7 7 opportunity for residents to ask questions and many did so, raising issues affecting 9 the livelihood activities and travel on the river. The relationship of the border to 10 boat traffic dominated this discussion, with audience members inquiring about 10 11 exactly where (and when) each country could exercise its authority over the river. 11 12 For instance, one man, who did not introduce himself but I recognized from a 12 13 village along the Salween that is known for its part in cross-border trade, asked, 13 14 "Who has the authority to close the river to boat traffic—Burma or Thailand"? 14 15 (Transcript February 9, 2011) 16 Instead of addressing the more expected issue of fishing impacts, residents 16 17 raised questions about travel and transport. Within the ensuing discussion, the 17 18 underlying context of public discussions at the hearings was related to questions 18 19 of control and authority—over the river, the border, and the people living on each 19 20 side. The timing of the hearing is also important here—these hearings took place 20 21 during a period in 2010–11 in which official and unofficial "closures" of the river- 21 22 border occurred due to civil conflict in Karen State, Burma, a preoccupation for 22 many whose livelihoods depended on river traffic. These discussions were also 23 spurred by broader, more longstanding connections between an orderly border and 24 25 the political and legal legitimacy of village residents, and by Khet's comments on 25 26 the development's association with border demarcation and security. 27 The Chair of the Subcommittee repeated the assertion that this project would 27 28 lead to clarification of these border issues. Then, in his haste to conclude discussion 28 of boat traffic, he addressed the audience: 29 30 30 31 31 Do people understand who is responsible? I am sure if [Burma] was without 32 conflict, then this would not be an issue ... with regard to what happens with 32 33 the boats, I do not understand the question exactly. ... If you are asking why 33 34 the Burmese government can prohibit Thai boats from travelling on the river, it 34 35 35 can't ... We share the river. (February 9, 2011, field notes) 36 36 37 The Chair's comments served to limit further discussion on this topic. He later 37 reiterated that the border and "Thai soil" would not be affected and were not of 38 primary concern, maintaining that EGAT was more than capable of making sure 39 40 that the political border would not be altered. 41 As was evidenced through the public information hearing, it was not 41 42 necessarily accepted that Hatgyi dam could be constructed so close to the political 42 43 border and not impact Thailand, but this is exactly what must be accepted for the 43 44 development to go ahead without becoming a subject of national political debate. 44

9781472424549.indb 122 2/3/2014 12:27:52 PM

2

3

4 5

6

7

8

9

16

17

18

19

20

21

22

23

24

37

41

42

43

44

1 In a move to draw attention to information not presented at the public information 2 hearing, NGO activists from the local district and from farther afield expressed 3 shared concerns about the dam, the border and security. Towards the end of the 4 hearing, they read aloud letters and asked pointed questions about the (conflicting) 5 evidence for border impacts documented in a Human Rights Commission of 6 Thailand report (NHRCT 2000).<sup>3</sup>

One activist named Patana highlighted what he considered to be the cross-7 8 border impacts of the project that were not addressed by the Subcommittee's 9 presentations. He told the meeting room, "For those who are not based at the 10 river, I want you to see the kinds of impacts you will get." He raised the issue of 10 11 human rights abuses, known to be perpetrated by the Burmese military against 11 12 residents in Karen State. Patana declared that, in contrast to the democracy touted 12 13 in the context of the 2010 November elections in Burma, human rights abuses in 13 14 Karen State near to Thailand were increasing. He concluded his list of concerns 15 with a warning about the potential for future problems, appealing to the Hatgyi 16 Subcommittee about the problems for the Karen people in Burma:

And for the Karen who opposed the dam, with the increase in military [Burmese soldiers] in the area, there will be more refugees. Now, there are already refugee camps set up. They are full. What will happen when the dam is built and more refugees come? Where will they go? Can you tell me—what will the impacts be? The people in the camp will leave the camp or they won't be able to stay in the camp because it is full. (February 9, 2011)

23 24

17

18

19

20

21

22

41

25 Patana directly linked the Hatgyi dam with issues of border security, with armed 25 26 violence in Burma, and with the issue of refugees crossing the border into Thailand. 26 27 His talk of the border shows two different discursive moves: the first was to call 27 28 attention to the fact that this public information hearing in Thailand was also 28 29 about Burma. This was one of the first times I witnessed the issue of impacts 29 30 within Burma raised at these meetings; it was mostly overlooked up to this point, 30 31 helpfully so for a Thai subcommittee with no authority to answer on behalf of 31 32 Burmese officials, and of residents and officials in Karen state. Second, the activist 32 33 highlighted interlinked concerns about refugees, illegal migrant workers, and the 33 34 dam's potential to "unmake" the political border by spurring additional movements 34 35 of people across it. The activist's suggestion of a cross-border spread of impacts 35 36 from within Burma resonated in interesting ways with Thai-side residents' own 36 37 concerns about the unmaking of their relationships with the river-border.

38 Patana, as an advocate for human and environmental rights, was attempting to 38 39 make sure these concerns about violence, the plight of refugees, and human rights 39 40 abuses more generally were included in the hearing record. Yet, his words also 40

9781472424549 indb 123 2/3/2014 12:27:52 PM

<sup>42</sup> This report show that cross-border impacts would be expected from the Hatgyi 43 dam and was part of the impetus for the Prime Minister's office initially establishing the 44 Hatgyi Subcommittee.

1 conjured emotions, in particular a broadly held set of fears about border security, and connected them with the Hatgyi project.<sup>4</sup> At the conclusion of Patana's rather long 2 "question," the Chair discouraged other subcommittee members from responding, 3 and urged the "real" stakeholders to produce questions for the subcommittee. 4 5 5 6 6 7 7 Will it be the Same as Before? Changing Articulations of the River-border 8 8 9 At the dam's public hearings, residents mainly claimed discursive space to ask questions about issues of control and authority of the river-border. However, as I 10 11 detail below, outside of the public information hearing, talk of the border and the 11 12 state were also manifested, although in more discrete ways. In one of the three villages where I conducted fieldwork along the Salween 13 13 14 River-border, I interviewed Wandii, and her husband, Wanankan. They live in 14 15 Thailand's Mae Hong Son Province just upstream from the proposed Hatgyi 15 16 dam site. Their village is comprised of about 500 households. Most individuals 16 17 identify as Karen or Thai-Karen ethnicity as Wandii and Wanankan do, and while 17 18 the majority of residents were born in Thailand, which would in many cases make 18 19 them citizens, but many do not have birth or citizenship documentation. The village 19 20 is not included on most government maps and until recently was not marked on 20 21 international digital mapping products. For these reasons, many activists refer to 21 22 these villages as "nokpantii" or "off the map," and local NGOs are working to 22 map and count villages and residents with the aim of helping individuals apply for 23 citizenship documentation and forcing development activities to acknowledge the 24 villagers' legal presence and their potential to experience project impacts. 25 26 Wandii described life in the village as not very good, and said that she would 26 welcome development that would bring decent jobs to her village. Growing up 27 along the Salween River-border her entire life, at 46 years old Wandii saw many 28 changes. She explained that "there was an increase in the number of people and 29 an increase in village development," of which she noted a new road and clinic. 30 But in her opinion, the quality and quantity of agricultural activities decreased. 31 32 She made clear that "It used to be fertile, there used to be enough to eat. But 32 33 now there is not enough." She reiterated that she wants her children who attend 33 school in another town to come back to the village, but she is sure that there is 34 35 not enough space for them to participate in agriculture or to build a house, and 35 36 that it would be difficult for them to make a living. This year, their household 36 37 only received 60 tang [local measurement equivalent to one large bucket] of rice. 37 38 It was full of insects and was not enough to feed her family. She asserted that, 38 "Even as we see more development, the agriculture and food for us is not so 39 good." When we discussed the proposed dam, Wandii was neither adamantly 40 41 against nor for the project. 41 42 42 43 Problematically, this talk of "outsiders" was picked up and reiterated throughout 43 44 44 the hearing.

9781472424549.indb 124 2/3/2014 12:27:52 PM

2

3

4 5

6 7

8

14

32

38

39

40

41

42

43

44

For many like Wandii, the proposed cross-border development might offer 2 some benefits, but is not necessarily beneficial overall to the existing livelihood 3 and income-earning activities of local residents. The project, on its own and as 4 one of 16 proposed dams, may also necessitate relocation in the longer term—not 5 necessarily due to the flooding of resident's homes but as a result of more insidious 6 social displacements that can accompany large-scale dam development 7 (Vandergeest et al. 2007). Her concerns are also related to a larger tension where 8 many individuals are participating in state-led development processes because of 9 potential benefits, but are also critical or even skeptical of the stated motives of 10 the process or its outcomes. Wandii's experience with development resonates with 10 11 critiques of the participatory turn in development procedures (Ferguson 1994, 12 Käkönen and Hirsch 2009), and illustrates how individuals consider and grapple 12 13 with the opportunities presented through their own or their village's participation 13 14 in development processes.

15 While development and the impacts to the river and daily life were always 15 16 emphasized, what I was struck by in interviews with residents like Wandii at the 16 17 river-border were the silences regarding the political border itself. The border was 17 18 not talked about in a direct sense. Instead, it was the "river," "development" and 18 19 the act of "crossing" that residents directly talked about in village meetings and 19 20 in interviews. Yet, even as the political border was not named in our discussions, 20 21 facets of the political border and residents' changing relationships with the river 21 22 22 border were articulated as part of everyday life.

23

38

39

This could be seen, for instance, in border residents' use of storytelling to 23 24 contextualize contemporary events and concerns. One local leader, named Thomas, 24 25 repeatedly raised a saying he identified with his ancestors: "If the Salween runs 25 26 dry, we cannot come and go [visit one another]. To cross the river would be a 26 27 sin, even if we try to cross, we cannot." (Thomas, October 17, 2010) While I first 27 28 heard this saying from Thomas, I heard it in different variations by at least 10 28 29 others in the same village. The main point communicated here is that changes 29 30 to the river flow would transform the presently crossable, negotiable river into 30 31 an impermeable border. According to Thomas' ancestors, crossing would bring 31 32 significant undesirable but unknowable consequences for the village.<sup>5</sup>

33 While it is difficult to imagine the river-border as it is now—a rather turbulent 33 34 flow of water that even during the low season provides water—transformed 34 35 to a dry river bed, for Thomas and others in the village the potential for dam 35 36 development to change the river's flow regime presents the possibility that the 36 37 river will be similarly hardened and made unavailable to them. In discussions, the 37

9781472424549 indb 125 2/3/2014 12:27:52 PM

<sup>40</sup> To highlight the significance of this story further, there are other times when it is not advised to cross the border, such as when the river "runs red" (which means it is the high season and the river is quite turbulent), but in comparison, those "not advised" occasions 43 are different from the river running dry. The dry riverbed represents a significant event and 44 it actually constitutes a "sin" to cross it.

7

18

36

39

40

41

proposed dam was repeatedly linked to this vision of the river running dry and to its transformation from a site of "life" to a barrier.<sup>6</sup>

2

39

Even with the unlikelihood of the river running dry, the discursive shift is an 3 4 important one. Whether Thomas presently crosses the border with much frequency, 5 this change from "being able to" to "cannot" cross is significant. Although he 6 stressed disturbing the natural river flows, there are also implications for not just the ecological functions of the river, but also the institutional functions of the border. In practical terms, it signifies that not only would the river would dry up but that trading and selling along and across the river-border would also be 9 10 impacted. In this case, trade is made lucrative because of the border. Were this 10 11 river not a border, with the associated complications and opportunities for trade 11 12 and transport that it offers, concerns might be articulated differently, and would 12 13 be less obviously significant to the everyday lives of residents. The river-border 13 is also used as a personal transportation route for most villages along it, which 14 15 lack all-season road connections to each other and to district centers. As such, the 15 specter of the river's transformation is enhanced for those with family members or 16 relationships with individuals living in other villages.

This discursive shift from a site of life to a barrier is also significant within the 18 village as a way to think about a future of ecological and institutional uncertainties. 19 20 The specter of river-development for the village is not just related to Hatgyi, 20 21 but to all the dams that are proposed upstream (some under construction now) 21 22 in China, developments on which Thai and Burmese villagers did not receive 22 any consultation. For border residents, the more managed and constrained flow- 23 regime that will result from these upstream dams will transform the river and 24 25 the livelihood opportunities it provides them. The dynamic, seasonal river that 25 currently exists supports a variety of transitional fisheries as well as productive 26 dry-season gardening of the river's exposed banks; its unpredictability also 27 28 limits access to the river for conventional policing. A stable flow would alter 28 29 the possibilities that current seasonal changes afford. In particular, stabilizing 29 the river's flows year-round will affect and constrain villager livelihoods just as 30 definitively as if the waterway "dried up"—both the flat river and the dry river 31 32 are barriers to local lives. In my analysis, this discursive shift from "river as 32

In addition to these narratives which highlight the development at the border, 36 37 Karen residents also presented and documented their histories as related to trees 37 and timber as a precursor to the present dam proposals. Some of these histories 38

33 life" to "river as barrier" is not only directly significant to trade and subsistence 33 futures, but also to thinking about the possibilities of the political border and of its 34

implications for border residents.

2/3/2014 12:27:53 PM 9781472424549 indb 126

<sup>40</sup> The community is upstream of the dam and I do not understand how the dam could cause the river above it to "run dry." However, I understand that the essence of the concern is that there will be a large change, particularly with regard to river flow, and this change 42 will affect their lives in negative ways, which is consistent with Hatgyi project proposal and 43 44 perhaps all the more relevant in the context of 16 proposed projects.

3

4

5

6

7

8

9

15

16

17 18

19

20

21

29

1 were recorded and textualized in local knowledge projects such as in the Salween 2 Study (FER 2007). Residents explained how they associated the building of the 3 dam with erasing their livelihoods, such as riverbank gardening and swidden 4 agriculture, as well as residents' knowledge and history within Thailand. Many 5 individuals reiterated the significance of making, documenting, and sharing their 6 knowledge about the area, because as one elder put it, "If the dam is built, then all 7 of these things disappear" (Dec 2010 fieldwork notes). Many expressed concern 8 about their security and the river-border's place in their lives, including the local 9 leader quoted in the introduction to this chapter, who wanted to know "will it 10 be the same as before?" As noted, his words call attention to the uncertainty 11 about whether the river-border area would go back to the way it was in the past, 11 12 which was seen as "less secure." A main thread through these discussions and 12 13 presentations of local history was that the relationships forged with the border 13 14 from the Karen residents' position in Thailand was an important accomplishment. 15 16

17 A Soldier's Words: Concern for Thai-land

19

20

21

We will only lose 100 rai of Thai soil—people can just move up [into the mountains]. (Thai Soldier, October 2010)

22 Outside of the public information hearings, I also informally interviewed a Thai 22 23 soldier posted at the river-border while I was waiting for a boat on the Salween. 23 24 This boat trip came after conducting prolonged fieldwork in Wandii's village along 24 25 the river-border. The soldier, "Dan," recognized concerns about losing "Thai soil," 26 but also expressed optimism about these impacts and what they would mean from 26 27 the perspective of a state agent. In his comment quoted above, he references both 27 28 the soil and territory, and the marginal loss of territorial area elides the much 28 29 greater loss of intensely productive riverbanks accessible to village residents.

30 The soldier explained that the concession of 100 rai (approximately 16 30 31 hectares/39.5 acres) was acceptable because it would only affect gardens along 31 32 the banks of the Salween River and the "minority groups" who maintain them. He 32 33 contrasted this "lost soil" with references to his duty to protect the forests, national 34 buildings, village temple, and connecting roads, aspects of the border landscape 34 35 loaded with much greater official weight. 35

36 In addition to his use of the words "Thai soil" to refer to the Thai nation-state's 36 37 claims to land, he also discussed ongoing "illegal Burmese timber" at the border. 37 38 Such characterization of logging not only maps the 1989 Thai logging ban onto 38 39 Burmese territory (where teak logging is not illegal), it was also the only time 39 40 during our conversation that the soldier referred to Burma or to Burmese authority 40

41 at the border. 41 I raise Dan's talk of "Thai soil" and "illegal Burmese timber" to highlight 42 43 the often conflated political and ecological articulations of and at the border. In 43 44 these conversations, the notion that the soil has a nationality facilitates particular 44

2/3/2014 12:27:53 PM 9781472424549 indb 127

8

9

11

conversations and can serve to exclude certain peoples. This element of exclusion is further highlighted in his above comments about ethnic minorities in Thailand.

2

3

4

5

8 9

10

11

Dan's border talk is similar to issues raised in interviews with dam developers, 4 environmental consultants, and government officials who served on the 5 subcommittee, and in their public comments at the hearings—particularly by the Chair who also invoked the term "Thai soil." How this "border talk" matters and what it means for the political border is part of what I consider next, in discussion.

10 Discussion and Conclusion: Border Talk and Discursive Governance

12 The accounts of the Salween River-border presented through the border talk of 12 various actors show how the border is understood and positioned in and through 13 different embodied relationships with institutions and ecologies. The focus on 14 15 "border talk" highlights the fluid and sometimes ephemeral character of the border 15 16 and the ways it is invoked—not only as a fixed line, but as emergent, dynamic, 16 17 and multifaceted.

Using a similar approach, Doevenspeck examined border talk as integral to 18 18 19 narratives of the Congo-Rwanda border. He argued that "The range of accounts 19 20 of the border, from being a desired barrier against the demonized 'other' 20 and a means of exclusion to its conception as a resource, makes it clear that 21 22 understanding the border through narratives requires allowing for historicity, 22 relationality and contrariness" and "providing insights into state-society relations" 23 24 (2011: 140). What this case adds to these insights is the intertwined production of 24 25 nature–society–state relationships that occurs during development activities. For 25 26 instance, the concerns expressed by activists and government officials regarding 26 27 "illegal migrant workers" and the dam's potential to "unmake" the political border 27 28 in ways that would increase illegal border crossing appeal to not only state-society 28 29 relationships, but to visions of nature and nature's development. Added to these 29 statements in public hearings, Dan's statements regarding "Thai soil" and minority 30 groups at the border emphasize that he knows "whose border" it is. His comments 31 32 combined with the concerns of border security and demarcation in the public 32 33 information underscore how redefining the border through exclusion is a strong 33 34 thread through this cross-border development.

These instances of border talk signify the redefinition of relationships with the 35 35 political border. As the border's relationships with particular visions of security are 36 37 debated, there are implications for the kinds of "border talk" and the relationships 37 38 that are subsequently articulated. In this case, there is evidence of a tightening of 38 39 discursive space for Karen residents who would be affected by the dam to present 39 40 on and speak of the border. This is evidenced in the ways that Karen residents are 40 41 expected and even encouraged to speak about topics related to their livelihoods 41 42 and nature, but then are not asked about or encouraged to speak about the 42 43 political border. It also influences the ways that individuals position themselves in 43 44 relationship to that border within public meetings about the project. This border 44

9781472424549 indb 128 2/3/2014 12:27:53 PM

3 4

5

6 7

8

9

19

1 talk matters because it shapes the sets of issues and relationships invoked through 2 the broader processes of cross-border development.

However, even as Karen residents do not name the border, outside the 4 hearings they situate the river-border within their local historical narratives. 5 and also located themselves as part of Thai historical narrative by delineating 6 their role—past and present—as related to the Thai-land and to natural resources 7 development. Residents took the opportunity presented by the development 8 process to articulate claims to and about the river-border, connections which 9 are not only forged through cross-border development processes but are also 10 made more visible through such processes. This includes instances such as the 11 Karen better able to speak about riverine livelihood activities and their important 12 historical relationships with the river-border as part of local knowledge and also 12 13 in questions posed at the public information hearing. I argue that even though 13 14 the "state" and the "border" are not named, they are in many ways brought into 14 15 conversations about development and everyday life, and both reflect and shape 15 16 residents' relationships to the river and to the border of the Thai nation-state. The 16 17 points raised here contribute to the border literature in Southeast Asia, which 17 18 envisions the political border as "process" but does not locate minority groups as 18 19 actors within those processes.

20 Moreover, such border talk highlights how these connections with the border 20 21 are continually expressed and remade. These relationships, in turn, build on 21 22 narratives (both historically produced and manifested contemporarily) about 22 23 development and about the Karen that are important to consider, particularly in 23 24 terms of the challenges to transform the way that borders, nature, and security are 24 25 talked about by individuals at and away from the border. 25

On the one hand, these relationships are expressed in ways that build on 26 27 problematic national and global discourses about immigration which position 27 28 those near or at the border in a similar category to border crossers as national 28 29 security threats. In this particular case, this positioning builds on a deeper history 29 30 of contention between Thailand and Burma as well as on Thailand's history of 30 31 defining the nation ("Thai-ness") through exclusion (Winichakul 1994, 2000). 31 32 This framing is at least partially defined in conversation with histories and security 32 33 discourses which already delimit the Thai-land and limited the space for the speech 33 34 of border residents and "migrants."

On the other hand, the Chair and soldier asserted in the hearing that the border 35 35 36 would be more solidly demarcated and secured through development. These 36 37 examples draw attention to the ways that the project is invoked as fixing the border, 37 38 in addition to (or in contrast to) the dam's "unmaking" of the border through its 38 39 perceived impacts to increase illegal border crossing. The strength of border talk 39 40 in this instance is that it can evince both sides of these contradictory articulations 40 41 of the border, as related to the inclusions and exclusions of security discourse. 41

42 In addition, the border talk around Hatgyi not only invoked said visions 42 43 of security, it also invoked onerous nature/nation constructions that included 43 44 "Thai soil" and "Burmese illegal logging." Considering that this discourse on 44

9781472424549 indb 129 2/3/2014 12:27:53 PM

1	security emerged throughout the development process, the relationships forged	1
2	through these words appeal to problematic apolitical or Malthusian approaches	2
3	to understanding ecology and politics which position local resource users as	3
4	problems for the state and for development to manage and "solve." In particular,	4
	this border talk echoes Fall's critique of the problematic links made to 'natural'	5
	borders like rivers, which are mobilized in the name of naturalizing problematic	6
7		7
8	border talk reveals that these articulations of the border are worthy of scrutiny,	8
	and furthers understanding of the ways that particular understandings of the	
	border are produced or "naturalized." The relationships forged through cross-	
	border development processes—and the questions raised about the border and	
	development within these processes—comprise an important element of this	
	research and the arguments presented here.	13
14	In sum, while cross-border resource development proceeds on the basis that the	14
15	political border is a given or even "natural" line that development and decision-	
16	making must <i>cross</i> , I argue that it is actually the border that is re-articulated and	16
17	remade in these processes. One way that this commonplace border talk matters	17
18	is in how it shapes, limits, influences, and potentially opens up possibilities for	18
19	different articulations of the border. It concerns the redefinition of Thailand's	19
20	border with Burma, and residents' relationship to both the river (nature) and the	20
21	border (nation-state). Relating these arguments to broader debates about whether	21
22	the nation-state and its borders are increasing or decreasing in importance, this	22
23	chapter points to the ways that borders are remade through everyday state-making	23
24	performances, including those that afford substantial discursive space to multiple	24
25	local and non-local actors.	25
26		26
27		27
28	References	28
29		29
30	Baird, I. 2010. Making Spaces: The Ethnic Brao People and the International	30
31	Border between Laos and Cambodia. Geoforum, 41(2), 271-81.	31
32	Balibar, E. 2002. What is a Border? Politics and the Other Scene, edited by	32
33	E. Balibar. London: Verso, 75–86.	33
34	Das, V. and Poole, D. (eds). 2004. Anthropology in the Margins of the State. Santa	34
35	Fe: School of American Research Press.	35
36	Dean, K. 2005. Spaces and Territorialities on the Sino-Burmese Boundary: China,	36
37	Burma and the Kachin. <i>Political Geography</i> , 24(7), 808–30.	37
38	Delang, C. (ed.). 2003. Living at the Edge of Thai Society: The Karen in the	38
39	Highlands of Northern Thailand. London: Routledge.	39
40	Doevenspeck, M. 2011. Constructing the Border from Below: Narratives from	40
41	the Congolese-Rwandan State Boundary. <i>Political Geography</i> , 30(3), 129–42.	
12	Doty, R.L. 2007. States of Exception on the Mexico-U.S. Border: Security,	
43	"Decisions," and Civilian Border Patrols. International Political Sociology,	43
14	1(2), 113–37.	44

9781472424549.indb 130 2/3/2014 12:27:53 PM

1	Fall, J. 2010. Artificial States? On the Enduring Geographical Myth of Natural	I
2	Borders. Political Geography, 29(3), 140–47.	2
3	FER (Foundation for Ecological Recovery). 2007. Salween Study—Salween:	3
4	Source of Life and Livelihoods. Bangkok: Foundation for Ecological Recovery	4
5	[in Thai, Introduction in English].	5
6	Ferguson, J. 1994. The Anti-Politics Machine: Development, Depoliticization, and	6
7	Bureaucratic Power in Lesotho. Minneapolis: University of Minnesota Press.	7
8	Forsyth, T. 2007. Are Environmental Social Movements Socially Exclusive? An	8
9	Historical Study from Thailand. World Development, 35(12), 2110-30.	9
10	Forsyth, T. and Walker, A. 2008. Forest Guardians, Forest Destroyers: the Politics	10
11	of Environmental Knowledge in Northern Thailand. Seattle: University of	11
12	Washington Press.	12
13	Friedman, S. 2002. "Border Talk," Hybridity, and Performativity Cultural Theory	13
14	and Identity in the Spaces between Difference. Eurozine. Available at: www.	14
15	eurozine.com/articles/2002-06-07-friedman-en.html [accessed: Sept 27, 2013].	15
16	Grundy-Warr, C. and Wong, E. 2002. Geographies of Displacement: the Karenni	16
17	and the Shan across the Myanmar-Thailand Border. Singapore Journal of	17
18	Tropical Geography, 23(1), 93–122.	18
19	Horstmann, A. 2011. Sacred Spaces of Karen Refugees and Humanitarian Aid	19
20	across the Thailand-Burma Border. ASEAS, 4(2), 254–72.	20
21	, 1	21
22	the  Border.  Annals of the Association of American Geographers, 102 (3): 685-99.	22
23	Johnson, C., Jones, R., Paasi, A., Amoore, L., Mountz, A., Salter, M., and Rumford,	
24	C. 2011. Interventions on Rethinking "the Border" in Border Studies. <i>Political</i>	24
25	<i>Geography</i> , 30(2), 61–9.	25
26	Käkönen, M. and Hirsch, P. 2009. The Anti-politics of Mekong Knowledge	26
27	Production. Contested Waterscapes in the Mekong Region: Hydropower,	27
28	Livelihoods and Governance, edited by F. Molle, T. Foran, and M. Käkönen.	28
29	Chiang Mai: Earthscan, 569–77.	29
30	Keyes, C.F. 2003. The Politics of "Karen-ness" in Thailand. Living at the Edge	
31	of Thai Society: The Karen in the Highlands of Northern Thailand, edited by	
32	C. Delang. London: Routledge, 210–18.	32
	Kunstadter, P. 1967. Southeast Asian Tribes, Minorities, and Nations. Princeton	
34	University Press.	34
35	Leach, E.R. 1960. The Frontiers of "Burma." Comparative Studies in Society and	
36	History, 3(1), 49–68.	36
37	Megoran, N. 2006. For Ethnography in Political Geography: Experiencing	
38	and Re-Imagining Ferghana Valley Boundary Closures. Political	
39	Geography, 25(6), 622–40.	39
40	Mountz, A. 2010. Seeking Asylum: Human Smuggling and Bureaucracy at the	
41	Border. Minneapolis: University of Minnesota Press.	41
42	Newman, D. and Paasi, A. 1998. Fences and Neighbours in the Postmodern	42
43	World: Boundary Narratives in Political Geography. Progress in Human	43
44	Geography, 22(2), 186–207.	44

9781472424549.indb 131 2/3/2014 12:27:54 PM

1	Norman, E. 2012. Cultural Politics and Transboundary Resource Governance in	1
2	the Salish Sea. Water Alternatives, 5(1), 138–60.	2
3	Paasi, A. 1996. Territories, Boundaries and Consciousness. New York: John	3
4	Wiley and Sons.	4
5	Pickering, S. 2006. Border Narratives from Talking Security to Performing	5
6	Borderlands. Borders, Mobility and Technologies of Control, edited by	6
7	S. Pickering and L. Weber. The Netherlands: Springer, 45–62.	7
8	Prokkola, E.K. 2009. Unfixing Borderland Identity: Border Performances	8
9	and Narratives in the Construction of Self. Journal of Borderlands	
10	Studies, 24(3), 21–38.	10
11	Prokkola, E.K. 2008. Border Narratives at Work: Theatrical Smuggling and the	11
12	Politics of Commemoration. <i>Geopolitics</i> , 13(4), 657–75.	12
13	Rajah, A. 1990. Ethnicity, Nationalism, and the Nation-State: The Karen in	13
14	Burma and Thailand. Ethnic Groups across National Boundaries in Mainland	14
15	Southeast Asia, edited by G. Wijeyewardene. Singapore: Institute of Southeast	
16	Asian Studies, 102–33.	16
17	Rumford, C. 2008. Special Issue: Citizens and Borderwork in Contemporary	17
18	Europe. <i>Space and Polity</i> , 12(1), 1–12.	18
19	Salter, M.B. 2012. Theory of the /: The Suture and Critical Border Studies.	19
20	Geopolitics, 17(4), 734–55.	20
21	Scott, J.C. 1998. Seeing Like a State: How Certain Schemes to Improve the Human	21
22	Condition Have Failed. New Haven: Yale University Press.	22
23	Scott, J.C. 2009. The Art of Not Being Governed: An Anarchist History of Upland	23
24	Southeast Asia. New Haven: Yale University Press.	24
25	Sturgeon, J. 2004. Border Practices, Boundaries, and the Control of Resource	25
26	Access: A Case from China, Thailand and Burma. Development and	26
27	<i>Change</i> , 35(3), 463–84.	27
28	Varis, O., Tortajada, C., and Biswas, A.K. (eds). 2008. Management of	28
29	Transboundary Rivers and Lakes. Berlin: Springer.	29
30	Vandergeest, P. 2003. Racialization and Citizenship in Thai Forest Politics. Society	30
31	& Natural Resources, 16(1), 19–37.	31
32	Vandergeest, P. and Peluso, N.L. 1995. Territorialization and State Power in	32
33	Thailand. Theory and Society, 24, 385–426.	33
34	Vandergeest, P., Bose, P., and Idahosa, P. 2007. Development's Displacements:	34
35	Ecologies, Economies, and Cultures at Risk. Vancouver: UBC Press.	35
36	Walker, A. 1999. The Legend of the Golden Boat. University of Hawaii Press.	36
37	Wong, C.M., Williams, C.E., Pittock, J., Collier, U., and Schelle, P. 2007.	37
38	World's Top 10 Rivers at Risk. WWF. Available at: http://awsassets.panda.	38
39	org/downloads/worldstop10riversatriskfinalmarch13_1.pdf [accessed: August	39
40	2013].	40
41	Wijeyewardene, G. 1991/2002. The Frontiers of Thailand. National Identity and	
42	its Defenders: Thailand Today, edited by C. Reynolds. Chiang Mai, Thailand:	
43	Silkworm Press, 126–54.	43
44		44

9781472424549.indb 132 2/3/2014 12:27:54 PM

2	Wilson, C.M. and Hanks, L.M. 1985. Burma-Thailand Frontier Over Sixteen Decades: Three Descriptive Documents. <i>Research in International Studies</i>	1
3	Southeast Asia Series. Ohio: Ohio University Press.	3
4	Winichakul, T. 1994. Siam Mapped: a History of the Geobody of a Nation. Hawaii:	4
5	University of Hawaii Press.	5
6	Winichakul, T. 2000. The Quest for "Siwilai": A Geographical Discourse of	6
7	Civilizational Thinking in the Late Nineteenth and Early Twentieth-Century	7
8	Siam. The Journal of Asian Studies, 59(3), 528–49.	8
9		9
10		10
11		11
12		12
13		13
14		14
15		15
16		16
17		17
18		18
19		19
20		20
21		21
22		22
23		23
24		24
25		25
26		26
27		27
28		28
		29
29		30
30 31		31
32		32
33		33
		34
34		
35		35
36		36 37
37		
38		38
39		39
40		40
41		41
42		42
43		43
44		44

9781472424549.indb 133 2/3/2014 12:27:54 PM



9781472424549.indb 134 2/3/2014 12:27:54 PM

1	Chapter 7	1
2	Crossing Lines, Crossed by Lines:	2
4	Crossing Lines, Crossed by Lines.	4
5	Everyday Practices and Local Border Traffic	5
6 7	in Schengen Regulated Borderlands	6 7
8	in benefigen regulated bolderiands	8
9	Judith Miggelbrink	9
10	60.	10
11		11
12		12
13		13
14	Prologue	14
15		15
16	'Have you been ill this winter? No? Do you have many absences?'	16
17	'Have what?'	17
18	'Absences?'	18
19	'I can't hear you.'	19
20	'Have you absences from school?'	20
21 22	[] 'What's your Taling?'	<ul><li>21</li><li>22</li></ul>
23	'What's new, Tolica?' 'What?'	23
24	'What's new? Nothing?'	24
25	'The godmother is at home now.'	25
26	The gountoner is at nome now.	26
27		27
	Introduction	28
29		29
30	The preceding conversation stems from the documentary "podul peste tisa/The	30
	Bridge" directed and produced by Ileana Stănculescu (Romania, 2004). A woman	
	was standing on the southern— Romanian—bank of the river Tisza (called Tisa	
	in Romanian and Tyssa in Ukrainian). From there, she shouted across the rushing	
	waters to her son, Tolica. Standing on the northern—Ukrainian—bank of the river,	
	Tolica struggled to understand his mother. Their conversation, however trivial	
	and commonplace, took place in 2003/04 when Ileana Stănculescu produced	
	the documentary. By then, a new bridge already spanned the Tisza between the	
	Romanian town of Sighetu Marmatiei and Solotvyno in Ukraine. Since 2002, the bridge connected the areas on both sides of the Tisza that often are described	
	as part of the same cultural and historical region: the land of Maramureş (Țara	
	Maramureşului). Both parts were physically separated during World War II	
	when almost all bridges were destroyed. The physical separation was followed	
	by a political one: Whereas the northern part was incorporated into the Soviet	
	Union the southern parts staved with Romania People who lived in this area for	

9781472424549.indb 135 2/3/2014 12:27:54 PM

41

42

generations were separated and interactions between them were cut, although many 2 of them had family ties on the other side and wished to maintain their relations. 2 However, after 10 years of negotiation, planning, and finally building the bridge, 3 "maintaining" relations across the river still meant shouting over the waters. Why? 4 Since the completion of the bridge in 2002, it took another five years until 5 6 it was officially opened as a border crossing point. Until 2007 people from both countries were still kept at a distance. Due to relatively liberal border management at that time, by opening the border crossing point the bridge and its surroundings immediately turned into a site of trading, shopping, and commuting. However, 9 10 the bridge has been closed and opened every now and then for reasons that have 10 11 never become entirely transparent (for a short summary of the rather complex 11 12 history of the contemporary bridge, see Wust and Zichner 2010). Ironically, at 12 13 the same time, Romania transformed the border to Ukraine according to the strict 13 and homogenous border regime that the Commission of the EU has applied from 14 15 the "waters of the Mediterranean to beyond the Arctic circle." Romania—as 15 16 well as Bulgaria—has implemented the Schengen rules, but still may only issue 16 17 national visa instead of Schengen visa to technical procedures that do not meet EU 17 standards so far. This chapter illustrates how state borders in Central and Eastern Europe 19 19 20 that were transformed according to the standards of the European Schengen 20 border regime function within the everyday lives of people. My focus is on two 21 22 overlapping aspects: On the one hand, it is on the local border traffic (LBT) regime 22 23 that has been developed by the EU Commission to enable and re-organize cross- 23 24 border activities of people living in the borderlands alongside the EU borders. 24 25 On the other hand, it is on small-scale trade as a concrete appropriation of the 25 26 border and border-dependent practice that has made the border a transitory space 26 offering income opportunities for individuals and households under precarious 27 economic conditions. 29 In order to elaborate on the role of borders and bordering in everyday life, I 29 draw on governmentality to conceptualize territory and the border in structuring 30 social/society relations. In the following paragraph, I briefly depict a macro 31 perspective of border development in Central and Eastern Europe to demonstrate 32 33 changing conditions of border crossings that were implemented at the Eastern 33 34 borders of the Baltic States, Poland, Slovakia, and Hungary. Having set the stage, 34 35 I then use a micro perspective to analyze some of the effects the changing border 35 regime has on everyday practices of people in the borderlands. In doing so, I focus 36 on a specific group of people: small-scale traders and entrepreneurs living in close 37 proximity to the border and their economic practices that are extremely sensitive 38 39 to even the modest changes of border regimes. 39

Homepage of the European Union, Justice and Home Affairs: http://ec.europa.eu/ 43 justice home/fsj/freetravel/rights/fsj freetravel rights en.htm. Accessed: May 25, 2010. 44

In this chapter, I draw mainly on fieldwork that was carried out in 2008-2009 40

42

when these changes were highly present and widely discussed amongst the 41

9781472424549.indb 136 2/3/2014 12:27:55 PM

1 border population that was confronted with what some of them called "the new 1 2 Berlin wall." Informal cross-border trade of consumer and household goods as 2 3 well as food and other produce is a widespread phenomenon at these borders 3 4 that is well researched in geography, social anthropology, social science, and 4 5 5 Central and Eastern European studies (for example Thuen 1999, Hapke 2001, 6 Hohnen 2003, Holtom 2004, Round et al. 2008, Polese 2012, Weiss 2012, Bruns 6 7 7 et al. 2013). Though my material was mainly generated in the specific field of 8 small-scale economic practices and entrepreneurship across borders, my focus is 8 9 not on practices of small-scale trading and smuggling as such (for a more specific 9 10 analysis, see Bruns et al. 2013) but on how cross-border mobility and interaction 10 11 is structured and attempts of structuring are dealt with. The European external 12 border is a highly informative example of refining control and surveillance as 12 13 local border traffic belongs to the "issues that have become rather problematic in 13 14 the post enlargement era" (Papagianni 2006: 143)—an era that is characterized 14 15 by a deepening of the gap between those living inside the EU and outsiders and 15 16 by a strict, visa-based border regulation thus ringing down "a 'paper curtain' of 16 17 insurmountable visa requirements" (O'Connell 2008: 119). In the last subsection, 17 18 I discuss the structuring capacity EU local border traffic regime in the making 18 19 exerts on people in terms of its underlying juridical and disciplinary logics. 19 20 The regional settings of my chapter are along the external border of European 20 21 border (see Figure 7.1). Particularly, I draw on material from interviews and group 21 22 discussions at the Polish-Belarusian border, the Polish-Ukrainian border and the 22 23 Romanian-Ukrainian border generated through a comparative research project 23 24 on cross-border small-scale trade and entrepreneurship (see Bruns, Miggelbrink 24 25 and Müller 2011; Müller and Miggelbrink 2013, in press).2 Interviews and group 25 26 discussions took place in small and medium-sized towns close to the border: in 26 27 Białystok and Przemysl (Poland), in Sighetu Marmatiei (Romania), in Schowkwa 27 28 and Solotvyno (Ukraine) as well as in Brest (Belarus). 29 In order to approach the everyday and its entanglement with the Schengen 29 30 border, in the following subsection I apply a theoretical approach on borders as a 30 31 spatial means of governing, i.e. as a power technology and relate it to practice theory. 31 32 32 33 33 34 Border/ing as Power Technology: Conceptual Remarks 34 35 35 36 For some time now, authors have emphasized that borders are not given entities of 36 37 social life. Instead, they regard them as both a means and outcome of processes of 37 38 relating power, space, and people. In order to overcome a static notion of border, 38 39 they shifted their perspective towards a procedural understanding of bordering 39 40 (Van Houtum and Van Naerssen 2002, Van Houtum and Pijpers 2007, Vaughan- 40 41 Williams 2008, Van der Velde and Van Naerssen 2011). While these scholars 41 42 42 43 43

9781472424549 indb 137 2/3/2014 12:27:55 PM

Originally, the project also included the Finnish-Russian border which is not

44 discussed here. For an extended analysis see Müller 2013.



43 Figure 7.1 The Schengen area

9781472424549.indb 138 2/3/2014 12:27:55 PM

2

3

4 5

6

7

8

9

1 mainly worked on state borders and the European border, respectively, the notion 2 of bordering is not limited to the sphere of practices of statehood. On the contrary, 3 bordering processes have been addressed as a basic operation of distinguishing 4 in social life, that *inter alia* becomes manifest in a state's bordering policies but 5 is not exclusively bound to state politics. As a consequence, scholars became 6 more attentive to the how of bordering instead of the where and what (see Van 7 der Velde and Van Naerssen 2011: 220). In particular, it is the how that requires 8 further explication.

I approach the question of how bordering takes place from a power-technology 9 10 perspective based on Foucault's understanding of governing social relations (see 11 Belina and Miggelbrink 2013: 125–9). From his work, especially from his lectures 11 12 on biopolitics (1977-78; Foucault 2007), I adopt his framing of power. In his 12 13 lecture, he defines power not as an asset or a capacity of someone or something 13 14 but as constantly exerted through pervading, enabling, and forming actions and 14 15 identities as well as individuals and populations. His attempt to fathom the nexus 15 16 of power and space is of special interest with regard to borders and processes of 16 17 bordering. According to Foucault, space is crucial to how power is exercised and 17 18 how power is involved in governing of the self and others, or as he puts it, "problems 18 19 of space are equally common to all [logics of power, JM]" (Foucault 2007: 26). He 19 20 assumes that specific spatial forms not only support a certain power techniques but 20 21 realize it as space is a forceful instrument of governing. He identified three logics 21 22 of power: the juridical mechanism differentiating the permitted and the prohibited, 22 23 the disciplinary mechanism that aims at transforming the individual (the culprit, 23 24 the pupil) according to a given norm(ality), and the security mechanism striving for 24 25 control over (future) events. All three modes of governing action, individuals, and 25 26 events lean on certain spatial forms: the juridical mechanism on the geographical 26 27 scope of the law, which is the borders of a territory, the disciplinary mechanism 27 28 on structured spaces of architecture, and the security logic of power on milieus.

As a means of a juridical mechanism of power, borders serve to establish, 29 29 30 demarcate, and maintain a territory. Therefore, they are both medium and effect 30 31 of territorializing endeavor defined as "the attempt by an individual or a group to 31 32 influence, affect, or control objects, people, and relationships by delimiting and 32 33 asserting control over a geographic area" (Sack 1983: 56). Though rather broad in 34 scope, Sack's definition underlines that territorializing attempts are always driven 34 35 by actors and interests. The "geographic area" through which individuals and 35 36 groups are governed is a limited space apportioned by a border that serves as a 36 37 spatial means of territorialized control and regulation. Bordering, thus, is a spatial, 37 38 but rather unspecific, instrument that can be exploited for a variety of purposes. 38 39 While Sack's definition of territorializing leaves its function open, writers in the 39 40 field of political geography and critical geopolitics examining the state-space nexus 40 41 have addressed it more specifically. Territorializing and bordering necessarily 41 42 underpin a state's striving for maintaining control and regulation, its striving for 42 43 maintaining sovereignty, or, as Painter (2010: 1095) put it, "(t)he spatial extent of 43 44 state sovereignty is coterminous with territory." A state's border marks the spatial

9781472424549 indb 139 2/3/2014 12:27:56 PM

scope of the law and, thus, indicates a "radical rupture in the nature and intensity 2 of power."

2

3

7

8

Beyond its function as markers and maintainers of sovereignty, state 4 borders—as well as borders in general—should also be considered as a spatial 5 means of governing people's identity, or, in Foucauldian terminology, as disciplinary mechanisms of power. As such, borders, including state borders, 7 instate categories of identity and belonging with far reaching consequences concerning social orders of inclusion and exclusion.

Finally, borders also serve as a means of what Foucault has called the dispositive 9 9 10 of security: affecting conditions of societal life in way that keeps things running. 10 This third mechanism of power relates to calculation and techniques of calculation; 11 12 that is, counting, mapping, working on statistics, etc. The security logic is a way 12 of conceptualizing events, things, and persons by putting them "within a series of 13 probable events. [...] the reactions of power to this phenomenon are inserted in a 14 15 calculation of cost. Finally [...] one establishes an average considered as optimal 15 16 on the one hand, and, on the other, a bandwidth of the acceptable that must not be 16 17 exceeded" (Foucault 2007: 20–21). The spatial form that organizes the "optimum" 17 18 is the milieu which is not a specific space but a relational combination of natural 18 19 and artificial givens towards certain ends. Borders in the light of the dispositive 19 20 of security may serve as a means for maintaining the acceptable (e.g. in the field 20 21 of migration).

22 Concerning state borders—and borders of supra-state entities—bordering is 22 closely related to territorializing processes. Nevertheless, while state bordering is 23 23 central for spatially demarcating the realm of territorialized power, it has effects 24 25 that go beyond maintaining of sovereignty. State bordering conducts processes of 25 individualization in that it regulates state-related identities. And state bordering and 26 territorializing is both an outcome and a medium of how processes of production 27 and reproduction, economic and social circulation are organized and regulated. This 28 has lately been underscored by Elden, who pleads for an understanding of territory 29 as power technology (Elden 2010). Taking up Foucault's concept but also going 30 beyond it, Elden identifies the territory as "a rendering of the emergent concept of 31 'space' as a political category: owned, distributed, mapped, calculated, bordered 32 33 and controlled" (Elden 2010: 810) or as a strategy of governing insofar as it enables 33 regulation. Based on this, I understand bordering as a spatial (and calculative) means 34 35 of safeguarding and maintaining processes of circulation in what the EU defines as 35 its inner sphere. Though Harvey, for example, criticizes Foucault's understanding 36 of space for privileging a Newtonian concept of absolute space and thus neglecting 37 38 the socially produced nature of it (see e.g. Harvey 2007), it offers a useful approach 38 39 to understand the geopolitical and biopolitical dimension of state borders in general 39 40 as well as of the transnational border of the European Union (see Walters 2002, 40 41 Coleman and Stuesse, this volume). For this chapter, I focus on the disciplinary 41 42 effects of bordering processes that are realized through politics of identity and 42 43 social categorization. With regard to the European Union, Van Houtum and Pijpers 43 44 (2007: 297) stated that "the current spatial imaginative bordering process [...] rests 44

9781472424549 indb 140 2/3/2014 12:27:56 PM

1 upon the colonization of friends as members or associated members (Bauman 1990), 1 2 among whom common assets of knowledge and wealth are constructed and 2 3 distributed. To the Other, residential rights are granted only if such an extension of 3 4 rights does not threaten the existing order (Bauman 1990). From this perspective, 4 5 5 bordering is a permanent effort to implement and stabilize a distinction between 6 those who are regarded as threatening and those who are not. Likewise, with regard 6 7 7 to the European Union, Balibar and other authors (Paasi 1998, Newman 2006) 8 underline that border politics indeed has established rather clear-cut categories 8 9 of identity and belonging based on "citizenship." Since the Treaty of Maastricht 9 10 (1992), when the EU introduced the new category of the EU citizenship—which 10 11 is the first transnational citizenship worldwide (see Buckel and Wissel 2009)—an 11 12 additional layer was put on top of the national citizenship. This has led to a growing 12 13 gap between those who are included by the border (the citizens of the EU) and those 13 14 who are excluded (those who do not enjoy this status) (Balibar 2002). Consequently, 15 categories of identification have been trans-nationalized and scaled-up. Moreover, 15 16 those who have a non-EU citizenship are divided into citizens of visa-requiring 16 17 and visa-exempt states. Whereas visas are waived for the citizens of the Western 17 18 Balkan states, for instance, citizen of eastern European states require a visa. The 18 19 excluded individuals, thus, are structured according to stratified rights (Buckel 19 20 and Wissel 2009) that mainly mirror the geopolitical image of the state of origin 20 21 (Bekus-Goncharova 2008). The identity of the Other, however—the "identity of 21 22 strangers," as van Houtum and Pijpers put it, (2007: 297–8) "is not their choice." 22 23 Politics of identity with regard to the border of the European Union means both that 23 24 a social order is established by categorization and that the capacity for influencing 24 25 these categorizations is rather limited for the Other. 25 In addition to an understanding of border/ing as a power technology, I refer 26 27 to practice theory as another conceptual source because I do not want to treat 27 28 empirical example as mere illustration of theoretical abstraction(s) but want 28 29 to fully acknowledge the role of practice in structuring the social word. As 29 30 Jones and Murphy (2011: 367) state for economic-geographical phenomena, 30

27 to practice theory as another conceptual source because I do not want to treat 27 28 empirical example as mere illustration of theoretical abstraction(s) but want 28 29 to fully acknowledge the role of practice in structuring the social word. As 29 30 Jones and Murphy (2011: 367) state for economic-geographical phenomena, 30 31 "[...] the study of practice can complement existing explanations for economic-31 32 geographical phenomena (e.g. institutional, radical, or relational) by providing 32 33 an analytical 'object' whose study can demonstrate how higher-order phenomena 33 34 such as institutions, networks, class structures, and gender inequalities are 34 35 enacted, reproduced, and/or transformed through the everyday actions embedded 35 36 within them."

36 within them."
36
37 What a border is in the end and how it works in concrete situations is neither 37
38 entirely determined by geopolitical and biopolitical will and reason, nor can it be 38
39 reduced to the juridical regulations of the border, its disciplinary attempt, or its 39
40 role as an element of building milieus (and their legitimizations). Furthermore, it 40
41 is not entirely determined by the capacities of technologies applied to anticipate 41
42 migration flows, to identify, to filter, and to sort out people (Bigo 2005). The 42
43 border is realized in the very moment of border crossing when state sovereignty 43
44 and everyday practices meet and the border becomes a medium "through which 44

9781472424549.indb 141 2/3/2014 12:27:56 PM

institutions, associations or legal machineries operate" (Nadel 1956: 171-2, quoted by Donnan and Wilson 2003: 11, emphasis in original). 2 3 3 4 Entanglements of the Everyday and State Sovereignty: 4 5 5 The Contested Space of the Borderland 6 7 Areas close to the border are often marginal and peripheral parts of a state's territory 8 in terms of socioeconomic development as a location on the edges of the state often comes along with a comparatively low economic performance. However, there 9 10 might also be economic advantages including cross-border consumer tourism, 10 11 which is a side effect of structural differences between neighboring states. At the 11 12 same time (and partly because of their low economic performance) borderlands 12 13 have increasingly been regarded as laboratories of new forms of cross-border 13 governance and cooperation (e.g. Euregio); in this respect, they are often treated 14 15 as areas of expectation. Here, everyday cross-border contacts are given a strategic 15 16 position: Good neighborhood relations should not only be built on cooperation 16 17 between local authorities but also be built from below, from contacts between 17 18 people in the fields of culture, education, and sports. The borderlands are also 18 19 generated through practices that challenge the state (e.g. smuggling). And finally, 19 20 the borderlands are often areas of ethnic mixing inhabited by people potentially 20 21 perceiving themselves as ethnically distinct or are regarded as such and thus 21 22 suspected of not being loyal to the state they are living in and to its majority society. 22 23 Nikiforova reminds us that groups or interests in contradicting and challenging the 23 24 state often develop "counter-narratives of place, identity and border in an effort 24 25 to renegotiate its meaning and reappropriate the border for their own purposes" 25 26 (Nikiforova 2005: 193). Therefore she concludes that "every border is polysemic 26 27 and contested" (194). 27 28 The EU Commission is concerned that there are a broad variety of motives 28 29 that have led to the intense cross-border movement. The ambivalence of everyday 29 30 cross-border activities derives from different and contradictory orders of judging 30 31 them: Which kinds of contacts are welcome by whom? What is legal? What is 31 32 accepted as legitimate? Even smuggling—a cross-border practice that challenges 32 33 the state's authority to regulate cross border commerce—might somehow be 33 accepted in precarious times, under certain conditions and by certain actors 34 35 (examples are given by Bruns 2010). 36 In short, borderlands are not fixed or coherent territories but rather the effects 36 37 of dynamic and overlapping socio-spatial practices, expectations, perceptions and 37 38 decisions based on, referring to and resulting from a state's bordering politics. 38 39 Borderlands could not be thought of without a sovereign entity establishing and 39 40 maintaining a border. Nevertheless, though borderlands are inevitably based 40 on state practices they are not entirely defined by the state as they result from 41 42 practices of appropriating the border. Taking into account everyday practices of 42 43 appropriation, borderlands are related to different scales: They are formed by 43 44 tensions between a state's ongoing attempt of securing its sovereignty on the one 44

9781472424549.indb 142 2/3/2014 12:27:56 PM

1 hand and the nested necessities, claims, demands and desires of the everyday that 1 2 imbue the local "where we live our daily lives" (Taylor 1982) on the other. 2 In the following two main subsections of my chapter, I investigate the 3 4 realization of the border from two perspectives: First, I choose a macro-perspective 4 5 to recapitulate some main steps of the development of a common border regime 5 6 and to position local border traffic within the EU's Geo-economic-political project. 6 7 7 Second, I turn to the micro-perspective of small-scale traders to illustrate how they 8 have dealt with the border in their everyday practices. In the aftermath of the 8 9 political changes in Central and Eastern Europe in 1989–91, local border traffic 10 had gained new momentum as several borders strictly closed before eventually 10 11 had become lines of contact and exchange. Daily life started or continued to 11 12 cross the lines, taking advantage of "resourcing borderlands" (Weiss 2012: 213). 12 13 This holds for the Polish–Ukrainian border and the Polish border to the Russian 13 14 exclave of Kaliningrad where small-scale trade in close vicinity of the border has 14 15 become a widely used opportunity to overcome precarious economic conditions 15 16 in the aftermath of socio-political changes (see Haase et al. 2004, Wagner 2010, 16 17 Bruns 2010). However, new borders also were erected when the Soviet Union 17 18 collapsed and former Soviet republics became independent states, such as Estonia, 18 19 Latvia, Lithuania, Belarus, Ukraine, Moldova, and several central Asian states. New 19 20 nations sought sovereignty, integrity, and identity for which safeguarding borders 20 21 played a substantial and symbolic role (e.g. Kuus 2007 for the case of Estonia). 21 22 Occasionally (and partly as a side effect), this led to a separation of places formerly 22 23 interlinked through people living their daily lives. Throughout Europe there are 23 24 examples of places where the Schengen border now cuts through regions; one is 24 25 the region of Maramures mentioned in the prologue and introduction. Another one 25 26 is the region of Setumaa in the area of Voru and Petsori in the Estonian-Russian 26 27 borderlands (see, for example, Kaiser and Nikiforova 2006). In these regions, 27 28 the population has preserved a certain notion of shared history and belonging 28 29 which have been subjected to the formation of the EU and its territorializing and 29 30 bordering claims. After this period of territorial re-ordering—a period of drawing 30 31 new lines of separation but also of comparably liberal bilateral border regimes—a 31 32 new era dawned when in 2004 the external border of the European Union shifted 32 33 towards the East. To reveal the significance of this process, one has to go back into 34 the history of the entanglement of European integration and border policy. 34 35 35 36 36 37 "From the waters of the Mediterranean to beyond the Arctic circle": 37 38 Stages of Border Development and its Effects on Borderlands and 38 39 Local Border Traffic, from a Macro Perspective 39 40 40 41 Towards a Common and Homogenous Border Regulation 41 42 42 43 When the Schengen Agreement was signed in 1985 in the Luxembourgian 43

9781472424549.indb 143 2/3/2014 12:27:56 PM

44 border village Schengen, it was not part of the existing treaties of the European 44

Community but a multilateral agreement of five of the six founding states of 2 the European Community: Belgium, the Netherlands, Luxembourg, France, and 3 Germany (see Table 7.1 for an overview of the main steps and treaties). They took 4 the initiative to provide the necessary prerequisites for a unified (single) market 5 that was assumed to strengthen the EC as a globally competitive geo-economic 6 actor (see Altvater and Mahnkopf 2007). The preconditions—free movement of people, finances, goods, and services—include the future abolition of borders between signatory states. As its counterpart, signatory states agreed to develop a border regime at the borders between their territories and non-signatory states 9 10 that would meet the security interests of the signing governments. Though the 10 agreement was not formally part of the EC, it was both an instrument to overcome 11 12 economic stagnancy in member states of the EC and an instrument to consolidate 12 13 European integration. Details were elaborated in the Schengen Convention signed 13 in 1990 and entered into force in 1995. 14 15 In the meantime, the European Community member states founded the European 15 16 Monetary Union (Treaty of Maastricht, 1992) by which the European Union as a 16 17 follower of the European Community took shape. Both the Schengen Convention 17 18 and the Monetary Union paved the way for a unified market. As their outcome 18 "the economically relevant border functions to the external EU border" were 19 20 relocated (Belina and Miggelbrink 2013: 130). The Treaty of Maastricht together 20 21 with the following Treaties of Amsterdam and Nice defined and consolidated the 21 22 so called three pillar model, a model of shared responsibilities in the fields of 22 Justice and Home Affairs, Police and Judicial Co-operation in Criminal Matters 23 as well as Common Foreign and Security Policy. Border functions were allocated 24 25 to all fields thus often lacking coherence. Nevertheless, by this, states had agreed 25 26 to partly shift sovereignty towards the transnational scale of the European Union 26 that became in charge of further developing a consolidated regulative basis for 27 28 the EU, the Schengen acquis (the cumulative set of agreements, legislation, and 28 court decision that form EU law). Additionally, by the Treaty of Amsterdam the 29 inner sphere of the Union rhetorically became the "Area of Freedom, Security and 30 31 Justice" which has been put against a clearly separated outer sphere. 32 Though the EU Commission has continuously developed a shared corpus of 32 33 rules and legislation since the 1980s (see Dubowski 2012), the process gained 33 momentum in preparation of the accession of several Middle and Eastern European 34 35 states to the Union. In the meantime the Schengen acquis had become part of 35 the general acquis communautaire, so that candidate countries were also obliged 36 to implement the border related acquis. Until the end of 2007, the new member 37 states except of Romania and Bulgaria had succeeded in fully adjusting all border 38 39 relevant procedures including their databases to Schengen standards. This led to 39 40 a new and, at first glance, rather simple looking picture of bordered territories: 40 Schengen member states on the western side of the line; all non-member (so called 41 42 third) countries on the eastern side. Due to a "one-fits-all" politics, as the EU calls 42 43 it, all former regulations concerning border passes, migration cards, entry and exit 43

9781472424549.indb 144 2/3/2014 12:27:57 PM

44

1 2 3	Table 7.1 Steps of Eulocal border	ropean integration, border traffic	policy and
4 5	European integration since the 1980s	Border policy	Local Border Traffic (LBT)
6 7 8 9	1980s Preparation of a unified ("single") market	1985 Schengen Agreement ("Schengen I") on a future abolition of borders between	
10 11		signatory states (France, Belgium, Netherlands, Luxembourg, Germany)	
12 13 14 15 16 17	1992/1993* European Monetary Union (Treaty of Maastricht) introducing the European Union based on a three-pillar structure	1990/1995 Schengen Convention ("Schengen II") abolition of internal border controls between signatory states and relocation of border functions to external borders	LBT mentioned in art 3 (need for future solutions)
18 19 20 21 22 23 24	1997/1999 Treaty of the European Union (Treaty of Amsterdam) consolidating the European Union; EC and EU became parallel structures 2001/2003 Treaty of Nice consolidating	Incorporation of the Schengen Convention into the acquis communautaire; introducing of the geopolitical semantics of an "Area of Freedom, Security and Justice"	
25 26 27 28 29 30 31 32 33 34 35	the EU 2003 Settling of the European Neighbourhood Policy (ENP)  2004 Ten states acceded to the EU (Estonia, Latvia, Lithuania, Poland, Czech Republic, Slovakia, Hungary, Slovenia, Cyprus, Malta)	2002 Communication on integrated border management; need of facilitating border-crossing for bona fide third-country nationals underlined New neighboring states adjacent to the Union	2002 Inventory of existing inter-governmental LBT arrangements
36 37 38 39 40 41 42 43	•	Treaty of Prüm ("Schengen III"), stepping up of cross-border cooperation, particularly in combating terrorism, cross-border crime and illegal migration; foundation of the European border agency FRONTEX	2006 Regulation(EC) 1931/2006 laid down common rules for LBT

9781472424549.indb 145 2/3/2014 12:27:57 PM

1 2	European integration since the 1980s	Border policy	Local Border Traffic (LBT)	1 2
3	2007	2007		3
4	Bulgaria and Romania member	Territorial shift of the Schengen		4
5	of the EU	border towards the east		5
6		(Romania and Bulgaria still not fully integrated)		6
7	2007/2009	EU formally became a foreign	2008	7
8	Treaty of Lisboa, abolishing of	affairs actor by introducing	First bilateral agreement	8
9	the previous three-pillar model	a High Representative of the	based on Regulation(EC)	9
10	of the EU; the EC was finally	Union for Foreign Affairs and	1931/2006 entered into	10
11	substituted by the EU	Security Policy; intensified debates on temporary border	force between Hungary and Ukraine and Slovakia and	11
12		controls at national borders	Ukraine, respectively; further	12
13		(suspension of the Schengen	agreements followed or are	13
14		regulations)	under negotiation	14
15	2012	2012		15
16	2013 Croatia member of the EU	2013 Smart border package		16
17	Croatia member of the Eo	announced		17
18				18
19 20	Note: * Signed/entered into for	orce.		19 20
21				21
	stamps, as well as liberal p	ractices of control had to be	e abolished and replaced by	
23	the Schengen border code.	ractices of control had to be	a dominica una replacea by	23
24	•	tcomes of this process so	far? Three of the juridical	
	process should be highligh	-		
	a double shift. There was			
	a transnational regulation			
	transnational entity of the	_		
29	and unclear. This up-scali	ng of sovereignty that car	ne along with the internal	29
30	market has turned Europea	in integration into a territor	rial project; its "substantive	30
31	content" (Cox 2002: 11)	being driven by geo-ecor	nomic interests (Heeg and	31
32	Ossenbrügge 2002). Tolica	and his mother were literal	ly standing on both sides of	32
33	the emerging territorial pro	oject of the EU: the side of	the enlarged single market	33
	and the outside. Beyond the			
35	as the border was relocated	d several times, thus includ	ling new territories into the	35
36	Area of Freedom, Justice,	and Security and producing	new neighboring countries	36
37	and new borderlands.			37
38		of developing a commor		
39	ongoing securitization (He	uysmans 2000, Belina and	Miggelbrink 2013). Apap	39
	et al. (2001: 1) describe its			
41	fear of uncontrolled imm	-		
41		igration from beyond EU		

9781472424549.indb 146 2/3/2014 12:27:57 PM

42 though the European border regime has been characterized as an excluding, at 42 43 best highly selective instrument (Van Houtum/Pijpers 2007: 299) and a "security 43 44 perimeter strategy" (Brunet-Jailly 2006), the relation to its outside is more 44

3

4

5 6

7

8

1 complex. On the one hand, discourses of securitization in the name of securing 2 freedom, security, and justice indeed have strongly imbued border policies. On 3 the other hand, building efficient contacts including sustainable cross-border 4 relations to neighboring states has also been highly valued (see Balcsok, Dancs 5 and Koncz 2005, Dimitrovova 2008, Dubowski 2012). Browning and Joenniemi 6 (2008: 531) identify this contradictory relation as the "integration-security 7 dilemma": security interests hampering closer cooperation and cooperation 8 threatening security.

Third, as a consequence of this dilemma, the permeability of the border for 9 9 10 (ordinary) people has become more and more subject to management and planning. 11 Which kind of contacts is desired and should therefore be developed by which 11 12 kind of instrument? How can the exclusion of undesired travelers be guaranteed? 12 13 To whom should visa facilitation be granted? Which kind of relations should 13 14 be institutionalized? These questions are not only relevant with regard to the 14 15 formation of border regulation but part and parcel of the transforming nature of the 15 16 EU as a geopolitical actor. As such, the EU not only aims at carefully establishing 16 17 relations to neighboring states but strives after an "increasingly important role 17 18 in governing its immediate 'Neighborhood'" (Białasiewicz et al. 2009: 79) to 18 19 protect the common internal sphere from external "'hard' threats" (ibid.). To 19 20 ensure a common welfare. Moreover, in this "last round of enlargement," as 20 21 Browning and Joenniemi (2008: 630) put it, "the EU has been compelled to coin 21 22 and increasingly explicit geopolitical doctrine to deal with the challenges posed 22 23 by its new neighbors." Since 2003 this striving for balance was bundled in the 23 24 European Neighborhood Policy (ENP) for which a so-called Communication from 24 25 the EU Commission to the European Council and the European Parliament "Wider 25 26 Europe—Neighbourhood: A New Framework for Relations with our Eastern 26 27 and Southern Neighbours" (COM 2003: 104) is central. By this, the EU aims 27 28 to govern the social multitude outside its own territory and beyond its border. 28 29 This was addressed as extraterritorial or external governance (see, for example, 29 30 Lavenex 2006, Rijpma and Cremona 2007, Lavenex and Schimmelfennig 2009). 30 31 Though the ENP was blamed for its failure to transcend the security-integration 31 32 dilemma, its "friendly Monroe doctrine" (Emerson 2002) is still the leading 32 33 programmatic to organize neighborly relations. 33

To sum up this part, the history of the European border regime can be 34 35 understood as a process of homogenizing, up-scaling, and securitizing 35 36 surveillance and control that leads to contradictions concerning the possibility 36 37 of cross-border relations. In order to transcend the dilemma, the European 37 38 Neighborhood Policy (ENP) sets the discursive framework to counterbalance 38 39 the shortcomings of securitization and to reorganize neighborly relations at 39 40 different scales. The main purpose of the ENP is to offer and finance programs 40 41 and projects in different fields (market access, economic integration, and 41 development, mobility of people, and a greater share of the EU financial support 42 3 in the neighboring countries). The ENP-Instrument explicitly aims at promoting 43 44 economic and social support in border areas, at ensuring secure borders, and at 44

9781472424549.indb 147 2/3/2014 12:27:57 PM

```
1 supporting people-to-people contacts. However, the ENP in turn has produced its
 2 own shortcomings as it follows, in the EU jargon, a "communitarized" (and thus
   centralized) agenda that unilaterally offers a partnership at a distance, without
 4 perspective to accession. In the following subsection, I analyze the effects of this
   process for the borderlands and how the EU reacted to these effects by initializing
   a local border traffic regime.
                                                                                       6
                                                                                       7
 7
 8 Incorporation of Borderlands and Local Border Traffic into
                                                                                       8
   the Dilemma of Security and Integration
                                                                                       9
 9
                                                                                      10
10
11
   The risk of breaking cross-border relations by a strict and securitized border 11
12 regime as well as the need to find a solution in accordance with security interests 12
13 was identified in Article 3 of the Schengen Convention, which stated that "(m) 13
14 ore detailed provisions, exceptions and arrangements for local border traffic ... 14
15 shall be adopted by the Executive Committee." Since then, the EU Commission 15
16 repeatedly underlined the "need to develop rules on local border traffic in order 16
17 to consolidate the Community legal framework" on external borders (Regulation 17
18 (EC) 1931/2006: L405/2). Consequently, the legal framework in the making has 18
19 subjected local border traffic to the interest of European border policies and, 19
20 therefore, has appropriated the legal instrument of local border traffic. However, 20
21 as Table 7.1 shows, there was a time offset between the common external border 21
22 that was mainly developed during the 1990s and the effort to meet the need of 22
   facilitating local border traffic regime which started only about 2003.
24
       A first inventory on existing local border traffic provided an overview of former 24
25 bilateral agreements (SEC(2002)947, Annex I and II). All the arrangements listed 25
26 in the document somehow facilitated border crossing for people in the borderlands: 26
   either by indicating special border crossing points or by issuing certain documents 27
28 (for example, special border permits) or by other kinds of privileged treatment. 28
   The EU Commission regarded the mosaic of bilateral agreements as a potential 29
30 threat to security:
                                                                                      30
31
                                                                                      31
32
         Although some bilateral agreements regulating the issue do exist, there is the
                                                                                      32
33
         need to have a uniform, horizontal and coherent approach, as well as to envisage
                                                                                      33
34
                                                                                      34
        rules covering different kinds of situations. These would include the need to
35
        establish arrangements to cover the situation of visa-obligated third countries.
                                                                                      35
36
         This will be of immediate relevance to the future Member States who will
                                                                                      36
37
        not only need clear guidance as regards rules on local border traffic with their
                                                                                      37
38
        neighbouring countries, but also need to be closely involved in drawing up such
                                                                                      38
39
        rules. (SEC(2002)947: 15)
                                                                                      39
40
                                                                                      40
41
                                                                                      41
42
                                                                                      42
43
          The Convention is published as part of the Schengen Acquis in the Official Journal 43
                                                                                      44
44 of the European Communities on September 22, 2000.
```

9781472424549.indb 148 2/3/2014 12:27:57 PM

2

3

4 5

6

7

8

9

13 14

15

16

17

18

19

20

21

22

1 On the eve of the access of 10 states to the Union, eight of them—Estonia, Latvia, 2 Lithuania, Poland, Poland, Czech Republic, Slovakia, and Hungary—located in 3 Middle Eastern Europe, local cross-border movement became an urgent issue for 4 the European Commission. At that time, the Commission had to solve the problem 5 of cross-border movements resulting from the intense border traffic between states 6 ready to access to the Union and their eastern and southern neighboring states and 7 the economic discrepancy along the future border of the EU. This was challenging 8 insofar as, on the one hand, local solutions bore the risk of issuing valid travel 9 documents below Schengen standards which would allow holders to travel 10 throughout the common territory. This was not acceptable from the perspective 10 11 of the Commission. On the other hand, the Commission had to find solutions for 12 intergovernmental cooperation and for contact and cooperation on regional and 12 13 local scales, including trade and labor markets. 14

[The] issue assumes a particular importance in the perspective of enlargement, since cross-border movements between candidate countries as well as between candidate countries, on the one side, and their neighbours, on the other side, are very important in number. Efficient rules for 'local border traffic' will promote economic development of border regions and serve as an instrument to reduce gaps in economic standards. Moreover, transfrontier workers are often a needed element in the border regions of the Member States. (SEC(2002)947: 3)

15

16

17

18 19

20

21

22

23 A report on the development of a so called integrated border management that was 23 24 published almost simultaneously again underlined the necessity to harmonize local 24 25 border traffic, that is to "(i)dentify principles and adopt common measures on 'local 25 26 border traffic,' particularly with a view to enlargement. The Commission intended 26 27 an initiative aiming to better define the fundamental principles and procedures of 27 28 such a system and, if necessary, to prepare for agreements between the Community 28 29 and neighboring third countries" (COM(2002)233: 11). As a consequence, the 29 30 following communication set a discursive framing of future relations to the then 30 31 neighboring areas that also included a perspective for local border traffic regime. 31 32 It emphasizes the role of cross-border contacts and movements for "any regional 32 33 development policy" (COM(2003)104: 11). Therefore, "bona fide third-country 33 34 nationals living in the border areas that have legitimate and valid grounds for 34 35 regularly crossing the border and do not pose any security threat" should enjoy 35 36 facilitation (ibid.) that would both circumvent visa application as well as expedite 36 37 handling at the border.

37 38 This resulted in the 2006 Regulation 1931/2006 that provides the legal 38 39 framework for further bilateral agreements on local border traffic. Hereby, the 39 40 European Community finally put member states in the position to negotiate 40 41 new bilateral agreements with non-member states. Any existing agreement, like 41 42 between Slovenia and Croatia, had to be amended according to the standards 42 43 defined by Regulation (EC)1931/2006. Conditions that have to be met by people 43 44 who want to take part in local border traffic are: 1) They have to be a resident 44

9781472424549 indb 149 2/3/2014 12:27:58 PM 1 of a border area to be defined by the states in accordance with the regulation, 2) 1
2 they have to prove eligible grounds to cross the border on a regular basis, 3) they 2
3 must not be under Schengen Information System (SIS)<sup>4</sup> alerts or bans, and 4) they 3
4 must not be "any threat to the public policy, public security, or public health of 4
5 any Member State" (Peers 2011: 211). By this, the process of transforming local 5
6 border traffic into a "derogation from the general rules" (Dubowski 2012: 371) 6
7 was completed. As the LBT is subsequent to highly securitized migration control 7
8 interests, the exemption itself follows "standardized rules" (Peers, Guild and 8
9 Tomkins 2012: 206f) protecting it from unauthorized use. Figure 7.1 shows the 9
10 bilateral agreements signed so far.

11 The Community's efforts on developing a local border traffic regime have been 11 12 interpreted as a step towards overcoming "a 'paper curtain' of insurmountable 12 13 visa requirements" (O'Connell 2008: 119). This interpretation is in line with the 13 14 Commission's own description of the objectives related to a local facilitation of 14 15 the Schengen Border Code: "to ensure that the borders with its neighbours are 15 16 not a barrier to trade, social and cultural interchange or regional cooperation" 16 17 (Regulation (EC)1931/2006: L405/2). This was underlined by O'Connell 17 18 (2008: 120) who observed that "some member states are more inclined than 18 19 others to pursue the implementation of such a regime especially where access to 19 20 former territories, ethnic diasporas or seasonal labour may be at stake." Whereas 20 21 this comment understands the LBT regime as serving interests of interaction 21 22 between citizens of different states, Wesseling and Boniface emphasize the 22 organizational and long-term dimension. For them, "(v)isa facilitation and local 23 24 border-traffic agreements are short term responses to immediate challenges. They 24 25 are meant to alleviate the pressure on EU consulates and allow them to deliver 25 26 their services more efficiently" (2008: 139). Especially with regard to the building 26 of relations to neighboring countries and people, they judge LBT regimes as an 27 28 interim arrangement. Referring to EU diplomats, they assume that "those types of 28 agreement will lead to a decrease in the workload of consulates since they facilitate 29 30 the granting of multiple-entry visa. Yet considering the broader ENP framework, 30 those types of agreement do not constitute a long-standing solution for the future 31 32 of relations with the role ENP region" (ibid.). Sustainable relation would require a 32 complete waiving of visa that should be stay "the ultimate objective" (ibid.). 33 34 34

35

41

## 36 Appropriating the Border: Everyday Small-scale Trade in the Borderlands

35

36

41

37
38 In this subsection, I discuss some of the effects the changing border regime has 38
39 had on the lives of people in the borderlands of Poland and the Ukraine, Poland 39
40 and Belarus, as well as Romania and Ukraine. My focus is on small-scale trade 40

42 4 The Schengen Information System (SIS) is a data base listing people and pieces of 42 goods of interest; the common data base is fed by governmental databases thus mirroring 43 the states' different practices of data collection.

9781472424549.indb 150 2/3/2014 12:27:58 PM

1 which is, of course, only one way of appropriating a border, and, a very specific 1 2 one at that. The field study took place in 2008 and 2009 exactly in the time 2 3 gap described above: the external border had already shifted towards the east. 3 4 Though the EU Commission had adopted the 2006 Regulation which allowed 4 5 5 governments to negotiate facilitations for people in the borderlands, only a few 6 governments had started the process of implementing it. Though Hungary and 6 7 7 Slovakia signed bilateral agreements with the Ukrainian government in 2008, 8 negotiations between Poland and Ukraine as well as between Poland and Belarus 8 9 progressed only slowly. I assume that several reasons are relevant here rooting 9 10 in historical and political relations between Poland and Ukraine. Presumably, it 10 11 is also of relevance that Ukraine tried to include the metropolitan region of Lviv 12 into the privileged border area going far beyond the 50 km zone. The Belarusian 12 13 government that signed an agreement with Latvia in 2012 has been hesitant to the 13 14 EU Commission's offer of partnership based on ENP in general. 14 The Romanian and Ukrainian government could not yet start negotiations due 15 16 to the specific status of Romania. Romanian consulates are not allowed to issue the 16 17 Schengen visa as the Romanian border control system is not yet fully in line with 17 18 Schengen standards. Nevertheless, Ukrainians applying for a national Romanian 18 19 visa have to meet the same conditions as for a Schengen visa (in terms of the 19 20 application process, fees, and visiting the consulate in person). The interviews 20 21 were conducted during a period of discontinuity and interruption for small-scale 21 22 traders' economic practices and perception of the border. Before I go more into 22 23 detail, it is apposite to define small-scale trade. 23 Cross-border small-scale trade is not a clearly defined activity but mainly 24 24 25 understood as an arbitrage trade carried by people trading goods from one side of 25 26 the border to the other (Hapke 2001, Hohnen 2003, Holtom, 2004). The amount of 26 27 goods is often limited to what the term "suitcase trade," another term for it, would 27 28 suggest. The amount of capital traders have at their command is also limited. The 28 29 trade itself is widely regarded as risk taking because is comprises as least informal 29 30 if not illegal elements. The (in)formality of small-scale trade cannot be determined 30 31 absolutely because "(t)o what extent a certain economic cross border practice is 31 32 formal or informal depends on the degree of its correspondence with regulations of 32 33 cross border economic interactions" (Bruns, Miggelbrink, and Müller 2011: 667). 33 34 That means "trade" and "smuggling" highlight different aspects of a continuum of 34 35 activities: "Traditionally 'trade' is the legal and 'smuggling' is the illegal means of 35 36 moving items from one side of the border to the other" (Thuen 1999: 741). Often 36 37 there exists distinction between the licit and the illicit as "official rules, structures, 37 38 and discourses do posit a sharp distinction between law and crime" (Van Schendel 38 39 and Abraham 2005: 7). Nevertheless, this distinction should not be taken as a given 39 40 but, instead, be regarded as an outcome of "ongoing struggles over legitimacy" 40 41 (ibid.). In our fieldwork, we did not start with an a priori distinction but left it open 41 42 to the actors to characterize cross-border activities. 42

In our group discussions and interviews we talked to male and female traders. 43 44 At markets and at border crossing points we got the impression of a female 44

9781472424549.indb 151 2/3/2014 12:27:58 PM

predominance as traders and also observed many elderly (retired) people who were 2 involved in trading activities. Most of the people we met were part-time traders: 2 3 Either they traded goods only occasionally (for example, when an additional 4 income is needed) or on a regular basis in their free time. The female traders we 4 5 talked with in Brest (Belarus) were full-time traders; they bought produce on Polish markets and sold it at a market in Brest (Belarus) until the territorial shift of the Schengen border forced them to buy their goods in markets around Moscow. One of our main results is the variety of tactics and strategies small-scale traders 8 deployed to adjust to local and changing conditions (Müller and Miggelbrink, 10 in press). Most of the tactics were developed to overcome the obstacles of the 10 11 borders: techniques of hiding the goods, false declaration, bribing, and tacit 11 12 knowledge about the border personnel and their shifts. More sophisticated (and 12 13 strategic) ways of overcoming the border are letters of recommendation that 13 some people carry with them for a variety of situations. Another network-based 14 15 strategy is to divide a certain amount of goods (shoes, sweaters, and cell phones, 15 16 for example) into smaller, eligible amounts brought through customs clearance by 16 17 subcontractors. Tactics and strategies do not react to a border regime in general but 17 18 are based on local experiences, knowledge and contacts that allow successfully 18 dealing with "arbitrary contextual conditions surrounding the realization of the 19 20 border regime" (Bruns et al. 2013: 103). Other actors, however, have to adapt 20 21 themselves in their income securing activities to given structures and conditions. 21 22 They only have the freedom to exploit the characteristics and imponderables of the 22 23 border regime tactically, for example by choosing another crossing point or trying 23 24 to avoid certain customs shifts. In doing so, they can draw advantage for their 24 cross-border activities from favorable situations. However, many actors have to 25 26 adjust to indeterminate situations and can hardly influence the external conditions 26 at all. It was quite often mentioned by people that they feel delivered up into the 27 28 hands of an entity completely detached from their own sphere that would never 28 care about the "little man." 30 Although a "soft border" could make it easier for traders to gain an income 30 31 compared to those who are struggling to trade across a "hard border" (see Xheneti 31 32 et al. 2013), a "hard border" is not per se a hindrance to a successful trade. From 32 33 our fieldwork, there is empirical evidence that stability of conditions is most 33 important to the traders because it allows them to reliably calculate risk and gains. 34 35 It is not the "hardening of the eastern borders" (Xheneti et al. 2013: 319) in terms 35 of its securitization that per se has had an effect on economic activities but the time 36 and money consuming procedures coming along with. It simply requires a new 37 calculation: Is it (still) worth to invest for a visa and to take the risk at the borders? 38 39 A Ukrainian entrepreneur from Solotvina explained it as follows: 39 40 40 41 41 Basarab: There are lots of facts. In order to get to the next places from here in 42 Romania you need a visa, you need is an invitation, an invitation costs money. 42 43 The visa itself costs 55–105 Dollars. A simple visa—if you want it within a 43 44 44 week—costs 55 Dollars.

9781472424549.indb 152 2/3/2014 12:27:58 PM

1	Moderator: mmm	-
2		2
3	Basarab: fast-tracked, 105 Dollars. The invitation itself, about 20-30 Dollars.	3
4	Two trips to Černovcy, putting your name down on the waiting list, you have to	4
5	wait one-and-a-half months for your turn. So, you can see for yourself how you	5
6	can get to Europe.	6
7		7
8	When a visa is needed which is expensive and limited to one entry, there is literally	8
9	no basis for trading.	ć
10	Economic practices including informal economic activities "are situated in	10
11	specific and often dispersed geographies—economic, but also social, cultural,	11
12	and political. Thus economic practices are conceptualized as "a wide range of	12
13	mechanisms by which individuals and the social units of which they are a part create	13
14	livelihoods" (Smith and Stenning 2006: 192). As small-scale trade is extremely	14
15	sensitive to contextual conditions, traders talked a lot about the newly generated	15
16	exclusive spheres. The territorial distinction and categorization introduced by the	16
17	Schengen border regime is a major concern of the small traders we interviewed	17
18	along the current existing or emerging Schengen border. They describe it as a	18
19	new distinction that does not correspond to the "real" or "proper" spatial order,	19
20	which they define in terms of cultural and national/ethnical belonging. Anton, a	20
21	Ukrainian interviewee, explained: "Nevertheless for us [] that is, our Romanian	21
22	places and the places on the other side, and the towns are almost twin towns. In	22
23	principle we are one nationality, one nation, one culture" (from a group discussion	23
24	with small traders in Solotvina (Ukraine), July 28, 2008). One spatial order is	24
25	contrasted with a different, alternative spatial-territorial order, which is taken as	25
26	proof that the new order is inappropriate. From the point of view of this Ukrainian,	26
27	the false territorialization could be fixed by a bilateral agreement between the	27
28	Ukraine and Romania:	28
29		29
30	[] they invite us over. They visit us. In this respect of course we are happy	30
31	that the border was opened. But we also naturally wish—that a zone could be	31
32	created for us, like for Hungary and for the Poles, at least, at least that this fifty	32
33	kilometer zone would be introduced for us so the local population can travel	33
34	without a visa.	34
35		35
36	The true regional order of social life traders were talking about is, of course, not	36
37	only a place of identity and belonging but also a site of daily activities where	37
38	economic practices including informal cross-border economic activities could	38
39	take place.	39
40		40
41		41
42		42
43		43
44		44

9781472424549.indb 153 2/3/2014 12:27:58 PM

Discussion and Conclusion: A New Local Border Traffic Regime in the 1 Making? The Political Production of Borderlands According to Schengen 2 3 3 4 4 Small-scale trade is part of the social life in borderlands along the external border 5 of the EU. It has been an important though additional source of income for many 5 6 households and thus been regarded as a means to secure social peace. Therefore, it is not surprising that people actively involved in informal activities did not welcome the Schengen regime. The traders we talked with feel excluded from 9 the European Union and a majority of them would welcome a regional solution 10 of border control based on the EU Regulation of LBT to overcome the impasse of 10 11 the border. From the perspective of the EU Commission, the new border regime 11 12 does not essentially aim at denying access to the "area of freedom, security and 12 13 justice" (Consolidated Version of the Treaty of European Union (also "Treaty of 13 14 Amsterdam"), C 321 E/10, preamble). Instead, it aims at getting full control over 14 15 people from the outside, their movements and motives. The procedure of sorting 15 16 "flows of people" (Bigo 2005: 52) and filtering them according to anticipated 16 17 motives of movement is a reiterating management task of refining and adjusting 17 18 the filtering capacity of the border. From this perspective, the local border traffic 18 19 regime is a new round in the process of refining the border and making it smart 19 according to the objectives of EU policies. Though presented as facilitating 20 cross-border movements of people living in the borderlands, it has a far reaching 21 22 governmental dimension. 22 23 What does this mean for everyday practices in borderlands? The intended local 23 24 border traffic regime which has to be understood as part of an emerging smart 24 25 border system is clearly constructed as an "exemption from the general rules for 25 26 external border crossings" (COM(2011)47: 6), or, as it was described in the 2006 26 regulation, it "constitutes a derogation from the general rules governing the border 27 28 control of persons" (Regulation (EC)1931/2006: L405/2). It is an instrument of 28 29 border facilitation which is under control of the EU Commission—though it is 29 30 unclear if and how insufficient agreements can be acted on from a supranational 30 31 European entity (see, for example, Ziltener 2000). 32 The LBT regime sorts people and potential border crossings by classifying 32 33 them as desired or to be refused. Nevertheless, first of all that does not mean to 33 differentiate between individuals but to superimpose categories on them by which 34 35 certain travelers are privileged and certain traveling motives are stream-lined. 35 Although still a regime in the making, a new relation of power and space with 36 37 regard to borderlands is emerging: The regime is essentially a territorial means of 37 38 structuring (and probably intensifying) cross-border movements since the eligible 38 population is territorially defined as residents of demarcated administrative areas. 39 40 In terms of theorizing from a Foucauldian perspective, in a spatially defined 40 41 eligibility one can see the juridical mechanism of power at work. Certain territories 41 42 and their residential populations are included in bilateral agreements, others are 42 43 not. However, spatial eligibility is only a first criterion as people have to apply 43

9781472424549.indb 154 2/3/2014 12:27:59 PM

44 individually for LBT permit. In that way the LBT regime unfolds a structuring 44

1 capacity towards the individual based on a disciplinary mechanism of power. 1 2 Remarkably, it is not regarded as sufficient not to be under SIS alert or bans but 2 3 people have to disclose their motives for being granted with exemption. Taking 3 4 part in local border traffic does not depend (exclusively) on personal integrity 4 5 according to Schengen—meaning that the applicant is not listed on data bases 5 6 feeding the Schengen Information System—but also on one's motives that 6 7 7 have to be in line with the expectation of the issuing authority. First reports to 8 the Commission (COM(2009)383, COM(2011)47) stated that in several cases 8 9 permission was denied because of registered SIS alerts and bans. Although this is 9 10 still speculative, there are hints that having the wrong or insufficient motives could 10 11 provoke rejection: The 2011 report of the EU Commission states—without any 12 further comment or explanation—that Slovakia for example has refused issuing of 12 13 permits because "applicants did not give any well-founded economic reason for 13 14 frequent border crossing" in 169 cases (COM(2011)47: 4). Romania refused more 14 15 than 900 applicants "mainly because applicants did not give any well-founded 15 16 reason for frequent border crossings or were considered to present risks related to 16 17 irregular migration" (COM(2011)47: 4-5). These are clear hints that facilitation 17 18 is not granted to residents of the border region if they are not in conflict with the 18 19 law but only if they claim acceptable motives for crossing the border. In turn, it 19 20 can be assumed that people will find a way to bring their motives in line with what 20 21 is expected by the authorities. The disciplinary mechanism at work unfolds on the 21 22 individual who has to bring his or her cross-border movements in line with the 22 23 requirements: It is not simply everyone within the area of eligibility who enjoys 23 24 being visa-exempt since individuals could be excluded from facilitation if they do 24 25 not fit into a certain scheme of expectation (or simply do not sufficiently adjust to 25 26 it). It is a scheme that—depending on conditions and contexts—could turn out to 26 27 be transparent and fair but is also arbitrary and unfair. 27

28 Borderlands are zones of sovereignty and subversion. The snapshot from the 28 29 documentary shows something very banal: A mother and son shouting across the 29 30 waters who can hardly understand each other. There seems to be no chance for 30 31 closer (and calmer) personal interaction in their immediate reach. We do not know 31 32 whether Tolica's mother is involved in small-scale trade (though this is likely 32 33 given the spatial and temporal context the documentary captured); what we see 33 34 is a border cutting through their lives. We do not know whether the mother is 34 35 involved in illicit activities or if the family is used to subvert the border. What 35 36 we can observe is a hampered and disrupted interaction that is rooted in the 36 37 specific boundedness of the place that is the bordered land, or, the borderland. 37 38 In this chapter, I understand borderlands as a spatial form, which is, on the one 38 39 hand, defined by its proximity to a (state) border and, thus, of special concern with 39 40 regard to surveillance and control by state authorities, and, on the other hand, not 40 41 clearly defined in terms of its territorial extension but generated through a broad 41 42 variety of interests and practices related to the border. I have sought to analyze 42 43 how the shifted transnational border regime of the EU affected everyday cross-43 44 border practices and, moreover, how changes have imbued the way(s) people in the 44

9781472424549.indb 155 2/3/2014 12:27:59 PM

1	adjacent borderlands felt as the Other. My argument was based on the assumption	1
2	that border regimes, though never fully determining cross-border interaction, still	2
3	inheres a far reaching capacity to structure social relations.	3
4	From a perspective of the state—and from the perspective of the state-like	4
5	authorities of the EU—the borderland is a highly sensitive area as it is a crucial site	5
6	of maintaining state sovereignty. Not only is the border itself subject to particular	6
7	political and administrative concern but also the territory close to the border where	7
8		8
9	gaining control over movements that aims at balancing the contradiction between	9
10	securitization and cooperation. As such, it unfolds its own structural selectivity	10
11		
12	people will deal with these new juridical and disciplinary attempts to structure	
	their doings and sayings has to be proven by future empirical work.	13
14	and an age and any angle and to the providing of the providing and	14
15		15
	References	16
17		17
18	Sources from EC/EU Authorities	18
19		19
20	COM(2002)233 final. Commission of the European Communities. 2002.	
21	Communication from the Commission to the Council and the European	
22	Parliament towards integrated management of the external borders of	
23	the member states of the European Union. COM(2002)233. Brussels.	
24	[Online]. Available at: http://eur-lex.europa.eu/LexUriServ/LexUriServ.do?	
25		25
26	SEC(2002)947. Kommision der Europäischen Gemeinschaften. 2002. Arbeitsdokument	26
27	der Kommisionsdienststellen. Weiterentwicklung des Besitzstand im Bereich	
28	des "kleinen Grenzverkehrs." Brüssel. [Online]. Available at: http://edz.bib.	
29	uni-mannheim.de/www-edz/pdf/sek/2002/sek-2002–0947.pdf [accessed: July	
30		30
31	COM(2003)104 final. Commission of the European Communities. 2003.	31
32	Communication from the Commission to the Council and the European	
33	Parliament. "Wider Europe—Neighbourhood: A New Framework for	
34	Relations with our Eastern and Southern Neighbours." Brussels. [Online].	34
35	Available at: http://eur-lex.europa.eu/LexUriServ/LexUriServ.do?uri=COM:	
36	2003:0104:FIN:EN:PDF [accessed: July 22, 2013].	36
37	COM(2003)502 final. Proposal for a Council Regulation on the establishment	37
38	of a regime of local border traffic at the external land borders of the	38
39	Member States. 2003/0193 (CNS), 2003/0194 (CNS). Brussels. [Online].	39
40	Available at: http://www.unece.org/fileadmin/DAM/trans/main/tem/temdocs/	40
41	Proposal_4_council_regulation_regime_border.pdf [accessed: July 22, 2013].	41
42	COM(2009)383 final. Commission of the European Communities. 2009.	42
43	Report from the Commission to the European Parliament and the on the	
44	implementation and functioning of the local border traffic regime introduced	44

9781472424549.indb 156 2/3/2014 12:27:59 PM

1 by Regulation (EC) No. 1931/2006 of the European Parliament and of the 2 Council laying down rules on local border traffic at the external land borders of 2 3 the Member States. Brussels. [Online]. Available at: http://ec.europa.eu/anti 3 fraud/documents/euro-protection/directive conterfeiting en.pdf 4 4 July 22, 2013]. 5 5 6 COM(2011)47 final. European Commission. Communication from the European 6 Parliament and the Council. Second report on the implementation and functioning 7 7 8 of the local border traffic regime set up by Regulation No. 1931/2006. Brussels. 8 9 [Online]. Available at: http://eur-lex.europa.eu/LexUriServ/LexUriServ.do? 9 uri=COM:2011:0047:FIN:EN:PDF [accessed: July 22, 2013]. 10 10 11 COM(2011)461. Commission of the European Communities. 2011. Proposal 11 for a Regulation of the European Parliament and of the Council amending 12 12 Regulation(EC) No. 1931/2006 as regards the inclusion of the Kaliningrad 13 13 area and certain Polish administrative districts in the eligible border area. 14 COM(2011)461. Brussels. [Online]. Available at: http://ec.europa.eu/ 15 15 home-affairs/news/intro/docs/110729/1 EN ACT part1 v6.pdf 16 [accessed: 16 17 May 30, 2013]. 17 18 Commission of the European Communities. 2013. Proposal for a Regulation of 18 the European Parliament and of the Council establishing a Registered Traveller 19 19 Programme. 2013/0059 (COD). Brussels. [Online]. Available at: http:// 20 20 ec.europa.eu/dgs/home-affairs/doc centre/borders/docs/1 en act part1 v14. 21 21 pdf [accessed: May 30, 2013]. 22 22 23 Consolidated Version of the Treaty of European Union. European Union. 23 Consolidated Versions of the Treaty on European Union and of the Treaty 24 24 Establishing the European Community. Official Journal of the European 25 25 26 Union of 29 June 2006. [Online]. Available at: http://eur-lex.europa.eu/ 26 LexUriServ/LexUriServ.do?uri=OJ:C:1997:340:SOM:EN:HTML [accessed: 27 27 28 August 26, 2013]. 29 Council of the European Union. 1999. The Schengen Acquis as referred to in 29 Article 1(2) of Council Decision 1999/435/EC of 20 May 1999, Official 30 30 31 Journal of the European Communities. [Online]. Available at: http://eur-lex. 31 europa.eu/LexUriServ/LexUriServ.do?uri=OJ:L:2000:239:0001:0473:EN:P 32 32 33 DF [accessed: July 22, 2013]. 33 34 Council of the European Union. 2006. Council Regulation (EC) No. 1932/2006 34 of 21 December 2006 amending Regulation (EC) No. 539/2001 listing the third 35 35 36 countries whose nationals must be in possession of visas when crossing the 36 37 external borders and those whose nationals are exempt from that requirement. 37 38 [Online]. Available at: http://eur-lex.europa.eu/LexUriServ/LexUriServ.do?uri 38 =OJ:L:2006:405:0023:0034:EN:PDF [accessed: July 22, 2013]. 39 40 European Parliament and the Council. 2011. Regulation (EU) No. 1342/2011 of 40 41 the European Parliament and of the Council of 13 December 2011 amending 41 Regulation (EC) No. 1931/2006 as regards the inclusion of the Kaliningrad 42 42 43 oblast and certain Polish administrative districts in the eligible border area, 43 Official Journal of the European Union. [Online]. Available at: http://eur-lex. 44 44

9781472424549.indb 157 2/3/2014 12:27:59 PM

1	europa.eu/LexUriServ/LexUriServ.do?uri=OJ:L:2011:347:0041:0043:EN:P	1
2	DF [accessed: July 22, 2013].	2
3	European Parliament and the Council. 2006. Regulation (EC) No. 562/2006 of	3
4	the European Parliament and of the Council of 15 March 2006establishing	4
5	a Community Code on the rules governing the movement of persons across	5
6	borders (Schengen Borders Code). [Online]. Available at: http://eur-lex.	6
7	europa.eu/LexUriServ/LexUriServ.do?uri=OJ:L:2006:105:0001:0032:EN:P	7
8	DF [accessed: July 22, 2013].	8
9	European Union. 2006. Consolidated Versions of the Treaty on European Union	9
10	and of the Treaty establishing the European Community. Brussels. [Online].	10
11	Available at: http://eur-lex.europa.eu/LexUriServ/LexUriServ.do?uri=OJ:C:2	11
12	006:321E:0001:0331:EN:PDF [accessed: July 22, 2013].	12
13	European Union. 2010. Consolidated versions of the treaty on European Union	13
14	and the Treaty on the Functioning of the European Union (2010/C 83/01),	14
15	Official Journal of the European Union C 83/1, Official Journal of the European	15
16	Union C 81/1. [Online]. Available at: http://eur-lex.europa.eu/LexUriServ/	16
17	LexUriServ.do?uri=OJ:C:2010:083:FULL:EN:PDF [accessed: July 22, 2013].	17
18	Regulation (EC)1931/2006. European Parliament and the Council. 2006.	18
19	Regulation (EC) No. 1931/2006 of the European Parliament and of the	19
20	Council of 20 December 2006 laying down rules on local border traffic at the	20
21	external land borders of the Member States and amending the provisions of	21
22	the Schengen Convention. Regulation(EC) No. 1931/2006. Brussels. [Online].	22
23	Available at: http://eur-lex.europa.eu/LexUriServ/LexUriServ.do?uri=OJ:L:20	23
24	06:405:0001:0022:EN:PDF [accessed: May 30, 2013].	24
25		25
26	Further References	26
27		27
28	Altvater, E. and Mahnkopf, B. 2007. Konkurrenz für das Empire. Münster:	28
29	Westfälisches Dampfboot.	29
30	Apap, J., Carrera, S., and Kirişci, K. 2004. Turkey in the European Area of Freedom,	30
31	Security and Justice. CEPS-EU-Turkey Working Papers No. 3. [Online].	31
32	Available at: http://www.ceps.be/book/turkey-eu-area-freedom-security-and-	32
33	justice [accessed: August 26, 2013].	33
34	Balscok, I., Dancs, L., and Koncz, G. 2005. Bridge or Iron Curtain? Local	34
35	Hungarian and Ukrainian Perceptions of a New European Union Border.	35
36	Journal of Borderland Studies, 20(2), 47–66.	36
37	Balibar, E. 2009. Europe as Borderland. Environment and Planning D: Society	37
38	and Space, 27, 190–215.	38
39	Bekus-Goncharova, N. 2008. Living in Visa Territory. [Online]. Available	39
40	at: http://www.eurozine.com [accessed: November 30, 2009].	40
41	Belina, B. and Miggelbrink, J. 2013. Risk as a Technology of Power. FRONTEX	41
42	as an Example of the De-politicization of EU Migration Regimes. The Spatial	
43	Dimension of Risk: How Geography Shapes the Emergence of Riskscapes,	43
44	edited by D. Müller-Mahn. London/New York: Routledge, 124–36.	44

9781472424549.indb 158 2/3/2014 12:27:59 PM

1	Berg, E. and Ehin, P. 2006. What Kind of Border Regime is in the Making?	1
2	Towards a Differentiated and Uneven Border Strategy. Cooperation and	2
3	Conflict, 41(53), 53–71. [Online]. Available at: http://cac.sagepub.com/	3
4	content/41/1/53 [accessed: July 22, 2013].	4
	Białasiewicz, L., Dahlman, C., Apuzzo, G.M., Ciut, F., Jones, A., Rumford,	5
6	C., Wodak, R., Anderson, J., and Ingram, A. 2009. Interventions in the	6
7		7
8	Geography, 28, 79–89.	8
	Bigo, D. 2005. Frontier Controls in the European Union: Who is in Control?	9
10 11	Controlling Frontiers: Free Movement Into and Within Europe, edited by D. Bigo and E. Guild. Hants (GB), Burlington (USA), 49–99.	10 11
	Browning, Ch. and Joenniemi, P. 2008. Geostrategies of the European Neighbourhood	12
13	Policy. European Journal of International Relations, 14(519), 519–51.	13
14		14
15	July 22, 2013].	15
	Brunet-Jailly, E. 2006. Security and Border Security Policies: Perimeter or Smart	16
17	Border? A Comparison of the European Union and Canadian–American	17
18	Border Security Regimes. <i>Journal of Borderland Studies</i> , 21(1), 3–20.	18
	Bruns, B. 2010. Die soziale Organisation von Schmuggel am Rande der	19
20	Europäischen Union [Social Order of Smuggling at the Edge of the European	20
21	Union]. Wiesbaden: VS Verlag.	21
22	Bruns, B., Miggelbrink, J., and Müller, K. 2011. Smuggling and Small-scale	22
23	Trade as Part of Informal Economic Practices: Empirical Findings from the	23
24	<i>y</i> 82	24
25	Policy, 31(11/12), 664–80.	25
26	Bruns, B., Miggelbrink, J., Müller, K., Wust, A., and Zichner, H. 2013. Making	
27	a Living on the Edges of a Security Border: Everyday Tactics and Strategies	
28		
29	Analyses of Power Relationships, edited by P. Gilles, H. Koff, C. Maganda,	
30	and Ch. Schulz. Brussels, P.I.E. Land, 89–110.	30
	Buckel, S. and Wissel, J. 2009. Entgrenzung der europäischen Migrationskontrolle.	
32	<i>Demokratie in der Marktgesellschaft</i> , edited by H. Brunkhorst. Baden-Baden:	32
33		33
	Carrera, S., Hernandez, N., and Parkin, J. 2013. Local and Regional Authorities	
35 36	and the EU's External Borders: A Multi-level Governance Assessment of Schengen Governance and "Smart Borders." [Online]. Available at: http://cor.	
37	europa.eu/en/documentation/studies/Documents/LRAs and EU external	
38	borders/LRAs_and_EU_external_borders.pdf [accessed: July 22, 2013].	38
	Cox, K. 2002. <i>Political Geography</i> . Oxford: Oxford University Press.	39
	De Boer, K. 2010. Frontex: Der falsche Adressat für ein wichtiges Anliegen.	40
41	Kriminologisches Journal, 42(3).	41
	Donnan, H. and Wilson, T.M. 2003. Territoriality, Anthropology, and the Interstitial:	
43	Subversion and Support in European Borderlands. Focaal—European Journal	43
44		44

9781472424549.indb 159 2/3/2014 12:28:00 PM

1	Dubowski, T. 2012. Local Border Traffic—European Union and Member States'	1
2	Perspective (based on Polish experience). European Journal of European	2
3	Law, 14, 367–91.	3
4	Emerson, M. 2002. The Wider Europe as the European Union's Friendly Monroe	4
5	Doctrine. CEPS Policy Brief N. 27. [Online]. Available at: http://www.ceps.be	5
6	[accessed: July 10, 2013].	6
7	Foucault, M. 2007. Security, Territory, Population: Lectures at the Collège de	7
8	France, 1977–78. Basingstoke: Palgrave Macmillan.	8
9	Haase, A., Wust, A., Knappe, E., and Grimm, FD. 2004. Wandel in ostmittel-	9
10	europäischen Grenzregionen. Auswirkungen der zunehmenden Durchlässigkeit	10
11	der polnischen Ostgrenze auf Grenzregionen und Grenzbeziehungen. Leipzig:	11
12	Leibniz-Institut für Länderkunde.	12
13	Hapke, H. 2001. Petty Trader, Gender, and Development in a South Indian Fishery.	13
14	Economic Geography, 77(3), 225–49.	14
15	Harvey, D. 2007. The Kantian Roots of Foucault's Dilemmas: Space, Knowledge	15
16	and Power. Foucault and Geography, edited by J.W. Crampton and S. Elden.	16
17	Aldershot: Ashgate, 41–7.	17
18	Heeg, S. and Ossenbrügge, J. 2002. State Formation and Territoriality in the	18
19	European Union. <i>Geopolitics</i> , 7(3), 75–88.	19
20	Hohnen, P. 2003. A Market out of Place? Remarking Economic, Social, and Symbolic	20
21	Boundaries in Post-Communist Lithuania. Oxford: Oxford University Press.	21
22	Holtom, P. 2004. Shuttle Trade and New Border Regimes. [Online]. Available	
23	at: http://www.iiss.org/rrpfreepdfs.php?scID=60 [accessed: August 5, 2013].	23
24	Huysmans, J. 2000. The European Union and the Securitziation of Migration.	24
25	Journal of Common Market Studies, 38(5), 751–77.	25
26	Jileva, E. 2002. Visa and Free Movement of Labour: The Uneven Imposition	
27	of the EU Acquis on the Accession States. Journal of Ethnic and Migration	
28	Studies, 4, 683–700.	28
29	Jones, A. and Murphy, J.T. 2011. Theorizing Practice in Economic Geography:	
30	Foundations, Challenges, and Possibilities. Progress in Human Geography,	
31	35(3), 366–92.	31
32	Kaiser, R. and Nikiforova, E. 2006. Borderland Spaces of Identification and Dis/	
33	location: Multiscalar Narratives and Enactments of Seto Identity and Place in	
34	the Estonian–Russian Borderlands. <i>Ethnic and Racial Studies</i> , 29(5), 928–58.	
35	Kuus, M. 2007. Geopolitics Reframed: Security and Identity in Europe's Eastern	
36	Enlargement. New York: Palgrave Macmillan.	36
37	Lavenex, S. 2006. Shifting Up and Out: The Foreign Policy of European	
38	Immigration Control. West European Politics, 29(2), 329–350.	38
	Lavenex, S. and Schimmelfennig, F. 2009. EU Rules beyond EU Borders:	
40	Theorizing External Governance in European Politics. Journal of European	
41	Public Policy, 16(6), 791–812.	41
42		
43	Letters"—Informality and Cross-border Trade at the Rims of the Schengen	
44		44

9781472424549.indb 160 2/3/2014 12:28:00 PM

1	Area. The Informal Post-socialist Economy, edited by J. Morris and A. Polese.	1
2	London and New York: Routledge.	2
3	Müller, K. 2013. Vor den Toren der Europäischen Union. Handlungsorientierungen	3
4	ökonomischer Akteure an der östlichen EU-Außengrenze. [Outside the Gates	4
5	of the European Union. Action Orientation of Economic Actors at the Eastern	5
6	External Border of the EU]. Wiesbaden: Springer VS.	6
7	Newman, D. 2006. The Lines that Continue to Separate Us. Progress in Human	7
8	<i>Geography</i> , 30(2), 143–61.	8
9	Nikiforova, E. 2005. Narrating "Nationals" at the Margins: Seto and Cossack	9
10	Identity in Russian-Estonian Borderlands. Culture and Power at the Edges	10
11	of the State: National Support and Subversion in European Border Regions,	11
12	edited by Th. Wilson and H. Donnan. Münster: Lit, 191–228.	12
13	O'Connell, K. 2008. EU-visa Policy: Squaring the Circle of Neighbourhood	13
14	and JHA Objectives. Europe's Near Abroad: Promises and Prospects for the	14
15	EU's Neighbourhood Policy, edited by D. Mahncke and S. Gstöhl. Brussels:	15
16	P.I.E. Peter Lang, 115–34.	16
17	Paasi, A. 1998. Boundaries as Social Processes: Territoriality in the World of	17
18	Flows. Geopolitics, 3(1), 69–88.	18
	Painter, J. 2010. Rethinking Territory. Antipode, 42(5), 1090–118.	19
20	Papagianni, G. 2006. Institutional and Policy Dynamics of EU Migration Law.	20
21	Leiden: Martinus Nijhoff Publishers.	21
	Peers, S. 2011. EU Justice and Home Affairs Law. 3rd Ed. Oxford: Oxford	
23	University Press.	23
	Polese, A. 2012. Who has the Right to Forbid and Who to Trade? Making Sense of	
25	Illegality on the Polish–Ukrainian Border. Subverting Borders. Doing Research	
26	on Smuggling and Small-scale Trade, edited by B. Bruns, J. Miggelbrink	
27	(Hrsg.), and S. Wiesbaden, 21–38.	27
	Rijpma, J.J. and Cremona, M. 2007. The Extra-territorialisation of EU Migration	
29	Policies and the Rule of Law. EUI Working Paper LAW, No. 2007/01. Available	
30		
31	February 15, 2010].	31
	Round, J., Williams, C.C., and Rodgers, P. 2008. Everyday Tactics and Spaces of	
33	Power: the Role of Informal Economies in Post-soviet Ukraine. <i>Social and</i>	
34	8 1 77 (77	34
		35
36	American Geographers, 73, 55–74.	36
	Smith, A. and Stenning, A. 2006. Beyond Household Economies: Articulations	37
38	1	38 39
39	Geography, 30(2), 190–213.  Toylor, P. L. 1982, A Motoriolist Framework for Political Geography, Transaction	40
	Taylor, P.J. 1982. A Materialist Framework for Political Geography. <i>Transaction</i>	41
41	of the Institute of British Geographers, 7(1), 15–34. Thuen, T. 1999. The Significance of Borders in the East European Transition.	41
		43
43 44	International Journal of Urban and Regional Research, 23(4), 738–50.	43
44		44

9781472424549.indb 161 2/3/2014 12:28:00 PM

1 2	Van der Velde, M. and Van Naerssen, T. 2001. People, Borders, Trajectories: an Approach to Cross-border Mobility and Immobility In and To the European	1 2
3	Union. Area, 43(2), 218–24.	3
4	Van Houtum, H. and Pijpers, R. 2007. The European Union as Gated Community: the	4
5	Two-faced Border and Immigration Regime of the EU. <i>Antipode</i> , 37, 291–309.	5
6	Van Houtum, H. and Van Naerssen, T. 2002. Bordering, Ordering and Othering.	6
7	Tijdschrift voor Economische en Sociale Geografie, 93(2), 2002, 125–36.	7
8	Van Schendel, W. and Abraham, I. 2005. Illicit Flows and Criminal Things:	8
9	States, Borders, and the Other Side of Globalization. Bloomington: Indiana	9
10	University Press.	10
11	Vaughan-Williams, N. 2008. Borderwork Beyond Inside/Outside? FRONTEX,	11
12	the Citizen-detective and the War on Terror. <i>Space and Polity</i> , 12(1), 63–79.	12
13	Wagner, M. 2010. Die moralische Ökonomie des Schmuggels. Alltag im	
14	Grenzland: Schmuggel als ökonomische Strategie im Osten Europas, edited	14
15	by M. Wagner and W. Łukowski. Wiesbaden: VS Verlag, 73–89.	15
16	Walters, W. 2002. Mapping Schengenland: Denaturalizing the Border. <i>Environment</i>	
17	and Planning D: Society and Space, 20(5), 561–80.	17
18	Wesseling, M. and Boniface, J. 2011. New Trends in European Consular Services:	
19	Visa Policy in the EU Neighbourhood. Consular Affairs and Diplomacy, edited	
20	by J. Melissen and A.M. Fernández. Leiden: Martnius Nijhoff Publishers.	20
21	Wust, A. and Zichner, H. 2010. "Here is the Wall!"—Is it? Transborder Practices	
22	of Small-scale Economic Actors at the Ukrainian–Romanian Border. Revue	
23	d'études comparatives Est-Ouest, 41(4), 171–93.	23
24	Xheneti, M., Smallbone, D., and Welter, F. 2012. EU Enlargement Effects on	
25	Cross-border Informal Entrepreneurial Activities. European and Regional	
26	Studies, 20(3). 318–28.	26
27 28	Ziltener, P. 2000. Die Veränderung von Staatlichkeit in Europa—regulations	
29	und staatstheoretische Überlegungen. <i>Die Konfiguration Europas</i> , edited by HJ. Bieling and J. Steinhilber. Münster: Westfälisches Dampfboot, 73–101.	29
30	113. Diening and 3. Stemmioer, Munister. Westransenes Damprooot, 73–101.	30
31		31
32		32
33		33
34		34
35		35
36	<b>V</b>	36
37		37
38		38
39		39
40		40
41		41
42		42
43		43
44		44

9781472424549.indb 162 2/3/2014 12:28:00 PM

## **SECTION III** Border Work by Non-State Actors Away from the Border

9781472424549.indb 163 2/3/2014 12:28:00 PM



9781472424549.indb 164 2/3/2014 12:28:01 PM

1	Chapter 8	1
2	$\mathcal{O}_{-}$ and $\mathcal{O}_{-}$ and $\mathcal{O}_{-}$ and $\mathcal{O}_{-}$ are all the $\mathcal{O}_{-}$ are sufficient to $\mathcal{O}_{-}$ and $\mathcal{O}_{-}$	3
4 5	afilantita Manlana in Niamia?	5
6 7	Ethera Dalinianaly Compacted City of Lag	7
8 9	Yakubu Joseph and Rainer Rothfuss	9
10 11		10
12 13		12 13
4	Introduction	14
17 18 19 20 21 22 23 24 25 26 27 28 29 30	Borders have remained an integral part of human political and social life in stark defiance of the predictions at the dawn of the twentieth century that globalization would bring about the emergence of a borderless and deterritorialized world. Borders have not only retained their relevance in our world today, but are adapting to its evolving spatiotemporal conditions. Conventionally, borders delineated the spatial extent of state sovereignty and served mainly as static spatial device for "cordoning" a political territory against potential external threats. However, interdisciplinary border research has witnessed a paradigm shift from such state-centric national security focus to a decentralized society's (human) security concern. Here the state and the population are all active players and shapers of borders. The concept of borders as fixed demarcating lines that are space and time oriented, is now being replaced with one in which borders are defined in terms of bordering, an emphasis on the symbolic and social practices of spatial differentiation aimed at controlling movement of people both into and within a securitized space (Houtum and Naerssen 2002).	17 18 19 20 21 22 23 24 25 26 27 28 29 30
33 34 35	This shift to a more fluid and mobility focused border has increased all over the world in the wake of the September 11 terrorist attacks in the United States. Bordering is now rather employed as a mechanism for isolating and preventing a security risk personified by the Other, seen as a mobile threat that needs to be kept at bay within and without a securitized space. A growing interest in this	32 33 34 35
37	· · · · · · · · · · · · · · · · · · ·	
39 10 11 12 13	Specifically, the study explores how bordering, as a socio-spatial process, has been employed as a neighborhood security strategy in the ethno-religiously segregated city of Jos in Nigeria. The implications of the symbolic and constructive nature of spatial differentiation of "we" and the "Other" including the production and reproduction of an "enemy picture" through a bottom-up agency are significant. For the segregated residents of Jos, Debrix and Barder's (2009) assertion that there is nothing to fear but fear is instructive in understanding the basis and impact of	39 40 41 42 43

9781472424549.indb 165 2/3/2014 12:28:01 PM

36

1 this bordering (othering) strategy. In this chapter, we attempt to show how the fear 2 of repeated violence and consistent failure of the state to deliver on its promise to guarantee the security of life and property of its citizens has led the Muslim 4 and Christian communities in Jos to engage in mutual profiling and bordering 5 practices based on socio-spatial differentiation of identities. Two key points are 6 salient here. First, ordinary citizens do not leave their fate in the hands of the state 7 when faced with the threat of inter-group violence and/or terrorism, but try to 8 create barriers to keep the "bad guys" out. The second aspect of the argument of 9 this chapter is that borders that separate the conflicting communities in Jos are not 9 10 only physical but also discursive. Through border narratives and symbolization 10 11 the two communities have been able to demarcate themselves into compartments 11 12 of "us" and "them" as a way of minimizing the risk of attacks. Consequently, in 12 13 the context of conflict, bordering acts as an enhancer of stereotypes and damaging 13 xenophobia, which sustains mutual distrust and hinders the prospect of peace. 14 15 15

16 17 The Background of Ethno-religious Conflict in Jos 16 17 18

Jos is the capital of Plateau State, located in central Nigeria at the intersection of the 19 19 country's largely Christian south and the predominantly Muslim north. As its name 20 suggests, Plateau State sits on a plateau—with undulating hills and spectacular 21 22 landscape—giving it a favorable climate with relatively low temperatures 22 throughout the year compared to the rest of the country due to its high altitude. The 23 24 state used to be known as a "Home of Peace and Tourism" due to its attraction to 24 25 local and foreign tourists and its peacefulness. It has also been widely described as a 25 26 microcosm of Nigeria because it is a melting pot of ethnic and religious diversities, 26 27 though Christians are the overwhelming majority (Egwu 2004, Ambe-Uva 2010, 27 28 Higazi 2011). A large number of traditional religious worshippers abound all over 28 29 the state. Many historical factors that contributed to the cosmopolitan nature of Jos 29 30 have been identified in numerous studies (Egwu 2004, Falola and Heaton 2008, 30 31 Abdulkadir, 2011, Abbas 2012). These include the location of Jos as a trading 31 32 transit route for several centuries, its role as a safe haven for those fleeing from the 32 33 Usman dan Fodio led Fulani jihad from 1804 to 1808, and as a site for the influx 33 34 of mining workers in the early parts of the twentieth century. Plateau State was an 34 35 important mining site for the British colonial government.

By and large, the residents of Jos co-existed peacefully until the last part of the 36 37 twentieth century (Ambe-Uva 2010: 42). Contestations of the ownership of Jos 37 38 between two groups—the Berom, Anarguta, and the Afizere on one hand and the 38 39 Hausa/Fulani on the other—was reinforced by the decision of the military junta of 39 40 General Ibrahim Babangida to create and delineate Jos North Local Government 40 41 in 1991, which was perceived by the former as a deliberate attempt to dispossess 41 42 them of their land and give the latter, who are heavily concentrated in the area, 42 43 a political advantage (Ostien 2009). Since then isolated clashes have occurred 43 44 between the two groups around the question of who will serve as the Chairman of 44

9781472424549 indb 166 2/3/2014 12:28:01 PM 1 the Local Government. However, on September 7, 2001 there was a conflagration

1

2

3 4

5

6

7

8

9

16

17

18

19

20

2 of violence in the city triggered by contestations over the appointment of a poverty 3 eradication coordinator (Ostien 2009, Krause 2011). This confrontation between 4 those referred to as indigenous ethnic groups (the Berom, Anarguta, and Afizere) 5 and those referred to as settlers (Hausa/Fulani) snowballed into a religious conflict 6 because the former are predominantly Christians and the latter are predominantly 7 Muslims (Krause 2011, Higazi 2011). As a consequence, the conflict polarized the 8 population and pitted the groups against each other along the indigene/settler and 9 Christian/Muslim divides. Sadly, since 2001 the state lost its reputation as a Home 10 of Peace and Tourism. Jos became the scene of pernicious cycles of violence 11 that claimed thousands of lives (Krause 2011). Despite numerous peacebuilding 12 initiatives, today the city is a shadow of its past image as a model of integration 13 and remains highly polarized and segregated ethno-religiously. The word "border" 14 has become part of the lexicon of daily life in Jos, not as a reference to Plateau 14 15 State's or Nigerian boundary, but to the arbitrary and imagery lines of spatial 16 differentiation between the conflicting parties. 17

18 19 Theoretical and Conceptual Framework

20

22 inspired among its many enthusiasts the anticipation that the world was moving 22 23 toward becoming a borderless and deterritorialized place (Newman 2008: 133). 23 24 This utopian borderless and deterritorialized world was meant to represent the 24 25 triumph of peace over conflict, inclusion over exclusion, and unity over division. 25 26 The scenario presupposed that the co-dependence and interconnectedness of 26 27 human societies will overcome the need for fences and demarcation in the world. 27 28 Contrary to this, as Newman (2006: 143) asserted: "We live in a world of lines and 28 29 compartments. We may not necessarily see the lines, but they order our daily life 29 30 practices, strengthening our belonging to, and identity with, places and groups, 30 31 while—at one and the same time—perpetuating and reperpetuating notions of 31 32 difference and othering." While some borders might have disappeared, or are 32 33 disappearing, many new ones are being established (Newman 2008). In general, 33 34 instead of being phased out, borders remain pervasive in today's world. Jones 34 35 (2012) notes that even countries considered as consolidated democracies have 35

21 At the end of the Cold War, and with the fall of the Berlin Wall, globalization 21

36 built physical barriers and the creation of securitized spaces in recent years. In a 36 37 nutshell, ours has become "A Barricaded World" (Blij 2009: 28). 38 As reality starkly contradicts the notion of a borderless and deterritorialized 38 39 world, the study of borders and boundaries has continued to flourish 39 40 among human geographers and scholars from across many disciplines 40 41 (Newman 2006, Newman 2008 and Moraczewska 2010). Since 9/11 there has 41 42 been an unprecedented increase of interest in borders (Popescu 2012). This also 42 43 means that there is a growing repository of theories and perspectives on the subject. 43 44 Much has been written about borders and their spatial and social implications 44

9781472424549 indb 167 2/3/2014 12:28:01 PM

for international relations (Moraczewska 2010), state, and society (Blij 2009); 2 international peace and security (Jones 2012); borderlands (Zartman 2010); and politics of identity (Newman 2008) among many other aspects. The traditional preoccupation of political geography with borders and boundaries had focused 5 largely on the demarcation of the spatial extent of the state, that is, the delineation of the geographical area within which the state exercises sovereignty 7 (Newman 2008: 124). Although this traditional interest still permeates the study of 8 borders and boundaries, contemporary studies are focusing more on the dynamics of borders and the changing patterns in which people and groups relate "within a 10 variety of social and spatial compartments" (Newman 2008: 128). Newman further 10 observes a new wave of interest in the study of borders, which focuses on the 11 12 discursive and symbolic dimensions. This chapter falls within this discursive and 12 symbolic realm of political geographers' interest in borders. Looking at borders 13 14 beyond being mere physical barriers and demarcations of securitized spaces, we 14 15 examine how border narratives and the symbolization of borders mediate in the 15 16 construction of identity and sustain the ethno-religious conflict divide in Jos. In 16 17 their article, "Bordering, Ordering and Othering," van Houtum and Naerssen 17 18 (2002: 125) underscore the growing academic interest in the study of "practices 18 19 of ordering and the discursive differentiation between us and them, seen through 19 the lens of spatial bordering," since the 9/11 terrorist attacks in the United States. 20 20 21 In order to explain the practices of discursive construction of identity with 21 22 its corollary "us" versus "them" dichotomy that have become the order of the 22 day in Jos, we would first attempt to establish the philosophical and theoretical 23 underpinnings of the nexus between bordering and security and how it relates to 24 25 this context. We begin by providing a theoretical foundation for understanding the 25 involvement of non-state actors in security maintenance. This allows the reader to 26 appreciate the conditions that have prompted ordinary residents in Jos to engage 27 28 in profiling the "other" and social-spatially demarcating their neighborhoods by 28 means of border narratives and discursive construction of identities. 30 In his famous classical work, Leviathan, Thomas Hobbes (1588-1679) 30 31 canvassed for a social contract in which a potential Bellum omnium contra 31 32 omnes, i.e. "war of all against all," may be prevented through the exercise of 32 force by a central authority. The Hobbesian model dreads the "state of nature," 33 characterized by civil disorder, and demands citizens to yield their propensities 34 35 for violence to a sovereign, the state, who should monopolize the use of force in 35 order to prevent the society from drifting towards anarchy. The Hobbesian model 36 found some resonance with the conceptualization of the "state of exception" by 37 the German philosopher, political theorist, jurist, and law professor, Carl Schmitt 38 (1888–1985). Schmitt equated sovereignty with the degree to which the state 39 40 mobilizes a condition of exception. Thus, for him, "the legal and constitutional 40 order of the modern state must have the capacity to cast itself out through an act 41 42 or decision of the executive, but also potentially through the actions of policing 42 43 or soldiering agents, during a period necessary to defeat a deadly enemy" (Debrix 43 44 and Barder 2009: 399). As Debrix and Barber further noted, the takeaway here 44

9781472424549.indb 168 2/3/2014 12:28:02 PM

44

1 from the Hobbesian "mechanism of ensuring control over fear/danger" and the 1 2 Schmittian "condition of sovereign exception" have elevated fear into the political 2 3 realm and defined security over a territorialized space in terms of how the source 3 4 of fear or danger is controlled. 4 5 Borders have become means by which the state territorializes fear and 6 securitizes spaces. In the wake of 9/11, we have seen states increasingly employ the 6 7 mechanisms of centralization of fear (Debrix and Barder 2009) through stronger 7 8 securitization of borders (Moraczewska 2010, Popescu 2012). In tandem with 8 9 this securitization of borders, the very paradigm of security has changed. Popescu 9 10 (2012) identified the salient features of this change—a shift from national security 11 primarily concerned with the defense of territorial sovereignty to an understanding 12 of security as more connected with daily life. Consequently, the binary distinction 12 13 between national security and personal security is altered—the former is no longer 13 14 viewed as merely external concern, to be handled by the military, and the latter 14 15 not just a domestic concern to be taken care of by the police. Thus, instead of a 15 16 preoccupation with how to guard against external threats to state territory, securing 16 17 everyday life has become part of the norm (Dillon 2007 cited in Popescu 2009). 17 18 As a result, the border has become operationalized as a mechanism for the 18 19 management of risks to everyday life through its presumed selective permeability, 19 20 having the ability to prevent incursion by threats (or unwanted strangers) into 20 21 securitized spaces (see Bosworth 2008). This development has been the subject 21 22 of numerous studies on security sector reforms around the world in numerous 22 23 fields, including political geography, peace and security studies, legal studies, 23 24 and international relations. The privatization of security and border control has 24 25 increased significantly since 9/11. Private contractors have exploited the growing 25 26 opportunities offered by the increased securitization of borders including the 26 27 application of surveillance devices such as biometric technologies (see Schreier 27 28 and Caparini 2005, Popescu 2009). The implication of the paradigm shift in the conception of security highlighted 29 29 30 above is that risks are defined as "existential threats to the identity of a social 30 31 group" and that of the security of everyday life of the individual, and a lot of 31 32 "people feel they experience these threats without the mediation of the state" 32 33 (Popescu 2012: 92). While classical approaches to national security, which are 33 34 often obsessed with territorial sovereignty, operate on the basis of the centralization 34 35 of fear, the new realities of society's security have made fear dispersed and 35 36 decentralized among populations. Consequently, 36 37 37 38 [...] borders have emerged as society's security guarantors and have uncritically 38 39 become part of everyday life. 39 40 40 41 41 However, borders are more than risk management sites. They are security 42 constitutive as well. Border-making discourses play active parts in the production 42

9781472424549.indb 169 2/3/2014 12:28:02 PM

of societal and human security risks, for it is at the crossing of a border that

someone or something can become a security risk. Othering continues to take

43

44

2

3

4

5

6

7

8

9

19

20

21

22

23

1

2

3

4

5

6

7

8

9

19

20

21

22

23

24

25

centre stage in these discourses, with the caveat that the Other has shifted from the neighboring nation to mobile phenomena. Put differently, the blurring of the inside/outside territorial distinction characteristic of modern states has not led to the disappearance of this border-based power practice. Borders continue to provide the basis for inside/outside differentiation with regard to group membership. What has changed is the type of territorial logic involved in Othering, which has moved now beyond fixity to include flexibility and multiplicity, that is, network membership. (Popescu 2012: 93)

10 The significance of the change highlighted by Popescu is that it underscores at 10 11 once the twin processes of bordering and othering. As a potential threat is defined 11 12 in terms of a mobile risk that seeks to invade a securitized space, discursive 12 13 bordering lends itself to the strategy of spatial differentiation of insiders (us) and 13 14 outsiders (them). These dynamics render themselves more intelligible when 14 15 bordering processes are interrogated rather than the fixed lines of separation. 15 16 Van Houtum and Naerssen (2002: 126) have, more than a decade ago, made a 16 17 compelling observation in this regard:

17 compelling observation in this regard: 17

Bordering processes do not begin or stop at demarcation lines in space. Borders do not represent a fixed point in space or time, rather they symbolise a social practice of spatial differentiation. Semantically, the word 'borders' unjustly assumes that spaces are fixed in space and time, and should rather be understood in terms of bordering, as an ongoing strategic effort to make difference in space among the movements of people, money and products.

among the movements of people, money and products. 24

26 Therefore, insiders and outsiders are not only differentiated at the port of entry, 26 that is, at the point of crossing demarcating lines, but also often through the spatial 27 construction of identities within a securitized space. Within a given space an 28 individual or a group may be discursively catalogued as intruders and be treated 29 as potential security risks for a society. Spatial perceptions play a mediating role 30 in this process of othering. Glassner and Fahrer (2004) elaborate the concept of 31 32 spatial perception. They note that it is shaped by cultural conditioning, values, 32 attitudes, motivations, and goals. People develop cognitive maps of places which 33 are imagery, idealized, and stereotyped. On the basis of such mental maps, they 34 35 construct in-group and out-group identities. Social cognitive theories of stereotyping 35 36 offer insights into this human enigma and the social construction of reality in 36 37 relation to social and power relations in society (Augoustinos and Walker 1998). 37 38 Sociologists have attempted to expand the concept of social stereotype beyond the 38 39 experience of the individual to the level of social group. Susan Condor analyzed 39 40 the relationship between social stereotypes and social identities. According to her, 40 social stereotypes can be viewed as: Images formed of and formed by human 41 42 beings; cultural constructs; shared beliefs; communicative acts; and implicated in 42 43 social structure (Condor 1990). Due to these characteristics, stereotypes are able to 43 44 serve the purpose of bordering and othering. The stereotypes built about a people 44

9781472424549.indb 170 2/3/2014 12:28:02 PM

3

42

1 are represented by symbols and narratives for ease of differentiating in-group and 2 out-group members, making it possible to entrench fear as well as inclusion and 3 exclusion over a space.

4 In his lecture series. Society Must Be Defended, Michel Foucault advanced the 4 5 5 concept of biopolitics. He drew a contrast between the biopolitics of fear in the 6 modern state and the classical concept of the politics of sovereign exceptionality. 6 7 7 While the politics of sovereign exceptionality is concerned with the fear and 8 exercise of power over a political territory, biopolitics of fear, on the other hand, 8 9 has shifted the focus from the political territory to the population. By means of 10 governmentalized techniques and procedures concerned with the regulation of a 10 11 population, fear is redistributed by means of a biopolitical arrangement (Debrix 11 12 and Barder 2009). Central to the relationship between biopolitics and security 12 13 is the fraught notion of biopower, a power that focuses on the population and 13 14 its main preoccupation is to ensure proper governance of life in society. The 14 15 applications of power across society have thus become increasingly a matter of 15 16 dealing with differences in a population and not mere territories. To explain the 16 17 relations of biopower to bordering we turn to Louise Amoore's work. According 17 18 to Amoore (2006: 338), "Subject to biopower, the crossing of a physical border 18 19 is only one crossing in a limitless series of journeys that traverse and inscribe the 19 20 boundaries of safe/dangerous, civil/uncivil, legitimate traveler/illegal migrant." 20 21 By virtue of biopower, the body thus has, in effect, become the carrier of border. 21 22 Amoore contends that states have the wherewithal to establish and maintain border 22 23 management security to extend the regulating of mobility into multiple aspects of 23 24 daily life through biometric profiling of multiple encoded borders—social, legal, 24 25 gendered, and racialized borders. This has become the growing trend since 9/11 26 and as a result of the global war on terror. 26

27 This chapter examines how ordinary citizens have exercised biopower in dealing 27 28 with insecurity, engendered by ethno-religious segregation. The apparent failure 28 29 of the state, either by omission, commission, or incapacity, to fulfill, what Schmitt 29 30 would call its sovereign prerogative by preventing pernicious cycles of ethno-30 31 religious violence, has given rise to social groups and individuals assuming the 31 32 responsibility of securing the borders of their segregated, confined neighborhoods. 32 33 With neither the legal right nor the wherewithal to enforce biometric checks on the 33 34 movement of people into their fear-defined enclaves, the communities use symbols 34 35 and discourses to construct their own identities as insiders and outsiders that are 35 36 seen as constituting a security risk to everyday life. Hence, constructed attributes 36 37 are assigned to the Other. Risk is, therefore, narrowly defined as a probability that 37 38 threats will be kept at bay by disallowing anyone whose appearance, behavior, or 38 39 mannerism invokes the attributized enemy image. As discussed in the following 39 40 section, the conflict in Jos has shown that the process of border formation, which 40 41 used to be top-down and at the territorial level of the state, is also exercisable by 41 42 bottom-up agency at the grassroots scale.

43 43 44 44

9781472424549 indb 171 2/3/2014 12:28:02 PM

1	The Making of a Segregated City	1
2		2
3	The city of Jos witnessed eruptions of large scale inter-communal violence	3
4	in 2001, 2002, 2008, and 2010, which started as a clash between "indigenes"	4
5	and "settlers" and metamorphosed into a protracted Muslim-Christian conflict	5
6	(Higazi 2011: 2). Also, between 2010 and 2013 there were a number of terrorist	6
7	bomb attacks targeting public spaces and churches by the Islamist militant group	7
	Boko Haram as well as guerilla style attacks on farming villages around the	
9	environs of Jos. The attacks by Boko Haram included the use of suicide bombers	9
10	and planting of Improvised Explosive Devices in Christian neighborhoods.	10
11	Generally, violence was geographically dispersed across the city and beyond. Some	11
	neighborhoods were not as severely affected as others. It also became clear that the	
13	possibility of escaping the carnage was a function of one's location. Many victims	13
14	of the early confrontations were vulnerable because they lived in neighborhoods	14
	where their group was a minority or got caught up in interface areas or common	
	places. This observation does not ignore the reality that many people were killed	
	or lost their homes and belongings even in areas they considered less vulnerable. A	
	lot of people travelling through the city had also been killed because Jos is a main	
19	transit hub that links the county's South and the North.	19
20	The first wave of segregation began in the aftermath of the 2001 crisis. There	
	are suggestions that many residents moved out of neighborhoods they felt were	
	unsafe to those they deemed safe (see Best and Rakodi 2011). With every episode	
	of violence the city became increasingly bifurcated along a Christian-Muslim	
	divide. Even though the conflict has ethnic and political dimensions, it appears	
	that religion was the most potent identity for mobilizing people and creating	
	the strongest sentiment. For example, the Pew Forum found that the majority	
	of Nigerians—91 percent of Muslims and 76 percent of Christians—consider	
	religion as the most important identity and more significant than their identity as	
	Africans, Nigerians, or members of an ethnic group (Few Forum on Religion and	
	Public Life 2006). As residents felt that the security forces were not able to prevent	
	the violence and keep them safe, communal security initiatives began to emerge.	
	Vigilante groups were sporadically established in different neighborhoods.	
	These vigilante groups, comprising predominantly of youths and supervised and	
	coordinated by elders, mounted makeshift roadblocks along the perimeters of and	
	all access roads to their neighborhoods. They searched cars and screened people	
	coming into the area.	36
37	License plates are one way these vigilantes patrol neighborhoods for people	
	they think do not belong. Because the plate carries the abbreviations of the	
	registering State and also a Local Government Council, it has become fashionable	
	for people to have plate numbers of their home states and Local Government Councils. Sometimes people prefer registration numbers of certain states or Local	
41	Councils. Sometimes people prefer registration numbers of certain states of Local	41
42	1 Land 1 24 - M - Pro- common 25 1 - 1 - 1 - 25 12 25 15 15 15 15 15 15 15 15 15 15 15 15 15	43
43	interview with a reason community reader, who was working with his computati	44
77	counterparts to monitor the vigilante group in Federal Low Cost area in Jos.	77

9781472424549.indb 172 2/3/2014 12:28:02 PM

2

3 4

5

6

7

8

9

13

38

39

40

41

1 Government Councils even though they may not reside in those places. As car 2 registration numbers become stereotyped as suggesting a person's ethnic origin, 3 Jos residents monitor the movement of cars within their neighborhoods by their 4 plate numbers. Having a plate number associated with the Other's state of origin 5 when there is tension in the city may affect one's movement across the segregated 6 city or even put someone at risk of being lynched by a mob.

7 The activities of these vigilante groups remained very controversial. They 8 may be mobilized as militia groups either for self-defense or for reprisal attacks 9 (Best and Kemedi 2005). Best and Kemedi's study provides great insights into 10 the role of vigilante groups and militias in the Jos conflict. Although the police 11 are making efforts to regulate the activities of vigilante groups<sup>2</sup> their spontaneous, 12 informal, and scattered nature makes it difficult to enforce code of conduct on 12 13 their operations.

14 The "borders" inadvertently established by the activities of the vigilante 14 15 groups and the relocation of people to places they consider as safe havens for their 15 16 religious communities determine the contours of the socio-spatial segregation 16 17 that has occurred in the city. As fear continuously becomes part of the security 17 18 architecture of the communities, the securing of the separating lines, usually road 18 19 networks, between the conflicting parties was seen as insufficient. To compound 19 20 this situation, the terror attacks against churches by the Islamist group Boko 20 21 Haram<sup>3</sup> added another thick layer of fear on the people's minds. Such attacks 21 22 against churches were usually followed by reprisals against Muslims by irate 22 23 Christian youths. Boko Haram has been engaged in an insurgency against the 23 24 Nigerian State, killing Christians, bombing churches, killing fellow Muslims, and 24 25 attacking security posts and schools in a bid to create an Islamic state in northern 25 26 Nigeria (Amnesty International 2013). Increasingly, fear and mutual suspicion 26 27 characterize the relationship between the Christian and Muslim communities. 27 28 The two communities resorted to new processes of bordering to prevent possible 28 29 infiltration of their space by the Other. Christians erected fences and gates, and 29 30 mounted barriers against potential suicide bombers who might want to crash 30 31 improvised explosive device loaded cars into churches to harm worshippers. 31 32 Parking lots were designated in places far from churches. Muslims also erected 32 33 barricades around their mosques especially during the Jummat prayers. Public 33 34 buildings and private businesses took measures to secure their building through 34 35 the use of security barriers and metal detectors. 35

Security discourses among residents began to shift the emphasis on borders 36 37 to asking people to be vigilant and report any suspicious movements to the 37 38

39

40

41

9781472424549 indb 173 2/3/2014 12:28:03 PM

Inauguration of a vigilante group in Jos, News Agency of Nigeria, March 8, 2013. Available at: http://ww.nanngronline.com/picture/inauguration-of-a-vigilante-group-in-jos [accessed: July 7, 2013].

<sup>42</sup> 42 The name Boko Haram means "Western education is an abomination" in Hausa 43 43 language. The group's real name is Jamā'a Ahl al-sunnah li-da'wa wa al-jihād (People 44 44 Committed to the Propagation of the Prophet's Teachings and Jihad).



27 Figure 8.1 A church and school compound in Jos surrounded by barriers to prevent bombers from getting close

29 Note: Photo by Yakubu Joseph, September 2012.

32 authorities or community leaders in their neighborhoods. This gave rise to some 32 33 sort of profiling and othering across the segregated neighborhoods. For example, 33 34 Nigeria's highest ranking security officer, the Chief of Defense Staff, Air Marshall 34 35 Oluseyin Petinrin, on a visit to the troubled city of Jos, called on the residents to be 35 36 vigilant and security-conscious.<sup>4</sup> A suspicion of any strange looking person may 36 37 cause panic and irrational reaction from the community. For example, a mentally 37 38 ill person was spotted in the Rantya area of the city and security agents were 38 39 called in to apprehend him because residents thought he was a disguised terrorist. 39 40 When his items were searched the security agents discovered that he was just a 40

Petinrin asks Jos residents to be vigilant, *Daily Trust*, December 14, 2011. Available 42 at: http://www.dailytrust.com.ng/index.php/news-news/12002-petinrin-asks-jos-residents-43 44 to-be-vigilant [accessed: July 7, 2013].

9781472424549 indb 174 2/3/2014 12:28:04 PM

44

1 mentally ill person picking up garbage. The fear of the Other remained a part of 2 the daily life in Jos. A recent story carried by the *This Day* newspaper reported that 2 3 a group calling itself Vigilant Democrats, based in Jos, raised an alarm and alerted 3 4 residents of the restive city about the presence of 30 suspected foreign assassins 4 5 5 brought in by the enemies of peace in the state to destabilize the city and to wreak 6 6 havoc on citizens.<sup>5</sup> 7 7 8 8 9 Symbolic Bordering and the Securitization of Identity Markers in Jos 9 10 10 11 In this section we analyze the different categories of symbolic and constructed 11 12 identity markers employed in the spatial differentiation of insiders and outsiders 12 13 across the city. As the mutual suspicions of the Other mediates the way people 13 14 perceive security, bordering was adopted as a strategy of gatekeeping to prevent the 14 15 invasion of "own" space by the Other. Consequently, the construction of identity 15 16 through spatial differentiation became entrenched in the security discourses. 16 17 The "life and death" determining question, "Namu ne ko nasu ne?" (literally 17 18 meaning "are you for us or for them?") used by both sides against strangers during 18 19 the violence was normalized as part of everyday life. The symbolization and 19 20 discursive construction of identities in space became well packed with stereotypes 20 21 and derogatory expressions that continue to nurture demonizing perceptions and 21 22 hostility towards the Other. Such spatial perceptions are accompanied by a mental 22 23 mapping, that is, ordering and othering of the constructed markers of identity. 23 24 Residents of Jos cast themselves into Christian and Muslim spatial identities based 24 25 on constructed and taken for granted signifiers. In her work on the Jos conflict, 25 26 Jana Krause (2011: 10) concluded that "Ten years of violent confrontations and the 26 27 extreme brutality of 2010's massacre around Jos left many residents traumatized. 27 28 Religious identities have become strongly polarized and one-sided narratives 28 29 internalized." This is a challenge for co-existence, as Kuna (2005: 11-12) points 29 30 out, the relationship between identity and religion is profound: 30 31 31 32 32 People's perceptions and definitions of themselves as adherents of specific 33 religious experiences, in a sense 'in-groups,' against outsiders that do not share 33 34 34 the same religious experience or 'out-groups,' and the way in which institutional 35 systems provide each with readily available repertoires that make life that much 35 36 meaningful are critical elements in the construction of identities. [...] To a 36 37 very significant extent therefore, religion shapes identity not just in specifying 37 38 physically recognizable 'signifiers,' but also by imposing notions of membership 38 39 39 40 40 "Group Raises the Alarm Over Suspected Foreign Assassins in Jos," This Day, 41 41 April 28, 2013. Available at: http://www.thisdaylive.com/articles/group-raises-the-alarm-42 over-suspected-foreign-assassins-in-jos/146148/ [accessed: July 7, 2013].

9781472424549.indb 175 2/3/2014 12:28:04 PM

This is an expression in Hausa language. Hausa is the Lingua Franca spoken widely

44 across northern Nigeria including Plateau State.

within a community of believers sharing common beliefs and values, whose lives are that much more organized with, than without religion.

1

2

3 4

5

7

2 3

10

1

The negative impact of this act of bordering is quite complex. Even for in-4 group members this is a dicey business because the Nigerian society has loose compartments of identities and is socio-culturally defined by its vast diversities. 7 Therefore, the probability of mistaking people's identities in some instance is

very high. Nigeria has more than 250 ethnic groups. Many of these cultural and linguistic groups exhibit a high degree of mutual intelligibility (cf. Ballard 1971). 9

Jos residents have adopted physical attributes as identity markers to establish 10 spatial differentiation between those who belong to a place and those who do not. 11 12 Physical attributes refer to how a person looks in terms how he or she is built, 12 13 facial shape, skin color, hair type and style, height, and so on. Like racial profiling, 13 residents of Jos try to differentiate their identities by assigning physical attributes to 14 15 the Other. Hence, physical attributes are stereotyped and used as identity markers. 15 16 A stranger bearing the appearance attributed to that typical of the Other is treated 16 17 in an unwelcoming and hostile manner or even likely to be subjected to scrutiny 17 and harassment within a neighborhood. This bordering practice of determining 18 the religious identity of a person based on his or her physical attributes in order to 19 spatially differentiate insiders and outsiders undermines the demographic realities 20 of Nigeria. It is foolhardy to assume that someone's physical attributes would 21 22 clearly reveal his or her ethnic identity, and one's ethnic identity would suggest 22 a person's religious affiliation (cf. Best and Rakodi 2011: 23). Unfortunately, this 23 24 fallacy has been imbibed by many residents, as a result of the politicization of fear, 24 25 in order to close their spaces to the Other. There were reported instances of people 25 harassed for mistaken physical attributes by members of their own religious group. 26 Two persons interviewed during the study recounted how they were almost killed 27 during clashes by members of their own religious group because of their physical 28

attributes in neighborhoods where they were not known. 30 Language has also become a key marker of religious identity. For example, 30 a middle age lady who met one of the authors (Joseph) in Jos at a car wash a 31 32 few years ago asked him to serve as a translator between her and a cobbler (a 32 mobile shoe repairer). After Joseph had successfully facilitated the transaction 33 by translating between English and Hausa, the lady felt at home with him and 34 35 began to share her personal experience directly. Although she belongs to the Igbo 35 ethnic group from southeastern Nigeria, she was born in Jos and lived there all 36 37 her life. That revelation instantly brought a flicker of shock and bewilderment into 37 Joseph's mind. How on earth would someone born and brought up in Jos claim 38 not to understand the Lingua Franca of the region? Impossible, Joseph thought 39 40 in his mind. He politely asked the lady, "Ma, does it mean you understand Hausa 40 language?" The lady replied, "Yes, I used to speak Hausa, but after my family 41 42 lost everything in the crisis in Jos I decided never to speak that language again." 42 43 The woman's refusal to speak Hausa after an experience of personal tragedy as a 43 44 result of the ethno-religious crisis in Jos shows her perception about the language 44

9781472424549 indb 176 2/3/2014 12:28:04 PM

1 identity of the Other. In many neighborhoods in Jos, the language one speaks is 1 2 regarded as a clue of the person's religious identity. There is a backlash against 2 3 Hausa, which is the Lingua Franca in the North including Plateau, from the conflict 3 4 as demonstrated by the lady in the story. This phenomenon had been documented 4 5 by Higazi (2011: 4): "There has been a reaction against this [use of Hausa as a 5 6 Lingua Franca] in some areas, with a cultural resurgence that is encouraging the 6 7 7 replacement of Hausa place names and ethnonyms with indigenous ones, and to 8 a lesser extent the use of indigenous languages rather than Hausa." How a person 8 9 speaks a language is also labeled. Speaking a language with the accent of a native 9 10 speaker or a non-native speaker could make a person be identified with a particular 10 11 ethnic group and by implication be specified a religious identity. 11 Clothing serves as a third cultural marker of religious identity to distinguish 12 12 13 between insiders and outsiders across neighborhoods in Jos. It has been a trend in 13 14 Nigeria for parents to dress their children in traditional ceremonial attire during 14 15 festivals or to pose for a photograph on their birthdays. The photo frames of 15 16 children dressed in such traditional outfits are a common part of interior decor 16 17 of many homes. During recent field work, one of the authors (Joseph) visited 17 18 a family in Jos. The family's living room was decorated with photo frames of 18 19 important family milestones—such as the couple's wedding, naming ceremonies, 19 20 and birthdays. Joseph remarked to his hosts that the photo of their ten-year-old 20 21 son dressed in a legendary traditional dress was beautiful. The response from the 21 22 parents was not a thank you, but a shocking revelation of the toll ethno-religious 22 23 conflict has taken on culture, and on how stereotypes serve as the barbed wire of 23 24 bordering. The parents said their little boy is not happy with those photographs and 24 25 had refused to wear those dresses ever since he became aware of the othering, the 25 26 polarization between indigenes and settlers, Christians and Muslims, engendered 26 27 by conflict. For the young boy, that traditional dress is associated with the Other. 27 28 The parents had to get rid of three pairs of that expensive garment because their 28 29 boy had developed a dislike for wearing them. 30 Part of the cultural resurgence referred to by Higazi (2011) include the adoption 30 31 of certain dress codes and rejection of others. Some ethnic groups have distinct 31 32 traditional dressing, albeit many of them share common traditional dress. Since 32 33 one's mode of dress can be associated with a particular religious affiliation, in 33 34 the different neighborhoods of Jos residents maintain dressing codes acceptable 34 35 to their groups. Moving with the "wrong" mode of dress in a neighborhood may 35 36 attract a hostile reaction from residents. As residents remain "vigilant and security-36 37 conscious," their symbolic bordering "telescopes" can easily detect the strange 37 38 appearance of the Other in their securitized space. As a result of this othering, both 38 39 Christians and Muslims disguise with the mode of dress of the Other when they 39 40 are entering the Other's territorialized neighborhoods or interface areas to avoid 40 41 the risk of being harassed or even attacked. 41 The potency of the dress code as religious identity marker was further 42

9781472424549.indb 177 2/3/2014 12:28:05 PM

43 revealed when a top-ranking, female public servant described her encounter with 43

44

44 in 2011 in Jos.

1 a powerful politician at a government office in Jos. 7 A meeting was scheduled and 2 she was to be in attendance. While she was waiting for a quorum to be formed, 3 the politician came in. As soon as he saw how she was dressed he remarked to 4 the people he knew there, "Why are you guys parleying with the Taliban?" To 5 contain the embarrassment, one of the persons there said to him, "Honorable, she 6 is one of us." The lady has been part of many peace initiatives in the state and still 7 maintains interactions with her Christian friends. Her family still lives in one of the very few mixed neighborhoods in Jos. During her daughter's wedding, she even made her Christian friend the "Mother of the Day," a big honor in Nigerian 10 wedding celebrations. She felt extremely bad for being cast in a negative light 10 simply because of the way she dressed. Many of these experiences are reported 11 across the different neighborhoods in Jos. Her story illustrates the fourth cultural marker of religious identity: an 13 13 14 individual's network of friends. Bordering in the segregated neighborhoods of Jos 14 15 has assumed a vicarious dimension. By associating with the Other, a person risks 15 16 having his or her loyalty to one's religious affiliation questioned. Since the Other 16 17 is considered an enemy to be kept at bay, any in-group members that associate 17 18 with the enemy are seen as exposing their community to risk or betraying the 18 19 hate the Other deserves. This othering practice, in which those who seek to cross 19 20 the borders of hate and fear, and associate with fellow human beings across the 20 conflict divide are viewed with suspicion and disapproval, has been very difficult 21 22 for many people who can no longer visit their childhood friends, schoolmates, 22 former neighbors, and colleagues at home. Friendship between a lady and a guy 23 24 from different faiths is frowned upon. Prior to the crisis intermarriage was common 24 25 between Christians and Muslims, but these days this can even trigger restiveness 25 26 in the city. For example, there had been reported incidences of violence sparked 26 by protest over a dating relationship between young men and young women from 27 the two religions (Human Rights Watch 2005: 14). 29 The final key cultural markers of religious identity in Jos are names. Many 29 Christians and Muslims in northern Nigeria bear common names because of 30 common ethnicity and the use of Hausa as a Lingua Franca throughout the region. 31 32 Due to the common Abrahamic roots of Christianity and Islam, and the Arabic 32 33 etymological foundations of many Hausa words, Hausa names of the prophets and 33 34 ancient religious personalities were commonly used by Christians and Muslims. 34 35 However, as a result of the conflict and the strong need each side feels for a 35 36 clear differentiation of identities, Christians have developed a preference for the 36 37 English versions of biblical names and words that have special meanings. Some 37 38 of the names that have become trendy among Christians nowadays are Grace, 38 39 Peace, Faith, Miracle, Divine, Favor, Promise, and Prevail. Muslims, on the other 39 40 hand, prefer the Arabic and Hausa variants of common Arabic names including 40 41 Mohammed, Aldulsalam, Fatima, Aisha, Mubarak, and Suleiman. Many daily 41 42 42

9781472424549.indb 178 2/3/2014 12:28:05 PM

This was a personal account given by the lady during an interview in her office 43

44

1 life decisions that are taken concerning individuals are mediated by how the 1 2 individual's name is perceived as a Christian or Muslim. The newcomer seeking to 2 3 rent an apartment, the young man or young lady applying for a job, and the vendor 3 4 trying to sell a product are all subjected to name filtering to determine whether 4 5 5 they deserve a favorable or negative response. 6 6 7 7 8 Conclusion: Bordering and the Challenge of Restoring Peace 8 9 9 in a Divided City 10 10 11 This chapter examined spatial segregation and the relationship between bordering 11 12 and security during a period of conflict in the city of Jos. The inability of the state to 12 13 prevent the recurrence of violence in the city for the past 12 years and the traumatic 13 14 impact of the crisis on residents prompted communal initiatives of securitizing 14 15 spaces across the ethno-religiously polarized city. As the fear of possible invasion 15 16 by the Other spread throughout the city, both conflicting communities adjusted 16 17 their conceptions of security from securing the borders of their territorialized 17 18 social and spatial compartments from perceived external existential threats to 18 19 spatially differentiating the movement of insiders and outsiders across and within 19 20 socio-spatially constructed boundaries. This phenomenon has underscored the 20 21 notion that borders are not simply the fixed demarcating lines between spaces (van 21 22 Houtum and Naerssen 2002). 22 23 Constructed symbolic markers of identity are the "borders" that determine the 23 24 spatial differentiation of insiders and outsiders along ethno-religious lines in Jos. 24 25 License plates, language, names, clothing, physical attributes, and even networks 25 26 of friends are used as cultural markers of religious identity to reinforce stereotypes 26 27 and sustain an "enemy picture" of the Other. Although bordering and othering 27 28 practices have helped to somewhat keep the belligerents asunder and to offer the 28 29 communities the semblance of security without eliminating the underlying fear, 29 30 at the same time they pose a serious challenge to the parallel efforts by many 30 31 stakeholders to bridge the divide between the communities in order to bring about 31 32 healing and reconciliation, and to build sustainable and durable peace in Plateau 32 33 State. Therefore, in the context of this conflict, bordering is an ambivalent process. 33 34 It is a two-edged sword that ostensibly reduces security risk to a social group or 34 35 a territorialized space and at the same time produces socio-spatial outcomes such 35 36 as stereotypes, hate, and adversarial posturing. Understanding these spatial and 36 37 territorial dimensions of the Jos conflict will contribute to the development of an 37 38 integrative security framework (cf. Newman 2008: 134) in which the subjective 38 39 concerns of both sides would be merged into an inter-subjective goal of creating 39 40 security for everyone. 41 The implication is that the nexus between securitization of spaces and 41 42 peacebuilding must be adequately considered in designing a new architecture of 42 43 peace in Jos. As this study has shown, bordering can be exercised by both state 43 44 and non-state actors and can create social and material borders far away from 44

9781472424549.indb 179 2/3/2014 12:28:05 PM

1	an international border line. In a situation of conflict, where the state has failed	1
2	to demonstrate the capacity to tackle security threats effectively, belligerents and	2
3	ordinary community members may resort to enacting socio-spatial barriers to their	3
4	perceived enemies. These socio-culturally constructed and context specific socio-	4
5	spatial barriers are arbitrary and fluid, rendering themselves to abuse and, even	5
6	though they serve an immediate security need, they may hinder the prospect for	6
7	reconciliation and peace. It is therefore important for scholars to pay attention	7
8	to this phenomenon of symbolic and discursive bordering with its attendant	8
9	othering consequences.	9
10		10
11		11
12	References	12
13		13
14	Abbass, I.M. 2012. No Retreat No Surrender Conflict for Survival Between	14
15	Fulani Pastoralists and Farmers in Northern Nigeria. European Scientific	15
16	Journal, 8(1), 331–46.	16
17	Abdulkadir, M.S. 2011. Islam in the Non-Muslim Areas of Northern Nigeria,	17
18	c. 1600–1960. <i>Ilorin Journal of Religious Studies</i> , 1(1), 1–20.	18
19	Ambe-Uva, T.N. 2010. Identity Politics and the Jos Crisis: Evidence, Lessons	19
20	and Challenges of Good Governance. African Journal of History and	20
21	Culture, 2(3), 42–52.	21
22	Amnesty International 2013. Annual Report 2013: The State of the World's Human	
23	Rights. London: Amnesty International. Available at: http://files.amnesty.org/	23
24	air13/AmnestyInternational_AnnualReport2013_complete_en.pdf [accessed:	24
25	July 7, 2013].	25
26	Amoore, L. 2006. Biometric Borders: Governing Mobilities in the War on Terror.	26
27	Political Geography, 25, 336–51.	27
28	J. 1	
29	within Social Psychology: From Social Cognition to Ideology. Theory	29
30	Psychology, 8(5), 629–52.	30
31	Ballard, J.A. 1971. Historical Inferences from the Linguistic Geography	
32	of the Nigerian Middle Belt. Africa: Journal of International African	
33	<i>Institute</i> , 41(4), 294–305.	33
34	, 1	
35	Plateau States, Nigeria. Armed and Aimless: Armed Groups, edited by	
36	N. Florquin and E.G. Berman. Geneva: Small Arm Surveys, 13–45.	36
	Best, S.G. and Rakodi, C. 2011. Violent Conflict and its Aftermath in Jos and	
38	Kano, Nigeria: What is the Role of Religion? International Development	
39	Research, University of Birmingham, Religions and Development Research	39
40	Working Paper No. 69.	40
11	Blij, H.D. 2009. The Power of Place: Geography, Destiny, and Globalization's	41
12	Rough Landscape. New York: Oxford University Press.	42
43	· · · · · · · · · · · · · · · · · · ·	
14	and Legal Studies, 17(2), 199–215.	44

9781472424549.indb 180 2/3/2014 12:28:05 PM

1	Condor, S. 1990. Social Stereotypes and Social Identity. Social Identity Theory:	1
2	Constructive and Critical Advances, edited by D. Abrams and M. Hogg.	2
3	London: Harvester Wheatsheaf, 230–48.	3
4	Debrix, F. and Barder, D. 2009. Nothing to Fear but Fear: Governmentality	4
5	and the Biopolitical Production of Terror. International Political Sociology,	5
6	3(4), 398–413.	6
7	Dilloon, M. 2007. Governing Through Contingency: The Security of Biopolitical	7
8	Governance. Political Geography, 26, 41–7.	8
9	Egwu, S.G. 2004. Ethnicity and Citizenship in Urban Nigeria: The Jos	9
10	Case, 1960–2000, [Doctoral Dissertation]. Available at: http://dspace.unijos.	10
11	edu.ng/handle/10485/850 [accessed: July 8, 2013].	11
12	Falola, T. and Heaton, M. 2008. A History of Nigeria. New York: Cambridge	12
13	University Press.	13
14	Few Forum on Religion and Public Life. 2006. Spirit and Power: A 10-Country	14
15	Survey of Pentecostals. Available at: http://www.pewforum.org/2007/03/21/	15
16	nigerias-presidential- election-the-christian-muslim-divide/.	16
17	Gibbs, G.R. 2007. Analyzing Qualitative Data. London: SAGE Publications.	17
18	Glassner, M. and Faher, C. 2004. Political Geography, 3rd Ed. Hoboken, NJ: John	18
19	Wiley and Sons.	19
20	Higazi, A. 2011. The Jos Crisis: A Recurrent National Tragedy. [Online: Friedrich	20
21	Ebert Stiftung], Discussion Paper No. 2, January.	21
22	Houtum, H.V. and Naerssen, T.V. 2002. Bordering Othering and Othering.	22
23	Tijdschrift voor Econnomische en Sociale Geografie, 93(2), 125–36.	23
24	Human Rights Watch 2005. Revenge in the Name of Religion: The Cycle of	24
25		25
26	6 3 631	26
27		27
28	in%20Plateau%20and%20 Kano%20States.pdf?1.	28
29	Jones, R. 2012. Border Walls: Security and the War on Terror in the United States,	29
30	India and Israel. London: Zed Books.	30
31	Krause, J. 2011. A Deadly Cycle: Ethno-religious Conflict in Jos, Plateau State,	31
32	8	32
	Kuna, M.J. 2005. Religion, Identity, and National Integration in Nigeria. National	33
34	, ,	34
35		35
36		36
37	[accessed: July 7, 2013].	37
	Moraczewska, A. 2010. The Changing Interpretation of Border Functions in	38
39		39
	Newman, D. 2006. The Lines that Continue to Separate Us: Borders in our	40
41	"Borderless" World. <i>Progress in Human Geography</i> , 30(2), 143–61.	41
	Newman, D. 2008. Boundaries. A Companion to Political Geography, edited by	42
43		
44		44

9781472424549.indb 181 2/3/2014 12:28:05 PM

1 2	Ostien, P. Jonah Jang and the Jassawa: Ethno-Religious Conflict in Jos, Nigeria. Muslim Christian Relations in Africa. [Online]. Available at: http://papers.	1 2
3	ssrn.com/sol3/papers.cfm?abstract_id=1456372 [accessed: July 2, 2013].	3
4	Popescu, G. 2012. Bordering and Ordering the Twenty-first Century: Understanding	4
5	Borders. Plymouth: Rowman and Littlefield Publishers.	5
6	Schreier, F. and Caparini, M. 2005. Privatising Security: Law, Practice and	6
7	Governance of Private Military and Security Companies. Geneva Centre for	7
8	the Democratic Control of Armed Forces, Occasional Paper No. 6. Available	8
9	at:http://dspace.cigilibrary.org/jspui/bitstream/123456789/27442/1/Privatising	9
10	%20Security%20%20Law,%20Practice%20and%20Governance%20of%20	10
11	Private%20Military%20and%20Security%20Companies.pdf?1[accessed:July	11
12	5, 2013].	12
13	Zartman, W. 2010. Understanding Life in the Borderlands: Boundaries in Depth	13
14	and in Motion. Athens, Georgia: University of Georgia Press.	14
15		15
16		16
17		17
18		18
19		19
20		20
21		21 22
22 23		23
24		24
25		25
26		26
27		27
28		28
29		29
30		30
31		31
32		32
33		33
34		34
35		35
36		36
37		37
38		38
39 40		39 40
41		41
42		42
43		43
44		44

9781472424549.indb 182 2/3/2014 12:28:06 PM

1	Chapter 9	1
2	Border Wars: Narratives and Images of	2
4	Dorder wars. Narratives and images of	4
5	the US–Mexico Border on TV	5
6		6
7	Reece Jones	7
8		8
9		9
0		10
11		11
		12
13		13
	In 2013, the United States cable television landscape is a place of war. Animal	
	Planet has "Whale Wars," which documents environmentalists' efforts to disrupt	
	Japanese whaling operations. There is a "Star Wars" remake on Spike TV. Spike TV	
	also has another show called "The Deadliest Warrior" in which different teams of	
	soldiers face off in competitions. Over on the Travel Channel, "Food Wars" serves	
	up battles between different restaurants to make the best version of a particular	
	dish. Episode titles include "Philly Cheese Steak War" and "Chicago Pizza War."	
	The Discovery Channel has "Weed Wars," which documents the lives of people who run medical marijuana dimensarias IIC TV the Hama and Cordan Network.	
	who run medical marijuana dispensaries. HG TV, the Home and Garden Network, has "Design Wars," in which designers "battle it out" to design rooms in a house.	
	A & E, formerly the Arts & Entertainment Channel, has four war shows. "Parking	
	Wars" follows parking enforcement officers who give tickets to illegally parked	
	cars. "Storage Wars" glorifies people who buy the contents of abandoned storage	
	units at auctions. "Storage Wars Texas" just does it bigger, because everything is	
28	bigger in Texas. "Shipping Wars" follows independent truckers who ship odd-	28
	sized items. The Food Network probably wins the war of having the most unlikely	
	war show with "Cupcake Wars." The show's website includes a graphic of a large	
	pink cupcake with a tank gun protruding out of it. With all of these other vacuous	
32	uses of the term "war," you cannot blame the National Geographic Channel for	32
33	calling a show about US Border Patrol agents using helicopters, unmanned drones,	33
34	and machine guns on the US-Mexican border "Border Wars." Nevertheless, in a	34
	nod to the particularly American banalization of war, when the show is broadcast	
	on most National Geographic stations around the world, "war" is dropped from the	36
	title and it becomes simply "The Border."	37
88	i y	
	was the highest rated premier ever for the National Geographic Channel. The show	
	is in its fifth season and is still in production. "Border Wars" utilizes what appears	
	to be a documentary style and follows the experiences of Border Patrol agents and	
	Customs officers over several shifts on the job. The narratives and images in the	
13		43
14	1 One exception is in Australia where it is called "Mexican Border Wars."	44

9781472424549.indb 183 2/3/2014 12:28:06 PM

25

36

40

41

show are often the first time many viewers see the Border Patrol and what occurs 2 in the borderlands. "Border Wars" takes the unknown space of the border and transforms it into a series of images and stories that create a coherent narrative for 4 the viewer. The show is a powerful propaganda tool that portrays the Border Patrol as brave, patriotic, and compassionate as they simultaneously fight the war on drugs, battle terrorism, and save the lives of immigrants stranded in the desert. The 7 show does not, however, put these fragments in the context of why people cross the border, why they choose such a difficult route through the desert, or where the 9 confiscated drugs are going.

This chapter analyzes the representation of the US-Mexican border in National 10 11 Geographic's "Border Wars." Representations and narratives play a critical role in 11 shaping perceptions of chaotic and distant events. We cannot be everywhere at 12 once and we cannot know what is occurring over a vast area. Anderson (1991) 13 argues newspapers standardized accounts across a wide readership, which allowed 14 15 people to share in the knowledge of events in places far distant from their daily life. 15 16 Before newspapers, limited first-hand experience and unreliable word-of-mouth 16 produced fragmented and varied accounts of events. Erving Goffman (1979: 27) 17 contends that visual mediums can be even more effective than text in shaping our 18 understanding of events because images "transform otherwise opaque goings-on 19 20 into easily readable form." This transformation of the opaque into perceivable 20 knowledge is very powerful and consequently, as Castells (2010: xxxii) writes, 21 "power struggles have always been decided by the battle over people's minds, this 22 23 is to say, by the management of processes of information and communication that 23 shape the human mind." 24

Critical geopolitics analyzes the social construction of the political world by 25 26 investigating the narratives and actors that create representations of geopolitical 26 space (Dodds 2001, Ó Tuathail 1996). Rather than accepting a fixed reality in the 27 28 world, the focus is instead on how perceptions of reality are created for particular 28 purposes. These invented worlds can entail both representations of territories and 29 representations of people, which constitute the effort to categorize and define the 30 subjectivity of an individual or a group. Once established and inscribed into the 31 consciousness of a population, these geopolitical discourses act as disciplinary 32 regimes of truth by shaping how events are understood and interpreted by the 33 population (Foucault 1971, 2002). Consequently, defining the boundaries of the 34 categories we use to understand the world defines what is and is not (Jones 2009). 35

After situating the recent increases in manpower and budget of the Border 36 37 Patrol within the history of the US-Mexico border, this chapter examines the first 37 season of "Border Wars" through the lens of critical geopolitics and identifies five 38 reoccurring themes that shape the image of the border and the Border Patrol for the 39 viewer (Fairclough 1995, Müller 2010).<sup>2</sup> These themes are the presumption of guilt, 40

41

9781472424549 indb 184 2/3/2014 12:28:06 PM

<sup>42</sup> This paper is a critical geopolitical analysis of the representations of the 42 43 US-Mexico border in the show border wars. The first season of the show was analyzed by 43 44 transcribing each episode and applying the lens of critical discourse analysis to the narrative 44

1 the potential for violence, the language of war, the lack of governance in Mexico, 2 and the simultaneous dehumanization of the immigrants and valorization of the 3 Border Patrol agents. What emerges through this border work by the producers 4 of "Border Wars" is a sharp disconnection between, on the one hand, the framing 5 of each segment, the language of the narrator, and the perspectives of the Border 6 Patrol agents, and on the other hand the footage of what actually happens at the 7 border in each episode. Despite the militaristic lead-ins, the dramatic music, and 8 the tension of the storytelling that emphasizes violence, terrorism, and war, most 9 of the episodes present a more prosaic border landscape peopled by poor migrant 10 workers looking for a better life. The question remains, however, whether the 10 11 viewer remembers the dramatic and frightening set-ups or the banal denouement 11 12 when another group of immigrants is rounded up, hand-cuffed, and put in the back 12 13 of a Border Patrol truck. 14

15

17

## 16 "What it is Really Like"

17

1

2

3

4 5

6 7

8

9

13 14

15

16

29

37

41

42

44

18 Over the past 30 years, the US-Mexico border entered the US political debate as a 18 19 symbol and touchstone for understanding a range of changes occurring in society 19 20 (Andreas 2009, Heyman 1998, Nevins 2010). The border was described as a bridge 20 21 for trade in the form of Maquiladoras and later NAFTA and as a dangerous space 21 22 that needed to be secured to protect American jobs from immigrants and American 22 23 children from the scourge of drugs. The attention to the border occurred during a 23 24 period when there were profound changes in how the border was monitored and 24 25 patrolled, which resulted in substantial increases in funding for the Border Patrol 25 26 (Ackleson 2005, Coleman 2003, 2005, Dunn 2009, Heyman and Ackleson 2009, 26 27 Jones 2012, Lytle Hernandez 2010). From 1980 to 1995, the Border Patrol budget 27 28 increased sevenfold. From 2000 until 2010 its budget tripled again increasing 28 29 from \$1.06 billion to \$3.58 billion (Haddal 2010).

30 A large portion of the budget increases went to hiring additional agents and 30 31 fencing the border. In 1992, at the US-Mexico border there were 3,555 agents 31 32 and by 2010 there were over 20,100 (Haddal 2010). Additionally, in 2006, the 32 33 US Congress passed the Secure Fence Act that authorized fencing on 1,100 km 33 34 of the border of the 3,169 km border, and 1,070 km were completed by 2010 34 35 (Haddal et al. 2010). These mutually constitutive processes of hiring agents while 35 36 constructing material barriers to movement create a new landscape as the border 36 37 becomes securitized and militarized.

38 National Geographic's "Border Wars" is significant because it brings the hidden 38 39 and often opaque borderlands and the activities of the Border Patrol into the homes 39 40 40

41 representations of the show (Fairclough 1995, Müller 2010). CDA attempts to identify the ways that power operates through the narrative construction of reality.

There are an additional 1000 agents US-Canada border, however over 98 percent of 43 44 apprehensions occur at the Mexico border.

9781472424549 indb 185 2/3/2014 12:28:06 PM

1 of millions of Americans, and viewers around the world, every week. The show is 2 shot in a documentary style, but it often depicts the most spectacular aspects of the 3 work of Border Patrol agents and Customs officers. "Border Wars" uses images of 4 Predator drones, Black Hawk helicopters, hidden seismic sensors, and night vision 5 equipment to build excitement and tension in the show. The publicity material for 6 the show and its producer, Nicholas Stein, emphasize that the show strives to show the real experiences of the border.

In a 2010 television interview, Stein explains:

We were there to pull back the curtain and let people see exactly what it's like day to day, car by car, mission by mission, shift by shift, what it's really like to try to secure the US-Mexico border. And in many ways Nogales became a microcosm, if you will, of some the issues and problems that are up and down all the way from San Diego all the way to Brownsville, Texas. So it's a real look at the work and the dedication of the men and women there. We didn't talk policy, we didn't talk about, you know, what people should do in terms of policy and legislation and laws. We were there with the law enforcers and we saw how difficult their job really is. (Cavanaugh and Heilbrunn 2010)

20 The show is described as a documentary about the border; however, Stein explicitly 20 states that he sees his job as telling the story from the perspective of the Border 21 22 Patrol agents. He continues:

There was an original show that National Geographic did called 'Border Wars' that was a one-hour show that was done by their Explorer Unit and it was sort of a-more of an overview of all the things that go on there.<sup>4</sup> But, really, this [Stein's version] is a look from the point of view of the federal law enforcement folks. There is, I think, many opportunities for many filmmakers of every stripe and news organizations to do a more comprehensive look at all of the issues there. There's so many points of view. But we decided that a lot of people really didn't understand what these men and women are being asked to do on our behalf and with our tax dollars. And we thought that it was important to get on the ground and really see that happening. The truth is there's no border like the US-Mexican border in the world because there's no border that has perhaps the world's richest country hard up against one of the poorest and one that's now going through the spasms of this narco war. (Cavanaugh and Heilbrunn 2010)

This previous documentary style show is referred to as Episode 1 of Season 1 of the show. The differences in style and content are clearly evident, as Stein suggests. This National Geographic Explorer documentary shows life on both sides of the border and it even follows an immigrant from Mexico all the way to his home in Kentucky. However, as 42 is described later in this paper, it also uses similar production effects to create tension and 43 drama in the storytelling.

9781472424549 indb 186 2/3/2014 12:28:07 PM

18

19 20

24 25

26

27

28

29

30

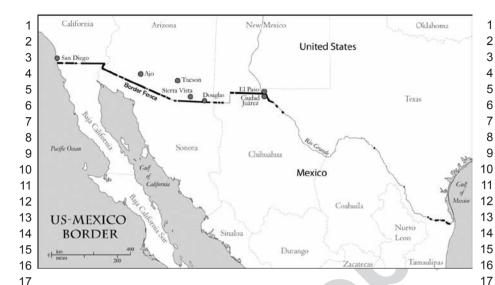
32

33

34

35

36



**18 Figure 9.1** Map of US-Mexico border showing walled or fenced locations

21 The positive depiction of the Border Patrol is not surprising because the producers, 21 22 and National Geographic, rely on the permission of the Department of Homeland 22 23 Security and on the cooperation of the agents in order to film it. Stein explains the 23 24 agreement with Customs and Border Protection,

I think the CBP, Customs and Border Protection, really trusts us to tell their story in a serious way and to tell it in an accurate way. So after the negotiations were successful, we headed to Nogales, Arizona, and we got to know the officers and agents quite well. (Cavanaugh and Heilbrunn 2010, emphasis added)

31 Without that access, and the stock footage of the military hardware, the show 31 32 would be impossible to make.

## 35 Fighting the Border Wars

19

20

25 26

27

28

29

30

33

34

36

37 Each episode of "Border Wars" begins with a fast-paced title sequence with 37 38 images of guns, helicopters, Predator Drones, and agents racing through the 38 39 desert accompanied by dramatic music and a voice-over about terrorism, drug 39 40 cartels, security threats, and war. The first segment of each episode sets up several 40 41 different scenarios involving Border Patrol agents on the ground, Rapid Response 41 42 Team agents in a Black Hawk helicopter, and Customs officers checking cars and 42 43 pedestrians at crossing points. The initial segment builds tension by emphasizing 43 44 the potential threat through phrases that are repeated in virtually every episode 44

9781472424549 indb 187 2/3/2014 12:28:07 PM

1 about "trails known to be used by narco-traffickers," the fact that "smugglers are
2 almost always armed," "will do anything to protect their cargo," and "ambushes
3 are not uncommon." The remainder of the episode then follows the scenarios to
4 their conclusion.

The title sequence and voiceover for the second episode of the first season is typical [description of the on-screen images and background music in brackets]:

[Dramatic music] These officers and agents of the Department of Homeland Security work around the clock protecting America's borders [images of agents, ATVs, Black Hawk helicopters, and Predator drones]. They are at ground zero of the war against narco-traffickers, illegal immigration, and terrorism [dark, grainy film of a line of agents shooting automatic weapons after one yells 'fire']. In the next 12 hours, officers and agents in Nogales, Arizona will risk it all to pursue and arrest hundreds of illegal immigrants [image of an agent diving and tackling a man sitting on a hillside, the agent says: 'I was able to dive and get a hold of him just in time'], confront cartel foot soldiers in the dead of night [nighttime images of an agent with a gun pointed in front of him yelling 'Border Patrol! Parate (stop)! Parate!'] and stop would-be imposters from entering the country [image of a woman and an ID card]. These are the Border Wars. [Final image of several agents hiking past on a trail and one says: 'Welcome to Nogales'].

The sequence is exciting and frightening. The images do make it seem like a war 22 is happening: there are agents in military fatigues, automatic weapons, military 23 helicopters, Predator Drones, and video of what appears to be a firing squad. It also 24 creates the perception of imminent threat at the border where agents "risk it all." 25 The border is described as "ground zero of a war" against "narco-traffickers" and 26 "terrorism" which includes "cartel foot soldiers" and "imposters" trying to slip 27 into the country. An agent says he tackled a man "just in time," which implies that 28 something terrible could have happened.

If you watch the sequence a few times, however, questions start to arise. All the 30 31 accourtements of war are there, but only one side. The guns, helicopters, agents, 31 32 and Predator Drones are all from the US Border Patrol. "Terrorists," "narco- 32 33 traffickers," and "cartel foot soldiers" are mentioned but none are shown. The 33 34 Mexican military is not shown. The two threats that are shown are the imposter 34 35 with the fake ID and the man tackled on the ridge "just in time." The imposter, 35 as the episode later describes, is a middle-aged Mexican woman with three kids. 36 She lived in the United States for 12 years before returning to Mexico to visit her 37 38 dying father. Now she is trying to return to her job in California. The man tackled 38 39 on the hill was a late-middle-aged undocumented worker. He was travelling 39 40 with a large group of immigrants that was located by a helicopter. They ran in 40 41 different directions and most of his group was caught by agents on the ground. 41 42 This particular man was later seen by the helicopter pilot who aimed a spotlight 42 43 on him so the agents on the ground could find him. The man did not run or resist. 43 44 Instead, he sat still on the hillside in the spotlight for at least 10 seconds (the 44

9781472424549.indb 188 2/3/2014 12:28:07 PM

1	amount shown in the footage) before the agent dove at him from above and the	1
2	two men rolled 50 meters down the steep incline. The older, slightly overweight	2
3	man was later shown complaining to the agents about pain in his chest and legs	3
4	after the fall. This pattern of exaggerating threats along the border is evident in	4
	every episode of the show.	5
6	In addition to the dramatic title sequences, there are several recurring themes	6
7	in each episode that create tension but also establish a framework for viewers	7
	to understand what happens at the border. These themes are the presumption of	8
	guilt, the potential for violence, the lack of governance in Mexico, the language of	9
	war, and the dehumanization of immigrants and valorization of the Border Patrol	10
	agents. These representations support a particular narrative about the border that	11
	emphasizes threat and danger while providing little context to what is actually	12
	occurring in each episode. Indeed, just as the threats in the title sequences did	13
	not live up to the hype, the on-screen images throughout the show often belie the	14
	overwrought storytelling of "Border Wars."	15
16		16
17	The Presumption of Guilt	17
18		18
19	The first recurring theme in the show is the tendency of the producers, and the	19
20	agents themselves, to presume that most of the people they encounter are, at the	20
21	minimum, in the United States illegally and possibly are hardened criminals with	21
22	violent intentions. This presumption is evident in how the narrator describes the	22
23	people who are interdicted. Typically, the first time the people are mentioned	23
24	they are referred to as "suspected" smugglers or illegal immigrants. However,	24
25	later in the episode the terminology of suspicion is dropped or the narrator uses	25
26	general terms like "smugglers are known to." Although the statements are about	26
27	smugglers generally, the implication is that the people being shown on screen are	27
28	examples of it.	28
29	A segment in the third episode of season one illustrates the tendency of agents	29
30	to presume the people they detain are in the country illegally and more than likely	30
31	criminals. The segment begins by showing Agent Pittman driving along the border	31
32	fence in Nogales:	32
33		33
34	Narrator: Pittman has patrolled this area for nearly 15 years and watched the	34
35	violence intensify.	35
36		36
37	e ;	37
38	kind of criminal you can imagine we catch and arrest them.	38
39		39
40	, ,	40
41		41
42	Agent Pittman: In my opinion it seems to be organized, trained people. They	42
43		43
44		44

9781472424549.indb 189 2/3/2014 12:28:07 PM

```
1
        Narrator: The biggest risk here are the rocks, bricks, and even kitchen sinks
                                                                                       1
 2
                                                                                       2
         thrown over the fence. Cartels hire local teens to target the agents.
 3
                                                                                       3
                                                                                       4
 4
        Agent Pittman: I still get nervous parking next to the fence.
                                                                                       5
 5
 6 A call comes over the radio that sends him to a remote area 51 kilometers from the
   city, which Pittman says "is [a] busy area for smuggling out here. In an emergency
   situation, everyone goes until we get enough people there. We have our agents
 9 being shot at a lot. We have cartels in Mexico telling their people to defend their 9
10 loads at all costs."
                                                                                      10
11
       The segment occurs during the daytime and Agent Pittman decides to pursue 11
12 the suspects on foot, who are said to be walking along a dirt road that follows 12
   a gas pipeline. Pittman spots two men walking along the road in front of him 13
   and at the same time two agents on ATVs speed in and arrest them. The two 50-14
15 to 60-year-old men of apparently Latin American ancestry are wearing nice, clean 15
   clothing and carry themselves in a dignified manner. Despite their appearance, 16
17 Agent Pittman carefully searches and interrogates them. First, he inquires if they 17
18 have weapons or drugs. They respond "no." Then he asks if they are terrorists. 18
19 Again, "no." Agent Pittman explains his concerns:
                                                                                      19
                                                                                      20
20
21
        They look like unarmed immigrants but the rule is never assume. It's
                                                                                      21
22
                                                                                      22
        dangerous—anything that can be made into a weapon like toothbrushes, combs,
23
                                                                                      23
        and pens, we'll take. Lighters, perfumes, that's flammable. We don't know who
24
        we are dealing with. They may be just looking for an opportunity to do something
                                                                                      24
25
        to harm you. We don't know their history, their criminal records until they get
                                                                                      25
26
        processed. You'd be surprised; we can't relax on these individuals because a lot
                                                                                      26
27
                                                                                      27
        of them do have criminal records
28
                                                                                      28
29 Agent Pittman's approach to the two men is sanctioned by US law, which states 29
30 that the Border Patrol can stop anyone near the border with "articulable facts" that 30
31 led to their suspicion.
32
       Section 287 (a)(3) of the Immigration and Nationality Act, 8 U. S. C. § 1357, 32
33 authorizes Border Patrol agents, without a warrant, "Within a reasonable distance 33
34 from any external boundary of the United States, to board and search for aliens 34
35 any vessel within the territorial waters of the United States and any railway car, 35
36 aircraft, conveyance, or vehicle." The Border Patrol has the authority to enter 36
37 private property (but not buildings) within 25 miles (40 km) of the border. The 37
38 reasonable external boundary distance for warrantless search and seizure was set 38
39 as within 100 miles (161 km) of a land border or the coastline. In 2011, the US 39
40 House of Representatives considered a bill that would further provide the Border 40
41 Patrol with a waiver of 36 federal laws in the 100-mile zone near the borderlines 41
42 (but not the coasts) in order to patrol for illegal entrants.
43
       In the 1975 Brignoni-Ponce decision, the US Supreme Court reaffirmed the 43
44 right of the Border Patrol to stop cars and pedestrians without warrants in the 100-44
```

9781472424549.indb 190 2/3/2014 12:28:08 PM

	mile zone under certain conditions "only if they are aware of specific articulable	1
	facts, together with rational inferences therefrom, reasonably warranting suspicion	2
	that the vehicles contain aliens who may be illegally in the country." The ruling	3
4	goes on to list factors that could be considered "articulable facts:"	4
5		5
6	Officers may consider the characteristics of the area in which they encounter a	6
7	vehicle. Its proximity to the border, the usual patterns of traffic on the particular	7
8	road, and previous experience with alien traffic are all relevant They also	8
9	may consider information about recent illegal border crossings in the area. The	9
10	driver's behavior may be relevant, such as erratic driving or obvious attempts	10
11	to evade officers can support a reasonable suspicion The vehicle may appear	11
12	to be heavily loaded, it may have an extraordinary number of passengers, or	12
13	the officers may observe persons trying to hide Aspects of the vehicle itself	13
14	may justify suspicion. For instance, officers say that certain station wagons,	14
15	with large compartments for fold-down seats or spare tires, are frequently	15
16	used for transporting concealed aliens The Government also points out that	16
17	trained officers can recognize the characteristic appearance of persons who live	17
18	in Mexico, relying on such factors as the mode of dress and haircut In all	18
19	situations the officer is entitled to assess the facts in light of his experience in	19
20	detecting illegal entry and smuggling.	20
21		21
	Although the ruling limits the ability of Border Patrol agents to stop anyone,	22
		23
	(Heyman 2009). As the Supreme Court case indicates these articulable facts can	
	be simply being near the border or wearing Mexican-style clothing or having a	
	Mexican-style haircut.	26
27	Every episode of "Border Wars" demonstrates the result of these laws and	
	court judgments as the Border Patrol agents operate with the normal American	
	legal standard of presumption of innocence reversed. Instead, as Agent Pittman	
	puts it, "the rule is" to treat everyone they encounter as a potential threat until they	
	can prove otherwise.	31
32		32
	The Potential for Violence	33
34		34
	The Border Patrol reports that several hundred agents are attacked in the borderlands	
	every year. <sup>5</sup> It is a dangerous job, particularly given the money involved in drug	
	smuggling and human trafficking. In the show, the suspects are always set up to	
	be potentially violent. With dramatic music in the background, the narrator states	38
	in ominous tones that the suspects are on a route that is known for smuggling,	39
	smugglers are almost always armed, attacks against agents are on the rise, and they	40
	will do anything to protect their cargo.	41
12		42 43
13	5 I 2000 d - D - d - D - d - D - d - 1 072 - d - 1	43
14	5 In 2009 the Border Patrol reported 1,073 attacks on agents.	44

9781472424549.indb 191 2/3/2014 12:28:08 PM

A segment that follows the Black Hawk based Rapid Response Team in 2 the fourth episode of season one demonstrates how the producers intentionally create fear through unequivocal statements about the dangerous threat posed by smugglers. The narrator begins (emphasis added): 4 5 5 6 6 Oscar Peru and his team touch down in some of Arizona's most inhospitable 7 7 terrain. Their goal: help ground agents capture what could be a group of 8 dangerous smugglers without being attacked. Hundreds of agents are assaulted 8 9 9 on the job each year. ... Only the most experienced smugglers dare to navigate 10 these dense woods, relying on the harsh terrain to diminish their chances 10 11 of apprehension. 11 12 12 13 The voice-over states that not only are they certain to encounter smugglers, but 13 moreover it is only the most experienced smugglers due to their location. After following tracks through the grove of trees, the agents finally apprehend 15 15 16 the group at the end of the episode. Once the group is spotted, the show always 16 17 cuts to a commercial break, heightening the drama. On many occasions, the final 17 18 sound before the commercial resembles an echoing gunshot, which implies the 18 agents were under fire or had to use force themselves. After the commercial break, 19 20 however, it is revealed to simply be a group of immigrants. The narrator: "Not 20 21 drug smugglers but half a dozen exhausted immigrants." The images show several 21 22 men, two women and two small children both less than 10 years old. The problem 22 23 with the documentary style of the show is evident in this encounter. The producers 23 24 know the result of the search in the forest will be a family with small children, but 24 they still state in a breathless voice that it is "most inhospitable terrain" and only 25 "experienced smugglers" would dare to enter the woods. 27 The stories about ambushes and armed drug smugglers protecting their loads 27 28 at all costs are equally misleading. In every episode of the first season when the 28 agents encounter drug smugglers the men toss the loads and run as soon as the 29 agents approach. Rather than hardened criminals, or "cartel foot soldiers," as they 30 are referred to in the show, they are poor, desperate people who run away as soon 31 32 as there is a chance of being arrested. Nevertheless, even as the agents collect 32 33 the packages of marijuana, the voice-over continues to build tension stating "The 33 smugglers could be waiting for the right moment to attack. Some will go to any 34 35 lengths to protect their loads" (Episode 1.2). It is always "some" or "most" but 35 apparently never the ones in the show. 36 Finally, in addition to stating that every trail depicted in the show is a "known 37 37 38 smuggling route," the show indicates that virtually every situation increases the 38 39 risk for the agents. In episode three of season one we learn that being near the 39

9781472424549.indb 192 2/3/2014 12:28:08 PM

40 border is more dangerous: "After dark the rules change, drug traffickers can 40 41 ambush agents without warning and many will be armed. The closer you get to 41 42 the border, the more brazen they get." However, episode four of season one tells 42 43 the viewer that the farther into the United States a group gets the more dangerous 43 44 they are: "The closer a group gets to safety, the more they are willing to risk and 44

1 the more dangerous it is for agents on their tail." The reality is that every episode 2 in every location is represented as being extremely dangerous and risky whether in 2 3 the end the agents locate drug mules, undocumented workers, families with kids, 3 4 or even a cow that set off the seismic sensors. 4 5 6 6 The Lack of Governance in Mexico 7 8 Just as the show dehumanizes immigrants by depicting them as shadowy law 8 9 breakers who are a potentially violent threat to agents, it also represents Mexico 10 as an ungoverned place where the state lacks the ability to control its population 10 11 or enforce its laws. The first episode of the season includes a segment in which 12 the camera crew travels to the Mexican side of the border in order to document 12 13 how immigrants reach the borderline. The segment begins with dark images shot 13 14 from a car covertly driving at night around the town of Altar in the Mexican state 14 15 of Sonora. The voiceover says in ominous tones: 15 16 16 17 This is a world few outsiders see run by a shadowy network that offers a range of 17 18 18 services. Phony US papers and IDs, van rides to the border, guides, [and] pickups 19 on the US side. If there is a police presence in Altar, our film crew never detected 19 20 it. We did notice we were followed and observed at every turn, though it wasn't 20 21 clear by whom. It's no secret what this town's main business is [camera zooms 21 22 in on a shop selling backpacks]. We found shops selling backpacks, shoes, water 22 23 bottles and caffeine pills on nearly every corner. 23 24 24 25 This first scene presents Altar as a seedy, dangerous place where the Mexican 25 26 government is absent and order is enforced by the cartels that control the streets. 26 27 The actual footage does not quite live up to the narrative that accompanies 27 28 it. Indeed, the evidence of lawlessness is a shop selling backpacks, shoes, and 28 29 water bottles. These first furtive images of Altar make it appear that the crew is 29 30 secretly filming because it is too dangerous to do so in the open. However, the 30 31 next few minutes of the episode include interviews with people in public during 31 32 the daytime ranging from a vender selling backpacks to an immigrant planning to 32 33 cross into the United States. 33 34 After these public interviews, the tone then shifts again. Mood music begins 34 35 in the background and the daytime moving images are replaced by a series of 35 36 snapshots that resemble those taken surreptitiously by a police team on a stakeout. 36 37 They are in black and white and each new image is accompanied by the clicking 37 38 sound of a camera. These production effects imply something extremely illegal 38 39 was filmed and could only be seen through these secretive means. The voice-over 39 40 explains: "They are bundled into groups and packed 30 at a time into shuttle vans 40 41 that will take them to the border. The vans line up in broad daylight. Everyone in 41 42 42 43 43 As Nicholas Stein states in the above interview, this first episode was made by the

9781472424549.indb 193 2/3/2014 12:28:08 PM

44 National Geographic Explorer unit, not Stein and his production team.

44

```
1 town knows where they are headed." The people in the vans may indeed cross
 2 the border, but driving someone to the border within the territory of Mexico is no
                                                                                       2
 3 more illegal than taking one of the four daily Greyhound buses from Tucson to
 4 Nogales in Arizona. Essentially the film crew found a town that caters to immigrant
                                                                                        4
 5 workers by providing supplies and a ride to the border, but the show presents it as
 6 if it is shocking and illegal. It is unclear however what the producers would expect
                                                                                        6
   the Mexican government to do in this situation.
                                                                                        7
       The fifth episode of the first season is entitled "City Under Siege" and focuses
 8
 9 on the differences between Nogales, Arizona and Nogales, Sonora. The episode 9
10 begins "Nogales, Arizona: a border town under siege" [image of a vehicle with a 10
11 machine gun mounted on the back]. A siege is the military blockade of a city with 11
12 the intent of conquering it. It is simply not an accurate description of Nogales 12
13 because the immigrants and smugglers moving through the area have no intention 13
   of conquering the city or even staying there. Instead they want to move past it as 14
15 quickly as possible. However, "siege" creates a useful narrative that represents the 15
16 US side as the victims of the border. The narrator continues:
                                                                                       16
17
                                                                                       17
18
                                                                                       18
        The twin cities share the same name, but little else. South of the fence the scene
19
        is one of stark poverty and severe overcrowding. With a population that is as
                                                                                       19
20
        many as 10 times as large, many are desperate to come north to the other side.
                                                                                       20
21
        The fence doesn't stop the people who try crossing over every day. It merely
                                                                                       21
22
                                                                                       22
        slows them down.
23
                                                                                       23
24 The episode describes the two sides of the border as "different worlds" three 24
25 times, which positions the US as part of the modern, civilized, and orderly world 25
26 and Mexico as not. In this version of the border, it is the critical line to prevent 26
   those uncivilized and potentially violent practices from entering the United States. 27
28 The siege metaphor contributes to the desired image of barbarians at the gate 28
29 attempting to overrun civilization.
30
       In the show, spillover violence from Mexico is treated as an unambiguous 30
31 fact as each episode emphasizes the disorder in Mexico and how it threatens the 31
32 stability of the United States. A supervisor at the port of entry explains that he 32
33 views the violence in Mexico as a threat on the US side: "Although much of the 33
   drug violence occurs in Mexico, it spills across the border into the US. There is 34
35 a lot of danger over here. At my house, I have a double deadbolt and I have six 35
   dogs." The officer states matter-of-factly that there is spillover violence at the 36
37 border but there is no evidence of it. In 2013, the US Congressional Research 37
38 Service reported that:
                                                                                       38
39
                                                                                       39
40
                                                                                       40
        U.S. federal officials have denied that the increase in drug trafficking-related
41
                                                                                       41
        violence in Mexico has resulted in a spillover into the United States, but they
42
        acknowledge that the prospect is a serious concern. ... CRS is unable to develop
                                                                                       42
43
         fact-based conclusions about trends in drug trafficking-related violence spilling
                                                                                       43
                                                                                       44
44
        over from Mexico into the United States. (Finklea 2013: 1)
```

9781472424549.indb 194 2/3/2014 12:28:08 PM

2

3 4

5

6 7

8

18 19

20

21

1 The cities of Juárez, Mexico and El Paso, Texas provide the strongest evidence 2 against the claim of spillover violence. Juárez, Mexico has been devastated by 3 the drug violence. In 2008 there were 1,600 murders, in 2009, 2,600 murders, 4 and in 2010, over 3,000 murders, which makes Juárez one of the most dangerous 5 cities in the world. El Paso is directly beside Juárez on the other side of the border 6 and the Rio Grande. Despite its proximity to the violence, El Paso only had five 7 murders in 2010, its lowest total in 47 years. In terms of overall crime rate, El Paso 8 was the safest city with a population over 500,000 people in the United States 9 in 2010 (El Paso 2011).

Despite the US government data on the lack of spillover violence and the 10 visual evidence on the show that most people who cross the border are unarmed 11 immigrants looking for work, "Border Wars" creates the perception that Mexico 12 is an ungoverned territory with an uncivilized population that does not respect 13 the rule of law. These ungoverned and uncivilized people represent a potentially 14 violent threat to both border towns like Nogales and to the civilized way of life in 15 the United States as a whole, which must be sealed off with a wall and patrolled by 16 whatever means are necessary, including the latest military technologies developed 17 for the battlefields of Iraq and Afghanistan.

19
20 Militaristic Language

21 Milliaristic Language

22 On paper, the role of the Border Patrol changed dramatically after the 9/11 22 23 attacks in the United States. While previously immigration and smuggling were 23 24 the main focus, after 9/11 terrorism prevention was elevated to the first priority 24 25 of the agency (US Customs and Border Protection 2005). As security practices 25 26 were reorganized, the Border Patrol was moved to the Department of Homeland 26 27 Security and the Border Patrol's guidelines were rewritten to emphasize its 27 28 role in preventing terrorism. The Border Patrol National Strategy (2005), while 28 29 conceding that the vast majority of people are "economic migrants," argues that 29 30 an "ever present threat exists from the potential for terrorists to employ the same 30 31 smuggling and transportation networks, infrastructure, drop houses, and other 31 32 support and then use these masses of illegal aliens as 'cover' for a successful 32 33 cross-border penetration." In 2004, Customs and Border Patrol Commissioner 33 34 Robert Bonner said after 9/11, "US Customs and Border Protection became the 34 35 nation's first line of defense against terrorist threats" (US Customs and Border 35 36 Protection 2004). 36

The show emphasizes the role the agents and officers play in preventing 37 38 terrorism. When agents find a tunnel under the border fence in the fifth episode of 38 39 season one, an agent remarks: "It could be for anything from drugs to terrorists 39 40 and weapons of mass destruction. We don't leave tunnels be." A customs officer 40 41 describes his duties at the border by saying "other than fighting terrorists," he 41 looks for smuggled drugs and fake identifications. Episode 4 introduces a Customs 42 43 officer who searches vehicles crossing the border as a member of the "Anti-43 44 Terrorism Contraband Enforcement Team."

9781472424549.indb 195 2/3/2014 12:28:08 PM

The terminology of war also pervades the show. Beyond the war metaphor 2 in the title and the siege metaphor for border towns, the show consistently uses 3 militaristic language to describe the activities of the Border Patrol agents and 4 the Customs officers. Customs and Border Protection is part of the Department 5 of Homeland Security and is a law enforcement agency, not part of the military. 6 The agents and officers are the equivalent of police officers, not soldiers. Their role is not to defend the United States from attack but rather to patrol the border 8 for violations of immigration and customs laws. Despite the official focus on 9 terrorism as priority number one for Customs and Border Protection, in practice, 10 most agents and officers spend their time as they had before chasing immigrants in 10 11 the desert and searching for drugs at ports of entry. Or sitting bored in their trucks 11 12 (Marosi 2011). Nevertheless, in "Border Wars" the narrator and the agents and 12 13 officers consistently describe their activities using the language of war.<sup>7</sup> 13 The first segments of most of the episodes in the first season include aerial footage 14 14 15 of the deserts along the border, which the narrator describes as a "battlefield." The 15 16 fourth episode of Season 1 shows Border Patrol agents beginning their shift; the 16 17 narrator states "It's 8am and a new shift begins at Border Patrol headquarters in 17 18 Nogales. Agents gear up to face illegal immigrants, drug traffickers and terrorists 18 19 [images of agents distributing machine guns]. Their battleground is 1,100 sq. miles 19 20 of unforgiving desert." 21 While the Border Patrol agents are out in the field pursuing people and tracking 21 22 them through the desert, the Customs officers at the port of entry are described in 22 similar terms. In episode five of the first season: 23 24 24 25 25 Narrator: At the port of entry, a new group of officers steps up to their mission. 26 Take on the hundreds of drivers who cross the border every day ... Supervisor 26 27 27 Mark Shanley also prepares his troops for battle. 28 28 29 29 Officer Shanley: Yesterday was a kick-ass day. A lot of good seizures, a lot of good imposters. Number one, always remember officer safety is paramount. Be 30 30 31 aware of your surroundings. The violence in Mexico is still there, it is still a 31 32 threat. All right? Let's be safe out there. 32 33 33 34 The language simply does not match the duties of these officers. For the most part, 34 35 they check the passports and ID cards of legitimate border crossers who are going 35 shopping or to work on the other side of the border. It is a routine, mundane job 36 37 that does not resemble a war or a battle in any way. 38 The language and many of the images of "Border Wars" create the perception 38 39 that the Border Patrol agents and the Customs officers are part of the military and 39 are fighting a war. Despite the fact that the duties of the agents and officers are 40 41 still law enforcement, the practice of border security has been militarized over 41 42 42 43 Indeed, the Fox News channel and website puts the heading "America's Third War" 43

9781472424549.indb 196 2/3/2014 12:28:09 PM

44 on any stories that refer to the Mexican drug cartels or the border.

44

1 the past 20 years. This includes the deployment of the military along the border 2 in form of National Guard troops and the acquisition of military technologies 2 3 developed for wars abroad in Iraq and Afghanistan. These technologies include 3 4 guns, surveillance technologies from night vision to high tech sensors, Blackhawk 4 5 helicopters, and unmanned Predator Drones. As the wars abroad wind down, it 5 6 6 appears that military technology industry is focused on converting these products 7 7 to border security uses (Gregory 2011). Indeed, "Border Wars" producer Nicholas Stein was one of two keynote 8 9 speakers at a major security industry convention in 2011. The report about the 9 10 speech in the organization's magazine noted the priceless publicity the show 11 provides for the industry: 11 12 12 13 13 He and his crew captured border patrol agents, ICE investigators and Coast Guard 14 14 officers employing a wide range of security equipment—including helicopters, 15 patrol aircraft, night vision equipment, mobile surveillance vehicles, Predator 15 16 Drones, X-ray machines, all-terrain vehicles, body scanning equipment, portable 16 17 fingerprinting devices and much more—as they portrayed the real-life challenges 17 18 confronting U.S. Government personnel along the nation's southern and northern 18 19 19 borders. ... The ratings for Borders Wars has been extraordinarily high, Stein 20 20 theorized, 'because of the enormous hunger our viewers have for a real sense 21 of what is going on down there.' 'Securing the U.S. border is a monumental and 21 22 22 Herculean task,' said Stein. His series Border Wars is striving to present that never-23 ending, heroic struggle 'at the granular level,' he explained. (Goodwin 2011) 23 24 24 25 The repetition of the militaristic language and the references to terrorism and 25 26 weapons of mass destruction legitimate the expensive and aggressive practices at 26 27 the border 27 28 28 29 The Dehumanization of the Immigrants and 29 30 the Valorization of Border Patrol Agents 30 31 31 32 The fifth theme that reoccurs in the show is the simultaneous dehumanization 32 33 of immigrants and valorization of the Border Patrol agents as humanitarian aid 33 34 providers. These two representations map the good and evil binary that pervades 34 35 the discourse of the war on terror onto the categories of the Border Patrol agents 35 36 and the foreign immigrant other. "Border Wars" humanizes the agents through 36 37 the depiction of casual interactions during the show. The immigrants crossing 37 38 the border are more elusive and often appear as blurry, pixilated faces, which 38 39 is ostensibly done to protect their privacy. The resulting visual image, however, 39 40 goes beyond simply protecting privacy because it simultaneously implies guilt 40 41 and dehumanizes the immigrant as a faceless other. Eyes and facial expressions 41 42 are extremely important for eliciting sympathy and for judging intentions. When 42 43 those are missing, it is much easier to assume all of the people detained are more 43 44 than likely in the country illegally and possibly a violent threat. 44

9781472424549.indb 197 2/3/2014 12:28:09 PM

9

19

29

38

39

40

41

The Border Patrol agents also use dehumanizing language to describe 2 immigrants. For example, segments shot from the Black Hawk helicopter often show immigrants in short, shaky clips as they are running in the desert. Rather 4 than referring to them as people, immigrants, or suspects, the Border Patrol uses 5 the term "bodies." In one episode you hear the pilot say "Ok, we got visual on the bodies." In another, "Everybody is running. We have your bodies." Although there are many deaths in the desert and many bodies recovered, here they are referring to living people, but in a clearly dehumanizing way.

2

8

39

40

"Border Wars" emphasizes the environmental dangers of the Sonora Desert 9 10 along the border in Arizona, which result in many dead bodies. The Border Patrol 10 11 finds about 400 per year despite a decline in total apprehensions. While in 2000 11 12 there were 1.6 dead bodies recovered per 10,000 apprehensions, in 2009 the rate 12 13 climbed to 7.6 dead bodies per 10,000 apprehensions (Haddal 2010).8 The increase 13 14 is partially due to a decline in total apprehensions, but the main reasons are the new 14 15 border fence, the substantial increase in the number of agents patrolling the border, 15 16 and the changes in enforcement techniques. Easier routes between populated areas 16 17 are now closed off, forcing immigrants to use longer and more dangerous routes 17 18 through the desert.

The show, however, ignores the role of the Border Patrol and the border fence 19 20 in funneling people to these dangerous areas and instead holds up the agents 20 21 as valiant rescuers that save lives. The first episode of Season 1 describes the 21 22 section the Sonora Desert near Nogales as a parched, rugged, and dangerous 22 place. The voice-over states: "Some call it the devil's highway because it is 23 24 littered with the bones of those who thought they saw an easy way into the US 24 25 and ran afoul of the elements. If it weren't for the search and rescue units like 25 26 [Agent] McClafferty's, the death toll would be even higher." Every episode of the 26 27 first season includes footage of the agents providing water and medical care to 27 28 tired and thirsty immigrants.

The result is that Border Patrol agents, despite having all of the weapons 29 and military gear, are humanized and made out to be caring individuals who are 30 doing their job by helping people. Not only are they bravely facing terrorists 31 32 and drug smugglers, they are also saving lives of poor unfortunate people that 32 33 the show emphasizes were abandoned by their wily and unreliable guides. 33 34 The immigrants, conversely, are either shown in shaky dark images running or 34 35 handcuffed with their faces blurred. As with many geopolitical narratives, the 35 absences and erasures in "Border Wars" are as significant as what is actually 36 portrayed on the show. 37 38

These numbers refer to bodies found by the Border Patrol. Undoubtedly there are many more deaths that go unreported. The ACLU estimated that there were 5,000 deaths 42 between 1994 and 2009 due to the funnel effect that directs immigrants to more dangerous 43 44 44 locations (Jimenez 2009).

9781472424549 indb 198 2/3/2014 12:28:09 PM

1	Conclusion: Making the Border in a TV Studio	1
2		2
3	Although at first the war metaphor seems apt for "Border Wars" when compared	3
4	to other shows like "Storage Wars," "Parking Wars," or "Cupcake Wars," the	4
5	militaristic language is far more problematic precisely because the border does	5
6	seem to resemble a war. The viewer knows that wars involving cupcakes are	6
7	hyperbole and is in on the joke. When the viewer sees the machine guns, Black	7
	Hawk helicopters, and Predator Drones patrolling the US-Mexican border it is not	8
9	a joke at all and the perception that it is a war is strengthened. The confident and	9
	authoritative voice-over, the constant repetition of images of war making devices,	10
	and the use of fear-inducing hypothetical statements leave the viewer with the	11
12	strong impression that these extremely aggressive tactics are indeed necessary.	12
13	Borders provide a unique challenge for the practice of sovereignty in a	13
	territory because just beyond the borderline lies another sovereign state with its	14
	own laws and enforcement regimes. Consequently, borders are critical places to	15
	impose authority because they represent the first opportunity to identify, classify,	16
	and organize the people and things entering the states territory. All contemporary	
	sovereign states have special laws that recognize the importance and challenges of	
	this role and give border agents expanded authority to monitor the area and stop	
	people who could potentially be a threat to the state. The US–Mexico borderlands	
	is a place with a long history of the expansion and (re)-territorialization of	
	US sovereignty through war, the coerced sale of land, the settlement of Anglo	
	populations, the re-signification of the landscape, and now through aggressive	
	and exceptional border enforcement practices. The sovereignty of the state over	
	these lands is not a finalized thing, but rather is reproduced through the daily	
	practices of the Border Patrol and the representation of that space through media. Resistance to the suspension of rights and the militarization of the borderlands is	
	defused through the banalization of war on TV, through reminders that there are	
	wars all around us, and through representations of the border—and the state on the	
	other side—as dangerous, chaotic, and a threat to a civilized way of life. "Border	
	Wars" legitimates the border as a site for the performance of sovereignty and the	
	militarized Border Patrol as a legitimate element of the practice of sovereignty	
	in the state's territory. It also obscures the fact that the border is only one facet	
	of complicated immigration and drug transportation networks. These networks	
	stretch from South America, through Mexico and the border, and end up in the	
	interior of the US. On the show, however, the border is emphasized and the huge	
	market in the US for drugs and the factors that shape immigration decisions are	
	hidden (Heyman 2008).	38
39	The images and narratives in "Border Wars" attempt to bring clarity to a range	39
40	of events, objects, and groups that are located in the borderlands (Castells 2010).	40
	The border's complex history of land dispossession, inequality, labor recruiting,	41
	and corruption is boiled down to simple language and images. It is a "game of	42
43		43
44	9 Thanks to Joshua Kurz for suggesting these implications.	44

9781472424549.indb 199 2/3/2014 12:28:09 PM

1 cat and mouse" where law breakers are brought to justice and even have their 2 lives saved by the valiant US Border Patrol. For viewers, the images of "Border 3 Wars" define Mexico as an uncivilized and violent place: as the show reiterates, 4 "a different world." They define the borderlands as a dangerous place where every 4 5 trail is a smuggling route, every encounter is potentially dangerous, and everyone 6 in that space is a suspect until they can prove they are not. They create the image of the Border Patrol agent as a patriotic, brave, and compassionate human being 8 who does everything possible to protect "us" from "them." They create the still-9 blurry image of the immigrant as poor, helpless, gullible, and unsophisticated. 10 They create the image of the smuggler as a "cartel foot soldier" who is armed 10 11 and willing to do anything to protect their load. The show fills in the details that 11 12 confirm a series of assumptions about who is doing what along the border. The 12 13 producers use various cuts, sound and visual effects, and tension building devices 13 14 to deliver a clear, coherent, thrilling, and, in the end, heartwarming story of the 14 15 border and the Border Patrol every week. 16 Nevertheless, the US-Mexico border is not a drama produced in a television 16 17 studio but rather is a real space inhabited by real people. It is here, at this disjuncture, 17 18 that the story of "Border Wars" is written. Despite the best effort of the producers, 18 19 and officials at the Border Patrol itself, to create a clean picture of right and wrong 19 20 and good and evil at the border, an alternative formulation persistently creeps 20 21 into this reality show. Although the promotional material, the lead-ins to each 21 22 episode, and the set-ups for each segment create a sense of foreboding, danger, and 22 23 imminent threat, the conclusions to each segment never live up to this potential 23 24 and often paint a completely different picture of who is crossing the border and 24 25 why. Here we see regular people, families, and long-time residents of the US who 25 26 simply want to make a better life. We see people who are willing to cross through 26 27 harsh deserts to go to work because other easier routes were closed by the Border 27 28 Patrol. We see a woman who went back to Mexico to be with her dying father. 28 29 We see a family trying to find a better home for their children. We see people who 29 30 pose no threat at all to the agents, but rather are deeply afraid of the helicopters 30 31 and guns of the Border Patrol. The desert is not a battleground, the border is not 31 32 ground zero of a war, there is not a siege of Nogales, and there are not cartel foot 32 33 soldiers. So far, there have not been any terrorists. What the show depicts is a 33 34 law enforcement agency with overwhelming and disproportionate military force 34 35 deployed against a "problem" that could almost certainly be solved in cheaper, 35 36 more humane ways. In "Border Wars," there are two competing stories of the 36 37 border; which image remains in the viewer's mind is an open question. 37 38 38 39 39 40 References 40 41 41 42 Ackleson, J. 2005. Constructing Security on the US-Mexico Border. Political 42 43 Geography, 24(2), 165-84. 43

9781472424549.indb 200 2/3/2014 12:28:09 PM

44

Border Wars 201

1	Anderson, B. 1991. Imagined Communities: Reflections on the Origin and Spread	1
2	of Nationalism, 2nd Ed. London: Verso.	2
3	Andreas, P. 2009. Border Games: Policing the US-Mexico Divide. Ithaca: Cornell	3
4	University Press.	4
5	Castells, M. 2010. The Power of Identity, 2nd Ed. Malden, MA: Wiley-Blackwell.	5
6	Cavanaugh, M. and Heilbrunn, S. 2010. Behind the Scenes of National Geographic's	6
7	Border Wars Documentary. These Days. [Online]. Available at: http://www.	7
8	kpbs.org/news/2010/jan/05/border-wars/ [accessed: June 5, 2013].	8
9	Coleman, M. 2003. The Naming of "Terrorists" and Evil "Outlaws": Geopolitical	9
10	Placemaking After 11 September. <i>Geopolitics</i> , 8(3), 87–104.	10
11	Coleman, M. 2005. U.S. Statecraft and the U.SMexico Border as Security/	11
12	Economy Nexus. <i>Political Geography</i> , 24(2), 185–209.	12
13	Dodds, K. 2001. Political Geography III: Critical Geopolitics After 10 Years.	13
14	Progress in Human Geography, 25(3), 469–84.	14
15	Dunn, T. 2009. Blockading the Border and Human Rights: The El Paso Operation	15
16	that Remade Immigration Enforcement. Austin: University of Texas Press.	16
17	El Paso, City of. Website. 2011. Available at: www.elpaso.gov [accessed: June	17
18	5, 2013].	18
19	Fairclough, N. 1995. Critical Discourse Analysis. London: Longman.	19
20	Finklea, K. 2013. Southwest Border Violence: Issues in Identifying and Measuring	20
21	Spillover Violence. Washington, DC: Congressional Research Service.	21
22	Foucault, M. 1971. The Order of Things: An Archeology of the Modern Sciences.	22
23		23
	Foucault, M. 2002. Archeology of Knowledge. New York: Routledge.	24
25	Goodwin, J. 2011. GovSec 2011: Nicholas Stein, producer of "Border Wars,"	25
26		26
27	8 8	27
	Goffman, E. 1979. Gender Advertisements. New York: Macmillan.	28
	Gregory, D. 2011. The Everywhere War. <i>The Geographical Journal</i> , 177(3), 238–50.	29
	Haddal, C. 2010. Border Security: The Role of the Border Patrol. Washington,	
31	DC: Congressional Research Services.	31
	Haddal, C., Kim, Y., and Garcia, M. 2010. Border Security: Barriers along the	
33		33
	Heyman, J. 1998. State Effects on Labor Exploitation: the Ins and	
35		
36		36
	Heyman, J. 1999. Why Interdiction? Immigration Law Enforcement at the United	
38	9 , ( ),	38
	Heyman, J. 2008. Constructing a Virtual Wall: Race and Citizenship in U.S.–Mexico	
40		40
	Heyman, J. 2009. Trust, Privilege, and Discretion in the Governance of the	
42		
43		43
44		44

9781472424549.indb 201 2/3/2014 12:28:10 PM

1	Heyman, J. and Ackleson, J. 2009. United States Border Security after 9/11.	1
2	Border Security in the al-Qaeda Era, edited by Winterdyk, J. and Sundberg,	2
3	K. New York: CRC Press, 37–75.	3
4	Jimenez, M. 2009. Humanitarian Crisis: Migrant Deaths at the US-Mexico Border.	4
5	San Diego: American Civil Liberties Union.	5
6	Jones, R. 2009. Categories, Borders, and Boundaries. Progress in Human	6
7	Geography, 33(2), 174–89.	7
8	Jones, R. 2012. Border Walls: Security and the War on Terror in the United States,	8
9	India, and Israel. London: Zed Books.	9
10	Lytle Hernandez, K. 2010. Migra! A History of the US Border Patrol. Berkeley:	10
11	University of California Press.	11
12	Marosi, R. 2011. April 21. Plunge in Border Crossings Leave Agents Fighting	
13	Boredom. Los Angeles Times. [Online]. Available at: http://articles.latimes.	
14	com/2011/apr/21/local/la-me-border-boredom-20110421 [accessed: June 5,	14
15	2013].	15
16	Müller, M. 2010. Doing Discourse Analysis in Critical Geopolitics. L'Espace	16
17	Politique, 12, 1–21.	17
18	Nevins, J. 2010. Operation Gatekeeper and Beyond: The War on "Illegals" and	18
19	the Remaking of the US-Mexico Boundary. New York: Routledge.	19
20	Ó Tuathail, G. 1996. Critical Geopolitics: The Politics of Writing Global Space.	20
21	Minneapolis: University of Minnesota Press.	21
22	Ó Tuathail, G. 2002. Theorizing Practical Geopolitical Reasoning: the Case of the	
23	United States Response to the War in Bosnia. <i>Political Geography</i> , 21(5), 601–28.	
24	US Customs and Border Protection. 2004. Frontline Defense Against Terrorism is	
25	Priority Mission as US Customs and Border Protection Commemorates One-year	
26	Anniversary. March 1. [Online]. Available at: http://cbp.gov/archived/xp/cgov/	
27	newsroom/news_releases/archives/2004_press_releases/032004/03022004.	
28	xml.html [accessed: June 5, 2013].	28
29	US Customs and Border Protection. 2005. National Border Patrol Strategy.	
30	Washington, DC: US Border Patrol.	30
31		31
32		32
33		33
34		34
35		35
36		36
37		37
38		38
39		39
40		40
41		41
42		42
43		43
44		44

9781472424549.indb 202 2/3/2014 12:28:10 PM

1	Chapter 10	1
2	Latin American Borders on the Lookout:	2
4		4
5	Recreating Borders through Art	5
6	in the Maraegul	6
7	in the Mercosul	7
8	Anne-Laure Amilhat Szary	8
10	•	10
11		11
12		12
13		13
14	Do Latin American borders exist? This provocative question can be useful to make	14
	my point and install the argument of this text. Of course, Latin American countries	
	emerged as modern nation states endowed with borders, which began to be traced	
	as international limits, first with the separation of the two Iberian empires and	
	then with the nineteenth-century decolonization process. Remarkably, however, territory does not play the same role in the "Extreme Occident" (Rouquié 1987),	
	which this part of the Americas represents, as in the old Western world. Indeed, if	
	territory building chronologically represents the first step of stato-genesis (nation-	
	building only came thereafter, once the borders had been drawn on maps), after	
	a very nationalist nineteenth century, borderlands were soon evacuated of spatial	
24	imaginaries. This is partly due to the fact that they lay in scarcely populated regions	24
	where the detail of their demarcation was of no essential interest to the capital	
	and they rather appeared as frontiers, full of opportunities (Perrier Bruslé 2007).	
	We will come back to the legacy of this regional history which does not exclude	
	violence and war in the process of boundary-making, but which conditions border	28 29
30	narratives, offering Latin American borders an exceptional status.  It is never simple to pretend to examine a continent's borders as if they	
	possessed unified characteristics. This point is underscored by the case of Latin	
	America, which is separated from its northern counterpart not by an isthmus but	
	rather by the Mexico-US border. "Latin America" is born of the encounter of a	
	political project based on strong cultural power relations and can be described as	
	a strong "idea" (Mignolo 1991) that is rooted largely in alterity. The dominant	
	discourse has long been a credo in "mestizaje"/"mestiçagem" (Gruzinski 1999), a	
	term resembling the US term "melting pot" since it was, in Spanish or Portuguese,	
	explicitly about interbreeding and the mixture of bloods. Paradoxically, as hybridity has become a new paradigm to conceptualize globalization, "mestizaje"	
	lost political ground since the quincentenial of Columbus' voyage. The post-	
	1992 historians strived to show how racism led to a long-lasting political and	
	social exclusion in the region through a process of domination which was for	
	centuries hidden by the belief in the virtues of intermixture (of plants, techniques,	
	etc.). If we define borders as places where alterity has to be confronted (Amilhat	

9781472424549.indb 203 2/3/2014 12:28:10 PM

1 Szary 2012a), their understanding therefore highly depends of the segregation 2 versus integration processes that play out where a border works. The analytical 2 3 context of contemporary Latin American borders must therefore be postcoloniality, 3 4 while not overlooking ongoing global processes that continue to shape them. 4 5 Postcoloniality allows us to link global domination processes with the challenging 5 6 attitudes of Latin American elites towards the descendants of indigenous groups 7 that persist to this day on the continent. Borders in Latin America have long been shaped by both local politics and external powers that regularly brought in arms, war alliances, conflict resolution arbitration, and all the ideology to sustain these. 9 10 What I offer here is a focus contemporary local artists and art promoters who 10 put borders at the core of their endeavors over the last decade. I also suggest that 11 12 this outburst of creativity could be seen as a precursory sign of a switch in regional 12 13 border narratives. Creative actors cannot be considered to be representative of their 13 14 fellow citizens, but they have the power to express their representations in a way 14 15 that possesses a strong power of conveyance. I will discuss here the emergence of 15 16 "border art" and analyze it according a methodology elaborated through research in 16 17 other continents (Amilhat Szary 2012b, 2012c, forthcoming). My epistemological 17 guiding line lies in the performing power of visual arts on the border. The artwork 18 not only reflects a spatial reality: it operates in both the representational and non- 19 20 representational (Thrift 2008) modes. The artists design the place that they work 20 21 with, in a totally relational process, through the mobilization of aesthetic power. As 21 22 a sensitive object, the artwork not only conveys the artist's explicit representation 22 to the audience, but is also liable to provoke original feelings within the person who 23 24 becomes acquainted with it. This aesthetic dialectic makes them both co-producers 24 25 of the border reality. It is therefore not very pertinent to analyze art production in 25 26 conflictive places only as resistance processes: even when denouncing a situation, 26 27 they mediate it in a way that partly contributes to its reproduction. It is not possible to 27 28 consider this relation between Latin American borders and visual arts exhaustively, 28 29 neither in terms of covering all of the dyads nor regarding the national origin of 29 artists. I have chosen to focus on the emergence of border concerns and art projects 30 at the heart of the continent, analyzing how the Mercosul Biennial—an art fair that 31 32 began in 1996 in Porto Alegre, Brazil—has contributed to this process. The next 32 33 section provides additional context on the status of borders in Latin American spatial 33 imaginaries, and it is followed by an examination of the recent emergence of borders 34 35 within the Bienal do Mercosul exhibitions, an art event which has accompanied the 35 restructuring of the region around the claim for centrality on behalf of Porto Alegre. 36 The final section analyzes Marina Camargo's work, a young Brazilian artist who 37 displayed an installation entitled "Tratado de Limites" (Boundary Treaty). 38 39 39 40 40 41 Bringing Borders Back into Latin American Spatial Imaginaries 41 42 42 43 When considering Latin American territorial issues, resource management or 43

9781472424549.indb 204 2/3/2014 12:28:10 PM

44 urban inequalities usually first come to mind. The Latin American region offers an 44

2

3

4

5

6 7

8

9

10

11

1 example of what appear to be non-conflictive and non-problematic borders: during 2 the twentieth century, in most cases, for the Latin American armed forces, the 3 enemy lay within national borders. This obviously has to be nuanced. In the Latin 4 American case, two factors combine to present a border panorama which is indeed 5 quite homogeneous, if not as peaceful as imagined. First, political limits were 6 drawn primarily in areas with very low population densities. Second, they were 7 designed in the course of a process which implied border delineation from a great 8 distance in time and space, which led Michel Foucher to describe them as "meta-9 borders" (Foucher 2012 [2007]). Both factors are the result of the colonial process 10 to which the continent was subjected beginning with the arrival of Europeans in 11 the Americas (Gruzinski 2004).

12 The two empires that competed to establish their rule did not need to immediately 12 13 fight for the land between them: upon the return of Columbus to Europe, Spain and 13 14 Portugal resorted to Papal arbitration to set up a just sharing process of the "new 14 15 world." Pope Alexander VI signed, along with representatives from both countries, 15 16 a treaty in 1493 in the small town of Tordesillas that split the space of conquest in 16 17 two. In a very modern way, the supreme pontiff resorted to tracing a line on a map, 17 18 vertically, 100 miles from the western-most position known at the time. Portuguese 18 19 possessions were to expand east of the line, Spanish ones over its other side. The 20 existence of such a geometric division of sovereignty is much more significant 20 21 than the location of the limit (which moved various times as the actual size of the 21 22 new continent was determined and the Portuguese did their best to maintain an 22 23 equal share of land). The term "meta-border" was inspired by the fact that a border 23 24 was drawn before the lands it divided were known. In a sense, a great majority 24 25 of subsequent colonial border making also resulted in meta-borders, since they 25 26 were designed without field demarcation and according to international and newly 26 27 emerged national power balances that did not take local forces into account. The 27 28 period of Latin American independences in the eighteenth and nineteenth centuries 28 29 contributed to the fact that Latin America could be described as a continent of 29 30 formal limits. Indeed, an international principle was then adopted (at the Angostura 30 31 Congress of 1819, held under the presidency of Bolivar) that later took the name 31 32 of its first Latin words, *Uti Possidetis*, that required the international borders of the 32 33 newly created states to respect previous colonial limits. 33

Common interpretations of the invention of Latin American borders argue that 34 35 they emerged in a context of great territorial stability. However, the principle of 35 36 *Uti possidetis* was not followed as borders were being drawn, and upon closer 36 examination one realizes that Latin American borders are not the direct legacy of 37 38 division of the continental space created by the Iberian empires (the latter having 38 9 pushed their frontiers as much as they could, in a territorial rivalry which was very 39 40 sensitive in the "gaucho" area where Porto Alegre lies). While the capitals of new 40 41 Latin American states were often the same old centers of colonial power, this does 41 42 not hold true for their peripheries. A detailed analysis by Foucher (1991) shows 42 43 that, in fact, only 30 percent of international borders followed lines existing prior 43 44 to the nineteenth century, while 10 percent were delimited after the opening of the

9781472424549.indb 205 2/3/2014 12:28:11 PM

31

39

40

41

Panama Canal in 1914. This implies that the vast majority of them (60 percent) were 2 defined between 1800 and 1914; that is to say after the independences and as the 2 result of adjustments made by the new states rather than through a colonial legacy. 4 This was due to both a lack of precision in colonial limits, which had seldom been 4 5 formally demarcated, and to their multiplicity (viceroyalties, audiences, general captaincies, provinces, and gobernaciones or comarcas). The determination of the 7 states' limits of the ex-Spanish Empire territories and Brazil was therefore based on a pragmatic adaptation of the principles described above, known as de facto "uti possidetis." The negotiation was based on the land by then occupied by the 10 Portuguese, who had greatly expanded their area of influence in the Amazon basin, 10 and through conflict between the new states. One could claim that nationalism was 11 12 more completely built in South America than in Europe, because of the erasing of 12 previous cultures. Thus Latin American border-making was not as peaceful as often 13 14 claimed. The region of focus in this chapter is indeed the place where the Spanish 14 15 and Portuguese crowns met and fought, over the possibility of the existence of 15 16 Uruguay as an independent country. However, many conflicts did not turn into 16 17 wars due to a common practice of resorting to external mediation. The continent's 17 18 borders can be described as the product of a marginal remaking of colonial contents, 18 sometimes exacerbating it and sometimes devising transitional agreements. 19 20

Once established, there were few significant disputes at Latin American 20 21 borders with the exception of irredentist claims such as Bolivia's regarding 21 22 access to the sea lost to Chile. This lack of conflict is the result of the borders' 22 locations: most passed through sparsely inhabited areas where the people who 23 actually came into in contact with them have long been forgotten in nationalistic 24 25 historiographies. From central regions of the new states, border areas were treated 25 26 as peripheries with potentially abundant resources. In the case of the Pampas, both 26 Urugayan and Brazilian authorities had active borderlands policies, sending new 27 28 immigrants to establish localities on both side of the border. Moreover, a tradition 28 of great mobility existed among the descendants of the pre-Hispanic populations, 29 at various scales. 30

Recent scholarship has identified other processes such as regional integration 31 32 narratives progressing together with rebordering issues at the Latin American 32 33 borders (Amilhat Szary 2007). The security turn, which shaped much of global 33 politics since 2001, contributed to the globalization of border management issues 34 35 (Brunet-Jailly 2007) and resulted in a new emphasis on borders in Latin America. 35 36 The simultaneous launching of two border programs in Brazil and Chile involving 36 37 high-technology is symptomatic of the securitization of borders, although the 37 two programs operate at different scales. Brazil launched a massive project in 38 July 2011 called SISFRON (System for the Surveillance of the Frontier)<sup>1</sup> at a 39

9781472424549 indb 206 2/3/2014 12:28:11 PM

SISFRON is intended to complement the already existing System for the Surveillance  $^{41}$ of the Blue Amazon (SISGAAZ), a coastal surveillance program from the Brazilian Navy. These two new programs would build on the SIVAM (System for Vigilance of Amazonia) 43 44 program established nine years before by the Brazilian Air Force and Waltham (Raytheon Co.). 44

2

3 4

5

6 7

8

9

10

11

27

28

29

30

44

1 total cost estimated to be on the order of US\$6.3 billion by 2019. In October of 2 the same year, Chile initiated the Plan Frontera Norte, a regional scheme slated 3 to cost \$70 million through 2014. Both are technology driven policies based 4 on satellite surveillance, new planes, unmanned aerial vehicles, and unattended 5 ground sensors, all of which are intended to add additional layers of coverage with 6 few new human resources. They relay information from the ground to hasten the 7 building of integrated border facilities, to render goods monitoring and people's 8 crossings more easily tracked through biometrics and tagging. These are ambitious 9 goals and elusive proposals given the relatively low number of border crossing 10 points (31 for the whole of Brazilian territory) and the length of the borders. In this 11 context, the "openness" of Brazilian borders has rapidly switched connotations. 12 In Brazil, a dedicated Commission at the Congress (Subcomissão Especial 12

13 para Acompanhar as Ações de Proteção às Fronteiras) within the Foreign Affairs 13 14 and Defense Commission was launched in 2011 to promote the rebordering 14 15 agenda which resulted the same year in the promulgation of a "National Strategy 15 16 for the Borders," ENAFRON, by the Brazilian Government. This move formalizes 16 17 the government's rising interest in border control which had previously led the 17 18 National Integration Ministry to conduct a full diagnosis of its border lands (Brasil, 18 19 Ministério da Integração Nacional, 2005). This project was run by RETIS, a team 19 20 of geographers under the leadership of Lia Osorio Machado at the Geography 20 21 Department of the Rio de Janeiro Federal University (http://www.retis.igeo.ufrj. 21 22 br). RETIS has successfully developed networks throughout the country, notably 22 23 around Adriana Dorfman's work on smuggling at the Rio Grande do Sul University. 23 24 The rising number of publication from this team attests to the emergence of a 24 25 scientific approach to borders in Latin America, while the growing budgets signify 25 26 that public opinion favors investing in a relatively new border monitoring project. 26

## 29 Borders, a Rising Issue at the Bienal do Mercosul<sup>2</sup>

27

28

30 31 This section analyzes the recent evolution of border imaginaries through the 31 32 emergence of this territorial dynamic at the Mercosul Biennial, a visual arts show 32 33 held in Porto Alegre, Brazil. The first Mercosul Biennial, organized in 1996, five 33 34 years after the official creation of the South American common market, and the 34 35 year following its implementation, was a formidable challenge. São Paulo had 35 36 already held its own biennial, which meant that a second Brazilian contemporary 36 37 art event had to position itself in light of the first. Their common point was their 37 38 location in the country's most economically powerful cities, not in the political 38 39 capital of Brasília, thus inscribing art within a valorization process of global 39 40 cities, along the lines of Florida's work on creative cities (Florida 2002). More 40 41 than just indicating that art is a powerful market that intersects with other sectors, 41 42 42

43 43 According to the language they use, the spelling of event name varies: Biennial in 44 English, Bienal do Mercosul in Portuguese, Bienal del Mercosur in Spanish.

2/3/2014 12:28:11 PM 9781472424549 indb 207

the biennials illustrate how local leaders can promote cultural action in order to promote their cities.

2

The eighth biennial art fair was held in Porto Alegre in 2013, underlining 3 3 4 the success of the initial bid of 1996, which was a two-fold one. Hosting a 5 contemporary art fair meant that Porto Alegre was positioning itself as a global city, 6 since mainstream rankings such as Peter Taylor's Globalization and World Cities 7 Group at Loughborough University first ranking of world cities only included a handful of Latin American metropolises (Beaverstock, Smith, and Taylor 1999). The name also attempted at grab a central position within the emerging regional 9 10 bloc of Mercosul (Mercosur in Spanish) since Porto Alegre was so close to the 10 Argentinean Border. "In a laudable strike against regional chauvinism, they decided 11 12 to take the southern cone of South America as their cultural area, taking the name 12 13 of the recently establish trading block, Mercosul, as their frame of reference," 13 14 wrote Gabriel Pérez-Barreiro in the tenth-anniversary catalogue (Morgan, 14 15 Paternosto, and Pérez-Barreiro 2007: 182). The chief curator of that sixth Biennial 15 16 wrote: "While this term was not without its problems, considering the failure of 16 17 Mercosul to create effective regional integration, and the invisibility of this term 17 18 outside South America, it did set an area for action that was both regional and 18 international" (Pérez-Barreiro in Morgan et al. 2007: 182). By highlighting the 19 poorly considered balance of the free-market zone, the curator stresses the much 20 greater reach of the Biennial. It may not be completely accurate to state that the 21 22 Mercosul treaty was not reaching its goals after 10 years of existence, since it had 22 by then succeeded in stabilizing Argentine-Brazil relations, produced a series of 23 24 bilateral agreements, notably with the European Union, and increased both the 24 25 internal (economic interdependence) and external trade of the bloc. Although a 25 26 Parliament had just been created in 2005 at the time of the sixth Biennial (tenth- 26 anniversary edition), the Mercosul common market bloc was perceived as a distant, 27 28 economically oriented construction, with very little impact on citizens' lives.

Taking contemporary art from one Brazilian economic capital to another 29 entailed reorienting the perspective on the displayed art. If São Paulo remained 30 31 the country's conduit to international art markets, presenting works that were 31 32 interconnected to the vast network of global contemporary production, the art 32 33 event in Porto Alegre needed to express a different relation to space. Describing the 33 contents of his exhibit, curator Pérez-Barreiro wrote, coming back to the original 34 35 objectives of the Porto Alegre project: "The curator of the 1st Mercosur Biennal, 35 36 Frederico Morais, took the challenge to organize and structure an alternative and 36 non-Eurocentric history of Latin American art, describing ideological vectors into 37 38 which art from different Latin American countries were placed" (Pérez-Barreiro 38 39 in Morgan et al. 2007: 182). Bringing contemporary art out of São Paulo certainly 39 40 made an artistic statement. However, once the first Mercosur Biennal was finished, 40 the following editions were disappointing to a geographer's eye, since they 41 42 gradually left aside this project of locating aesthetic production within a global/42 43 local perspective, drifting towards more classic exhibition choices, where mainly 43 44 Brazilian artists were presented together with those of some Mercosul countries. 44

9781472424549 indb 208 2/3/2014 12:28:11 PM

```
1 Notwithstanding the connections that could have been made between the art and
                                                                                         1
 2 the place where they were displayed, it was clear that "Porto Alegre today has
                                                                                         2
 3 probably had more exposure to Latin American art from more countries than any
                                                                                         3
 4 other city in Latin America" (Pérez-Barreiro, in Morgan et al. 2007: 183), Cultural
                                                                                         4
                                                                                         5
 5 components such as history or language were at the forefront of the curatorial
 6 effort, together with the gradual opening to non-Mercosul, and even non-Latin
                                                                                         6
                                                                                         7
 7 American artists.
       After 10 years of existence, the 2005 Porto Alegre Biennial was facing some
                                                                                         8
 8
 9 organizational issues which required a redefinition of its purpose. This meant
                                                                                         9
                                                                                        10
10 making its multi-scalar spatial relations more explicit:
11
                                                                                        11
12
                                                                                        12
        While the leaders of the biennial were keen to expand the geographic range of
        the biennial and further internationalize it, the context for this decision was the
                                                                                        13
13
                                                                                        14
14
        saturation of international biennials all over the world over the last decade, and
15
        the relative similarity among them. The pre-existing regional structure of the
                                                                                        15
16
        biennial had simultaneously limited its range and protected it from becoming
                                                                                        16
17
        another stop on the international contemporary art circuit. (Pérez-Barreiro in
                                                                                        17
18
                                                                                        18
        Morgan et al. 2007: 183)
19
                                                                                        19
20 A decisive curatorial choice was made in order to provide of an "intermediate 20
21 model" that would not rely on the duality of "national representation on one hand 21
22 or global consensus on the other." The decision taken by the board was to head for 22
23 a multi-curator event that could expand to a greater number of locations in the city. 23
24 This also constituted a potential opening for a larger and more diverse audience, 24
25 since "This question [...] implicitly contained the issue of who the biennial should 25
26 serve, a local or international audience? By truly serving a local audience, could 26
27 the biennial establish a new model or paradigm that would thus also distinguish it 27
28 in the international arena?" (Pérez-Barreiro in Morgan et al. 2007: 183). The goal 28
29 was achieved by hiring for the first time a non-Brazilian head curator who was 29
30 tasked with deconstructing the link between art and space that the first Mercosul 30
31 had begun to establish in favor of something more original. Gabriel Pérez-Barreiro 31
32 suggested a local focus to tackle the postmodern figure on in-betweenness. By 32
33 drawing on the metaphor of the "third bank of the river," the title of a famous 33
34 short story by Brazilian author João Guimarães Rosa,<sup>3</sup> he suggested "a radically
35 independent space, a space free of dogma or imposition, a place of observation"
36 (Pérez-Barreiro in Morgan et al. 2007: 183):
                                                                                       36
37
                                                                                       37
38
        What if the artist rather than the national curator or the diplomat were allowed
                                                                                       38
39
        to draw the map? The challenge would be to find a model that was still rooted
                                                                                       39
        in the Mercosur region, but that was not limited by it. The solution was to
40
                                                                                       40
41
        discuss a biennial from rather than of Mercosur. (Una bienal desde, a partir del
                                                                                       41
42
        Mercosur) (ibid.)
                                                                                       42
43
                                                                                       43
                                                                                       44
44
          From his 1962 collection of fantastic short stories, Primeiras Estórias.
```

9781472424549.indb 209 2/3/2014 12:28:12 PM

39 40

41

This introduction of relational thinking within the contemporary art project 2 allowed him to split the Biennial into various interdependent projects bearing very 2 geographic titles. The Conversa exhibition, for example, allowed Mercosul artists 4 to invite fellow creators, based on thematic and creative affinities rather than places 4 5 of origin, whereas the Zona Franca section relied on curators' choices. "[They] had 5 6 to be freed from their traditional role of representing their countries, and be given the freedom to work on each project without limiting the geographical range of their choices" (Pérez-Barreiro in Morgan et al. 2007: 184), with a very specific mission, that of initiating *in situ* creation. 10 It was not by coincidence that the place chosen to bring the invited artists 10

11 to propose a new work for the sixth Biennial in 2007 was the *Três Fronteiras*, 11 12 the tripartite border zone between Brazil, Argentina, and Paraguay, a site that 12 13 symbolized Mercosul's diversity and complexity. Ticio Escobar, who was in 13 charge of this session, offered four artists a residence in the region: three from 14 15 Latin America (Minerva Cuevas from Mexico, Jaime Gili from Venezuela, Aníbal 15 16 Lopez or "a-1 53167," from Guatemala) and a Bulgarian, Daniel Bozhkov. 16 17 Interestingly, Bozhkov's proposal incorporated more of the atmosphere of the 17 18 region as imagined from a European point of view, by introducing Guarani 18 19 basketry work into a contemporary art display, whereas the three others let 19 20 themselves be inspired by the Tripartite Point, where there is a cross-border region 20 21 of three linked cities, Ciudad del Este, Paraguay, Puerto Iguazú, Argentina and Foz 21 22 do Iguaçu, Brazil. Even if many tripartite borders are geopolitically significant in 22 Latin America, none is as well-known as this one, generally referred to as "LA 23 24 triple fonteira." The interpretation of the tripoint given by Brazilian artist, Beto 24 25 Shwafaty, called "Tripartite Reunited" (2011), consists of a sculpture based on 25 26 the Möbius strip and its geometrical dynamics. 5 According to him, it reflected the 26 merging of artistic and political preoccupations in such exceptional places. It is 27 28 indeed a place of unique symbolic power: "selva" for the Argentinian, "frontier" 28 for the Brazilian, resource and gateway for the Guaranis and Paraguayans, and 29 entry port to globalization and enrichment for the many communities who live 30 31 there, be them Palestinians, Chinese, or Koreans.

During the sixth Biennial, only one of the guest artists produced a work that 32 directly tackled border issues, even within the *Três Fronteiras* section. A. Lopez's 33 unnamed proposal is referred to as "The Guardian" in the exhibition catalogue. 34 35 His piece was inspired by the smuggling industry that takes place on the Parana 35 36 River border. Trafficking of kinds of goods is proliferating, a lot of it in plain 36 sight, involving a very delineated, almost choreographed, game of cat and mouse 37 38 between couriers and authorities. The "sacoleiros" throw boxes into the river on 38 one bank while others retrieve them on the other, having to undergo a number 39 40

41

9781472424549 indb 210 2/3/2014 12:28:12 PM

He generally uses his ID-Number to sign his works.

<sup>42</sup> http://www.shwafaty.org/?portfolio=tripartite-reunited. He also refers to Max 42 43 Bill's work called "Unidade Tripartida," which is a very important reference to Brazilian, 43 44 44 currently being shown at Brazilian Pavillion, in Venice Biennale (autumn 2013).

1 of negotiations—including bribery—with military and customs representatives 1 2 in order to be able to get away from the border zone. The local benefits of this 2 3 exchange system lie in contrast with the imposition of stricter border management 3 4 in the area, and the growing harassment of smugglers is the result (see Miggelbrink, 4 5 this volume). Fascinated with the hypocrisy of the situation and by its theatricality, 5 6 "a deeply rooted culture of smuggling that colors an array of practices and social 6 7 representations" (Escobar and Pérez-Barreiro 2007: 159), "a-1 53167" decided to 7 8 smuggle his work through: 8 9 9 10 10 Bringing this vast system to bear on art demands a strategy for approaching and 11 delving into this issue through subtle, precise and energetic moves: a rhetorical 11 12 12 movement capable of establishing a distance from it. But that distance must 13 13 be minimal; by moving too far away, the artist would lose the power that the 14 14 situation unleashes. (Escobar and Pérez-Barreiro 2007: 159) 15 15 16 He planned the packing up of empty cardboard boxes to be covered by black 16 17 plastic bags and allowing them to cross the river from Paraguay to Brazil, then 17 18 their subsequent transfer to Porto Alegre where they were piled up in the Biennial 18 19 exhibition hall. Once again, if the artwork resists the system, it is not only by 19 20 showing and sharing the representation of a place but by the capacity that the 20 21 creator develops to perform it. Here, "a-1 53167" displaces the flows and control 21 22 issues of the border contained within the apparently empty boxes from the 22 23 Tripartite zone to Porto Alegre to convey it to the Biennial visitors. 23 24 It took two more Biennials to see the theme of borders overlap and become 24 25 central to the whole event. The eighth Biennial, which took place in 2011, was 25 26 entitled "Essays in Geopoetics." Its objective was not only to provide a temporary 26 27 artistic display but also to set the basis for a locally grounded initiative to foster 27 28 spatial awareness. According to the 2011 chief curator José Roca: 28 29 29 30 30 In terms of the choice of theme, I tend to think of a theme that can also be a 31 strategy for curatorial action. In my work as a curator I have tried to reconsider 31 32 the model of the Biennial so that it can be adapted to local conditions and more 32 33 effectively reflect the local scene where it is taking place. (Roca in Dias Ramos 33 34 34 and Roca 2011: 15) 35 35 36 It is very interesting that it should be within this curator's system that a many 37 artists tackled the issue of borders, considered "not just as a 'thematic framework' 37 38 but as a form of 'activation strategy'" (Roca in Dias Ramos and Roca 2011, ibid.) 38 39 liable to diversify the relation to place of the visitors and inhabitants of Porto 39 40 Alegre in general. The art works were chosen so that performing the border could 40 41 happen in a very subtle interaction with the international line. The context of 41 42 the eighth Biennial was generally that of a more complex relationship to space, 42 43 which includes relations to both here and there, and it mixed place experience with 43

9781472424549.indb 211 2/3/2014 12:28:12 PM

44 multiscalar imaginaries. The curator himself referred to the "notions of locality, 44

1 territory, mapping and border" (Roca in Dias Ramos and Roca 2011: 16). Sections 2 of the art fair carried such evocative names as "Travel notebook" (Cadernos de Viagem), "Continents," and "Beyond borders" (Além Fronteiras). It was in the 4 latter that border standpoints were most developed, since the show was built in 5 order to share a critical view of the Rio Grande do Sul landscape through the work of nine invited artists, among which I have chosen to detail Tratado de Limites 7 ("Boundary Treaty"), the work of a young Brazilian artist, Marina Camargo, in the 8 next section of this chapter. 8 9 9 10 10 11 Marina Camargo's Tratado de Limites 11 12 12 13 The eighth Porto Alegre Biennial, which opened its doors in September 2011, 13 14 was focused on the local-national dialectic and border issues: they appeared as 14 15 a paroxysmal expression of complex relations to place. This came with more 15 16 intensity in the section curated by Aracy Amaral, "Beyond borders" (Além 16 17 Fronteiras), where in situ work was commissioned to local artists of different 17 18 generations and it is interesting to consider this section alongside the perspective 18 19 that was taken in the main show. The principal section of the eighth Porto Alegre 19 20 Biennial, under the title of Geopoetics, presented works dealing with land and 20 21 space, one of which can be highlighted for its capacity to tie the local and global 21 22 as well as questioning the borders of identity from a Brazilian point of view. It 22 is called *Bandeiras* and signed by one of the most famous contemporary visual 23 artists, Emmanuel Nassar. It is interesting to use Bandeiras as an introduction to 24 25 Marina Camargo's Tratado de Limites because it stresses the power of national 25 26 imaginaries in the "continent-country" that Brazil composes, together with the 26 deep anchorage in localities which the size of the nation also imposes. Citizens are 27 28 easily captured by this local/national dialectic, now opened to global influences, 28 29 without really having to experience the national borders which are recalled upon 29 only as symbolic guardians of their territory. 30 31 Bandeiras consists of a very large display of flags (390 x 540 centimeters), 31 32 on three walls which encompass the visitor and give him/her an impression of 32 great exoticism, which contrasts with the fact that his/her rational capacities are 33 34 informing him/her that he/she is probably in front of very banal objects. Nasser 34 35 drew inspiration from an anthropological exhibition on Ghanaian flags that he 35 36 visited in Germany in 1993 and Bandieras had travelled quite a lot before, presented 36 37 for the first time in 1998 in Sao Paulo (see also "Como Fiz Bandeiras," http:// 37 artenassar.blogspot.fr). The strength of his contribution is that the 143 colorful 38 pieces that he assembled only present an appearance of territorial identity. They 39 40 can be immediately identified to flags, the utmost symbol of national belonging, 40 41 but it is impossible to tag the flags to the country they should refer to because the 41 42 pieces are not actually country flags. The work presents communal flags from the 42

9781472424549.indb 212 2/3/2014 12:28:12 PM

43 municipalities of Para, Northern Brazil, the artist's home region. It was a long 43 44 and participatory process for him to collect them, since the flags do not normally 44

38

40

41

42

43

44

1 circulate outside of their communities. Nassar had to launch a research campaign 1 2 in a local newspaper, O Liberal, with the slogan "I want your flag" to be able to 2 3 account for the diversity of his state. He then assembled them without tagging the 3 4 names of the places they came from. One could think that his technique of "collage" 4 5 5 refers to a traditional representation of hybrid identities in a "mestizo" continent, 6 but he likes to deconstruct this. According to the artist, the flags were also chosen 6 7 7 for their colorful diversity, in a pop-art perspective where they become objects 8 of consumption that are denounced by his technique. Only one state of Brazil 8 9 thus appears as a world of its own, giving place-belonging a fractal dimension 9 10 that the artist intended to apply at the scale of the country or the global level. 11 The 2011 edition of the work, however, presents a great difference to the original 12 installation, since Nassar does not present the flags themselves but a reproduction 12 13 of them on painted recycled metal plates. The use of old metal<sup>6</sup> to express the 13 14 identity of a fast developing country is intentionally paradoxical since it materially 14 15 stresses the "ready-made" component of nationhood that globalization confronts. 16 The challenge of the section of the eighth Mercosul Biennial in 2011 called 16 17 "Beyond borders" (Além Fronteiras) resided in the capacity of guest artists to 17 18 work upon their interpretation of the sense of place which the Rio Grande do 18 19 Sul provoked. The curator, Aracy Amaral, was able to invite a small group of 19 20 international artists to the region that hosted the Biennial, offering them good 20 21 conditions for the creation of an original proposal. Marina Camargo was thus able 21 22 to travel to the border region three times, first with two fellow invitees, Lucia 22 23 Koch and Cao Guimaraes, and the third time with Biennial staff, who helped her 23 24 with the logistics of her in situ performance. This was even more valued by her 24 25 since she was living in Germany for a long-term residency and thus experiencing 25 26 the Rio Grande do Sul immersion (a discrepancy which she sees as meaningful, 26 27 not only because of the material distance it implied). Camargo's idea of borders 27 28 is not apparently very explicit, either in the name she gives to her exhibition or in 28 29 the other documents produced, since she proposes to overcome barriers and scales. 29 30 However, Camargo's installation sparked a lot of debate and interest. Not only 30 31 was her title directly tackling the border issue, but she was also offering a sound 31 32 and visual device which included photos and video, and even a strange map that 32 33 visitors were invited to take home as a token of the work. 33

The Tratado de Limites was based on the documentation of the artist's 34 35 immersion in the Pampas region, at the vast plains which join the South of Brazil to 35 36 Argentina, via most of the Uruguayan territory. Born in Maceió (Alagoas, northeast 36

37

38

39

40

41

9781472424549 indb 213 2/3/2014 12:28:12 PM

This is one of his favorite materials, which he had used when featured in a previous exhibition bearing the same name, "Fronteiras," back in 1997 in his native state of Para (it constituted in the 16th edition of the Arte Para art show). Although most of the works of the show only alluded to the geopolitical component of the title, he had struck it frontally, presenting an installation called *Brasil*, including a strange map of his country, *O Mapa em* 43 Negro (1996), featuring the shape of the country in a small red contour painted on a large 44 rusty black metal plate.



21 22

23

24

41

Figure 10.1 Marina Camargo, *Tratado de Limites*, overview of the installation

22 Source: Photo by Fabio del Re, with the permission of the author.

23 24

41

20

21

25 Brazil), Camargo moved to Porto Alegre at the age of nine. She began university 25 26 there, before completing her arts education in Barcelona, New York, and Munich. 26 27 Although she had travelled the world, working at the Southern border was also her 27 28 first opportunity to visit one of her own country's borders. She justifies her decision 28 29 regarding the location of her piece for the Biennial on the basis of a very personal 29 30 relationship to this place, both affective and interpretative of what she imagines of 30 31 international limits: "I chose Pampas, because of special relations for my family, 31 32 and also of its very vast landscape. I was very impressed on how geography could 32 33 change the political and the borders: frontiers in this area made no sense, because 33 34 of the isolation of these areas." Later in the interview, she told me that she made 34 35 this choice on the basis of previous visits, which had never been exhaustive ("I 35 36 didn't cross the area before, I had never crossed them"). The borders located in 36 37 the Pampa region offered a contradictory appearance: vast plains contrasting with, 37 on some part of their delineation, "rivers make borders," and according to her, 38 39 "this is the kind of borders that make sense, not political borders." The encounter 39 40 provoked by the Biennial curator represented a very important turn in her life, both 40

9781472424549.indb 214 2/3/2014 12:28:13 PM

<sup>42 7</sup> Personal interview with the artist, "skype" voice and camera conversation, 42
43 September 16, 2013. All quotes from this section of the chapter are extracted from the 43
44 verbatim of this conversation.

3

4 5

6

7

8

19


1 emotionally and professionally: "that work was very special for me: I initiated a 2 different process of work, including more documentation, spending more time 3 on a project." Its spatial dimensions, between living an enriching professional 4 life abroad in Germany and immersing herself into the Pampas borders, have 5 considerably transformed her artistic practices.

This "density of the research" explains the composition of the work finally 7 exhibited, including its title. In the process of documenting the border area she was 8 about to cross, Camargo visited the *Instituto histórico e geográfico do Rio Grande* 9 do Sul, the regional museum of the Historic and Geographic Society of Porto 10 Alegre, and found a copy of the treaties that had established the state contours and 10 11 the international limits of the countries. The opposition of these dry but powerful 11 12 words with the openness of the landscape was the founding inspiration for her 12 13 creation. She thus decided to look for a way to convey this complex experience of 13 14 place through multiple mediums. These included diverted pieces of information 14 15 (maps, official texts), pictures of what she discovered, and a soundtrack of the 15 16 wind in the high prairies. These aspects were connected with a model of the border 16 17 carved in ice that she photographed while it melted and a separate documentation 17 18 of an in situ performance in Tacuarembó. This plurivocality appears essential to 18 19 understand her intervention.

20 She appeals to the relation between what she expected from the border, the 20 21 upsurges of an apparently very uniform landscape, and the power of human 21 22 convention to create diversity and identity in an unforeseen process. Two elements 22 23 of her installation may appear as the most simple to understand for the visitor: two 23 24 almost black and white photos which represent a rain curtain over the plains. They 24 25 were taken near Bagé, where the climate progressively gets very arid—almost 25 26 desert—and where Marina Camargo was surprised to discover another "kind 26 27 of invisible frontier, that of climate; there, for some reason, the rain can't go 27 28 further, causing the dryness." They directly answer the "map" that was piled up 28 29 on the floor in order to be taken away by visitors. She uses picture of clouds in 29 30 the sky, whose shape could be compared to that of continents on a mapa mundi, 30 31 and she gives life to her oneiric divagation by superimposing a grid of supposed 31 32 meridians and parallels together with place names as seen in a mirror. The skies 32 33 reflect our earth and make our dreams of territorial horizons possible. Maps were 33 34 a very central element of Marina Camargo's work before her participation to the 34 35 Mercosul Biennial, linked to her first long sojourn abroad. It is interesting to see 35 36 here how they are deconstructed: from the Atlas and old maps all that remains is 36 37 only the general title for her work and the take-away document—that, according to 37 38 her words, should work like a tourism office leaflet—and has only the appearance 38 39 of a classic, geospatially referenced, representation.

40 These samples of the region are the most figurative part of her composition. The 40 41 other very geographic element of her work is more conceptual. It consists of the 41 42 very condensed documentation of a performance set on the outskirts of a small town 42 43 of the Uruguayan part of the Pampas called Tacuarembó. She chose Tacuarembó 43 44 because the small locality has designated itself as the center of this vast region. 44

9781472424549 indb 215 2/3/2014 12:28:13 PM



24

25

26

27

23 Figure 10.2 Marina Camargo, Tratado de Limites, 2011, atlas map distributed to the visitors

*Note:* Copyright M. Camargo, with the permission of the author.

26 27

24

25

28 This quest for centrality in such a landscape may appear as absurd as the border 28 demarcation that straddles it. More precisely, this little town has reformulated its 29 cultural identity as "capital of the Patria Gaucha:" this process bases itself in the 30 rediscovery of the value of regional belonging when the plains enter the globalized 31 32 world, which imposed a new intensity to the agri-business in the 1990s. Whereas 32 33 "Pampas" is a toponym inherited from the autochthonous languages ("plains" in 33 34 Quechua), the Gaucho identity bears the weight of the colonial frontier. "Gauchos" 34 35 were partly nomadic Indians described by Europeans as vagabonds, before being 35 36 used to forge an Argentinian national-type shared with the Brazilian state of Rio 36 37 Grande do Sul. The meaning has mutated as gaucho was co-optioned by the nation 37 and forced into national imaginaries (Ludmer 2002). Camargo decided to make 38 a replica of the city entrance signs, which she loved to find as she travelled. The 39 40 material shape was not local but referred to another, world-famous, place name on 40 a hill, that of Hollywood. "There is irony to put those letters in a place that is not 41 42 important to the world, like Hollywood:" this was the kind of concertinging that 42 globalization could allow. The fact that was micro-locally and the setting reinforced 43 44 the mimicking effect that was intended. She chose the town of Tacuarembó because 44

9781472424549 indb 216 2/3/2014 12:28:13 PM

2

3

4

5 6

7

8

9

11 12

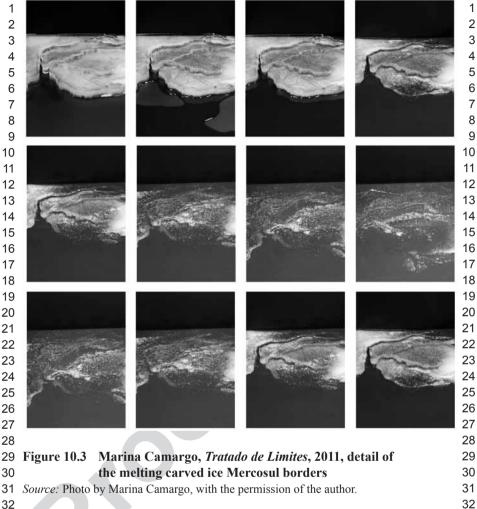
27

1 of its claim to a central position within the region, but she also worked hard to 2 ensure the letters were placed in very precise locations. She insisted on this: "I was 3 also very concerned on how to put this sign there. It was important that it should 4 be buried: maybe it can disappear into the landscape, it can melt down into the 5 landscape when the grass grows" (the process of melting also connects with her ice 6 carving). She therefore envisioned burying the letters that were to be displayed at 7 the entrance to the urban area so that they would little-by-little be incorporated into 8 the vegetative landscape that so fascinated her. But her intervention was looking for 9 a way to interrupt the evenness of the Pampas. In her own way and words, she was 10 "making some point on the landscape" and, in turn, using the power of demarcation. 11 This was undoubtedly tied to her fascination for maps, and her "concern about how 12 to mark a position in geography."

The intensity of the performance lies in its power to provoke significant events. 13 13 14 In this case, it proved very difficult to bring the letters from Brazil to Uruguay. 15 "But because of this, the work almost did not happen because of the bureaucracy. 15 16 [...] This is very important information to me: I was somehow provoking the idea 16 17 of the Biennial title, I was dealing of the limitations of the treaty." Although the 17 18 art show was intended to promote the Mercosul regional integration process, its 18 19 field implementation was bluntly denied. A personal incident also allowed her to 19 20 measure both the permeability and controlling issues at stake on the border. She 20 21 recalls, "When I went to Uruguay, I presented my passport, but I didn't have to do 21 22 so upon going out, because it was too easy, so when I came back, I had to pay a tax 22 23 for leaving the country illegally." Borders were resurfacing at expected locations 23 24 as collective identity building disrupted the personal experience of landscape. 24 25 That could not be conveyed through images, which is why she included the sound 25 26 track (by Leonardo Boff) that would allow the spectator to feel the wind and its 26 27 waves, both in the air and in the high weeds.

The most visually astounding part of Marina Camargo's *Tratado de Limites*, 28 29 and the one which represents the biggest element of it, is the carved piece of 29 30 ice that is a model of a three dimensional map of the Plata region where the 30 31 Pampas rivers flow into the ocean. After sculpting it, she let it melt while regularly 31 32 photographing it in order to make an animation film, "Geografia (Paisagem com 32 33 Ondas)" (http://vimeo.com/51392489). The fact that she did not video it also 33 34 reveals her manner of tackling the relation between trace and process. She recalls 34 35 that one of her first works was already done with ice, material that offers a "fast 35 36 way to have a shape becoming another thing or losing its shape." It questions the 36 37 way territorialities imply orientation through the various dimensions of space and 37 38 explore the consequences of their blurring. For her, the process of water changing 38 39 states from liquid to ice and back reflects your feelings when, "for example, you 39 40 have a text and you lose its meaning, or when you have a map and you have 40 41 not element to interpret it [...]." The progressive disappearance of the sculpture 41 42 alludes to the frailty of borders. The latter can thus be defined as based on power 42 43 systems which are enforced by their existence in a self-produced dynamic which a 43 44 random event could unbalance. 44


9781472424549 indb 217 2/3/2014 12:28:13 PM



The juxtaposition of these elements is not easy to justify and their authors tries 34 to escape this issue: "I am not very concerned to present a coherent position but 35 I want to approach the closer I can to my ideas." We cannot totally believe her in 36 those last words since indeed her living on the limits makes up for very profound 37 sensible experience of the kinds of assemblage that define contemporary borders. 38 Camargo's *Tratado de Limites*, while intimately rooted into the Rio Grande do 39 Sul's landscape, still attains a very universal expression of what border work 40 consists of. The contrasts between the visibility and invisibility of the line(s), their 41 multiplicity and uniqueness, the subtle interrelations between crossing and control 42 are all beautifully exposed here.

33

9781472424549.indb 218 2/3/2014 12:28:14 PM



30 Conclusion

31 31 32 Borders have not disappeared from the Brazilian art scene after the eighth Porto 32 33 Alegre Biennial, although the coming edition of the fall 2013 switched to quite 33 34 different spatial preoccupations, i.e. climate change. It is no coincidence that 34 35 it also appeared in other contemporary events, such as the promotional show 35 36 of contemporary Brazilian visual arts bearing the name of "From the Margin 36 37 to the Edge. Brazilian Art and Design in the 21st century." The exhibition was 37 38 displayed in London last summer (2012, 7/21 to 09/08), at Casa Brazil at Somerset 38 39 House, and was commissioned by the Rio 2016 Olympic organizing committee. 39 40 It accounts for the Brazilian strategy to become a global stakeholder through a 40 41 visible world event. The 2014 World Cup in Brazil is another visible step toward 41 42 achieving this globalization of Brazilian influence, but the contemporary art 42 43 showcasing that goes with it is not to be underestimated. The title of the exhibition 43 44 44

9781472424549.indb 219 2/3/2014 12:28:15 PM

1 could be considered an oxymoron: it heralds the quest for a new central position 2 by claiming peripherality, a contradiction that can only be overcome through the 2 3 dialectical bordering process that artists who have experimented Brazilian borders 3 4 can perform and share. 4 Expressing borders from the Porto Alegre art Biennial displayed some of the 5 5 6 complexity of border places because both its curators and artists insist on the 6 7 discomfort of their position: 8 8 9 9 Partly traced over the center-periphery, the local-global opposition does not 10 allow dichotomist readings either: its deconstruction demands a space for 10 11 uncertain realms and precarious placements which consider that opposition to 11 12 12 be a contingent tension rather than a logical contradiction. Like a dispute that 13 always makes reference to third positions. [...] We find that a biennial like this 13 14 14 one, located in the Mercosur region, must necessarily render the problem more 15 complex by introducing the third term of the regional. (Escobar in Escobar and 15 16 Pérez-Barreiro 2007: 134) 16 17 17 18 Regions and borders alike, but maybe space in general, belong to this third space: 18 19 neither here nor there, center or periphery, but constantly territorialized places 19 20 where identity can be embedded and shared, and confronted. "Neither Center Nor 20 21 Periphery" is a potentially very strong positioning, claimed in various discourses 21 22 by Subcomandante Marcos who stressed that bringing back this kind of geography 22 23 into politics was a powerful means of resistance. It is noteworthy that the Mercosul 23 24 Biennial is visited by schools and groups, and the work shown there represented a 24 genuine identity oriented pedagogical effort, aiming at embracing the complexity 25 of the region with its future generations. 27 Let me give the last words to the eighth Mercosul Biennial chief-curator, José 27 28 Roca. In a road map for the event that he traces in 20 points (his "[duo]decálogo"), 28 the seventh point reads as such: 29 30 30 31 A biennial does not document (a) 31 32 32 33 If the work takes place in time, or outside the physical limits of the exhibition 33 34 34 space, one has to let it live (and die) there. There is nothing more frustrating than 35 an exhibition that documents performances, actions, temporary and outdoors 35 36 works, which are presented to us as a reminder of what we were unable to 36 37 experience. Unless it was conceived as a work, or has especially significant 37 38 contextual value, documentation belongs in the archive, not in the exhibition. 38 39 (Roca in Dias Ramos and Roca 2011: 23) 39 40 40 41 A detour through visual arts production for the purpose of a critical geopolitical 41 42 understanding serves to highlight the performative dimension of borders. They 42 43 exist because we experience them. Border work is not only top-down oriented, 43 44 made up of security policies, control procedures and fear: the multiplicity of 44

9781472424549.indb 220 2/3/2014 12:28:16 PM

1	individual detours contribute as much to border design as the dominant stake-	1
	holders' agency. Their anonymity makes them very complex to describe. Artists	2
3	should not be considered as transmitters of common representations. However,	3
4	their capacity to engage with both conceptual and sensitive relations to space	4
5	raises their testimony as precious component for those who wish to question the	5
6	links between identity and place-building, and the complexity of territorialities.	6
7		7
8		8
9	References	9
10		10
11	Biennial Catalogues	11
12		12
13	Morgan, Robert C., Paternosto, César, Pérez-Barreiro, Gabriel. 2007. Francisco	13
14	Matto: exposição monográfica, 6a BIENAL DO MERCOSUL realizada em	14
15		15
16		16
17	<i>2</i> , 1	17
18		18
19	Spanish and English). Available at: http://www.fundacaobienal.art.br/novo/	19
20	arquivos/publicacao/pdf/Catalogo6B/Matto_catalogo_6B.pdf.	20
	Escobar, Ticio, Pérez-Barreiro, Gabriel. 2007. Três fronteiras (6a Bienal do	
22	Mercosul), Porto Alegre: Fundação Bienal do Mercosul, 2007, p. 159 (with	
23		
24		
25	ask=detalhe&id=34.	25
	Dias Ramos, Alexandre (publication coordinator), Roca, José (general curator) and	
27	, , , , , , , , , , , , , , , , , , , ,	
28		
29		
30 31	Edição trilíngue (português, espanhol, inglês). Available at: http://pt.scribd.com/doc/98310058/Catalogo-8-Bienal-Mercosul.	31
32	com/doc/96910036/Catalogo-o-Dichar-Mercosul.	32
	General References	33
34	General References	34
	Amilhat Szary, AL. 2007. Are Borders More Easily Crossed Today? The Paradox of	
36	Contemporary Trans-border Mobilities in the Andes. <i>Geopolitics</i> , 12(1): 1–18.	
	Amilhat Szary, AL. 2010. Frontières et intégration régionale en Amérique	
38	Latine: sur la piste du chaînon manquant. Regards croisés sur les intégrations	
39		
40	Bruxelles, Bruylant, 307–41.	40
		41
42		
43	·	43
44		44

9781472424549.indb 221 2/3/2014 12:28:16 PM

1	Amilhat Szary, AL. 2012b. Border Art and the Politics of Art Display. Journal of	1
2	Borderlands Studies, 27(2), 213–28.	2
3	Amilhat Szary, AL. 2012c. The Geopolitical Meaning of a Contemporary Visual	3
4	Arts Upsurge on the Canada/US Border. International Studies, LXVII(4),	4
5	Special issue on "Canada after 9.11," 953–64.	5
6	Amilhat Szary, AL. Forthcoming. L'artiste passe-muraille? La résistance au	6
7	passage du mur entre Israël et la Cisjordanie (The Artist Walking Through	7
8	Walls? Resistance and Barrier Crossings Between Israel and the West Bank).	8
9	EspacesTemps.net, online publication.	9
10	Aubertin, C. and Philippe, L. 1986. Frontières: mythes et pratiques (Brésil,	
11	Nicaragua, Malaysia). Cahiers des Sciences Humaines, 22(3-4), 254-480.	11
12	Beaverstock, J.V., Smith, R.G., and Taylor, P.J. 1999. A Roster of World Cities.	
13	Cities, 16(6), 445–58.	13
14	Brasil, Ministério da Integração Nacional. 2005. Proposta de Reestruturação do	
15	Programa de Desenvolvimento da Faixa de Fronteira. Brasília: Ministério	
16	da Integração Nacional: Grupo Retis/UFRJ. Available at: http://www.retis.	
17	igeo.ufrj.br/index.php/autor/rebeca-steiman/proposta-de-reestruturacao-do-	
18	programa-de-desenvolvimento-da-faixa-de-fronteira/#ixzz2g75ZozQF.	18
19	Brunet-Jailly, E. 2007. Theory and Policy: A Model of Border Security.	
20	Borderlands: Comparing Border Security in North America and Europe,	
21	edited by E. Brunet-Jailly. Ottawa: University of Ottawa Press.	21
22	Dorfman, A. 2008. Nacionalidade doble-chapa: novas identidades na fronteira	
23	Brasil-Uruguai. A emergência da multiterritorialidade: a ressignificação da	
24	relação do humano com o espaço, edited by A.Ln Heidrich, B. Pinós da Costa,	
25	11, 11, 11, 11, 11, 11, 11, 11, 11, 11,	25
26	Dorfman, A. 2012. Representações, normas e lugares: contos de contrabando da	
27	fronteira gaúcha. Para Onde!? (UFRGS), 6, 102–13.	27
28	Dorfman, A., Borba Colen, A., and Corseuil Duran, F.R. 2013. Barreiras	
29	comerciais, agências nacionais de saúde e o uso de agrotóxicos nos cítricos	
30	brasileiros. <i>Boletim Gaúcho de Geografia</i> , 40, 34–52. Available at: http://seer.	
31	ufrgs.br/bgg/article/view/3721.	31
32		33
33	Leisure and Everyday Life. New York: Basic Books. Foucher, M. 1991. Fronts et frontières. Un tour du monde géopolitique.	
34	Paris: Fayard.	35
35 36	Foucher, M. 2012 [2007]. <i>L'obsession des frontiers</i> . Paris: Perrin.	36
	Godoi, R. and de Castro, S. 2010. Fronteiras abertas, Um retrato do abandono	
38		
39		39
40		40
41	· · · · · · · · · · · · · · · · · · ·	
<del>4</del> 1	Paris: Ed. de la Martinière.	42
	Hepple, L.W. 2004. South American Heartland: the Charcas, Latin American	
44	Geopolitics and Global Strategies. <i>Geographical Journal</i> , 170(4), 359–67.	44
. т	300pointes una 3100ui suate 510s. 300gi apinetti ovii itati, 170(7), 337-07.	

9781472424549.indb 222 2/3/2014 12:28:16 PM

1	Laplantine, F. and Nouss, A. 1997. <i>Le métissage</i> . Paris: Flammarion.	1
2	Laplantine, F. and Nouss, A. 2001. Métissages, de Arcimboldo à Zombi.	2
3	Paris: Pauvert.	3
4	Ludmer, J. 2002 (1st Spanish edition 1988). The Gaucho Genre: A Treatise on the	4
5	Motherland Paperback. Durham: Duke University Press.	5
6	Mignolo, W.D. 1991. The Idea of Latin America. New York: Wiley-Blackwell.	6
7	Oliveira, T.C.M. (Ed.). 2005. Território sem limites: estudos sobre fronteiras.	7
8	Campo Grande, MS: Ed. UFMS. Fonte: Grupo Retis/UFRJ. Available at: http://	8
9	www.retis.igeo.ufrj.br/index.php/ano/2005/territorio-sem-limites-estudos-	9
10	sobre-fronteiras/#ixzz2g75TbiaI.	10
11	Novaes, A.R. 2009. Borders in the Press: South American Borders in Brazilian	11
12	Journalistic Cartography. Paper to the Royal Geographic Society: Annual	12
13	International Conference, Manchester.	13
14	Osorio Machado, L. 1998. Limites, fronteiras, redes. Proceedings of the III	14
15	Coloquio Internacional de Estudios Fronteiriços. Sant'Ana do Livramiento,	15
16	Brasil/Rivera, Uruguay, AGB (As. dos Geografos Brasileirios), Secao Porto	16
17	Alegre, 41–9.	17
18		18
19	Frontiers Applied to the Bolivian Case. <i>Geopolitics</i> , 12(1), 57–77.	19
	Roca, J., Tala, A., Amaral, A., Alves, C., Albuquerque, F., Helguera, P., Santoscoy,	
21	P. 2011. 8a Bienal do Mercosul: ensaios de geopoética: catálogo, Porto	
22	Alegre: Fundação Bienal do Mercosul. Available at: http://pt.scribd.com/	
23	doc/98310058/Catalogo-8-Bienal-Mercosul.	23
	Rouquié, A. 1987. Amérique latine: introduction à l'Extrême-Occident. Paris: Seuil.	
	Rosière, S. 2013. La géopolitique au Brésil. Importation et réexportation d'une	
26	discipline controversée. De Recife à Reims: récits géographiques, Mélanges	
27	offerts à Pernette Grandjean, edited by M. Bazin, C. Fournet-Guérin,	
28	and S. Rosière. Reims: ÉPURE—Éditions et Presses universitaires de	
29	Reims, 155–85.	29
		30
31	Routledge.	31
32		32
33		33
34		34
35		35
36		36
37		37
38		38
39		39 40
40		41
41		41
42		42
43		44
44		44

9781472424549.indb 223 2/3/2014 12:28:16 PM



9781472424549.indb 224 2/3/2014 12:28:16 PM

1	1	1
2		2
4	4	4
5	$\mathcal{L}$	5
6		3
7 8		7 3
9		9
10	10	
11	11	
2	Introduction 12	2
13	13	
	Similar to the identities constructed for non-nationals, the prisoner is often 14	
	determined as the Other, and at a distance, metaphorical as well as physical, from 15	
	the citizen majority. In this way, prisons and the diverse penal systems that they 16 help make manifest, have entered the geographic imagination as prime exemplars 17	
	of how seemingly invisible, peripheral sites are integral to the functioning of a 18	
	purportedly mainstream society. However, despite their often peripheral physical 19	
	locations, the inter-linkages between prisons and society are numerous and 20	
	complex. Recent work within and beyond the discipline of geography acknowledges 21	
	that where we might imagine a sharp boundary between the hidden inside and 22	
	outside of prisons, there is in fact a myriad of materials that cleave and bind penal 23	
	geographies, including forms of communication and inscription, networks of 24	
	machines or technological devices, and buildings, which mark the prison walls as 25 a site of transaction and avalance (Poor and Poyreborg 2008, Cilmora 2007, Loyd 2008).	
	a site of transaction and exchange (Baer and Ravneberg 2008, Gilmore 2007, Loyd 26 et al. 2009, Pallot 2005, Vergara 1995, Wacquant 2000, 2001, 2009).	
28	Political economic analyses stress the profit-generating potential that prisons 28	
	offer, with the prison system representing a "recession-proof economy," which 29	
	is further entrenched by capitalism's need to enforce pauperism and criminality 30	
	(Bonds 2006, Dyer 2000, Lemke 2001, Neumann 2000, Venn 2009). Indeed, the 31	
	prison can be seen to provide a venue for entrepreneurial investment, "solving" the 32	
	economic problems of depressed regions (Che 2005, Coulibaly and Burayidi 2010, 33	
	Daniel 1991, Farrington and Parcells 1991, Forest County Conservation District 34 and Planning Commission 1998, Gilmore 2007, Hooks et al. 2010, Millay 1991, 35	
	Pickren 2011, Rollenhagen 1999), such that prisons now act as "geographical 36	
	solutions to political economy crises" (Gilmore 2007: 26). Peck, for example, 37	
	argues that in a neoliberal economy the prison system is not located on the 38	
	"edges" of society—"as the designation boundary institution might imply" 39	
10	(2003: 227)—insofar as it has become a site of privatization and commodification 40	)
	of services more traditionally associated with state welfare. There is a penalization 47	
	of poverty here, Wacquant (2009) argues, wherein the (especially) urban disorders 42	
	wrought by economic deregulation are met by what he calls a "garish theatre of civic 43"	
+4	morality" that targets deviant figures, such as the welfare mother and the teenage 44	ŧ

9781472424549.indb 225 2/3/2014 12:28:17 PM

1 thug, as beyond both social and economic protection by the state. For Foucault 2 (see Foucault 1986), prison is a heterotopia—a space that mirrors, yet subverts everyday life. According to Foucault, a heterotopia is the manner in which society 4 and culture define the subject through his differentiation from general society, 5 creating identity categories from the normal to the abnormal. On the one hand, Foucault considers individuals as free-willed members of a society, but at the same 7 time they are subjects of a culture that examines, labels, and constructs them. This reconstitution of identity is one way of disciplining the subject and regulating behavior. Furthermore, Foucault argues that heterotopias are almost invisible 9 and perceived as natural by members of a society. Yet, they are nevertheless 10 measures for controlling and punishing the deviant or different—constituting a 11 12 critical process in the formation of societal norms and expectations. Indeed, these 12 13 binary geographies between inside and outside register as ideological obfuscations 13 14 that hide the crucial role of prisons in current society. The prison is therefore an 14 example of one of several boundaries marked out by the state. 16 When engaging with the distinct population of the prisoner, I acknowledge 16 17 a plethora of novel power relationships that ensue as this quite particular 17 boundary between outside and carceral space is crossed, and often blurred. This 18 boundary is different from that crossed by other populations—in scale, legality, 19 expectation, etc.—meaning that the prisoner allows us to move away from 20 21 the typical populations encountered in border studies, in order to unravel the 21 22 numerous scales, the differing boundaries and multiple power-space geometries 22 that operate when different types of people move across and between variously 23 defined territorial/legal borders. This consideration of the prisoner as an agent in 24 25 border-crossing is situated alongside geographic research that provides a more 25 26 nuanced understanding of other unique bordering practices. Examples include the 26 bordered lives of young people (Aitken and Plows 2010); everyday experiences 27 of home-making in relation to nature in suburban homes (Power 2009); embodied 28 experiences of negotiating the boundary between the physical and the virtual 29 world of video games (Ash 2010); and the theorization of geopolitical structural 30 space in comic books (Dittmer 2007). In this chapter I similarly explore a 31 32 unique border negotiation, namely prisoner employment as the cornerstone of 32 33 successful rehabilitation, and examine the implications of this type of boundary 33 interaction upon prisoner identities. I ground this discussion in examples drawn 34 from research conducted on employment schemes for offenders who are either 35 in prison and employed outside on day release, or employed within a company 36 while on probation. By examining these cross-prison-border practices, I examine 37 38 the implications of belonging to a group of conventional employees and those 38 39 with criminal records; revealing a careful negotiation of "inside" and "outside" 39 40 identities that complicate matters of belonging. In response to this, I explore the 40 unwanted, or less than ideal, relationship with the prison as home, based on the 41 42 lack of ability to re-integrate with the community that prisoners re-enter. 43 Throughout the analysis, this chapter attends to the hybridity of ex-offender 43

9781472424549.indb 226 2/3/2014 12:28:17 PM

44 constructions of "home." I illustrate the strong ties to prison and its problematic 44

2

3

4 5

6 7

8

9

23 24

25

26

27

1 relationship with the high levels of recidivism that Britain is currently experiencing. 2 A successful outcome for prison service authorities would be that, following 3 completion of a prison term, ex-offenders would leave prison—embarking on a 4 one-way journey. However, this chapter argues that, although ex-offenders may 5 idealize a return to the communities where they lived prior to incarceration, the 6 ability to re-integrate is often limited owing to the transformations individuals 7 undergo following imprisonment. For example, this may happen consciously, such 8 as through programs designed to shape psychological behavior; subconsciously, 9 owing to friendships and allegiances developed within prison; or becomes 10 manifested in legal markers like the possession of a criminal record. The body, 11 in effect, becomes the carrier of the border (Amoore 2006: 347–8) acting as the 12 finest scale of political space (Hyndman and de Alwis 2004: 549). This concept 12 13 also displays similarities with offenders released from prison on license, or with 13 14 electronic tagging, where the body literally carries a marker with them. As such, 14 15 prisoners' everyday lives engage with both a physical and metaphorical boundary 15 16 between prison on the inside and non-prison outside that performs a unique type 16 17 of border crossing—that serves to create, re-imagine, blur, and even ignore this 17 18 border. In this way, the prison wall becomes a porous boundary, with the prison 18 19 gate facilitating two-way traffic across it. In considering this type of border work, 19 20 this chapter responds directly to the current call for attention to the value of 20 21 perspectives from cultural geography in attending to the nuanced space of the 21 22 prison, and in drawing out their significance "to open up the political at a more 22 23 'personal' level" (Turner 2013: 35).

## 26 Examining the Prison/Non-prison Boundary

24 25

27

42

28 The purpose of the prison is to remove those deemed a threat to places that exist 28 29 beyond liberal territory—which is where the literatures attending to borders and 29 30 nations begin to dissipate into the field of interest of carceral geographies. Anderson 30 31 (1996) argues that border control—the effort to restrict territorial access—has 31 32 been a key concern of the state for a long time. Borders are traditionally viewed 32 33 first and foremost as "strategic lines" which could be defended or breached by 33 34 the military (Waltz 1999). According to Krasner (1985), it is the right of all states 34 35 to determine who and what is granted legitimate territorial access. While the 35 36 movement of trade and commerce is widely (and often necessarily) eroding the 36 37 barriers between states, recent global events simultaneously shifted the emphasis 37 38 away from military border concerns towards stronger policing of borders to 38 39 maintain territorial control by each individual state—framing boundaries as social 39 40 processes and practices that marginalize different geopolitical groups (Berg and 40 41 van Houtum 2003, Newman 1999, Paasi 1996, 1999, Sundberg 2008: 876). 41

43 trade, as well as perceived "undesirables"—including migrants and the criminal 43 44 (Andreas 2003). Border enforcement, imprisonment, and criminalization are 44

Physical barriers are created to prevent the movement of armies, uneconomical 42

9781472424549 indb 227 2/3/2014 12:28:17 PM

fundamental to nation-state building as they are "also key technologies in the 2 continuous processes that make up citizens and govern populations" (Pratt 2005: 1). 3 However, Loyd et al. "challenge the idea that borders and prisons create safety, 4 security, and order" (2012; 3) and posit them as a problematic method of categorizing 4 5 people as, for example, "illegal" or "criminal." Post-9/11 governments suggest 6 that "because they are fighting an unconventional enemy that has the capability to strike at any time and anywhere, governments need exceptional powers to prevent future attacks" (Jones 2009b: 880). As Andreas (2003) maintains, borders are not eroding or remaining unchanged, but are being re-crafted though new state regimes 10 to exclude certain groups, while assuring territorial access for "desirable entries" 10 11 (see also Sparke 2006). In this case, sovereign power does not only operate at the 11 12 border. There are many efforts to observe, sort, and characterize people in their 12 13 everyday lives, such as CCTV, biometric passports, immigration policing, visas, 13 14 and so on, all of which aim to mark bodies as either acceptable or as a threat 14 15 (Fyfe and Bannister 1996, Jones 2009a). We are also categorized, for example 15 16 within UK populations, through the implementation of mechanisms such as Anti- 16 17 Social Behavior Orders (ASBOs) or public house banning orders, both of which 17 18 are designed to mark those who are deemed to be a threat to the rest of society. Ridgley (2008) describes how, eight weeks after 9/11 took place, US Attorney 19 19 20 General John Ashcroft authorized the questioning of around 5,000 Middle Eastern 20 21 men, many on temporary visas in the United States. Although they were not 21 22 suspected of any crime, they were selected because they matched "criteria of 22 persons who might have knowledge of foreign-based terrorists" according to their 23 gender, age, and national origin (Office of the Attorney General 2001: 1). The 24 unlawful action of the government based on stereotypes was called into question 25 26 by civil liberties and immigrant rights groups who were concerned about racial 26 profiling, mass detentions, and the targeting of immigrant communities in the 27 28 post-9/11 security climate. Furthermore, Guantánamo Bay, Cuba—a detention 28 29 center for those suspected of terrorist activities, which suspends the rule of 29 30 law—bears striking similarities to the concentration camps holding Jews, Romani 30 Gypsies, homosexuals, disabled people, and many others, run by Nazis in World 31 32 War Two. Guantánamo Bay acts as a cornerstone for a regime in which liberal 32 33 movement and multiculturalism poses a threat to the political authority of the state 33 34 (McClintock 2009). As such, strategies aimed at spatial exclusion are proliferating across 35 35 36 contemporary societies. In the US, over 1.3 million people were in state or federal 36 prisons in 2000, up from 218,000 in 1974 (US Department of Justice, Bureau 37 38 of Justice Statistics 2000: Table 6.27). This massive expansion of the prison 38 39 system is a strategy that is being emulated by other countries with high numbers 39 40 of prisoners, such as China and the UK. The processes of locking people up, and 40 41 the segregation that it entails, renders incarceration a common and everyday 41 42 practice (Gill 2009: 187). Yet, this is the obvious method of segregating space 42 43 and creating boundaries within a national space. Other literature concerning the 43 44 regulation of the built environment calls for focus upon architectural forms of 44

9781472424549.indb 228 2/3/2014 12:28:17 PM

2

3 4

5

6 7

8

19

31

1 socio-spatial exclusion, such as the methods used in urban spaces to channel 2 social undesirables. These include the fences, gates, walls, surveillance, and 3 armed security which protect luxury areas in cities such as São Paulo, London, 4 or Los Angeles (Caldeira 2000, Crawford 2008, Davis 1998, Harcourt 2005, 5 Lynch 2001). Furthermore, previously-lost methods of criminal justice such as 6 banishment are being re-imagined as concepts in the contemporary world (Beckett 7 and Herbert 2010), and other mechanisms such as sex offender registration 8 (Tewksbury 2002) emerge as hybrid tools to control populations. In Seattle, for 9 example, the adoption of "civility codes" and "trespass admonishments," which 10 prevented panhandling, sitting on sidewalks and camping; and "drug-free zones" 11 and "prostitution-free zones" imposed in Portland, Oregon compelled certain 11 12 people to avoid certain places for a period of time. Prior to the implementation of 12 13 these ordinances, authorities needed probable cause, such as a criminal offence, 13 14 to remove individuals from public space. Now, the Seattle authorities authorize 14 15 police and parks officials to exclude alleged rule violators without providing any 15 16 evidence of wrong-doing-effectively "banishing" the homeless from public 16 17 spaces (Beckett and Herbert 2010: 6). As Beckett and Herbert (2010) rightly 17 18 identify, the rationale of banishment divides the world neatly into orderly and 18 19 disorderly, identifying the latter spaces as those rife with crime and vice.

20 However, in spite of these efforts, concerns about the effective segregation of 20 21 law-breakers from the rest of society derive from the presentation of the physical 21 22 boundary of the prison as an exchange point. The prison walls also act a border 22 23 for other transactions, both legitimate and illegitimate. A prison sentence does 23 24 not usually equate to complete isolation. Ties to the outside world are genuinely 24 25 allowed, and are promoted by the flow of both people and objects such as gifts, 25 26 letters, and photographs. However, there are also many other illegal interactions 26 27 such as the presence of contraband mobile phones or drugs, recruitment of gang 27 28 members, and even escape attempts, which illustrate that the border is neither as 28 29 solid nor regulated as the directors of the penal system would hope. In response 29 30 to this, in terms of the prison itself, location is often used to further deepen the 30 31 boundary between carceral space and the rest of society.

32 Dartmoor prison located on barren moorland in Devon, England remains 32 33 as one of these examples, as does Peterhead Prison, a lonely granite fortress in 33 34 Scotland towering above a crag into the North Sea many miles from the nearest 34 35 town (Sparks 2002). The architecture of the buildings themselves is often used 35 36 to further enforce the prison/non-prison divide. Traditionally, prisons exhibited a 36 37 threatening exterior, which was often decorated by gargoyles or figures pictured 37 38 behind bars. This meant that as well as the bricks constituting a physical boundary, 38 39 the public could still be reminded of the somber nature of the building and the 39 40 detrimental aspects of committing crimes through the metaphorical juxtaposition 40 41 with law-abiding society (Pratt 2002: 37). 41

42 Acknowledgement of the importance of spatial boundaries manifested 42 43 itself in the architecture within prison as well. The "separate system" relied 43 44 heavily upon penal architecture to enforce a regime of total cellular separation 44

9781472424549 indb 229 2/3/2014 12:28:18 PM 1 (Henriques 1972, Ogborn 1995: 301). This system followed a well-defined 2 rationale about particular ideas about "society" and the "individual." As well as concerns about poor ventilation, lack of hygiene and the spread of "gaol fever" for 4 example, deprayity (corrupt acts or practices) was considered to be something that 5 could cause some kind of moral infection or contamination. By using architecture and separating practices in the daily regime to reduce contact, both physical and 7 moral contamination of new prison arrivals by more "hardened" criminals could be eliminated (Fiddler 2010, Ogborn 1995: 301).

Aside from physically separating prisons from law-abiding society, one of 9 10 the main aims of imprisonment is to furnish individuals with skills that enable 10 11 them to manage the transition from prison to society successfully upon release. 11 12 In the remainder of this chapter, I explore offender employment programs as one 12 13 mechanism that penal authorities implement in order to facilitate the successful 13 re-integration of prisoners with outside society. As I will argue, there are many 14 15 occasions whereby prisoners gain skills that enable them to effectively—that 15 16 is, permanently—cross the prison border. However, what is also apparent, is a 16 17 number of attachments to the prison "home" that allow us to posit the prison walls 17 18 as a two-way boundary, across which individuals often participate in a cycle of 18 19 leaving and return. 19

20 21

23

9

## 22 Working With and In the "Outside"

22 23

20

21

4

5

7

8

24 One of the methods by which offenders and those released from prison can reassert 24 25 some of their liberties, perform obligations of good citizenship, and therefore 25 26 successfully negotiate a permanent crossing to the world outside of prison is in 26 employment. In order to ground this discussion, I draw upon research carried out 27 28 with two different employment schemes specifically targeting prisoners at various 28 29 stages in their sentences. The first is the Oxford Citizens Advice Bureau (hereafter 29 30 OxCAB), which employs prisoners who are permitted daily release from HMP 30 Springhill to work as prisoner-advisers. Secondly, I discuss Blue Sky Development 31 32 and Regeneration, which employs those released from prison on a six-month paid 32 33 contract. In doing so, I critique the method in which schemes designed to allow 33 prisoners and ex-offenders training in work-based environments merely serve to 34 embody wider contemporary work ethics. These employments also reflect societal 35 36

36 37 38

40

41 42

9781472424549 indb 230 2/3/2014 12:28:18 PM

<sup>37</sup> A number of different companies targeting offender employment as a means of 38 rehabilitation were approached via email or written correspondence. Those detailed in 39 this chapter represent two case studies where I received invitation for further research. Original intentions were to recruit participants from those currently incarcerated within UK institutions to research prisoner attachment to "home." However, due to the legal and 41 ethical issues surrounding access to this environment—chiefly the prisoners' inability to 42 give non-coerced informed consent— this chapter uses empirical evidence obtained from 43 44 44 two of the companies that responded to my call for participants.

3

4 5

6

7

8

9

21

40

1 expectations of modern citizenship (in general) and the mechanisms via which 2 penal authorities negotiate a particular rendering of these as they seek to create, 3 recreate, and reform "ideal" workers/citizens who are, or were, subject to a penal 4 system of punishment and rehabilitation.

OxCAB developed the idea of training prisoners to become volunteer citizens' 6 advisers in order to increase capacity and meet growing demand. The Citizens 7 Advice Bureau (CAB) delivers advice services from over 3,500 community 8 locations in England and Wales, run by 382 individual charities. The membership 9 organization of the bureau is run by Citizens Advice, which is itself a registered 10 charity. Following much debate, prisoners at HMP Springhill are now able to 11 become Citizen Advisers. Springhill is one of the country's 12 category D open 11 12 prisons,<sup>2</sup> to which male prisoners at the lowest level of risk are allocated. It does 12 13 not take sex offenders or arsonists. Owing to the fact that people who visit the 13 14 CAB are also often vulnerable members of society, the selection of prisoners is 14 15 rigorous and they must comply with certain eligibility requirements. Alongside 15 16 other volunteer advisers, their training and performance monitoring is on-going 16 17 (interview, facilitator, January 12, 2012). Prisoners are available on a full-time 17 18 basis and typically work four times as many hours as other volunteers. As such, 18 19 most prisoner volunteers complete their training more quickly than traditional 19 20 volunteers (within 6–8 weeks) and the OxCAB can now give advice to many more 20 21 people than ever before.

Research was also conducted with Blue Sky Development and Regeneration, 22 22 23 in the Wakefield branch located in West Yorkshire in England. Working as a viable 23 24 business venture, Blue Sky tenders for commercial contracts from soft-landscaping 24 25 (designing elements of a landscape such as fencing and planting) through to 25 26 recycling and ground-working (digging foundations and other under-support for 26 27 various types of structures). The company reinvests income into providing six- 27 28 month contracts specifically for those with a criminal record who are involved 28 29 with their local Probation Trust. Originally designed as a rehabilitative scheme 29 30 through the Future Jobs Fund, Blue Sky has developed into a profitable company, 30 31 with schemes such as recycling plants generating profits for the Local Authority of 31 32 £120,000 per annum. However, more importantly alongside the work experience, 32 33 employees are supported in CV building and given the opportunities to do training 33 34 courses for such things as construction-machinery operation and building-site safety. 35 each costing as much as £800 per person (interview, facilitator, August 11, 2011).

In the first 18 months of the project, Blue Sky Wakefield helped 19 ex- 36 37 prisoners successfully finish their employment contracts. For many, this type of 37 38 work was a new challenge, unlike any work they had carried out before. But, what 38 39 is overwhelmingly apparent from those who I spoke to, is the ethos of care and 39

36

40

9781472424549 indb 231 2/3/2014 12:28:18 PM

<sup>41</sup> 41 Category D prisons are known as "open" institutions, offering much greater levels 42 of freedom including day release. Category A and B prisoners present the greatest security 42 43 43 risk, whereas individuals who are categorized C prisoners are those who cannot be trusted 44 44 in open conditions but are unlikely to try to escape.

1 future well-being that is promoted by the project. Facilitators highlighted the main 2 focus to be getting employees back onto the first rung of the ladder to a stable 2 3 routine of work and earning a steady income—a package attractive enough to 3 4 prevent them from reoffending. 4 In both the cases of Blue Sky and OxCAB, focus groups were carried out in the 5 6 workplace with participants who had volunteered and been selected by the company 7 themselves.<sup>3</sup> Conversations were taped, with permission from the participant, and 8 later transcribed and coded using the key themes of my wider doctoral research 9 focusing upon engagements across the prison/non-prison boundary—namely penal 10 spaces, penal identities, rehabilitation, and constructions of "home" (either on the 10 11 "inside" or the "outside"). Participants' names are anonymized, although the case 11 12 studies of Blue Sky and OxCAB are not, as identification was requested owing 12 13 to the companies setting a precedent for other offender/ex-offender employment 13 schemes, and interviewees agreed to be anonymized in conjunction. 14 15 15 16 16 17 Crossing the Border to the "Outside" 17 18 18 19 As findings by Graffam et al. (2005) suggest, gaining paid employment upon release 19 20 lowers the rate of reconviction. Therefore, getting a job can be highly significant 20 21 in helping ex-offenders reintegrate into society outside of prison. My interviewees 21 22 recognize that contributing to tax, National Insurance and paying their way, rather 22 23 than society paying for them, all plays a part in their process of normalization. 23 24 Barke (2001) notes the emotional importance of dwelling in a private, domestic 24 25 property—allowing individuals the freedom from the critical gaze of society. In a 25 26 similar way, employment generates an ability to achieve both reintegration into the 26 mechanisms of capitalism, and the respect of family members through the wages it 27 28 provides. At OxCAB, Prisoner advisers relish the feeling of "fitting in" with other, 28 29 non-prisoner colleagues, and express a great enjoyment at having a conventional 29 30 "9 to 5" working day outside of the prison environment. Indeed, the importance of 30 achieving regular work in the future in order to legitimately provide for themselves 31 and their families is a fundamental concern of both groups of participants. As the 32 33 employees at Blue Sky explain: 33 34 34 35 35 Ben: It makes it look better, doesn't it, when the family's saying 'oh what are 36 you doing now?' 36 37 37 38 Steve: It makes you feel better doesn't it? ... Yeah, cause you can say 'yeah I'm 38 39 working now.' 'Aw right good, where are you working?' Instead of saying, 'oh 39 40 yeah, [nothing], just the usual on the dole, sat at home.' 40 41 41 42 42 All of my participants were male. HMP Springhill is a male prison. Furthermore, 43 although Blue Sky does also employ female ex-offenders, none were available to participate 43 44 44 in the interviews.

9781472424549.indb 232 2/3/2014 12:28:18 PM

```
1
        Chris: Yeah it gives you that image that you're going out and working I think ...
                                                                                          1
 2
                                                                                          2
 3
        Rich: You feel better within yourself as well ... looked up to by my missus and
                                                                                          3
 4
        my baby ... And you can afford things, you can afford to actually go out and
                                                                                          4
        do things ... buy my baby things, and buy him nice clothes rather than having
                                                                                          5
 5
        nothing. (Focus Group Blue Sky, August 11, 2011)
                                                                                          6
 6
                                                                                          7
 7
 8 Although the OxCAB-Springhill partnership was originally developed to aid the
                                                                                          8
 9 Bureau rather than act as a rehabilitation project, prisoners find many benefits
10 in their preparation for release. For the prisoners interviewed, certainly, work at 10
11 the CAB is very different to anything they had ever done before: their role gives 11
12 them the possibility of a sense of normality and social inclusion, particularly in 12
13 relation to the expectations of family and friends. The impact that a positive family 13
14 relationship can have upon the reduction of recidivism is widely attended to by 14
15 both scholars across a variety of disciplines (Comfort 2002, 2008, McGarrell 15
16 and Hipple 2007, Mills and Codd 2008) and official reports (Her Majesty's 16
17 Inspectorates of Prisons and Probation (HMIPP) 2001, Home Office 2004, 2006). 17
18 Once solid links exist they can be a major contributor to severing all ties with 18
19 prison. Mills and Codd (2008) find that families generate "resourceful social 19
20 capital," which can aid in forging positive links with liberal society—particularly 20
21 useful when finding gainful employment (Farrall 2004). After a string of cautions, 21
22 Chris finally received a prison term, which he claims, has scared him. However, 22
23 he worries that the relationships he has built up since his release would simply be 23
24 destroyed if he were to be incarcerated again:
                                                                                         24
                                                                                         25
25
26
        I think they just gave me [my sentence] to make me realize ... an eye-opener,
                                                                                         26
27
        just to scare me and I think it has really ... I was scared shitless to be honest ...
                                                                                         27
28
        but no, I don't want to go back. My girlfriend's pregnant ... part of me going to
                                                                                         28
29
        jail was for pinching from [a supermarket] and my girlfriend's mum got me the
                                                                                         29
30
        job ... she hasn't spoken to me for like 12 months and now we go to her house ...
                                                                                         30
31
        so now, I'm building up a better relationship with her part of the family ... if I
                                                                                         31
                                                                                         32
32
        went back to jail it would be for them to think 'what are you doing with him?',
33
        you know what I mean? (Focus Group Blue Sky, August 11, 2011)
                                                                                         33
34
                                                                                         34
35 Conversely, 25-year-old Ben spent nine years in and out of prison. Similarly 35
36 for him, the return to prison is undesirable as he now believes his life is much 36
37 better outside of it and is motivated by the desire to perform his obligations to his 37
38 family. He (like two of his other colleagues) believes that the birth of his first child 38
39 changed the pattern:
                                                                                         39
40
                                                                                         40
41
                                                                                         41
        Before it was just girlfriends I had to think about ... but now I've got a kid,
42
        this time I went to prison all I could think about was I'd let her down, not just
                                                                                         42
43
        myself, I've let her down as well cause I'm not there to see her, you know what
                                                                                         43
        I mean, and look after her ... I wouldn't like to go to prison now ... it's alright
                                                                                         44
44
```

9781472424549.indb 233 2/3/2014 12:28:18 PM

```
1
         when you've got something to do during the day, which isn't much to do, but it's
                                                                                         1
 2
                                                                                         2
         something ... it's when its night-time and you're just sat there with [nothing] to
 3
                                                                                         3
         do and all you're doing is thinking and the only thing that kept coming into my
 4
                                                                                         4
         head was my daughter ... thinking I wanted to go home because I wanted to
                                                                                         5
 5
         see her, and I wouldn't want to go again just to have that feeling again, that gut
                                                                                         6
 6
         feeling again because it was horrible. (Focus Group Blue Sky, August 11, 2011)
 7
                                                                                         7
 8 Aside from the reward of praise from family and friends (and the stronger familial
 9 ties associated with this), these types of employment stimulate something else
10 amongst prisoners: a sense of personal aspiration. A comparison is sometimes 10
   made with this "intellectually-challenging" employment and "mundane" or 11
    "mediocre" jobs (repetitive and low-skilled tasks such as laundry work) that are 12
   typically deemed appropriate for the prisoner:
                                                                                        13
                                                                                        14
14
15
         Liam: I've never been in this line of work ... building sites, warehouses, things
                                                                                        15
16
         like that, but ... I've now discovered ... that it is something that I enjoy doing,
                                                                                        16
17
         compared to what I was doing before, which was something that I didn't like
                                                                                        17
18
         doing ... so, yes ... I've discovered something new about myself ... I didn't
                                                                                        18
                                                                                        19
19
         think I was into this sort of thing but now, obviously, I've changed completely.
                                                                                        20
20
21
         Oliver: What I like about this here is that it's not mediocre work ... Some of the
                                                                                        21
22
                                                                                        22
         community work jobs that people do are a bit ... mundane if you like, they have to
23
         steam and press clothes, that sort of thing. (Focus Group OxCAB, January 12, 2012)
                                                                                        23
24
                                                                                        24
25 The CAB also aims to equip people with the knowledge required to deal with any 25
   problems they face, as well as endeavoring to shape the way policies influence 26
   daily lives. According to Citizens Advice, their service provides "free, independent, 27
28 confidential and impartial advice to everyone on their rights and responsibilities" 28
29 (2012, no page). It is interesting that in this case, then, that the OxCAB is staffed 29
30 by prisoners, who society posits as not good citizens (Thompson 2000). And, 30
31 interviewees spoke about the development of their personal knowledge database 31
32 as a result of their work experience; particularly their ability to find sources of 32
33 support and information for themselves following future release. Facilitators 33
34 explained scenarios where prisoner-advisers are asked to help with form filling 34
35 and make suggestions about appropriate organizations for their fellow inmates. In 35
36 this respect, it can be argued that this turns the CAB itself into a training ground, 36
37 both in terms of the users and the prisoner-advisers themselves.
38
       Both of these examples illustrate the different methods by which prisoners 38
39 may negotiate a successful, permanent border crossing from carceral spaces to 39
40 liberal society outside. However, not all prisoners effectively enact these methods 40
   and there are a variety of reasons why certain offenders will return to prison. In 41
42 the next section of this chapter, I address a number of barriers to re-integration 42
43 (that may prompt a return journey through the prison gate), namely, prisoners' 43
44 attachment to the prison "home."
                                                                                        44
```

9781472424549.indb 234 2/3/2014 12:28:19 PM

## 1 The Prison "Home:" A Barrier to Re-integration 1 2 2 3 According to figures from the Ministry of Justice, in the quarter ending 3 4 September 2011, over 32,000 first-time receptions were made to the prison system 4 5 in England and Wales (see Table 11.1). During this same time, there were also 5 6 6 nearly 22,000 offenders discharged from determinate sentences. Of those, 2,500 7 had served more than four years in prison. This means, that in addition to the 7 8 prison/society relationship being highly fluid with numerous networks, there 8 9 is a large number of people re-entering society having spent a significant time 9 10 10 incarcerated within the specific prison lifestyle. 11 11 12 12 Prison reception and discharge figures for England and Wales, 13 13 Table 11.1 14 14 quarter ending September 2011 15 15 16 Number of first-time receptions 16 32,212 Number of discharges 17 21,677 18 Discharges after sentences > 4 years 2,560 19 19 Source: Ministry of Justice (MoJ) 2011. 20 20 21 21 22 22 23 There is a very clear relationship between recidivism and high levels of ex- 23 24 offender unemployment. Ex-offenders face many difficulties when seeking 24 25 employment including poor reading, writing and numeracy skills; behavioral and 25 26 health problems; debt and homelessness; as well as discrimination by employers 26 27 (Webster et al. 2001). According to Opperman, 50 percent of prisoners cannot read 27 28 and write or do basic mathematics. Hence, half of the prison population is lacking 28 29 in the skills required for 96 percent of jobs (2012: 24). Unemployment among 29 30 offenders is very high. A 1997 UK study found that employment of offenders 30 31 under probation was only 21 percent compared to around 60 percent of the general 31 32 population (Mair and May 1997). Fletcher et al. (1998) reported that ex-prisoners 32 33 are said to comprise between two and three percent of the average monthly inflow 33 34 to the unemployment pool. Aside from the personal issues that lack of a job may 34 35 create, research highlights the impact of this upon reoffending. Although there is 35 36 little direct evidence of a causal relationship between unemployment and crime, 36 37 studies at the individual level reveal that periods of unemployment are related to 37 38 periods of offending (Farrington 1996) and reconviction (May 1999). Currently, 38 39 recidivism in the UK is of serious concern,4 with more than a third of those released 39 40 40 41 41 Although it might be useful, raw reoffending rates between countries should not be 42 directly compared as there are a range of underlying differences in the justice systems and 42 43 43 the methods of calculation (See Ministry of Justice (MoJ) 2010. Compendium of Reoffending

9781472424549.indb 235 2/3/2014 12:28:19 PM

44 Statistics and Analysis: Ministry of Justice Statistics Bulletin. London: Home Office).

```
1 from prison committing another offence within the first year<sup>5</sup> (Ministry of Justice
 2 (MoJ) 2011). As such, the prison wall can be posited as a kind of border, with
 3 both "migrants" and "returnees" crossing in both directions for different lengths
                                                                                         3
 4 of time.
                                                                                         4
       Furthermore, with many jobs in the UK requiring a criminal records check,
                                                                                         5
 6 the offence is likely to have significant logistical and legal effects upon the life of
   the ex-offender—acting as a permanent reminder of their incarceration. For many
   prisoner volunteers, the reference from OxCAB is a major contributing factor to
 9 their decision to participate, as it goes a long way to prove their credentials to
   potential employers, particularly in the face of the decreased opportunities owing 10
11 to their criminal record:
                                                                                        11
12
                                                                                        12
13
                                                                                        13
        Liam: ... the fact that it's good for future references ... you're going to do well
                                                                                        14
14
        to get a reference when you leave prison, because obviously you've got the thing
15
        of having a criminal record, coming out of prison to get a job with employers not
                                                                                        15
16
        wanting to take you on, so obviously if you've done this you've got a head start,
                                                                                        16
17
        haven't you? (Focus Group OxCAB, January 12, 2012)
                                                                                        17
18
                                                                                        18
19 The potential negative consequences of being exposed as a former prisoner 19
20 were raised as a concern by many participants. For example, it is clear that there 20
21 remains a necessity for anonymity for staff who are prisoners to be retained with 21
22 regards to members of the public using the Bureau. Although it is advertised that 22
   the branch acts in partnership with Springhill, the prisoner-advisers have never 23
24 been individually identified as such to any clients. When asked to comment on 24
   anonymity and disclosure, the comments were varied:
                                                                                        25
26
                                                                                        26
                                                                                        27
27
        Oliver: I think it's quite important, but not to the people who volunteer ... they
28
        might not like prisoners giving them advice.
                                                                                        28
                                                                                        29
29
30
        Liam: I don't mind them knowing. They might look at it as ... you're giving
                                                                                        30
31
        back and you're changing your life around. (Focus Group OxCAB, January
                                                                                        31
32
                                                                                        32
         12, 2012)
33
                                                                                        33
34 Although CAB staff recalled instances where the media were critical of the use of 34
   prisoners as advisers (with one referring to the "Con Advice Bureau"), facilitators 35
36 maintain that the prisoner status is of no more relevance to the job role than 36
   someone's age or sexuality. This is largely based on the quality of work that CAB 37
38 receives from its prisoner volunteers, the positive feedback, letters of thanks, and 38
39 even monetary contributions, which members of the public offer in return for the 39
40
   service. Certainly, the invisible nature of the prisoner-adviser renders them able to 40
41
                                                                                        41
42
          The report found that 39.3 percent of adults were re-convicted. This is defined as 42
   offences committed in a one-year follow-up period and convicted within the follow up 43
                                                                                        44
44 period or a further six month waiting period.
```

9781472424549.indb 236 2/3/2014 12:28:19 PM

1 exert their participation in ways that may not be afforded by their exposure in this 2 environment. However, it could be argued that the elision of volunteers' identities 2 3 as prisoners serves precisely to erase the "prisoner" as "citizen" while ensuring 3 4 that he/she must simultaneously give advice to others about how to successfully 4 5 5 participate in civic regimes. 6 Conversely, my interviewees describe Blue Sky's workplace, where 7 disclosure is one of the eligibility requirements, as one where the common 7 8 ground is welcoming. No-one is forced to lie to anyone, as both employees and 8 9 facilitators are aware of individuals having spent time in prison. Ben and Rich also 9 10 commented upon the negative treatment they encountered when visiting the Job 11 Centre to claim their Job Seeker's Allowance, and the difficulty in finding a job 11 12 they have experienced. 12 13 13 14 14 Rich: They treat you like you're trashy on that Job Seekers' [Allowance] ... 15 15 16 Ben: ... you go in and they just talk down to you. They know you're on the dole, 16 17 they know you're coming to sign on, you're getting your money for [nothing] ... 17 18 They like really belittle you and talk down to you ... 18 19 19 20 Rich: And they always say to you 'Why haven't you found a job, there's all these 20 21 jobs out there?' ... but it's like you apply for hundreds and hundreds of jobs and 21 22 they don't understand that not every job you are going to get. (Focus Group Blue 22 23 Sky, August 11, 2011) 23 24 24 25 I note here that social processes of inclusion and exclusion critically depend 25 26 on the categorization of people as belonging and non-belonging (Ralph and 26 27 Staeheli 2011: 523). However, this categorization is less about the subjective 27 28 feelings of the individual and more about powerful actors such as societal elites, 28 29 and political authority figures, for example, saying who belongs and who does not 29 30 (Castles and Davidson 2000, Crowley 1999, Ilcan 2002). Membership must be 30 31 validated (Young 2011). Drawing upon Probyn (1996), ex-offenders clearly exist 31 32 between two interrelated states that together define belonging: that of "being," and 32 33 that of "longing." There is a definite antagonism between the actual and idealized 33 34 meaning of home (Ralph 2009). It is unsettling for those released from prison to 34 35 discover that, despite every effort to sever all ties to carceral spaces, they may no 35 36 longer belong in the place they always called their home. The reality of return to 36 37 life outside prison may be far from the one that was dreamt about. For some, this 37 38 may create a disenchantment, but more importantly, forces others "to revise their 38 39 self-identities and articulate a liminal status as both insiders and outsiders" (Ralph 39 40 and Staeheli 2011: 523). 41 In recent years, geographies of home have come to be theorized as both 41 42 material and symbolic, located on the threshold between past memories, the 42 43 everyday present and future dreams and fears (Blunt and Varley 2004). In similar 43

9781472424549.indb 237 2/3/2014 12:28:19 PM

44 vein, Baer (2005) illustrates the manner in which prisoners "decorate" their cells 44

1 with items considered mundane in the "outside," in order to provide a material link 2 to the non-prison world. Equally, for migrants, the desire to pin down identities 3 to a fixed home provides a stable sense of self in a world characterized by flux 4 (Conway 2005). This flux is intrinsic to my on-going research surrounding the 4 5 relationship, and more specifically the "boundary traffic," between prison and 5 society (Turner 2013). 6 7 7 Scholars problematize notions of home as a fixed entity or physical dwelling place (Brettell 2006, Datta 2010). Instead, home is linked to local networks and 9 communities, or even national identities through ideologies and practices with both 9 10 humans and non-humans (Jacobs and Smith 2008, McDowell 1997, Miller 2001). 10 11 Home is also a threshold-crossing concept, traversing the boundaries across time/ 11 12 space. It is therefore messy, mobile, blurred, and confused (Ahmed et al. 2003, 12 13 Nowicka 2007). For Ralph and Staeheli, "the challenge ... is to conceptualize 13 14 the simultaneity of home as sedentarist and as mobile" (2011: 518). Therefore, 14 15 the concept of home can be both dynamic and moored—a location, or a set of 15 16 relationships that shape identities and feelings of belonging. Mobility and stasis, 16 17 displacement and placement, as well as roots and routes go into the making of 17 18 home (Clifford 1997, Gustafson 2001). This ambiguity about "home" is well 18 19 researched, positing the possibility of multiple homes (Constable 1999, Ní 19 20 Laoire 2007, 2008a, 2008b). 21 Recent work considers the generation of "hybrid" identities (Brubaker and 21 22 Cooper 2000, Walter 2004, 2006, Yau 2007). Home, therefore, incorporates both 22 a lived and longed for state (Ralph and Staeheli 2011: 522). Fluid, fragmented, 23 24 or partial identities do not exclude the desire for an integrated, whole, and stable 24 25 identification with home (Varley 2008, Young 1997). This is of particular interest 25 26 when we consider penal spaces, and the generation of a hybrid attachment 26 27 to both prison and the outside community they are released into. Participants 27 28 also acknowledged the way that ex-offenders generate attachment to a prison 28 "homeland," which results in further inability to forge positive links with the 29 30 communities they are released into—making a return journey across the prison/30 31 31 non-prison border all the more likely. 32 Scholars such as Hayner and Ash (1939) illustrate the informal rules created 32 33 by inmate hierarchies, or gang allegiances, which exist alongside those of the 33 34 administration. Other attachments may include adhering to prison jargon—which 34 35 often becomes a subconscious activity (Fox 1999). They might become part of 35 36 the system of supply and demand that is prominent in prison life, where everyday 36 37 objects such as the foil in sweet wrappers become valuable trading commodities 37 38 due to their alternative use as aids in drug-taking (Valentine and Longstaff 1998). 38 39 This "inside" world soon becomes a domestic regime, a way of life, and in 39 40 many cases a "home"—something that became clear to me even through the 40 conversational language used when talking about the prison. On one occasion, an 41 42 unintentional use of the word "home" sparked discussion: 42 43 43 44 44 JT: And so when you get home, oh sorry, I've said it again ...

9781472424549.indb 238 2/3/2014 12:28:19 PM

1	Ian: [laughs]	1
2	ian. [magno]	2
3	Oliver: It's alright it is home.	3
4	Onven iv a unigni iv ia nome.	4
5	Liam: I find myself saying that all the time when I'm on home leave, for	5
6	instance D-cat prisoners can go home, I say to the missus or whatever, 'I've	6
7	got to go home [back to prison] tomorrow,' I'm at home but I still say it.	7
8	(Focus Group OxCAB, January 12, 2012)	8
9	(1 ovab Group Greens, various) 12, 2012)	9
	However, for some, the ambivalence towards the prison environment is clear.	10
	Ben described to me how he settles fairly quickly into the routine of prison life,	11
	always easily achieving the most sought-after jobs, and learning to do what was	12
	necessary to "make it look good." The former-prisoners are quick to recognize the	13
	leniencies of the prison environment, with one describing it as "a boarding school	14
	where you just don't get to go home at the weekend." When I asked Ben if he	15
	wanted to go back he said not seeing his daughter and losing his job would be the	16
	only downside to it. Harman et al. (2007), for example, use evidence sourced from	
	wives of incarcerated prisoners who are affronted and dismayed at the degree of	
	free time and relaxation that their male partners enjoy when in prison, at precisely	
	the time when they are having to manage both the family finances and the children	
	themselves. There is also a clear recognition of the fact that some of the people who	
	experienced prison found it to be less harsh than their original pre-conceptions.	
	May and Wood (2005) demonstrate that many American prisoners would prefer	
	to go to prison than do community service, house arrest, or "boot camp" when	
	offered the choice. Furthermore, there are others who purposefully make prison	
26	a return destination if they are not succeeding in the outside world upon release.	26
	Prisoners can receive basic needs, such as shelter and food, but may also be offered	
28	opportunities not enjoyed by some people on the "outside," such as enhanced access	28
29	to education (Cohen 2012) or a social network that they might lack elsewhere	29
30	(Howerton et al. 2009). As such, a return journey to a homeland widely defined as	30
31	problematic and undesirable may still exhibit appeal for this group of people.	31
32	For ex-prisoners, it seems they are torn. As discussed earlier in the chapter,	32
33	prisoners may have families on the outside, often aiding their reintegration into	33
34	liberal society. However, the friendships or "families" that are often metaphorically	34
35	created in prison can also be strong—particularly for those with dysfunctional	35
36	upbringings and other difficulties with their biological kin. This sense of ambiguity	36
	comes when prisoners exhibit a sense of allegiance with the other inmates. This	
38	sense of allegiance is something I explored with my interviewees insofar as it	38
	makes Blue Sky something of a nurturing environment; its employees can remain	39
40	within the comfort blanket of like-minded people for the daunting and often-	40
41	difficult first six months after release. Rich comments:	41
42		42
43	I don't know, there just seems to be something between people, because they've	43
44	done the same kind of thing it's not like we start a new job and everyone's	44

9781472424549.indb 239 2/3/2014 12:28:20 PM

```
1
        law abiding citizens and none of them have seen police unless they've phoned
                                                                                      1
 2
                                                                                      2
        'em, we're all the same so when we come to this job ... you know that he's
 3
        been in prison and he has, so you feel comfortable ... (Focus Group Blue Sky,
                                                                                      3
                                                                                      4
 4
        August 11, 2011)
                                                                                      5
 5
 6 Other recent work within a carceral setting notes particularly how prison may
                                                                                      6
   constitute a positive place of friendship (Caine 2006), or generate a hybrid form
   of prisoner citizenship (Turner 2012). Bronson (2008) observed the intense
   friendships that are forged within the prison environment, with commonalities
10 provided by jobs on the outside, religions, birthplace or hobbies. These friendships 10
   also become intensified by the close contact of the penal environment, facilitating 11
                                                                                     12
12 relationships as strong as familial ties:
13
                                                                                     13
                                                                                     14
14
        Jake: Three or four guys in here I consider almost like blood brothers. Like
15
        they're real relatives. I know I could tell them anything, show them any side of
                                                                                     15
16
        me, whatever. (Bronson 2008: 79, emphasis added)
                                                                                     16
17
                                                                                     17
18 As such, these relationships further complicate the engagements by prisoners with 18
19 the prison/non-prison boundary—creating a depth to the border that exists well 19
20 beyond the prison gate—both blurring its solid definition and reproducing it as a 20
21 two-way interface between the opposing sides.
                                                                                     21
22
                                                                                     22
23
                                                                                     23
                                                                                     24
24 Conclusion
                                                                                     25
25
26 In this chapter I consider the prison as one, among many, manifestations of a 26
   border. This is a boundary different to that crossed by other populations—in scale, 27
28 legality, expectation, etc.—meaning that the prisoner allows us to move away from 28
29 the typical populations encountered in border studies to consider the novel power 29
30 relationships that ensue as this quite particular boundary between "outside" and 30
31 "carceral" space is crossed (and often blurred). By illustrating the complexities 31
32 of this situation in relation to prisoner employment programs I present one way 32
33 in which we can re-conceptualize traditional notions of the border in order to 33
34 unravel the numerous scales, the differing boundaries, and multiple power-space 34
   geometries that operate when different types of people move across and between 35
36
   variously defined territorial/legal borders.
                                                                                     36
37
       In particular, this chapter considers that, while prison authorities would aim to 37
38 produce ex-offenders that successfully negotiate a permanent border crossing from 38
39 prison to society, high levels of recidivism in the UK are indicative of the number 39
40 of individuals who are more likely to participate in a frequent cycle of leaving and 40
41 returning. Prisoners and ex-offenders may generate a hybrid attachment to both 41
42 prison and the outside community into which they are released. However, those 42
43 like OxCAB and Blue Sky recognize the support of peers that ex-offenders may 43
44 subconsciously require during a period in their lives where a sense of "home" 44
```

9781472424549.indb 240 2/3/2014 12:28:20 PM

1	might be ambiguous. Trapped between the place that they want to belong to and	1
	the one that binds them, the time spent in prison may indeed render them ever	2
3	more absent from the societies they are released into, with their "prison home"	3
4	remaining ever present in their everyday lives. The sentiment is worrying, as one	4
5	interviewee commented, "Prison has totally changed me but, deep down, you	5
6	can never really leave" (Focus Group Blue Sky, August 11, 2011).	6
7	In view of this, however counter-intuitive they seem, prisoners and ex-prisoners	7
8	may hold positive attitudes to prison, and this should be recognized by key agents	8
	in the penal system in order to produce a "person-centered approach to supporting	9
	resettlement" (Howerton et al. 2009: 458). In this way, perhaps paying attention to	10
	the hybridity of both "home" and prisoner-migrant may facilitate the reintegration	11
	from "inside" to "outside" more effectively, that is, a one-way journey through the	12
	prison gate to liberal society.	13
14		14
15	D 4	15
	References	16
17	A1 10 0 4 1 0 F 6 AM 101 11 M (1) 2002 H 6 7	17
	Ahmed, S., Castaneda, C., Fortier, A.M., and Sheller, M. (eds). 2003. <i>Uprootings/</i>	18
19	Regroundings: Questions of Home and Migration. Oxford: Berg.	19
21	Aitken, S. and Plows, V. 2010. Overturning Assumptions about Young People, Border Spaces and Revolutions. <i>Children's Geographies</i> , 8(4), 327–33.	20 21
	Amoore, L. 2006. Biometric Borders: Governing Mobilities in the War on Terror.	22
23	Political Geography, 25(3), 336–51.	23
	Anderson, M. 1996. Frontiers: Territory and State Formation in the Modern	24
25	World. Cambridge, MA: Polity Press.	25
	Andreas, P. 2003. Redrawing the Line: Borders and Security in the Twenty-first	
27	Century. <i>International Security</i> , 28(2), 78–111.	27
	Ash, J. 2010. Teleplastic Technologies: Charting Practices of Orientation	28
29	and Navigation in Videogaming. Transactions of the Institute of British	
30	Geographers, 35(3), 414–30.	30
31	Baer, L.D. 2005. Visual Imprints on the Prison Landscape: a Study on the	31
32	Decorations in Prison Cells. Tijdschrift voor Economische en Sociale	32
33	Geografie, 96(2), 209–17.	33
34	Baer, L.D. and  Ravneberg, B. 2008.  The  Outside  and  Inside  in  Norwegian  and  English	34
35	Prisons. Geografiska Annaler Series B-Human Geography, 90B(2), 205–16.	35
36	Barke, M. 2001. Housing, Space and Society. Introducing Social Geographies,	36
37	edited by R. Pain, M. Barke, D. Fuller, J. Gough, R. MacFarlane, and G. Mowl.	37
38	London: Arnold.	38
39	,	39
40	Expansion of Punishment. Law and Social Inquiry—Journal of the American	40
41	<i>Bar Foundation</i> , 35(1), 1–38.	41
	Berg, E. and van Houtum, H. 2003. Routing Borders between Territories,	42
43	Discourses, and Practices. Burlington, VT: Ashgate.	43
/1 /1		44

9781472424549.indb 241 2/3/2014 12:28:20 PM

1	Blunt, A. and Varley, A. 2004. Geographies of Home. Cultural Geographies,	1
2	11(1), 3–6.	2
3	Bonds, A. 2006. Profit from Punishment? The Politics of Prisons, Poverty	3
4	and Neoliberal Restructuring in the Rural American Northwest.	4
5	<i>Antipode</i> , 38(1), 174–7.	5
6	Brettell, C.B. 2006. Introduction: Global Spaces/Local Places: Transnationalism,	6
7	Diaspora, and the Meaning of Home. Identities—Global Studies in Culture and	7
8	Power, 13(3), 327–34.	8
9	Bronson, E.F. 2008. "He ain't my brother he's my friend." Friendship in	9
10	Medium Security Prison. Critical Issues in Justice and Politics, 1(1), 63–74.	10
11	Brubaker, R. and Cooper, F. 2000. Beyond "Identity." Theory and Society,	11
12	29(1), 1–47.	12
13	Caine, B. 2006. Prisons as Spaces of Friendships in Apartheid South Africa.	13
14	History Australia, 3(2), 42.41–42.13.	14
15	Caldeira, T. 2000. City of Walls: Crime, Segregation, and Citizenship in São	15
16	Paulo. Berkeley, CA: University of California Press.	16
17	Castles, S. and Davidson, A. 2000. Citizenship and Migration: Globalization and	17
18	the Politics of Belonging. London: Macmillan.	18
19	Che, D. 2005. Constructing a Prison in the Forest: Conflicts over Nature, Paradise,	19
20	and Identity. Annals of the Association of American Geographers, 95(4), 809–31.	20
21	Citizens Advice Bureau. 2012. About Us. Citizens Advice Bureau. [Online].	21
22	Available at: http://www.citizensadvice.org.Uk/index/aboutus.htm [accessed:	22
23	June 1, 2012].	23
24	Clifford, J. 1997. Routes: Travel and Translation in the Late Twentieth Century.	24
25	London; Cambridge, MA: Harvard University Press.	25
26	Cohen, S. 2012. Beyond Three Hots and a Cot: The Making of Places in Placeless	26
27	Prisons. Paper to the Annual Meeting of the Association of American	27
28	Geographers, New York, NY, February 26.	28
29	Comfort, M. 2002. "Papa's house:" The Prison as Domestic and Social Satellite.	29
30	Ethnography, 3(4), 467–99.	30
31	Comfort, M. 2008. Doing Time Together: Love and Family in the Shadow of the	31
32	Prison. Chicago, IL: University of Chicago Press.	32
33	Constable, N. 1999. At Home but Not At Home: Filipina Narratives of Ambivalent	33
34	Returns. Cultural Anthropology, 14(2), 203–28.	34
35	Conway, D. 2005. Transnationalism and Return: "Home" as an Enduring Fixture	
36	and "Anchor." The Experience Of Return Migration: Caribbean Perspectives,	36
37	edited by R. Potter, D. Conway, and J. Phillips. London: Ashgate.	37
38	Coulibaly, M. and Burayidi, M. 2010. Assessment and Removal of Prison's Effect	
39	on the Profiles of Rural Host Communities. Paper to the Annual Meeting of the	39
40	Association of American Geographers, Washington, DC, April 17.	40
41	Crawford, A. 2008. From the Shopping Mall to the Street Corner: Dynamics	
42	of Exclusion in the Governance of Public Space. Paper to the Worldwide	
43	Universities Network Colloquium, International and Comparative Criminal	43
44	Justice and Urban Governance, University of Leeds, UK, June 26–8.	44

9781472424549.indb 242 2/3/2014 12:28:20 PM

- 1	Crowley, J. 1999. The Politics Of Belonging: Some Theoretical Considerations.	- 1
2	The Politics of Belonging: Migrants and Minorities in Contemporary Europe,	2
3	edited by A. Geddes and A. Favell. Aldershot: Ashgate.	3
4	Daniel, W.R. 1991. Prisons and Crime Rates in Rural Areas: the Case of Lassen	4
5	County. Humboldt Journal of Social Relations, 17 (1&2), 129–70.	5
6	Datta, A. 2010. The Translocal City: Home and Belonging among East-European	6
7		7
8	edited by K. Brickell and A. Datta. London: Ashgate.	8
9	Davis, M. 1998. City of Quartz: Excavating the Future in Los Angeles.	9
10	London: Pimlico.	10
11	Dittmer, J. 2007. The Tyranny of the Serial: Popular Geopolitics, the Nation, and	11
12	Comic Book Discourse. <i>Antipode</i> , 39(2), 247–68.	12
13	Dyer, J. 2000. The Perpetual Prison Machine: How America Profits From Crime.	13
14		14
15	Farrall, S. 2004. Social Capital and Offender Reintegration: Making Probation	15
16	Desistance Focused. After Crime and Punishment: Pathways to Offender	16
17	Reintegration, edited by S. Maruna and R. Immarigeon. Cullompton: Willan	17
18	Publishing.	18
19	Farrington, D.P. 1996. Criminological Psychology: Individual And Family Factors	19
20	in the Explanation and Prevention of Offending. Working With Offenders:	20
21	Psychological Practice in Offender Rehabilitation, edited by C. Hollin.	21
22	Chichester: Wiley.	22
23	Farrington, K. and Parcells, R.P. 1991. Correctional Facilities and Community	23
24	Crime Rates: Alternative Hypotheses and Competing Explanations. Humboldt	24
25	Journal of Social Relations, 17(1&2), 17–127.	25
26	Fiddler, M. 2010. Four Walls and What Lies Within: the Meaning of Space and	26
27	Place in Prisons. Prison Service Journal, 187, 3–8.	27
28	Fletcher, D.R., Woodhill, D., and Herrington, A. 1998. Building Bridges into	28
29	Employment and Training for Ex-Offenders. York: Joseph Rowntree Foundation.	29
30	Forest County Conservation District and Planning Commission. 1998.	30
31	Comprehensive Plan. Tionesta, PA: Forest County Conservation District and	31
32	Planning Commission.	32
33	Foucault, M. (translated by Miskowiec, J.) 1986. Of Other Spaces. <i>Diacritics—A</i>	33
34	Review of Contemporary Criticism, 16(1) 22–7.	34
35	Fox, K.J. 1999. Changing Violent Minds: Discursive Correction and Resistance	35
36	in the Cognitive Treatment of Violent Offenders in Prison. Social	36
37	<i>Problems</i> , 46(1), 88–103.	37
38	Fyfe, N.R. and Bannister, J. 1996. City Watching: Closed Circuit Television	38
39	Surveillance in Public Spaces. Area, 28(1), 37–46.	39
40	Gill, N. 2009. Governmental Mobility: the Power Effects of the Movement	40
41	of Detained Asylum Seekers around Britain's Detention Estate. Political	41
42	Geography, 28(3), 186–96.	42
43	Gilmore, R.W. 2007. Golden Gulag: Prisons, Surpluses, Crisis, and Opposition in	43
44	Globalizing California. London: University Of California Press.	44

9781472424549.indb 243 2/3/2014 12:28:20 PM

1	Graffam, J., Shinkfield, A.J., Mihailides, S., and Lavelle, B. 2005. Creating a	1
2	Pathway to Reintegration: The Correctional Services Employment Pilot	2
3	Program (CSEPP): Final Report to Department of Justice. Melbourne:	3
4	Deakin University.	4
5	Gustafson, P. 2001. Roots and Routes. <i>Environment and Behavior</i> , 33(5), 667–86.	5
6	Harcourt, B.E. 2005. Policing L.A.'s Skid Row: Crime and Real Estate Development	6
7	[An Experiment in Real Time]. <i>University of Chicago Legal Forum</i> , 325–404.	7
8	Available at: http://papers.ssrn.com/sol3/papers.cfm?abstract_id=739130	8
9	[accessed: October 1, 2012].	9
10	Harman, J.J., Smith, V.E., and Egan, L.C. 2007. The Impact of Incarceration on	
11	Intimate Relationships. Criminal Justice and Behavior, 34(6), 794–815.	11
12	Hayner, N.S. and Ash, E. 1939. The Prisoner Community as a Social Group.	
13	American Sociological Review, 4(3), 362–9.	13
14	Henriques, U.R.Q. 1972. The Rise and Decline of the Separate System of Prison	
15	Discipline. <i>Past and Present</i> , 54, 61–93.	15
16	Her Majesty's Inspectorates of Prisons and Probation (HMIPP). 2001. Through	
17	the Prison Gate: A Joint Thematic Review by HM Inspectorates of Prisons and	17
18	Probation. London: Home Office.	18
19	Home Office. 2004. Reducing Re-offending: National Action Plan. London: Home	
20	Office Communication Directorate.	20
21	Home Office. 2006. A Five Year Strategy for Protecting the Public and Reducing	
22	Re-offending. London: Home Office.	22
23	Hooks, G., Mosher, C., Genter, S., Rotolo, T., and Lobao, L. 2010. Revisiting the	
24	Impact of Prison Building on Job Growth: Education, Incarceration, and County-	
25		25
26	Howerton, A., Burnett, R., Byng, R., and Campbell, J. 2009. The Consolations	
27	of Going Back to Prison: What "Revolving Door" Prisoners Think of their	
28		28
29	Hyndman, J. and de Alwis, M. 2004. Bodies, Shrines, and Roads: Violence,	
30	(Im)Mobility and Displacement in Sri Lanka. Gender, Place and	
31	Culture, 11(4), 535–57.	31
32	Ilcan, S. 2002. Longing in Belonging: The Cultural Politics of Settlement. New	
33	York, NY: Praeger.	33
34	Jacobs, J.M. and Smith, S.J. 2008. Living Room: Rematerialising Home.	
35	Environment and Planning A, 40(3), 515–19.	35
36	Jones, R. 2009a. Agents of Exception: Border Security and the Marginalization	
37	of Muslims in India. Environment and Planning D-Society and Space,	
38		38
	Jones, R. 2009b. Categories, Borders and Boundaries. <i>Progress in Human</i>	
40 41	Geography, 33(2), 174–89. Krasner, S.D. 1985. Structural Conflict: The Third World against Global	40 11
		41 42
42 43		43
43 44		43 44

9781472424549.indb 244 2/3/2014 12:28:21 PM

1	Lemke, T. 2001. "The birth of bio-politics:" Michel Foucault's Lecture at	1
2	the Collège de France on Neo-liberal Governmentality. Economy and	2
3	Society, 30(2), 190–207.	3
4	Loyd, J., Burridge, A., and Mitchelson, M. 2009. Thinking (and Moving) Beyond	4
5	Walls and Cages: Bridging Immigrant Justice and Anti-prison Organizing in	5
6	the United States. Social Justice, 36(2 (116)), 85–103.	6
7	Loyd, J., Mitchelson, M., and Burridge, A. 2012. Beyond Walls and Cages:	7
8	Prisons, Borders, and Global Crisis. Athens: University of Georgia Press.	8
9	Lynch, M. 2001. From the Punitive City to the Gated Community: Security and	9
10	Segregation across the Social and Penal Landscape. University of Miami Law	10
11	<i>Review</i> , 56, 89–112.	11
12	Mair, G. and May, C. 1997. Offenders on Probation. London: Home Office.	12
13	May, C. 1999. Explaining Reconviction Following a Community Sentence: The	13
14	Role of Social Factors. London: Home Office Research Study 192.	14
15	May, D.C. and Wood, P.B. 2005. What Influences Offenders' Willingness to Serve	15
16	Alternative Sanctions? <i>The Prison Journal</i> , 85(2), 145–67.	16
17	McClintock, A. 2009. Paranoid Empire: Specters from Guantánamo and Abu	17
18	Ghraib. Small Axe, 13(1), 50–74.	18
19	McDowell, L. 1997. Introduction: Homeplace. Undoing Place: A Geographical	19
20	Reader, edited by L. McDowell. London: Arnold.	20
21	The state of the s	21
22	offending Among First-time Juvenile Offenders: The Indianapolis Experiment.	22
23	Justice Quarterly, 24(2), 221–46.	23
24	Millay, J.R. 1991. From Asylum to Penitentiary: the Social Impact of Eastern	
25	Oregon Correctional Institution Upon Pendleton. Humboldt Journal of Social	25
26	<i>Relations</i> , 17(1&2), 171–95.	26
27		27
28	Matter, edited by D. Miller. London: University College London.	28
29	Miller, D. 2001. Home Possessions: Material Culture behind Closed Doors.	29
30	Oxford: Berg.	30
31	Mills, A. and Codd, H. 2008. Prisoners' Families and Offender Management:	31
32	Mobilizing Social Capital. <i>Probation Journal</i> , 55(1), 9–24.	32
	Ministry of Justice (MoJ). 2010. Compendium of Reoffending Statistics and	
34	Analysis: Ministry of Justice Statistics Bulletin. London: Home Office.	34
35	Ministry of Justice (MoJ). 2011. Adult Re-Convictions: Results From the 2009	35
36	Cohort England and Wales. London: Home Office.	36
37	Neumann, A.L. 2000. California Behind Bars. [Online]. Available at: http://www.	37
38	corrections.com/news/article/6817 [accessed: February 22, 2010].	38
39	Newman, D. (ed.). 1999. Boundaries, Territory, and Postmodernity. London;	39
40	Portland, OR: Frank Cass.	40
	Ní Laoire, C. 2007. The "green green grass of home"? Return Migration to Rural	
42		42
	Ní Laoire, C. 2008a. Complicating Host-newcomer Dualisms: Irish Return	
44	Migrants as Home-comers or Newcomers? <i>Translocations</i> , 4(1), 35–50.	44

9781472424549.indb 245 2/3/2014 12:28:21 PM

1	Ní Laoire, C. 2008b. "Settling back"? A Biographical and Life-course Perspective	1
2	on Ireland's Recent Return Migration. Irish Geography, 41(2), 195–210.	2
3	Nowicka, M. 2007. Mobile Locations: Construction of Home in a Group of Mobile	3
4	Transnational Professionals. Global Networks—a Journal of Transnational	4
5	Affairs, 7(1), 69–86.	5
6	Office of the Attorney General. 2001. Memorandum: Interviews Regarding	6
7	International Terrorism to All United States Attorneys and Members of the	7
8	Anti-Terrorism Task Forces. Unpublished memorandum, November 9.	8
9	Ogborn, M. 1995. Discipline, Government and Law: Separate Confinement in the	9
10	Prisons of England and Wales, 1830—1877. Transactions of the Institute of	10
11	British Geographers, 20(3), 295–311.	11
12	Opperman, G. 2012. Doing Time: Prisons in the 21st Century. Epsom: Bretwalda.	12
13	Paasi, A. 1996. Territories, Boundaries, and Consciousness: The Changing	
14	Geographies of the Finnish-Russian Boundary. Chichester; New York,	14
15	NY: J. Wiley and Sons.	15
16	Paasi, A. 1999. Boundaries as Social Processes: Territoriality in the World of	16
17	Flows. Boundaries, Territory and Postmodernity, edited by D. Newman.	17
18	London: Frank Cass.	18
19	Pallot, J. 2005. Russia's Penal Peripheries: Space, Place and Penalty in	19
20	Soviet and Post-soviet Russia. Transactions of the Institute of British	20
21	Geographers, 30(1), 98–112.	21
22	Peck, J. 2003. Geography and Public Policy: Mapping the Penal State. Progress in	22
23	Human Geography, 27(2), 222–32.	23
24	Pickren, G. 2011. "Factories with fences:" the Prison E-waste Recycling Factory	24
25	at the Intersection of Green Governance and Labor Market Discipline. Paper	25
26	to the Annual Meeting of the Association of American Geographers, Seattle,	26
27	WA, April 15.	27
28	Power, E. 2009. Border-processes and Homemaking: Encounters with Possums in	28
29	Suburban Australian Homes. Cultural Geographies, 16(1), 29–54.	29
30	Pratt, A. 2005. Securing Borders: Detention and Deportation in Canada.	30
31	Vancouver: UBC Press.	31
32	Pratt, J. 2002. Punishment and Civilization: Penal Tolerance and Intolerance in	32
33	Modern Society. London: Sage.	33
34	Probyn, E. 1996. Outside Belongings. New York, NY; London: Routledge.	34
35	Ralph, D. 2009. "Home is where the heart is"? Understandings of "Home"	35
36	Among Irish-born Return Migrants from the United States. Irish Studies	36
37	Review, 17(2), 183–200.	37
38	Ralph, D. and Staeheli, L.A. 2011. Home and Migration: Mobilities, Belongings	38
39	and Identities. Geography Compass, 5(7), 517–30.	39
40	Ridgley, J. 2008. Cities of Refuge: Immigration Enforcement, Police, and	40
41	the Insurgent Genealogies of Citizenship in U.S. Sanctuary Cities. Urban	41
42	Geography, 29(1), 53–77.	42
43		43
44		44

9781472424549.indb 246 2/3/2014 12:28:21 PM

1	Rollenhagen, M. 1999. Wisconsin City Shows Jails Don't Hurt Property Value.	1
2	[Online]. Available at: http://www.cleveland.com/news/pdnews/metro/	2
3	Sunday/ca13hou.ssf [accessed by request].	3
4	Sparke, M. 2006. A Neoliberal Nexus: Citizenship, Security and the Future of the	4
5	Border. Political Geography, 30(2), 151–80.	5
6	Sparks, R. 2002. Out of the "Digger:" the Warrior's Honour and the Guilty	6
7	Observer. Ethnography, 3(4), 556–81.	7
8	Sundberg, J. 2008. "Trash-talk" and the Production of Quotidian Geopolitical	8
9	Boundaries in the USA-Mexico Borderlands. Social and Cultural	9
10	Geography, 9(8), 871–90.	10
11	Tewksbury, R. 2002. Validity and Utility of the Kentucky Sex Offender Registry.	11
12	Federal Probation, 66 (1), 21–6.	12
13	Thompson, J. 2000. Critical Citizenship: Boal, Brazil and Theatre in Prisons.	13
14	Annual Review of Critical Psychology, 2, 181–91.	14
15	Turner, J. 2012. Criminals with "Community Spirit": Practising Citizenship in the	15
16	Hidden World of the Prison. <i>Space and Polity</i> , 16(3), 321–34.	16
17	Turner, J. 2013. Disciplinary Engagements with Prisons, Prisoners and the Penal	17
18	System. Geography Compass, 7(1), 35–45.	18
19	US Department of Justice, Bureau of Justice Statistics. 2000. Sourcebook of	19
20	Criminal Justice Statistics. [Online]. Available at: http://www.albany.edu/	20
21	sourcebook/ [accessed: August 21, 2013].	21
22	Valentine, G. and Longstaff, B. 1998. Doing Porridge: Food and Social Relations	22
23	in a Male Prison. Journal of Material Culture, 3(2), 131–52.	23
24		24
25	Environment and Planning D: Society and Space, 26(1), 47–67.	25
26	Venn, C. 2009. Neoliberal Political Economy, Biopolitics and Colonialism	26
27	a Transcolonial Genealogy of Inequality. Theory Culture and	27
28	Society, 26(6), 206–33.	28
29	Vergara, C.J. 1995. The New American Ghetto. New Brunswick, NJ: Rutgers	
30	University Press.	30
	Wacquant, L. 2000. The New "Peculiar Institution:" On the Prison as Surrogate	
32	Ghetto. <i>Theoretical Criminology</i> , 4(3), 377–89.	32
	Wacquant, L. 2001. Deadly Symbiosis: When Ghetto and Prison Meet and Mesh.	
34	Mass Imprisonment in the United States, edited by D. Garland. London: Sage.	34
35	Wacquant, L. 2009. The Body, the Ghetto and the Penal State. Qualitative	
36	Sociology, 32(1), 101–29.	36
	,	37
38	* * * * * * * * * * * * * * * * * * * *	38
	Walter, B. 2006. English/Irish Hybridity: Second-generation Diasporic Identities.	
40	International Journal of Diversity in Organisations, Communities and	
41	<i>Nations</i> , 5, 17–24.	41
	Waltz, K. 1999. Globalization and Governance. [Online]. Available at: http://	42
43	www.mtholyoke.edu/acad/intrel/walglob.htm [accessed: December 15, 2008].	43
44		44

9781472424549.indb 247 2/3/2014 12:28:21 PM

1 2 3 4 5 6 7	<ul> <li>Webster, R., Hedderman, C., Turnbull, P., and May, T. 2001. Building Bridges to Employment for Prisoners. Home Office Research Study 226. London: HMSO.</li> <li>Yau, N. 2007. Celtic Tiger, Hidden Dragon: Exploring Identity among Second Generation Chinese in Ireland. Translocations, 2(1), 48–69.</li> <li>Young, I.M. 1997. Intersecting Voices: Dilemmas of Gender, Political Philosophy and Policy. Princeton, NJ: Princeton University Press.</li> <li>Young, I.M. 2011. Justice and the Politics of Difference. Princeton, NJ: Princeton</li> </ul>	1 2 3 4 5 6 7
8	University Press.	8
9	·	9
10		10
11		11
12		12
13		13
14		14
15		15
16		16
17		17
18		18
19		19
20		20
21		21
22		22
23		23
24		24
25 26		25 26
27		27
28		28
29		29
30		30
31		31
32		32
33		33
34		34
35		35
36		36
37		37
38		38
39		39
40		40
41		41
42		42
43		43
44		44

9781472424549.indb 248 2/3/2014 12:28:22 PM

1	Chapter 12	1
2	0 1 '	2
3	Conclusion	3
4		4
5	Corey Johnson	5
6		6
7		7
8		8
9		9
	Borders in Everyday Life	10
11		11
	Not too far from where I live, but very far from an international land border,	
	Kiawah Island, South Carolina, is part of our bordered world. Kiawah just happens	
	to be my most recent encounter with bordering in everyday life, and at the risk	
	of trivializing the significant trends explored in this edited volume, I open with	
	this anecdote to illustrate one modern face of bordering. A barrier island near	
	Charleston, Kiawah's beautiful beaches and world class golf courses attract a	
	particular class of privileged residents and visitors: mostly white, arriving at the	
	airport and shuttled by van or private car to the island, and capable of living on	
	the self-contained enclave for weeks or more oblivious to the cares of the outside. I went with some friends to find a beach, not knowing that Kiawah, which prides	
	itself on having hosted the 2012 Professional Golf Association Championship and	
	being listed on any number of "best beach" rankings, does not throw open its gates	
	and lay out the welcome mat for just any itinerant beach comber or nature lover.	
	Cars are routed through two lanes of entering traffic, one for residents and one for	
	visitors, and both lanes are strictly controlled by a private security force. After	
	visually assessing the occupants of the car, the "officer" asks your destination and	
	whether you have registered to visit the island—to these authorities the practical	
	equivalent a passport. A reply of "no" quickly earns you a request to turn around	
	and head to the public beaches elsewhere. We asked if it would be possible to visit	
	one of the hotels for lunch, which earned us a yellow permit, a short-term visa on	
	the exclusive island. "Half mile ahead on the right, please," the security officer	
	told us, and we proceeded believing erroneously that we had gained unfettered	
	access to Kiawah. Our yellow permit, however, had marked us as visitors worthy	
	of little else but suspicion, and it kept us from passing subsequent border crossings	
	set up on the island. No interaction with the state occurred during our brief visit,	
37	but it had the trappings of a border encounter even if the stakes of this particular	37
38	encounter were exceedingly low.	38
39	Has the once exceptional border encounter become commonplace? The	39
	contributors to this volume have collectively sharpened our focus on bordering	
	practices in everyday life in a number of ways. What we set out to do with this	
	set of interventions was to complicate the connection between borders and the	
	sovereign state by identifying individuals and organizations that engage in border	
44	work at a range of scales and places. In the example above, bordering is distilled to	44

9781472424549.indb 249 2/3/2014 12:28:22 PM

1 what political philosopher Carl Schmitt defined as the essence of the political: the 2 process of differentiating "friend" from "foe" (Freund-Feind-Unterscheidung). As 3 recent interest by Anglo-American geography in Schmitt attests, these processes 4 play out in and through space (Elden 2010, Barnes and Minca 2012, Meyer, Schetter, and Prinz 2012, see also Schmitt 1996, Joseph and Rothfuss, this volume). But this volume does not propose a rigid theoretical framework for 7 understanding the why and where of borders. Instead, we sought to assemble a range of theoretically informed, empirically rich perspectives on a very simple question: Who borders and how? What we received in return exceeded our 9 10 expectations. The themes that have emerged are numerous, multifaceted, at times 10 11 troubling, and as we did expect, ultimately largely unresolved. Rather than wrap 11 12 up all of the loose ends, then, by way of conclusion, we set forth five themes 12 13 of mobility and control, the vernacular border, border encounters, contested and 13 constructed borders, and the collaboration between state and non-state border 14 15 workers that connect the chapters in the preceding volume. We hope these themes 15 16 will offer some possible directions for future work in everyday bordering. 16 17 17 18 18 19 Five Themes in Everyday Bordering 19 20 20 21 Mobility and Control 21 22 22 23 Both at the borderline itself as well as on the "inside," several contributors to 23 24 this book underscore the securitization of all types of mobility in space, alluding 24 25 to what Didier Bigo has described in his work as "liberal governmentality." 25 This paradigm of modern border security boils down to reframing "freedom" 26 as not being stopped, while security is about impeding mobility for particular 27 subjects—creating for particular subjects under particular circumstances the 28 "governmentality of unease" (Bigo 2011). However, this book also challenges and 29 complements Bigo's focus on borders being everywhere. Importantly, it is not just 30 31 the state, broadly conceived, that seeks to control mobilities, but also a range of 31 32 non-state actors. These processes play out in multiple time-spaces (see also Parker 32 33 and Vaughan-Williams 2009). 33 34 The most familiar face of borders as a form of social control happens at the 34 35 borderline between sovereign states, but the hypermobility that characterizes an 35 36 increasingly interconnected, globalized world has led to, in the words of Coleman 36 and Stuesse, an "implosion" of bordering not just to sites but to new realms of 37 38 daily life. Yakubu Joseph and Rainer Rothfuss touch on a similar theme in their 38 39 chapter, namely the blurring of the distinction between "national security," for 39 40 which a military was traditionally responsible, and personal security, traditionally 40 41 the realm of the police. Indeed, at the heart of the Westphalian territorial order 41

9781472424549.indb 250 2/3/2014 12:28:22 PM

42 was a distinction between the security and defense of the sovereign territory 42 against external threats on the one hand, and the internal policing on the other 43 44 (Hayes 2009, Hörnqvist 2004). As Judith Miggelbrink shows in her chapter on 44

Conclusion 251

1 the EU, and then again in Joseph and Rothfuss's examination of Jos, Nigeria, 1 2 2 the merger of biopolitical and territorial forms of enforcement and that merger's 3 impact on social reproduction are neither unique to American immigration 3 4 4 policing, nor are they constrained to the scale of nation-states. Indeed, if mobility 5 and control are central themes to modern bordering, then Jen Turner's chapter 5 6 on prisons provides another useful example of how carceral geographies create 6 7 7 boundaries around what is accepted by the state and what is not. 8 9 9 The Vernacular Border 10 10 11 While mobility under the rubric of security will undoubtedly remain central to 11 12 the study of borders, the contributions to this volume point to a need to push 12 13 engagement with borders into the everyday ways that humans parcel and 13 14 experience space. Cooper, Perkins, and Rumford call this emerging agenda the 14 15 "vernacularization of borders." Borders in everyday life are not always threats to 15 16 everyone, but also present opportunities for collaboration, resistance, and artistic 16 17 expression not only across borders, but across scales as well. Sakaguchi Kyōhei's 17 18 performative bordering in response to the Japanese government's response to 3/11 18 19 and the various artists involved in the Mercosul Biennial described by Anne- 19 20 Laure Amilhat Szary provide examples of the possibilities for citizen action in 20 21 space. In these examples, borderwork is occurring in ways that rupture, or at least 21 22 present alternatives to previous orders and how humans understand them. The 22 23 vernacular border, one that is controlled and produced by citizen actors through 23 24 language, media, and art, defies what John Agnew called the "territorial trap" at 24 25 the grassroots level (Agnew 1994) and opens a host of possibilities for citizen 25 26 action and scholarship. 26 27 27 28 Border Encounters 28 29 29 30 If the vernacular border offers opportunities for pushing out the agenda of border 30 31 studies, we are also reminded throughout the book of our persistently bordered 31 32 world (Newman 2006). For those who live close to a sovereign state border, the 32 33 border in everyday life is a reality to challenge, to adapt to, and to overcome, 33 34 but it is still a reality. Emma Norman shows in Chapter 4 the challenges in 34 35 mobilizing citizen actors across jurisdictional divides toward a common goal, 35 36 in her case the mitigation of environmental degradation in Boundary Bay. The 36 37 theme of encounters between nature, human attempts to manage nature, and the 37 38 superimposed boundaries that were created with little heed to nature, has been an 38 39 important avenue of inquiry in political geography and allied disciplines, and there 39 40 is little doubt it will continue to be. 41 If in simple terms Emma Norman reminds us that "nature matters" to the border 41 42 in everyday life, then Ken Madsen stresses in Chapter 5 the role that culture plays 42 43 in the political reality of a bordered world. How humans perceive and internalize 43 44 territory and belonging differs between cultural groups, but Chapter 5 also reminds 44

9781472424549.indb 251 2/3/2014 12:28:22 PM

1 us that culture is not a static fixed entity. Similarly, in Vanessa Lamb's chapter 2 on the Hatgyi dam we see a transboundary ethnic minority group, in this case 2 3 the Karen, that is both inordinately impacted by the state bordering practices and 4 simultaneously not consulted. In each of these three chapters, the colonial border 4 5 becomes embedded in human-environment relations and the impacted people must negotiate the existence of borders. 6 7 7 Contested and Constructed Borders 8 8 9 9 10 Another theme that emerges from this volume involves the ways in which borders 10 11 are contested and constructed in everyday life. There is no doubt that many borders 11 12 have been transformed since the early 1980s, which also happens to be when I had 12 13 my first encounter with the US-Mexico border near dusty Lukeville, Arizona. The 13 14 most excitement I sensed from my grandparents upon re-entering the US was from 14 15 the prospect of having to surrender the excess tequila they had stashed somewhere 15 16 in their Minnie Winnie motorhome. As important work by Jones (2012), Nevins 16 17 (2010), Wright (2011), and others shows, of course, the contemporary reality is 17 18 of a heavily militarized border zone where human casualties are the norm, and 18 19 this particular border bears little resemblance to the one of decades past. In this 19 20 volume, Jones illustrates how the narrative about borders is shaped by the media, 20 21 but it would be a mistake simply to dismiss "Border Wars" as a particularly banal 21 22 form of American "bordertainment." In spite of the creative liberties taken by 22 23 the show's producers, the plausibility of constructing the Border Patrol and those 23 24 who cross the US-Mexico border as a crucial nexus in the war against the Other 24 25 is fed by the reality of a 350 percent increase in the US Border Patrol's budget 25 26 from 2000–2010 and the attendant new military and surveillance hardware, as well 26 27 as human capital, that has been placed at the border over the last decade or two. 28 The materiality of borders meets the discursive in other chapters as well, such 28 29 as in Lamb's analysis of "discursive governance of the political border"—border 29 30 talk—or in artistic representations of South America's geo-scapes as impacted by 30 colonization and neoliberalization. Throughout much of the book, examples of 31 32 borders being constructed and performed in particular ways by state and non- 32 state actors are juxtaposed with contestation of the border, as in the example of 33 34 the Tohono O'odham intersecting at "The Gate" or the mother talking to her son 34 across waters of the Tisza River in the Documentary "The Bridge" (Chapter 7). 36 36 37 Collaboration between State and Non-State Border Workers 37 38 38 39 Although part of the framing for this volume involved identifying how both 39 40 state and non-state actors make the border in everyday life, it is also clear for 40 41 the preceding chapters that the border between those two categories is not neatly 41 42 drawn. This echoes work by other geographers in critiquing strict state—non-state 42 43 and public vs. private divides (e.g. Bulkeley and Schroeder 2012). Part of the 43 44 challenge in border studies moving forward is in identifying how and where the 44

9781472424549.indb 252 2/3/2014 12:28:23 PM

Conclusion 253

	state is in cahoots with non-state actors. The private police at Kiawah Island only	1
	can exist with the blessing of and active collaboration with the state. The same	2
	is true with the "Border Wars" bordertainment show: celebrating the heroism of	3
4	the Border Patrol is only possible because the government allowed the crew to	4
	accompany them on their various missions. Indeed, every chapter of this book	5
	pointed to the expansion of "the state" into a range of different locations and	6
	practices that had not previously been thought of as the places where borders are	7
	materialized. This expansion of the ordering practices of the state are carried out	8
	with, at the minimum, the acquiescence of the population and often through the	9
10	active participation of individuals and organizations that want to make borders in	10
11	their everyday lives.	11
12		12
13		13
14	Coda	14
15		15
	As the contributors to this volume show in their work, border studies has become	16
	decentered from a singular focus on sovereign states and their borderlines	17
	(Johnson et al. 2011). Thus the question we began with: who borders and how?	
	This book answered that question by demonstrating that state and non-state	
	individuals are making their own ideas of the border at the border line, official	
	border work is being expanded into the interior of states, non-state individuals are	
	creating boundaries to access away from the borderline, and the idea of what the	
	border signifies is contested and produced by both state and non-state actors, often	
	in collaboration with each other. New technologies and non-traditional border	
	workers are expanding the reach of the sorting and dividing practices of the state	
	into the everyday lives of the population. As a result borders are materializing	
	in new sites, but they are not designed to ensnare everyone. Borders are not	
	everywhere, but they are in a lot more places and are more effective at locating the	
	people they are intended to find.	29
30	So where to go from here? We hope that the contributions to this book,	30
	individually and collectively, provide if not a practical guide then at least a range	
	of possibilities for examining how borders are made in everyday life.	32
33		33
34	D 4	34
	References	35
36	. IA 1004 THE TOTAL OF THE A	36
	Agnew, J.A. 1994. The Territorial Trap: the Geographical Assumptions	
	of International Relations Theory. Review of International Political	
39	Economy, 1(1), 53–80.	39
	Barnes, T.J. and Minca, C. 2012. Nazi Spatial Theory: the Dark Geographies of	
41	Carl Schmitt and Walter Christaller. Annals of the Association of American	41
42	Geographers, 103(3), 669–87.	42
43		43
44		44

9781472424549.indb 253 2/3/2014 12:28:23 PM

1	Bigo, D. 2011. Freedom and Speed in Enlarged Borderzones. The Contested	1
2	Politics of Mobility: Borderzones and Irregularity, edited by V. Squire. New	2
3	York: Routledge.	3
4	Bulkeley, H. and Schroeder, H. 2012. Beyond State/Non-State Divides: Global	4
5	Cities and the Governing of Climate Change. European Journal of International	5
6	<i>Relations</i> , 18(4), 743–66.	6
7	Elden, S. 2010. Reading Schmitt Geopolitically: Nomos, Territory and Großraum.	7
8	Radical Philosophy, 161, 18–26.	8
9		9
10	Statewatch and Transnational Institute, Document.	10
11	Hörnqvist, M. 2004. The Birth of Public Order Policy. Race & Class, 46(1), 30–52.	11
12	Johnson, C., et al. 2011. Interventions on Rethinking "the Border" in Border	12
13	Studies. Political Geography, 30(2), 61–9.	13
14	Jones, R. 2012. Border Walls: Security and the War on Terror in the United States,	14
15	India and Israel. London: Zed Books.	15
16	Meyer, R., Schetter, C., and Prinz, J. 2012. Spatial Contestation?—The Theological	16
17	Foundations of Carl Schmitt's Spatial Thought. Geoforum, 43(4), 687–96.	17
18	Nevins, J. 2010. Operation Gatekeeper and Beyond: The War on Illegals and the	18
19	Remaking of the U.SMexico Boundary, 2nd Ed. New York: Routledge.	19
20	Newman, D. 2006. The Lines That Continue to Separate Us: Borders in Our	20
21	"Borderless" World. Progress in Human Geography, 30(2), 143–61.	21
22	Parker, N. and Vaughan-Williams, N. 2009. Lines in the Sand? Towards an Agenda	22
23	for Critical Border Studies. <i>Geopolitics</i> , 14(3), 582–7.	23
24	Schmitt, C. 1996. The Concept of the Political. Chicago: University of	
25	Chicago Press.	25
26	Wright, M.W. 2011. Necropolitics, Narcopolitics, and Femicide: Gendered	
27	Violence on the Mexico–U.S. Border. Signs, 36(3), 707–31.	27
28		28
29		29
30		30
31		31
32		32
33		33
34		34
35		35
36		36
37		37
38		38 39
39		39 40
40		40
41		
42		42 43
43		43
44		44

9781472424549.indb 254 2/3/2014 12:28:23 PM