

### Considerations on the Assyrian settlement at Kaneš Cécile Michel

#### ▶ To cite this version:

Cécile Michel. Considerations on the Assyrian settlement at Kaneš. L. Atici; F. Kulakoğlu; G. Barjamovic; A. Fairbairn. Current Research at Kultepe/Kanesh. An Interdisciplinary and Integrative Approach to Trade Networks, Internationalism, and Identity, 4, ASOR, Lockwook Press, pp.69-84, 2014, Journal of Cuneiform Studies Supplemental Series, 978-1-937040-19-2. halshs-01186440


### HAL Id: halshs-01186440 https://shs.hal.science/halshs-01186440

Submitted on 26 Aug 2015

**HAL** is a multi-disciplinary open access archive for the deposit and dissemination of scientific research documents, whether they are published or not. The documents may come from teaching and research institutions in France or abroad, or from public or private research centers.

L'archive ouverte pluridisciplinaire **HAL**, est destinée au dépôt et à la diffusion de documents scientifiques de niveau recherche, publiés ou non, émanant des établissements d'enseignement et de recherche français ou étrangers, des laboratoires publics ou privés.

# CURRENT RESEARCH AT KÜLTEPE-KANESH



## Journal of Cuneiform Studies Supplemental Series

Piotr Michalowski Series Editor

**Associate Editors** 

Gary Beckman, *University of Michigan, Ann Arbor*Geoffrey Emberling, *University of Michigan, Ann Arbor*Eckart Frahm, *Yale University*Piotr Steinkeller, *Harvard University*Matthew W. Stolper, *The Oriental Institute of the University of Chicago*Niek Veldhuis, *University of California, Berkeley* 

## Number 4 CURRENT RESEARCH AT KÜLTEPE-KANESH

## CURRENT RESEARCH AT KÜLTEPE-KANESH

An Interdisciplinary and Integrative Approach to Trade Networks, Internationalism, and Identity

edited by

Levent Atici, Fikri Kulakoğlu, Gojko Barjamovic, and Andrew Fairbairn



(Published on behalf of the American Schools of Oriental Research) 2014

#### RECENT RESEARCH AT KÜLTEPE-KANESH

Copyright © 2014 by Lockwood Press

Published by Lockwood Press on behalf of the American Schools of Oriental Research.

All rights reserved. No part of this work may be reproduced or transmitted in any form or by any means, electronic or mechanical, including photocopying and recording, or by means of any information storage or retrieval system, except as may be expressly permitted by the 1976 Copyright Act or in writing from the publisher. Requests for permission should be addressed in writing to Lockwood Press, PO Box 133289, Atlanta, GA 30333 USA.

Library of Congress Control Number: 2014931461

ISBN: 978-1-937040-19-2 (hardcover; Lockwood Press); 978-0-897570-09-1 (ASOR)

Printed in the United States of America on acid-free paper.

## CONTENTS

Intr	oduction: Integrating Current Research at Kültepe-Kanesh Levent Atici, Fikri Kulakoğlu, Gojko Barjamovic, and Andrew Fairbairn	
1:	Kültepe-Kanesh in the Early Bronze Age Sabahattin Ezer	
2:	The Lower Town of Kültepe: Urban Layout and Population  Thomas Klitgaard Hertel	25
3:	The Size of Kanesh and the Demography of Early Middle Bronze Age Anatolia <i>Gojko Barjamovic</i>	55
4:	Considerations on the Assyrian Settlement at Kanesh Cécile Michel	69
5:	Kanesh after the Assyrian Colony Period: Current Research at Kültepe and the Question of the End of the Bronze Age Settlement Fikri Kulakoğlu	85
6:	An Archaeological Survey in the Vicinity of Kültepe, Kayseri Province, Turkey Ryoichi Kontani, Hiroshi Sudo, Yuji Yamaguchi, Yuichi S. Hayakawa, and Takahiro Odaka	95
7:	The Old Assyrian Glyptic Style: An Investigation of a Seal Style, Its Owners, and Place of Production Agnete Wisti Lassen	107
8:	Behind the Scenes: A Look at Seal Carvers as Artists and Artisans in the Old Assyrian Period <i>Oya Topcuoğlu</i>	123
9:	Metal Technology, Organization, and the Evolution of Long-Distance Trade at Kültepe <i>Joseph W. Lehner</i>	135
10:	Human Remains from Kültepe-Kanesh: Preliminary Results of the Old Assyrian Burials from the 2005–2008 Excavations  Handan Üstündağ	157
11:	Preliminary Archaeobotanical Investigations of Plant Production, Consumption, and Trade at Bronze Age Kültepe-Kanesh  Andrew Fairbairn	177
12:	Food and Ethnicity at Kültepe-Kanesh: Preliminary Zooarchaeological Evidence Levent Atici	195
Cor	ncluding Remarks: Kanesh, the City  Norman Yoffee	213
Sou	rce Index	219
Sub	ject Index	220

## CONSIDERATIONS ON THE ASSYRIAN SETTLEMENT AT KANESH

#### Cécile Michel, CNRS, Nanterre

#### Abstract

Since the discovery, at the end of the nineteenth century CE, of the Old Assyrian merchant archives in the houses of Kültepe lower city, the status of the Assyrian settlement at Kanesh has been much debated. After a summary of the various translations proposed for the word *kārum* up to now, this chapter considers the recent suggestion of G. Stein to define the Assyrian *kārum*s in Anatolia as "trade diasporas." A study of the Kültepe lower city population, its geographic distribution, and its material culture allows a new understanding of the dynamic relations between Assyrians and Anatolians during the nineteenth and eighteenth centuries BCE.

At the end of the twentieth and beginning of the nineteenth centuries BCE, Assyrian merchants originating from Assur developed a long-distance trade in central Anatolia and settled there progressively in some forty towns. Their commercial activities prospered during slightly more than two centuries, a period traditionally called the "Old Assyrian" or "*kārum* period." The center of their operations was located at Kanesh (modern Kültepe) where, according to written records dated to the first half of the nineteenth century BCE, several hundreds of them lived more or less permanently.

Kültepe was divided into two major areas: the citadel with its palace, official buildings, and temples, and the lower city, often considered in the publications as the  $k\bar{a}rum$  Kanesh mentioned in the tablets. The site has produced up to now some 22,500 cuneiform texts: only forty tablets were found on the citadel, the remaining come from the private houses of the lower city (Michel 2003, 116–17; 2006; 2012). These archives, which belonged in the great majority to Assyrians, also provide data concerning the population of the lower city: natives, Assyrians, and other foreigners, though such divisions must be made, when filiation is unknown, by the language of personal names.

The status of the Assyrian settlement at Kanesh has been much debated. This chapter considers the recent and interesting suggestion of G. Stein to define the Assyrian  $k\bar{a}rums$  in Anatolia as "trade diasporas" (Stein 2008). A brief summary of the various translations proposed for the word  $k\bar{a}rum$  will be followed by an analysis of the Kültepe lower-city population and its geographic distribution. The study of material culture affords a provisional understanding of the dynamic relations between Assyrians and the native inhabitants of the city over the two centuries covering the Old Assyrian period.

#### Kārum Kanesh

The kārum and the Lower City

Until now, in the absence of a specific Akkadian word to designate it, the lower city at Kültepe has often been equated with the Assyrian term *kārum*. Its chronology is divided into four main levels (IV–I)—the last level being divided in two (Ib–Ia)—which correspond to the levels 10–6 of the citadel, but only Levels II (ca. 1940–1935) and Ib (ca. 1932–1710) produced written documentation (Özgüç 1986a; Kulakoğlu 2010; Barjmaovic, Hertel, and Larsen, 2012). Kültepe lower city's stratigraphy is used as the chronological scale of reference for the whole Anatolian plateau between the end of the third millennium and the beginning of the seventeenth century BCE (Michel 2011a). This period, which corresponds approximately to the Middle Bronze Age, is characterized in Anatolia as an important phase of urbanization with a flourishing material culture mixing native and foreign styles.

The use of the word *kārum* to denote the whole Kültepe lower city is problematic. Indeed, we have no indication about the real extent of the *kārum*, and the texts do not mention the existence of fortifications or any other physical element that would delineate the *kārum*'s perimeter. But we know from the archaeology that the lower city was surrounded by fortifications. However, only a fraction of it has been excavated. According to F. Kulakoğlu (2010), director of the excavations, who has surveyed several areas in the last seasons, the lower-city settlement was two kilometers in diameter and completely surrounded the citadel (p. 45). The main official building of the *kārum* (*bēt kārim*) has not been recovered so far. The *bāb kārim*, "gate of the *kārum*," which is mentioned in some texts as a place where legal actions took place, could refer to the main entrance of the *bēt kārim* (*AKT* 3 67:34). This suggestion would make a nice parallel with the "Gate of the God/Gate of Assur" (*bāb ilim/bāb Assur*), which was the entrance to the sacred precinct (*hamrum*) of the Assur temple (Matouš 1974; Dercksen 2004a, 101). As we do not know exactly what the word *kārum* referred to, and since it is unlikely that it corresponded precisely to the lower city, the two entities must be distinguished (Michel 2013).

#### A Translation of kārum as "Colony"?

In Mesopotamia, the Akkadian word *kārum* means "port, quay"; it corresponded originally to the quay where merchandise was unloaded. At the beginning of the second millennium BCE, it referred to a "harbor" where commercial exchanges took place. According to the Mari royal archives (eighteenth century BCE), foreign merchants were living in various cities of the kingdom, in the *kārums* located outside of the fortifications surrounding the city's public buildings. For example, Assyrian merchants had residences in Shehna (Tell Leilan; Michel, 1996a; *ARMT* 26/2, Nos. 315–316). The *kārums* enjoyed a special political and administrative status; at Mari, for example, its population was exempted from conscription (Michel 1996a). In Anatolia, the status of *kārum* Kanesh was more complex since it was the administrative center of the forty *kārums* and *wabartums* settled by Assyrians in central Anatolia. It was at the head of the hierarchical system and functioned as a kind of extension of the Assur city government (Larsen 1976, 227–332; Dercksen 2004a, 99–118; Veenhof 2008a, 180–82).

The cuneiform tablets discovered mainly in the Kültepe lower-city private houses, and belonging for the most part to a period of sixty years, influenced early historians and economists. The *kārum* Kanesh, for example, was used by K. Polanyi to set up his marketless administrated trade model (Polanyi 1957, 1963; comments by Gledhill and Larsen 1982; Veenhof 1988; Michel 2005). The first historical reconstructions of the Assyrian settlement at Kanesh date from the 1920s, although the site was not yet regularly excavated. They depicted the Old Assyrian *kārum* system as colonies of a strong Assyrian Empire with an extent from the Tigris to Halys (Lewy 1925), or as trade colonies dependent on the Assur state and tolerated by local rulers (Landsberger 1925). By 1963, when the Turkish excavations at Kültepe had run fifteen years, P. Garelli definitively rejected the idea of an Assyrian Empire with its colonies. He gave to the word *kārum* the double meaning of "commercial center established in a city" and "assembly of the merchants" who administer that center (Garelli 1963, 368–74).

Today, the translations of the word  $k\bar{a}rum$  in publications dedicated to the Old Assyrian period vary according to the speakers of various languages:

- "colony" or "trading colony" for English speaking scholars,
- "Handelskolonie" for German authors,
- "comptoir de commerce" (= trading post) in French publications.

The words colony and colonialism have been studied in detail by Stein (2002); his arguments are summarized hereafter. Their meanings are tightly linked; the word colonialism corresponds "to the establishment and maintenance, for an extended time, of rule over an alien people that is separate from and subordinate to the ruling power" (p. 28); thus a colony is a territory abroad under the political control of its mother state. This meaning is much influenced by European colonialism and indeed French classic dictionaries always refer to "occupied foreign territory" and its "dependence" on the state.¹ Since this is an anachronism, Stein proposes a more-neutral definition that fits better for colony prior to European colonialism: "(a colony is) an implanted settlement established by one society in either uninhabited territory or the territory of another society. The implanted settlement is established for long-term residence by all or part of the population and is both spatially and socially distinguishable from the communities of a host society. The settlement onset is marked by a distinct formal corporate identity as a community with cultural/ritual, economic, military, or political ties to its homeland, but the homeland need not politically dominate the implanted settlement" (p. 30).

In 2008, Stein updated his definition of the colonial system, amending the binary scheme, colonizer and colonized, and considered three heterogeneous nodes—mother country, colonies, local societies—observing a great diversity within each group in gender, social, and ethnic groups. He studied the contacts between these nodes and noted that there was no asymmetric exchange or economic and political domination of the Assyrians over the communities with which they lived in Anatolia. Thus, he rightly concluded that we cannot use the word "colonies" to depict the Assyrian *kārum* system.

Today, everyone agrees a "colonial system" does not describe the Assyrian  $k\bar{a}rum$  system in Anatolia, but even so, many colleagues still use the word colony to translate the word  $k\bar{a}rum$ .

#### The kārum as a "Trade Diaspora"

In his 2008 article, Stein explained that the trade diaspora model fits well with the Assyrian  $k\bar{a}rums$  in Anatolia. According to him, "members of the trading group move into new areas, settle down in market or transport centers along major trade routes and specialize in exchange while maintaining a separate cultural identity from their host community.... The group has its own political organization ... and some level of judicial autonomy as well. Trade diasporas also strongly emphasize their distinctive cultural identity ... diaspora identity can also be expressed through linguistic, religious, or other cultural criteria" (pp. 33–35).

This model, which allows many variations, has already been used for the ancient Near East by Stein to explain the Uruk colonization of Anatolia during the fourth millennium BCE (Stein 1999; response by Cleuziou 1999), and by B. Faist (2001) for the Middle Assyrian period. The organization of the Assyrians in Anatolia shows several aspects fitting well such a definition of the trade diaspora. For example, the Assyrians living in Kanesh had their

<sup>1.</sup> See for example definitions given by the Littré, in which the "colony" corresponds to an "établissement fondé par une nation dans un pays étranger ... Territoire occupé par une nation en dehors de ses propres frontières. Elle l'administre et le maintien dans un état de dépendance" (E. Littré, *Dictionnaire de la langue française*, Paris 1873, 670) or by the *Larousse*: "territoire occupé et administré par une nation en dehors de ses frontières, et demeurant attaché à la métropole par des liens politiques et économiques étroits" (*Larousse illustré*, 2010, 221).

<sup>2.</sup> It seems that the word "colony" has a stronger political connotation in French than in English. Note that some colleagues propose their own definition of the word "colony" before using it, as recently Dercksen 2008a, 120: "The word 'colony' employed in this article refers to a settlement of a group of foreign merchants who maintain ties with the mother city Assur, and not to an area under the political control of Assur."

own political organization: the *kārum* assembly prerogatives were economical, legal, and political. The office of the *kārum*, kind of extension of Assur government, levied taxes on caravans, fixed the rate of loan interest, managed the credit invested by its members, and organized a periodical settlement of accounts. It worked as a court of law and gave its verdicts. It was also in charge of diplomatic contacts and treaties with the local rulers.

However, other aspects of the trade diaspora are less convincing. It does not seem that the Assyrians preserved their own social and cultural identity very different from that of their hosts during the whole " $k\bar{a}rum$  period." In an article published in 2005, A. Gräff already refuted the trade diaspora model for the Assyrian settlement in Anatolia, on the basis that there was no physical segregation of the ethnic groups in Kültepe lower city. I arrived at similar conclusions based on material culture and other features presented below (Michel 2010a; in press a and b). By contrast, Dercksen (2008a, 123) wrote: "this [i.e., the trade diaspora] model does offer a good explanation for the Old Assyrian trade."

#### The Population of Kültepe's Lower City

Anatolians, Assyrians, and Other Foreigners

Various ethnic groups lived together in the lower city of Kanesh and are mainly documented through the Assyrian archives. The Assyrians designated the local population by the generic term *nu'ā'um*, "native (Anatolian)," while the Anatolians used the word *tamkārum* "the merchant" to refer to Assyrians. Indeed, all the Assyrians living in the lower city were merchants. Many of the native inhabitants of the lower city were merchants as well. They bore personal Indo-European names with either a Hittite or Luwian etymology; others had names of Hattic (an agglutinative language) origin (Garelli 1963, 127–68; Veenhof 1982; Dercksen 2002, 2004b; Goedegebuure 2008; Michel 2010a, in press a).

Not surprisingly, the Assyrians formed the best-documented group of the lower city since most of the archives belonged to them. During the Level II period, there were between five and eight hundred Assyrians at Kanesh.<sup>3</sup> They were administratively and legally independent from the local authorities and interacted with them via the  $k\bar{a}rum$  representatives; their rights and duties were determined by sworn commercial agreements. The few treaties discovered showed that the Assyrians were granted permission to reside in Kanesh. They also were accorded some protections in the city and on the routes of the kingdom that were guarded by Anatolians. In exchange, they had to pay various taxes to the Anatolian palace (Michel 2001, No. 87; Veenhof 2003a; Günbattı 2004). Even if these agreements recognized the mutual and complementary interests of both parties, they were written from one side and focused on the obligations and rights of the Anatolian rulers (Veenhof 2008a, 214).

Other foreigners visited the city occasionally or on a regular basis for trade purposes; they are referred to in the tablets according to the languages they spoke.<sup>4</sup> Some merchants were identified as natives of Ebla (Bilgiç 1992; *TPAK* 1 109:4; Kt 88/k 525:5–6, by courtesy of Çeçen; Kt 91/k 338:2, by courtesy of Veenhof; Kt 94/k 421:28, by courtesy of Larsen), or bore names with an Amorite or Hurrian etymology; the latter were mentioned for the most part in the archives dating from the Level Ib (Balkan 1957; Hecker 1996; Miller 2001, 93–94; Veenhof 2008b; Wilhelm 2008; Michel 2010b, in press a).

<sup>3.</sup> See Hertel, in this volume. Such an estimate is based on the occurrences of Assyrian proper names in connection to Kanesh, but it is not always clear whether these Assyrians were actually living in Kanesh or only visiting it.

<sup>4.</sup> As an example, a rule of the Assur city assembly prohibited Assyrians from selling gold to Akkadians (Babylonians), Amorites (in the Upper Djezira), and Subarians (Hurrians); see Michel 2001, No. 2; Veenhof 2003a, 2008b.

Archives Belonging to Assyrians and Archives Belonging to Anatolians

It has been asserted that, without the archives, it would have been impossible to detect the Assyrian presence at Kanesh because Assyrian and Anatolian houses and furniture were identical (Özgüç 2003, 98). In order to check this argument, it is necessary to identify the owners of the excavated houses in the lower city with the help of the unearthed archives (Michel 2011b, 2013). This study is mainly possible for the excavation seasons from 1948 to 1986, the latter date being the publication of the last report on the lower city excavations (Özgüç 1986a). Aerial photographs of the site show that the extension of the excavations has been enlarged considerably since then (Google Earth, 38°51'11"N et 35°38'22"E).

Making an inventory of the archives belonging to Anatolian merchants, called hereafter simply "Anatolian archives" even if written in the Old Assyrian script and dialect, was a challenge since they remain, for the most part, unpublished. Thus, it is difficult to estimate the fraction of Kültepe texts belonging to Anatolians, but it seems that it is quite limited. Anatolian archives are unequally distributed between Level II and Ib: there would be less than 5 percent of Level II archives belonging to Anatolians, while for Level Ib, 25 percent of the archives would concern Anatolians (Michel 2011b). Notable distinctions in the texts come from the oral use of different languages. Texts written by Anatolians show peculiarities in the writing of proper names, preferences in the choice of some signs, and incorrect in the use of grammatical genders (Kienast 1984, 31–35; Dercksen 2007, 26–28; Kryszat 2008; Michel 2011b); such differences are not always significant. About a dozen of the available archives of Level II belong to Anatolians. Besides the one of Peruwa, which comprises about 150 documents, they usually include fewer than a dozen texts each. For Level Ib, they are more numerous (Veenhof 1978; Donbaz 1988, 1989, 1993, 2004; Dercksen 2004b).

Assyrian and Anatolian archives are different in their number and composition. As already said, Anatolian archives constitute only a few texts while Assyrian archives include usually several hundreds of texts, up to a thousand or more for one house. This is fully comprehensible since the language and script used are those of the Assyrians, borrowed by the Anatolians. Peruwa's archives are predominantly made up of loans or purchase contracts of houses, fields, and slaves, and a few family contracts (Michel 2011b and purchase contracts published by Kienast (1984). In comparison, an Assyrian archive contains letters, legal texts, and private notices in equal numbers (Michel 1998, 2008a; Veenhof 2003b; Larsen 2008). Indeed, the documentary needs of the two groups of population were different. Assyrians, far away from their homeland, needed to communicate with their families and colleagues in Assur; they kept in their archives documents related to their commercial operations. In Anatolia, they bought houses and slaves only occasionally. In contrast, Anatolians had no need of long-distance communication; they invested in land and slaves, and the wealthy ones loaned silver (Dercksen 2004b; Kryszat 2008; Michel 2011b).<sup>5</sup>

Distribution of the Assyrians and Anatolians in the Lower City

In a trade-diaspora model, ethnically distinct traders occupy enclaves within widely dispersed host communities (Stein 1999). For the Assyrian settlement at Kanesh this could imply a clear spatial separation between quarters inhabited by Assyrians and quarters where Anatolians lived. Such an analysis must be done with respect to the chronological distinction between Levels II and Ib, a distinction that is problematic since, according to the Kültepe Eponym List (KEL), both levels were separated by only three years (Günbattı 2008; Barjamovic, Hertel, and Larsen 2012). Due to the lack of data for Level Ib, only Level II will be taken into account.

Reports of the Kültepe lower-city excavations allow reconstructing partially the plan of the zone A-Z/5-30 (zone 110-132/LIII-LXXVIII of the new grid, which does not fit exactly the old one), which corresponds to part

<sup>5.</sup> Anatolian contracts use dates based on seasons and religious festivals; see Veenhof 2008a, 234-45; Michel 2010c.

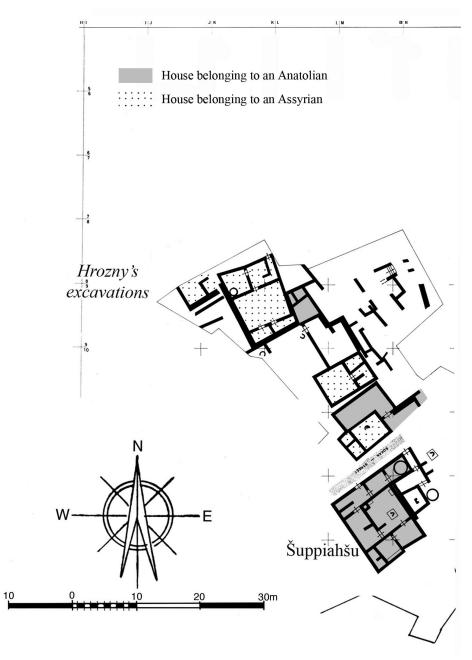


Fig. 1. Kültepe lower city, zone I-N/8-13.

of the excavated surface (Michel 2011b, 2013). In the area southeast of this zone (T–Z/23–28), several archives belonging to Anatolians have been discovered, as those of Peruwa and Shakdunuwa (Michel 2011b; 128–132/LXXI–LXXVIII of the new grid). Houses of the zone N–Y/19–22 belonged to Assyrians as Alahum, Buzutaya, Luzina, Tab-ahum, and Uzua and to Anatolians like Sharabunuwa or Sharnikan whose house has a wall in common with the house of Tab-ahum (Michel 2013; 123–131/LXX–LXXV of the new grid). In the northwest area, west to the zone excavated by B. Hrozný who in 1925 unearthed the archives of Pushu-ken and Imdilum, there is

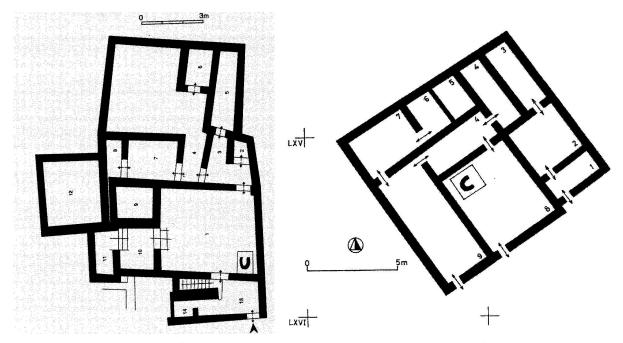


Fig. 2. The house of Peruwa. After Özgüç 2003, 85.

Fig. 3. The house of Shalim-Assur. After Özgüç 2001, 369.

a concentration of houses belonging to Assyrians (Hrozný 1927). But this area has been much damaged by illicit excavations. Moreover, Hrozný himself bought from local peasants more than half of the tablets he brought back. A clear mixed residential zone is located in I–N/8–13, where we find at least three houses belonging to Assyrian merchants and three houses belonging to Anatolian merchants among which is the large house of Shuppiahshu (120–123/LVI–LXI of the new grid; Gräff 2005; Michel 2011b, 2013; and fig. 1 here). So, if some areas presented a majority of houses in which Assyrians were living, others housed a completely mixed population: There was no clear physical segregation in terms of neighborhoods between the two communities.

#### **Cultural Borrowings between Assyrians and Anatolians**

In his definition of trade diasporas, Stein (2008, 33–35) underlined the fact that they "strongly emphasize their distinctive cultural identity" which can "be expressed through linguistic, religious, or other cultural criteria."

#### The Houses and Their Content

The identification of some houses belonging to Anatolian and Assyrian merchants in the lower city allows comparisons concerning architecture and artifacts. Since the Old Assyrian harbor at Assur has not been excavated, we know very little about Assyrian houses of this period. Textual documentation indicates that they were organized in a number of rooms around a central space (Michel 1996b); their total size could be about a hundred square meters (1,076 sq. ft.; *TC* 2 11; Veenhof 2011).

At Kanesh, the houses of Peruwa or Shuppiahshu show typical Anatolian features (figs. 1, 2). More generally, according to Gräff, who studied the Assyrian houses of Tell Taja, Kültepe lower-city houses all followed the Anatolian plan, lacking, for example, a central court (Gräff 2005). The house of Shalim-Assur, excavated in 1994

in squares LXV–LXVI/130–131, is very-well preserved (fig. 3). It is a large building of 115.5 m², divided into nine rooms, and had a second floor. T. Özgüç (2001) noted its unique character in the lower city. But its only notable difference is the absence of adjacent houses, as remarked by M. T. Larsen (2010, 3–6), who studied the archives found in it. This house was inhabited during two generations by an Assyrian family; its archives, which contained more than a thousand tablets, were found in rooms 5 and 6. There is no difference between the houses inhabited by Anatolians and those in which Assyrians lived (Özgüç 2003; Kulakoğlu 2010). Indeed, as witnessed by many purchase contracts, Assyrians bought houses from local inhabitants, or planned their houses according to the local style and with materials at hand.

For the same practical reasons, the Assyrians used the pottery produced by local craftspeople for their every-day use and seem even to have appropriated ritual ceramics in the shape of animals or boats. For example, an Assyrian house excavated in 1992 contained such a boat with a goddess in her temple (Kt 92/k 17; Özgüç 2003, 216–19; Kulakoğlu and Kangal 2010, 266–67, No. 224). Kültepe was an important center of ceramic production at the beginning of the second millennium BCE; its characteristic ceramics were in use for several centuries (Özgüç 2003, 142–229; Kulakoğlu 2010). During the "kārum period" new styles were introduced, of pre-Hittite or Syrian influence (Emre 2010; Kontani 2010). Pots that could be qualified as "Assyrian" were extremely rare, and there was clearly no production of Assyrian ceramics at Kanesh. Thus, the Assyrians used the same vessels as the Anatolians. Stein (2008, 34) rightly argued that this "reflects pragmatic considerations on the part of the Old Assyrian merchants" and proposed two explanations for this statement. First, the weight of the pottery forbade its transport over long distance. Second, postulating that ceramics were produced by women, he suggested that there were very few Assyrian women at Kanesh to generate a local production according to Assyrian canons. But we have no indication that ceramics were produced by women, and such a statement assumes a static situation. If the first generations of Assyrians settled at Kanesh were mainly men, later on, women of various Assyrian social milieus came and married Assyrian or local merchants (see below).

As well, since the Assyrians were living in the same environment as the Anatolians, they were certainly eating the same type of food. Archaeobotanical and archaeozoological studies for the Kültepe lower town began only a few years ago.<sup>6</sup> Stein suggested that a detailed house-by-house analysis could perhaps determine some different traditions between the two communities. When feasible, such a study could be completed by textual data. Some texts, for example, indicate that in Assur, beer was made only of barley while in Kanesh, it was prepared from both barley and wheat (Michel 1997; Dercksen 2008b). Even if it is possible that the Assyrians kept some culinary habits in preparing their food, the differences might not be as clear as suggested.

Textiles could also have been a good marker to identify differences between Assyrian and Anatolian techniques and fashions, some of which were marked by textile terminology (Michel and Veenhof 2010, 223–31). Unfortunately, as for the rest of the Near East, textile remains are almost inexistent, and a systematic study of textile imprints on clay is still to be done.<sup>7</sup> Miniature scenes engraved on cylinder seals and their imprints seem to show different clothing fashions or weaving techniques. Anatolians apparently wove twilled fabrics while Assyrian women in Assur were mainly producing the Mesopotamian plain-weave fabrics (Breniquet 2008, 217–313; Lassen 2011). We have no indication about the clothes worn by Assyrians in Kanesh; the Anatolian elite used the expensive Assyrian or Babylonian textiles for their clothing, while the low-status people may have weaved themselves the textiles they needed.

Various other objects of daily life index the presence of Assyrians or Anatolians in a specific house. As an example, weights, which are necessary tools for the merchant in his professional activities, could be used as such a marker. The lower-city houses produced some 150 stone weights, from less than one gram to more than five kilos

<sup>6.</sup> See the contributions of L. Atici and A. Fairbairn in this volume.

<sup>7.</sup> An international team of experts started such a project in September 2013 within the frame of the cooperation project PICS Textiles from Orient to Mediterranean (CNRS – DNRF).

(Özgüç 1986a, 78–81; Kulakoğlu and Kangal 2010, 319–23).8 Textual documentation has shown that the Anatolian mina weighed about 10 percent less than the Assyrian mina (Kt u/k 3; Dercksen 1996, 87). It appears that two weights, both dated to Level II, might correspond respectively to the Assyrian and to the Anatolian minas. The first one, Kt 02/k 140, made of haematite, weighs 493 grams and was found in an Assyrian house, while the second one, Kt f/k 103, made of stone, weights 444 grams, and was discovered in the house of an Anatolian merchant (Kulakoğlu and Kangal 2010, Nos. 395, 391).9

#### Language, Writing, Seals

Stein (2008, 34) stressed the use of different languages as one of the most important characteristic feature to determine social identity. He noted that the Old Assyrian dialect "shows almost no loan words or other linguistic borrowings from the local culture." This assumption was based on a study published by K. R. Veenhof in 1977, when very few Kültepe archives preserved at the Ankara museum were deciphered and published (Emre 2010). In the last twenty years, the available documentation has been multiplied by three, and it has been shown that the Assyrian merchants adapted their vocabulary to local realities: their archives contain many words borrowed from early Hittite, Luwian, or Hurrian (Dercksen 2007). Many pieces of furniture or foodstuffs, for example, were designated by their local names. Several Anatolian officials bore titles that were translated from Old Hittite or built on Hurrian words (Michel in press a). Assyrians and Anatolians interacted on a daily basis in the lower city, and even if they used different languages, communication remained possible. The interpreters or translators (*targumannum*) were quite few, and mainly working in the context of diplomatic relationships between local palaces and the *kārum* offices (Ulshöfer 2000). Thus, we may assume that bilingualism was quite common among the merchants, a situation that increased with the increase of mixed marriages (Michel 2008b, 2011b; see below).

The few archives belonging to Anatolians, as Peruwa, witness their personal use of the cuneiform syllabic signs of the Assyrians. They did not try to adapt it to their own language as was later done by the Hittites. Instead, they used the Old Assyrian dialect, which became the diplomatic language between the Anatolian courts. <sup>10</sup> It seems that the Old Assyrian syllabary was quite simplified—fewer than two-hundred signs—and thus used by a large number of merchants; some Assyrian women and several Anatolian merchants knew enough signs to be able to read and write documents (Michel 2008c, 2009; texts written by Anatolians show errors clearly indicating the different linguistic environments).

Seals and sealings also witness various influences between local and imported styles (Lumsden 2008). The Anatolians, who traditionally used stamp seals on envelopes, bullae, or doors, began using cylinder seals under the influence of the Assyrians. They developed a local style that borrowed elements from Babylonian, Assyrian, and Syrian styles, all of which had arrived through trade. The cylinder seals decorated with this new Old Anatolian style were used both by Anatolians and Assyrians (Lassen 2012, 253–56). Seals of any style, even old Ur III seals, could be recycled and used by its new owner, either Assyrian or Anatolian. Glyptic thus witnesses a real acculturation phenomenon between both communities.

<sup>8.</sup> I am very grateful to F. Kulakoğlu who shared with me all his data on Kültepe weights.

<sup>9.</sup> Weights and weight practices are being studying in detail by F. Kulakoğlu and myself. The archives unearthed in 1954 (Kt f/k) have been studied by L. Umur; they belonged to Peruwa.

<sup>10.</sup> See as an example the famous letter sent by Anum-Hirbi to Warshama; published by Balkan 1957, 6–9; Michel 2001, No. 62; comments by Veenhof 2008a, 48; Michel 2011b. This letter has been written by an Assyrian merchant who had received a scribal education. Note that the number "7" is written on three rows, as in the Old Babylonian schools, when it is usually written on two rows in the Old Assyrian tablets.

Religion

The Assyrian merchants settled in central Anatolia were attached to their gods, their religion, and worship. They took oath in the front of an Assur symbol that was deposited in a shrine or temple dedicated to the god. There was even a statue of the Assyrian god wearing luxurious clothes and jewels (for a description of the god's statue in the temple of Assur at Urshu, see *Babyloniaca* 6, 191; Larsen 1976, 261; Kryszat 1995; Michel 2001, No. 251; in press b). They buried their dead family members under the floor of their houses, with personal belongings and various objects to help the journey of the spirit of the dead toward the Netherworld (Veenhof 2008c; Michel 2008d). Among the material excavated in Level Ib graves, archaeologists found some objects showing styles and techniques unknown in Anatolia and that came from Mesopotamia. Among these we can mention a pig's head in agate with eyes in lapis lazuli (Kt 95/k 110; Özgüç 1998, figs. 6a–b, found in a cist grave in grids LIII–LIV/117–118), or a naked goddess made in bronze and wearing the Mesopotamian traditional divine tiara (Kt 82/k 110; Özgüç 1986b).

A study of the jewels, and especially the sun discs, offered by the Assyrian merchants to their gods, showed that these objects were made in Anatolia (Michel in press b). Assyrians appreciated Anatolian craftsmen's skills and ordered occasionally from a local goldsmith the construction of a golden jewel to be sent to Assur. Assyrians living in Kanesh could also dedicate the same type of jewels to the local goddess Anna. One may wonder why Assyrians who venerated their own gods as well as an Anatolian deity offered the same gifts? Even if they were faithful to their gods and cultic habits in a temple dedicated locally to the god Assur (Matouš 1974; Özgüç 1999), the Assyrians respected and worshiped the goddess of Kanesh, Annā. For their part, Anatolians could occasionally swear to a symbol of the god Assur (Dercksen 2008). All this underscores the reciprocal borrowings between the communities in the lower city (Michel 2010a).

#### Relationships between Assyrians and Anatolians: A Dynamic Overview

The previous paragraphs have shown that the trade diaspora model to characterize the Assyrian  $k\bar{a}rum$  in Anatolia appears to be inaccurate on some points. Indeed, this model was based on a static view of the Assyrian settlement at Kanesh. There was, however, an important evolution in the relationships between the two communities over the two centuries covered by Levels II and Ib; this evolution is well described by the many recent studies based on family archives (Veenhof 1982; Dercksen 2002; Michel 2010a, 2011a; Barjamovic, Hertel, and Larsen 2012).

#### Kültepe Lower City during the Level II Period

The very first Assyrians to settle at Kanesh, usually the eldest sons of trading families, came to Anatolia to represent their family firms; they left their wives and children at Assur. Their relationships with the local inhabitants were based mainly on commercial interests. They were not necessarily from the wealthiest families of Assur, but they were often richer than the indigenous population. Thus, during the first phase of Level II, Anatolians acted as clients of the Assyrians: they purchased Assyrian goods for which they paid cash or established credit. Those who did not belong to the local elite appeared often in the records as debtors to the Anatolians, owing small amounts of silver, copper, or grain. The Assyrians returned regularly to Assur to take over their family affairs. After a few decades in Kanesh, they became quickly the major creditors in the lower city; many of them bought houses, which were large enough to offer room for those who had no pied-à-terre in Kanesh (Michel and Garelli 1997, 27–34). They could buy slaves or the commodities they needed, such as grain, oil, animals, or wool, on the local market.

As more and more Assyrians settled in Kanesh and in other Anatolian towns, the relations between the two communities changed. During their long stay in Anatolia, the Assyrians contracted a second marriage, most of the

time with an Anatolian woman (Michel 2008b).<sup>11</sup> This was done according to two rules: they could not have two wives with the same status (*aššatum* "main wife," *amtum* "secondary wife") and they could not have both wives at the same place. The Anatolian wives of the Assyrian merchants stayed at home in Kanesh, bringing up their children, taking care of the household, and had agricultural tasks, while their husbands were travelling and trading inside Anatolia and sometimes to Assur where their Assyrian wives were waiting for them. When the Assyrians went to retire at Assur, they left their Anatolian wives and drew up a divorce contract: the women kept the house in which they lived, the furniture, and received some financial compensation.

In a further stage, Assyrian women came with their husbands and brought up their children in Kanesh. Several Anatolians living in the lower city gradually climbed upwards on the social scale through the business they had with the Assyrians, sometimes acting as creditors for them. Some of them, like Enisharu, integrated Assyrian families by choosing their spouses among the Assyrian community (Veenhof 1978). Certain Assyrian widows married Anatolians, attracted by the fact that, in the Anatolian tradition, man and woman were equal in law once they married. Among the houses excavated in Level II and identified as belonging to Anatolian merchants, there are huge houses in which were a large number of rooms. The house of Peruwa—a man active in KEL 96, some forty years before the end of Kültepe lower city Level II—was built over 224 square meters and was divided into fourteen rooms. Slightly smaller, the house of Shuppiahshu covered 130 square meters spread over eight rooms (T. Özgüç 1959, 92–94, fig. 50; Michel 2011b). In general, the Anatolians who left archives appear as quite wealthy: owner of a village, allied to Assyrians by means of a family link (mixed marriage), or bearing important cultic functions.

During Level II, contacts between Assyrians and Anatolians thus exceeded commercial relations, and with the growth of mixed marriages, acculturation increased in the Kültepe lower city community; in several families, brothers and sisters bore Assyrian as well as Anatolian names.

#### Kültepe Lower City Level Ib Period

The Assyrian population of Kanesh decreased perceptibly during the second half of the nineteenth century (at the end of the Level II; Barjamovic, Hertel, and Larsen [2012, 55–73] observed that many of the important Assyrian merchants disappeared from the archives some twenty years before the end of Level II); nevertheless, long-distance trade continued with Assur. According to the royal archives discovered at Mari and dating to the first half of the eighteenth century BCE, huge Assyrian caravans of three hundred donkeys still travelled to Anatolia, crossing the Upper Jezirah (*ARMT* 26/2 432). Assyrian investors in Assur and owners of accounts at the *bēt kārim* in Kanesh still made profits from the trade. But other Assyrian merchants, more and more involved in the local copper and wool trade, seem to have lost contact with Assur and became impoverished.

Level Ib treaties concluded with the ruler of Kanesh during the second half of the eighteenth century and with Hahhum dignitaries, make a distinction between the Assyrians who were settled in Kanesh (wašbūtum), and those still involved in the caravan trade with Assur (ālikū ša harrān ālim; Günbattı 2004; Veenhof 2008a, 183–218; Barjamovic, Hertel, and Larsen 2012, 73–80). These sworn agreements witness a different situation than during the former period. During Level II, Anatolian rulers had to "wash the debts" of the local population who were transformed as debt-slaves working for the Assyrians. During Level Ib, specific clauses take care to protect strongly indebted Assyrians whose households were detained by Kaneshites, hapīrū, or the local prince (Veenhof 2008a, 147–82). When the ālikū ša harrān ālim Assyrians left Kanesh because of a deteriorated political situation in Anatolia, the few Assyrians immersed in a hybrid Assyrio-Anatolian community definitively lost contact with their mother city and their cultural identity: writing disappeared from Anatolia during this century.

<sup>11.</sup> In the first Greek colonies, we observe as well the phenomenon of mixed marriages after one or two generations. See Esposito and Zurbach 2010.

#### Conclusion

The Old Assyrian *kārum*s in Anatolia, are arguably unique, and their designation by the word "colonies" is not satisfactory, as this term denotes some kind of domination of a state over a foreign territory. Note that some English dictionaries give a much more wider definition for "colony" in modern applications: "A settlement in a new country; a body of people who settle in a new locality, forming a community subject to or connected with their parent state; the community so formed, consisting of the original settlers and their descendants and successors, as long as the connection with the parent state is kept up" (OED). Such a definition could fit the first phase of the Assyrian *kārum* in Kanesh, but seems less appropriate for the time where mixed marriages developed between the two communities. We observe cultural transmissions both ways, which could be a sign of acculturation.

At least, we have shown that the trade-diaspora model is not completely appropriate to the situation since there is over time no strong distinctive cultural identity of the Assyrians settled in Anatolia. A dynamic view over two centuries of the Assyrian settlement at Kanesh—as well presumably in the other Assyrian *kārums* and *wabartums* throughout Anatolia—shows a significant evolution of the relations between Assyrian and Anatolian communities, and even, if considering the extremes, an inversion of the relations from creditors to debtors and vice versa.

#### References

Balkan, K.

1957 Letter of King Anum-Hirbi of Mama to King Warshama of Kanish. TTKY VII/31a. Ankara: Türk Tarih Kurumu Basımevi.

Barjamovic, G.; Hertel, T.; and Larsen, M. T.

2012 Ups and Downs at Kanesh. Chronology, History and Society in the Old Assyrian Period. PIHANS 120. Leiden: Nederlands Instituut voor het Nabije Oosten.

Bilgiç, E.

"Ebla" in Cappadocian Inscriptions. Pp. 61–66 in *Hittite and Other Anatolian and Near Eastern Studies in Honour of Sedat Alp*, ed. H. Otten, H. Ertem, E. Akurgal, and A. Süel. Anadolu Medeniyetleri Araştırma ve Tanıtma Vakfı Yayınları 1. Ankara: Türk Tarih Kurumu Basımevi.

Breniquet, C.

2008 Essai sur le tissage en Mésopotamie. Des premières communautés sédentaires au milieu du III<sup>e</sup> millénaire avant J.-C. Travaux de la maison René-Ginouvès 5. Paris: De Boccard.

Cleuziou, S.

1999 Quel peut être l'apport du concept d'ethnicité au modèle de colonisation urukéenne? *Paléorient* 25: 151–57.

Dercksen, J. G.

1996 Old Assyrian Copper Trade in Anatolia. PIHANS 75. Leiden: Nederlands Instituut voor het Nabije Oosten.

2002 Kultureller und wirtschaftlicher Austausch zwischen Assyrern und Anatoliern (Anfang des zweiten Jahrtausends v. Chr.). Pp. 35–43 in Brückenland Anatolien? Ursachen, Extensität und Modi des Kulturaustausches zwischen Anatolien und seinen Nachbarn, ed. H. Blum, B. Faist, P. Pfälzner, and A.-M. Wittke. Tübingen: Attempto.

2004a Old Assyrian Institutions. PIHANS 98. Leiden: Nederlands Instituut voor het Nabije Oosten.

Some Elements of Old Anatolian Society in Kaniš. Pp. 137–78 in *Assyria and Beyond. Studies Presented to Mogens Trolle Larsen*, ed. J.-G. Dercksen. PIHANS 100. Leiden: Nederlands Instituut voor het Nabije Oosten.

2007 On Anatolian Loanwords in Akkadian Texts from Kültepe. ZA 97: 26-46.

2008a The Assyrian Colony at Kanesh. Pp. 109–24 in *Ḥattuša–Boğazköy. Das Hethiterreich im Spannungsfeld des alten Orients*, ed. G. Wilhelm. CDOG 6. Wiebaden: Harrassowitz.

2008b Subsistence, Surplus and the Market for Grain and Meat at Ancient Kanesh. AoF 35 (Festschrift für Karl Hecker zum 75. Geburtstag am 25. Juli 2008): 86–102.

Donbaz, V.

1988 The Business of Ašēd, an Anatolian Merchant. *AfO* 35: 46–63.

Some Remarkable Contracts of 1-B Period Kültepe-Tablets (I). Pp. 75–98 in *Anatolia and the Ancient Near East. Studies in Honour of Tahsin Özgüç*, ed. K. Emre, B. Hrouda, M. J. Mellink, and N. Özgüç. Ankara: Türk Tarih Kurumu Basımevi.

Some Remarkable Contracts of 1-B Period Kültepe Tablets II. Pp. 131–54 in *Aspects of Art and Iconography: Anatolia and Its Neigbors. Studies in Honour of Nimet Özgüç*, ed. M. J. Mellink, E. Porada, and T. Özgüç. Ankara: Türk Tarih Kurumu Basımevi.

2004 Some Remarkable Contracts of 1-B Period Kültepe Tablets III. Pp. 271–84 in Šarnikzel. Hethitologische Studien zum Gedenken an Emil Orgetorix Forrer, ed. D. Groddek and Ş. Rößle. DBH 10. Dresden: Verlag der Technischen Universität Dresden.

Emre, K.

The Traces of Kültepe/Kanesh in Hittite Art. Pp. 154–59 in Kulakoğlu and Kangal 2010.

Esposito, A., and Zurbach, J.

Femmes indigenes et colons grecs: quelques observations. Pp. 51–70 in *Portraits de migrants, portraits de colons II*, ed. P. Rouillard. Colloques de la Maison René-Ginouvès 6. Paris: De Boccard.

Faist, B.

2001 Der Fernhandel des assyrischen Reiches zwischen dem 14. Und dem 11. Jahrhundert v. Chr. AOAT 265. Münster: Ugarit-Verlag.

Garelli, P.

1963 Les Assyriens en Cappadoce. Bibliothèque archéologique et historique de l'Institut français d'archéologie d'Istanbul 19. Paris: Adrien Maisonneuve.

Gledhill J., and Larsen M. T.

1982 The Polanyi Paradigm and a Dynamic Analysis of Archaic State. Pp. 197–229 in Theory and Explanation in Archaeology, ed. C. Renfrew, M. J. Rowlands, and B. Abbot Segraves. New York: Academic Press.

Goedegebuure, P. M.

2008 Central Anatolian Languages and Language Communities in the Colony Period: A Luwian–Hattian Symbiosis and the Independent Hittites. Pp. 137–80 in *Anatolia and the Jazira during the Old Assyrian Period*, ed. J. G. Dercksen. PIHANS 111. Leiden: Nederlands Instituut voor het Nabije Oosten.

Gräff, A.

Thoughts about the Assyrian Presence in Anatolia in the Early 2nd Millennium. *AoF* 32: 158–67.

Günbattı, C.

Two Treaty Texts found at Kültepe. Pp. 249–68 in *Assyria and Beyond. Studies Presented to Mogens Trolle*, ed. J. G. Dercksen. PIHANS 100. Leiden: Nederlands Instituut voor het Nabije Oosten.

2008 An Eponym List (KEL G) from Kültepe. AoF 35 (Festschrift für Karl Hecker zum 75. Geburtstag am 25. Juli 2008): 103–32.

Hecker, K.

1996 Zur Herkunft der hethitischen Keilschrift. Pp. 291–303 in Richard F. S. Starr Memorial Volume, ed. D. I. Owen and G. Wilhelm. SCCNH 8. Winona Lake, IN: CDL.

Hrozný, B.

1927 Rapport préliminaire sur les fouilles tchécoslovaques de Kültepe. *Syria* 8: 1–12.

Kienast, B.

1984 Das altassyrische Kaufvertragsrecht. Freiburger altorientalische Studien, Beihefte: Altassyrische Texte und Untersuchungen 1. Stuttgart: Steiner Verlag Wiesbaden.

Kontani, R.

2010 Brief Observations on "Syrian Bottle"-Shaped Imported Vessels from Kültepe. Pp. 52–55 in Kulakoğlu and Kangal 2010

Kryszat, G.

1995 Ilu-šumma und der Gott aus dem Brunnen. Pp. 201–13 in Vom alten Orient zum Alten Testament: Festschrift für Wolfram Freiherrn von Soden zum 85. Geburtstag am 19. Juni 1993, ed. M. Dietrich and O. Loretz. AOAT 240. Neukirchen-Vluyn: Neukirchener Verlag; Kevelaer: Butzon & Bercker.

The Use of Writing among the Anatolians. Pp. 231–38 in *Anatolia and the Jazira during the Old Assyrian Period*, ed. J. G. Dercksen. PIHANS 111. Leiden: Nederlands Instituut voor het Nabije Oosten.

Kulakoğlu, F.

2010 Kültepe-Kanesh Kārum: The Earliest International Trade Center in Anatolia. Pp. 40–51 in Kulakoğlu and Kangal 2010.

Kulakoğlu, F., and Kangal, S.

2010 Anatolia's Prologue. Kültepe Kanesh Karum, Assyrians in Istanbul. Kayseri Metropolitan Municipality Cultural Publication 78. Istanbul: Avrupa Kültür Başkenti.

Landsberger, B.

1925 Assyrische Handelskolonien in Kleinasien aus dem dritten Jahrtausend. Der Alte Orient 24/IV. Leipzig: Hinrichs. Larsen, M. T.

1976 The Old Assyrian City-State and Its Colonies. Mesopotamia 4. Copenhagen: Akademisk Forlag.

Archives and Filing Systems at Kültepe. Pp. 77–88 in *Old Assyrian Studies in Memory of Paul Garelli*, ed. C. Michel. PIHANS 112. Leiden: Nederlands Instituut voor het Nabije Oosten.

2010 The Archive of the Šalim-Aššur Family. Vol. 1: The First Two Generations. Kültepe Tabletleri 6-a. Ankara: Türk Tarih Kurumu Basımevi.

Lassen, A. W.

Social Aspects of Textile and Textile Production in the Ancient Near East: Ethnicity and Dress in Middle Bronze Age Anatolia. Pp. 23–31 in *Mujer y Vestimenta*. *Aspectos de la Identidad Femenina en la Antigüedad*, ed. C. Alfaro Giner, M. J. Martínez García and J. Ortiz García. Monografías del Sema de Valencia. Valencia: SEMA.

2012 Glyptic Encounters. A Stylistic and Prosopographical Study of Seals in the Old Assyrian Period: Chronology, Ownership and Identity. PhD dissertation, Faculty of Humanities, University of Copenhagen.

Lewy, J.

1925 Der karrum der altassyrisch-kappadokischen Städte und das altassyrische Grossreich. ZA 36: 19–28.

Lumsden, S.

2008 Material Culture and the Middle Ground in the Old Assyrian Colony Period. Pp. 21–43 in *Old Assyrian Studies in Memory of Paul Garelli*, ed. C. Michel. PIHANS 112. Leiden: Nederlands Instituut voor het Nabije Oosten.

Matouš, L.

Der Aššur-Tempel nach Altassyrischen Urkunden aus Kültepe. Pp. 181–89 in Travels in the World of the Old Testament. Studies Presented to Professor M. A. Beek, ed. M. S. Heerma van Voss, Ph. H. J. Houwink Ten Cate, and N. A. van Uchelen. Studia Semitica Neerlandica 16. Assen: Royal van Gorcum.

Michel, C.

1996a Le commerce dans les textes de Mari. Pp. 385–426 in *Mari, Ebla et les Hourrites, dix ans de travaux*, ed. J.-M. Durand. Amurru 1. Paris: Editions Recherches sur les Civilisations.

1996b Propriétés immobilières dans les tablettes paléo-assyriennes. Pp. 285–300 in *Houses and Households in Ancient Mesopotamia. Papers Read at the 40th Rencontre Assyriologique Internationale, Leiden, July 5–8, 1993*, ed. K. R. Veenhof. PIHANS 78. Leiden: Nederlands Instituut voor het Nabije Oosten.

1997 A table avec les marchands paléo-assyriens. Pp. 95–113 in *Assyrien im Wandel der Zeiten*, ed. H. Waetzoldt and H. Hauptmann. CRRAI 39, HSAO 6. Heidelberg: Heidelberger Orientverlag.

1998 Quelques réflexions sur les archives récentes de Kültepe. Pp. 419–33 in III. *Uluslararası Hititoloji Kongresi*, Çorum, 1996, ed. S. Alp and A. Süel. Ankara. Online: http://halshs.archives-ouvertes.fr/halshs-00708857.

2001 Correspondance des marchands de Kaniš au début du II<sup>e</sup> millénaire av. J.-C.. Littératures du Proche-Orient ancien 19. Paris: Le Cerf.

2003 Old Assyrian Bibliography of Cuneiform Texts, Bullae, Seals and the Results of the Excavations at Assur, Kültepe/ Kaniš, Acemhöyük, Alishar and Bogazköy. Old Assyrian Archives Studies 1. PIHANS 97. Leiden: Nederlands Instituut voor het Nabije Oosten.

2005 Le commerce privé des Assyriens en Anatolie modèle du commerce archaïque selon K. Polanyi. Pp. 121–33 in *Autour de Polanyi, vocabulaires, théories et modalités des échanges*, ed. P. Clancier, F. Joannès, P. Rouillard, and A. Tenu. Colloques de la Maison René-Ginouvès 1. Paris: De Boccard. Online: http://halshs.archives-ouvertes.fr/docs/00/35/17/90/PDF/Michel\_2005\_ColloquesMRG1.pdf.

2006 Old Assyrian Bibliography 1 (February 2003–July 2006). *AfO* 51: 436–49.

2008a The Alāhum and Aššur-taklāku archives found in 1993 at Kültepe Kaniš. AoF 35 (Festschrift für Karl Hecker zum 75. Geburtstag am 25. Juli 2008): 53–67, 359.

2008b Les Assyriens et leurs femmes anatoliennes. Pp. 209–29 in *Anatolia and the Jazira during the Old Assyrian Period*, ed. J. G. Dercksen. PIHANS 111. Leiden: Nederlands Instituut voor het Nabije Oosten. Online: http://halshs.archives-ouvertes.fr/halshs-00667570.

2008c Ecrire et compter chez les marchands assyriens du début du II<sup>e</sup> millénaire av. J.-C. Pp. 345–64 in *Muhibbe Darga Armağanı*, ed. T. Tarhan, A. Tibet, and E. Konyar. Istanbul: Sadberk Hanım Müzesi. Online: http://halshs.archives-ouvertes.fr/halshs-00443900.

2008d Les Assyriens et les esprits de leurs morts. Pp. 181–97 in *Old Assyrian Studies in Memory of Paul Garelli*, ed. C. Michel. PIHANS 112. Leiden: Nederlands Instituut voor het Nabije Oosten. Online: http://halshs.archives-ouvertes. fr/halshs-00781409.

2009 Les femmes et l'écrit dans les archives paléo-assyriennes (XIX° s. av. J.-C.). Pp. 253-72 in Femmes, cultures et socié-

tés dans les civilisations méditerranéennes et proches-orientales de l'Antiquité, ed. F. Briquel-Chatonnet, S. Fares, B. Lion, and C. Michel. Topoi, Suppl. 10. Lyon: Maison de l'Orient et de la Méditerranée. Online: http://halshs.archives-ouvertes.fr/halshs-00644211.

2010a Les comptoirs de commerce assyriens en Anatolie: emprunts réciproques et acculturation. Pp. 1–12 in *Portraits de migrants*, *portraits de colons II*, ed. P. Rouillard. Colloques de la Maison René-Ginouvès 6. Paris: De Boccard. Online: http://halshs.archives-ouvertes.fr/halshs-00518281.

2010b Deux textes atypiques découverts à Kültepe. JCS 62: 73–82.

2010c The Day Unit within the Old Assyrian Calendar. Pp. 217–24 in *Veysel Donbaz'a Sunulan Yazılar. DUB.SAR E.DUB. BA.A, Studies Presented in Honour of Veysel Donbaz*, ed. Ş. Dönmez. Istanbul: Ege Yayınları. Online: http://halshs. archives-ouvertes.fr/halshs-00642826.

2011a The *Kārum* Period on the Plateau. Pp. 313–36 in *Handbook of Ancient Anatolian (10,000–323 BCE)*, ed. S. R. Steadman and G. McMahon. Oxford: Oxford University Press.

2011b The Private Archives from Kaniš Belonging to Anatolians. *AoF* 38: 94–115.

2012 Old Assyrian Bibliography 2 (9August 2006–April 2009). *AfO* 52: 416–37.

2013 Peut-on parler de 'colonies' ou 'diasporas' assyriennes en Anatolie? Réflexions sur la ville basse de Kültepe/Kaniš. Pp. 217-226 in *La ville l'Orient ancien* (Thème VIII), ed. C. Michel. Cahiers des thèmes transversaux d'ArScAn 11 (2011–2012). Nanterre: ArScAn.

in press a Central Anatolia in the 19th and 18th Centuries B. C. In *Constituent, Confederate, and Conquered Space in Upper Mesopotamia*, ed. N. Brisch, E. Cancik-Kirschbaum and J. Eidem. Topoi.

in press b Les médaillons solaires dans la documentation paléo-assyrienne: des bijoux pour les dieux. In *Mille et une em- preintes. Un Alsacien en Orient. Mélanges en l'honneur du 65<sup>e</sup> anniversaire de D. Beyer*, ed. P. Butterlin, J. Patrier, and Ph. Quenet. Subartu. Turnhout: Brepols.

Michel, C., and Garelli, P.

1997 Tablettes paléo-assyriennes de Kültepe 1 (Kt 90/k). Institut Français des Etudes Anatoliennes Georges Dumézil. Paris: De Boccard.

Michel, C., and Veenhof, K. R.

The Textiles Traded by the Assyrians in Anatolia (19th–18th Centuries BC). Pp. 209–69 in *Textile Terminologies in the Ancient Near East and Mediterranean from the Third to the First Millennia BC C*, ed. C. Michel and M.-L. Nosch. Ancient Textiles Series 8. Oxford: Oxbow Books.

Miller, J.

2001 Anum-Hirbi and His Kingdom. *AoF* 28: 65–101.

Özgüç, T.

1959 Kültepe-Kaniş. New Researches at the Center of the Assyrian Trade Colonies. TTKY V/19. Ankara: Türk Tarih Kurumu Basımevi

1986a *Kültepe-Kaniš II, Eski Yakındoğu'nun Ticaret Merkezinde Yeni Araştırmalar*. TTKY V/41. Ankara: Türk Tarih Kurumu Basımevi.

1986b Some Rare Objects from Karum of Kanish. Pp. 173–78 in *Kaniššuwar: A Tribute to Hans G. Güterbock on His Seventy-Fifth Birthday May 27, 1983*, ed. H. A. Hoffner and G. A. Beckman. AS 23. Chicago: The Oriental Institute of the University of Chicago.

1998 Boar-Shaped Cult Vessels and Funeral Objects at Kaniš. *AoF* 25: 247–56.

1999 The Palaces and Temples of Kültepe-Kaniš/Neša. TTKY V/46. Ankara: Türk Tarih Kurumu Basımevi.

Observations on the Architectural Peculiarities of the Archive of an Assyrian Trader of *Kārum* Kanesh. Pp. 367–71 in *Veenhof Anniversary Volume. Studies Presented to Klaas R. Veenhof on the Occasions of His Sixty-Fifth Birth-day*, ed. W. H. van Soldt. PIHANS 89. Leiden: Nederlands Instituut voor het Nabije Oosten.

2003 Kültepe Kaniš/Neša: The Earliest International Trade Center and the Oldest Capital City of the Hittites. Istanbul: The Middle Eastern Culture Center in Japan.

Polanyi, K.

1957 Marketless Trading in Hammurabi's Time. Pp. 12–26 in *Trade and Market in the Early Empire*, ed. C. M. Arensberg and K. Polanyi. *Economies in History and Theory*. Glencoe: Free Press.

1963 Ports of Trade in Early Societies. *Journal of Economic History* 23: 30–45.

Stein, G. J.

1999 Rethinking World Systems: Diasporas, Colonies, and Interaction in Uruk Mesopotamia, Tucson: University of Arizona Press.

2002 Colonies without Colonialism: A Trade Diaspora Model of 4th Millennium BC Mesopotamian Enclaves in Ana-

tolia. Pp. 26–64 in *The Archaeology of Colonialism*, ed. C. Lyons and J. Papadopoulos. Los Angeles: Getty Research Institute.

A Theoritical Model for Political Economy and Social Identity in the Old Assyrian Colonies of Anatolia. *TÜBA-AR* 11: 25–37.

#### Ulshöfer, A.

2000 Sprachbarrieren und ihre Überwindung: Translatorisches Handeln im alten Orient. Pp. 163–69 in *Landscapes, Territories, Frontiers and Horizons in the Ancient Near East. Papers Presented to the XLIV*<sup>th</sup> Rencontre Assyriologique Internationale Venez*ia*, 7–11 July, 1997, ed. L. Milano. HANE/M 3/1–3. Padova: S.A.R.G.O.N.

#### Veenhof, K. R.

- 1977 Some Social Effects of Old Assyrian Trade. *Iraq* 39: 109–18.
- 1978 An Ancient Anatolian Money-Lender. His Loans, Securities and Debt-Slaves. Pp. 279–311 in *Festschrift Lubor Matouš*, ed. B. Hruška and G. Komoróczy. Budapest: Eötvös Loránd Tudományegyetem, Ókori Történeti Tanszekek
- The Old Assyrian Merchants and Their Relations with the Native Population of Anatolia. Pp. 147–55 in Mesopotamien und seine Nachbarn. Politische und kulturelle Wechselbeziehungen im alten Vorderasien vom 4. bis 1. Jahrtausend v. Chr., ed. H. J. Nissen and J. Renger. BBVO 1. Berlin: Reimer.
- 1988 Prices and Trade. The Old Assyrian Evidence. *AoF* 15: 243–63.
- 2003a Trade and Politics in Ancient Aššur. Balancing of Public, Colonial and Entrepreneurial Interest. Pp. 69–118 in *Mercanti e Politica nel Mondo Antico*, ed. C. Zaccagnini. Roma: L'Erma di Bretschneider.
- Archives of Old Assyrian Traders from *karum Kanish*. Pp. 78–123 in *Ancient Archives and Archival Traditions*. *Concepts of Record-Keeping in the Ancient World*, ed. M. Brosius Oxford: Oxford University Press.
- 2008a The Old Assyrian Period. Pp. 13–264 in *Mesopotamia: The Old Assyrian Period*, ed. M. Wäfler. OBO 160/5, Teil 1. Fribourg: Academic Press; Göttingen: Vandenhoeck & Ruprecht.
- 2008b Some Displaced Tablets from Kārum Kanesh (Kültepe). AoF 35 (Festschrift für Karl Hecker zum 75. Geburtstag am 25. Juli 2008): 10–27.
- 2008c The Death and Burial of Ishtar-Lamassi in Karum Kanish. Pp. 97–119 in *Studies in Ancient Near Eastern World View and Society Presented to Marten Stol on the Occasion of His 65th Birthday, 10 November 2005*, ed. R. J. van der Spek. Bethesda: CDL.
- Houses in the Ancient City of Assur. Pp. 211–31 in *Correclates of Complexity. Essays in Archaeology and Assyriology Dedicated to Diederik J. W. Meijer in Honour of His 65th Birthday*, ed. B. S. Düring, A. Wossink and P. M. M. G. Akkermans. PIHANS 116. Leiden: Nederlands Instituut voor het Nabije Oosten.

#### Wilhelm, G.

2008 Hurrians in the Kültepe Texts. Pp. 181–94 in *Anatolia and the Jazira during the Old Assyrian Period*, ed. J. G. Dercksen. PIHANS 111. Leiden: Nederlands Instituut voor het Nabije Oosten.