A systematic comparison of interaction models for systems of cities

J. Raimbault^{1,2,*} juste.raimbault⁰polytechnique.edu

¹Complex Systems Institute, Paris, UPS CNRS 3611 ISC-PIF ²UMR CNRS 8504 Géographie-cités

CCS 2018

Session Infrastructure, Planning and Environment Thessaloniki September 24th 2018

The long time memory of urban systems




Source: Wikipedia

・ロト ・ 一下・ ・ 日 ・

Modeling urban growth



Mesoscopic territorial systems

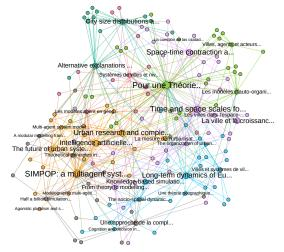


Raimbault, J. (2018). Indirect evidence of network effects in a system of cities. *Environment and Planning B: Urban Analytics and City Science*, 2399808318774335.

Raimbault, J. (2018). Calibration of a density-based model of urban morphogenesis. PloS one, 13(9), e0203516.

An evolutionary urban theory

From [Pumain, 1997] to [Pumain, 2018]: systems of cities as co-evolutive systems in which interactions are crucial



[Raimbault, 2017] Citation network analysis of core publications in the evolutionary urban theory \rightarrow several models in this context have been introduced, but never compared (e.g. in terms of explanative power)

 \rightarrow multidimensionality of urban systems and the potential complementarity between very different processes

Research objective : Benchmark interaction models for systems of cities developed in the frame of the evolutionary urban theory, on several comparable systems of cities.

ション ふゆ アメリア メリア しょうくしゃ

Comparison of three approaches based on the evolutionary urban theory [Pumain, 1997] capturing different dimensions of urban systems:

- The Favaro-Pumain model for the diffusion of innovation [Favaro and Pumain, 2011]
- The Marius model family based on economic exchanges [Cottineau, 2014]
- An interaction model including physical transportation networks [Raimbault, 2018b]

・ロト ・ 日 ・ ・ 日 ・ ・ 日 ・ ・ つ へ ()

Description of models

Network interaction model

- Endogenous growth
- Interactions inducing growth through gravity potential
- Static physical network taken into account (geographical shortest path with topography)

Favaro-Pumain model

- Endogenous growth
- Innovation emerge and diffuse in cities
- Growth rates adapted according to utility of innovation and level of adaptation

Marius model

- Cities produce economic goods
- Economic exchanges are estimated according to gravity flows
- Populations grow depending on final economic balances

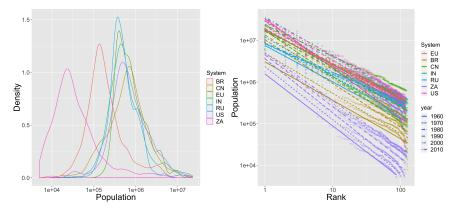
Dataset

Harmonized dataset, explored in particular by [Pumain et al., 2015] (built in the context of Geodivercity ERC): Urban systems for Europe, United States, Brazil, China, India, South Africa, Russia, consistent and comparable between 1960 and 2010 each 10 years.

Data preprocessing

- Remove small cities and medium-sized cities ([Adam, 2006] for definition of medium-sized) for scalability of simulations
- Shortest paths matrices (direct and taking into account topography, using the EEA world DEM) computed a priori and cached (*no evolution of the network*)

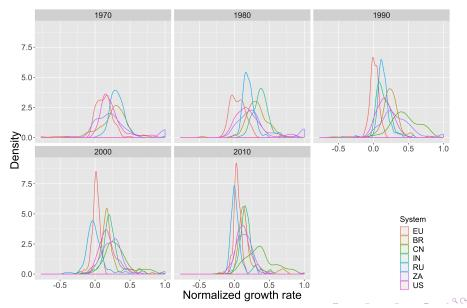
Population distributions mainly log-normal (75% with KS-test, all with AIC); consistent hierarchies in time.



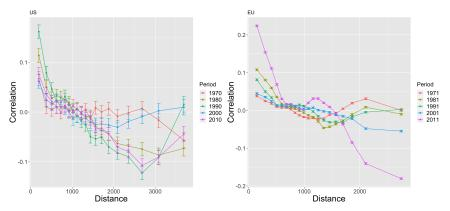
◆ロト ◆昼 ▶ ◆臣 ▶ ◆臣 ▶ ○ ○ ○ ○ ○ ○

Stylized facts

Growth rates distributions evolve considerably in time



Correlation as a function of distance: long-range correlations in several systems



▲□▶ ▲圖▶ ▲臣▶ ▲臣▶ 三臣 - のへで

Bi-objective calibration of 7 models for 7 city systems \rightarrow use of genetic algorithms on grid, made smooth with the OpenMOLE software https://next.openmole.org/

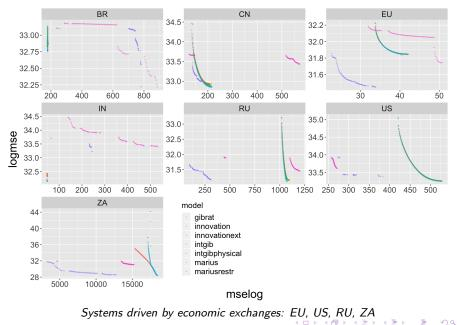


OpenMOLE: (i) embed any model as a black box; (ii) transparent access to main High Performance Computing environments; (iii) model exploration and calibration methods.

うして ふぼう ふほう ふほう しょう

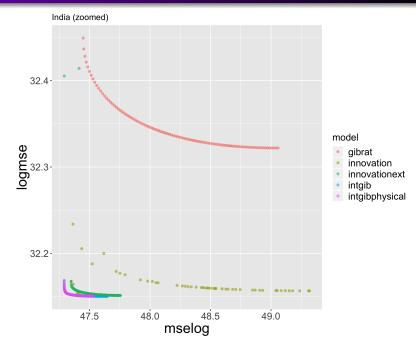
Come to the Satellite on Wednesday, and apply to the summer school ! $({\tt https://exmodelo.org/})$

Comparison of models on all systems

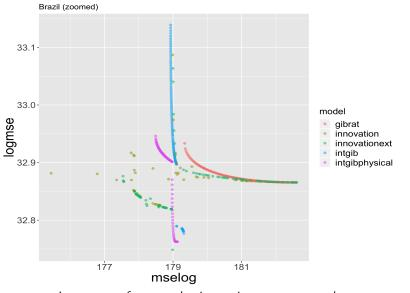


æ

Indian urban system: direct interactions



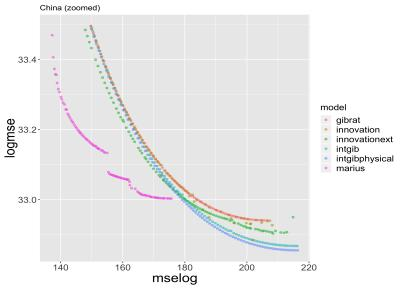
Brazilian urban system: multiple factors



Importance of topography; innovation processes mostly.

▲□▶ ▲圖▶ ▲臣▶ ★臣▶ = 臣 = の��

China: a tight competition



No clear best model: other processes in play ? (strong top-down planning)

 $) \land \bigcirc$

<ロ> (四) (四) (三) (三) (三) (三)

Comparing Gibrat and Network model by correcting for the number of parameters [Raimbault, 2018b]: additional parameters actually improve the fit (but not always)

| System | $\Delta AIC \ (log)$ | $\Delta BIC \ (\log)$ | $\Delta AIC \text{ (mse)}$ | ΔBIC (mse) |
|--------|----------------------|-----------------------|----------------------------|--------------------|
| ZA | 33.82658 | 29.40496 | -838.07184 | -842.49347 |
| CN | 20.67713 | 16.78273 | 13.40767 | 9.51327 |
| BR | -263.27003 | -267.71575 | -407.55220 | -411.99792 |
| IN | -85.01949 | -89.24206 | -188.16703 | -192.38960 |
| RU | 50.60535 | 46.24233 | 104.94806 | 100.58503 |

◆□▶ ◆帰▶ ◆□▶ ◆□▶ □ のへ⊙

Implications

 \rightarrow Complementarity of economic, innovation and direct interaction processes

 \rightarrow High dimensionality of urban systems

Developments

 \rightarrow Still points on robustness to be investigated: influence of stochasticity, convergence of GA, saturation of parameters, number of cities.

 \rightarrow Towards integrated models coupling these different components ?

 \rightarrow Compare on synthetic systems of cities with appropriate indicators [Raimbault, 2018c].

 \rightarrow Calibrate at the second order (correlations), non-stationary in time.

 \rightarrow More elaborated method to compare models in a "fair" way (correcting for additional parameters, open question for models of simulation): model reduction ?

Conclusion

 \rightarrow First step towards systematic benchmarks and multi-modeling. Need for more systematic model exploration.

 \rightarrow Model integration and multi-scalarity ? Need for more integrated models.

 \rightarrow Multiple perspectives on urban systems ? Need for more interdisciplinarity.

Related works

Raimbault, J. (2018). Indirect evidence of network effects in a system of cities. Environment and Planning B: Urban Analytics and City Science, 2399808318774335. https://halshs.archives-ouvertes.fr/halshs-01788559

Raimbault, J. (2018). Modeling the co-evolution of cities and networks. *Forthcoming in Handbook of cities and networks, Rozenblat C., Niel Z., eds.* arXiv:1804.09430.

Raimbault, J. (2018). Caractérisation et modélisation de la co-évolution des réseaux de transport et des territoires (Doctoral dissertation, Université Paris 7 Denis Diderot). https://halshs.archives-ouvertes.fr/tel-01857741

Open repository at https://github.com/JusteRaimbault/UrbanGrowth

Acknowledgments: thanks to the EGI for access to the infrastructure.

Reserve Slides

▲□▶ ▲圖▶ ▲ 臣▶ ▲ 臣▶ ― 臣 … のへぐ

→ Work under Gibrat independence assumptions, i.e. $Cov[P_i(t), P_j(t)] = 0. \text{ If } \vec{P}(t+1) = \mathbf{R} \cdot \vec{P}(t) \text{ where } \mathbf{R} \text{ is also independent,}$ then $\mathbb{E}\left[\vec{P}(t+1)\right] = \mathbb{E}[\mathbf{R}] \cdot \mathbb{E}\left[\vec{P}\right](t)$. Consider expectancies only (higher moments computable similarly)

◆□▶ ◆□▶ ◆三▶ ◆三▶ 三回 ● 今へ⊙

 \rightarrow With $\vec{\mu}(t) = \mathbb{E}\Big[\vec{P}(t)\Big]$, we generalize this approach by taking $\vec{\mu}(t+1) = f(\vec{\mu}(t))$

Direct network interaction model [Raimbault, 2018b]:

Let $\vec{\mu}(t) = \mathbb{E}\Big[\vec{P}(t)\Big]$ cities population and (d_{ij}) distance matrix Model specified by

$$f(\vec{\mu}) = r_0 \cdot \mathsf{Id} \cdot \vec{\mu} + \mathsf{G} \cdot \mathsf{1} + \mathsf{N}$$

with

Innovation diffusion

Favaro-Pumain model [Favaro and Pumain, 2011]:1) Diffuse innovations according to

$$\delta_{c,i,t} = \frac{\sum_{j} p_{c,j,t-1}^{s_c} \exp\left(-\lambda_s d_{ij}\right)}{\sum_{c} \sum_{j} p_{c,j,t-1}^{s_c} \exp\left(-\lambda_s d_{ij}\right)}$$

2) Update population with G_{ij} (see network model) such that

$$V_{ij} = \frac{p_i p_j}{(\sum_k p_k)^2} \exp\left(-\lambda_m d_{ij} \prod_c \delta_{c,i}^{\phi_c}\right)$$

with $\phi_c = \sum_i p_{i,c} / \sum_{i,c} p_{i,c}$

3) Introduce innovation with utility $s_{c+1} = g_0 \cdot s_c$ in a randomly chosen city with a hierarchy parameter α_I , if global adoption share ϕ_c is larger than a threshold θ_I . Initial utility s_0 is a parameter. New innovation has an initial penetration rate r_I in the city.

Marius model [Chérel et al., 2015]:

Initial wealth as a power law of population (exponent α_W)

1) Update supply and demands as superlinear functions of population (exponents α_S, α_D)

2) Exchange goods according to a gravity potential of interaction (distance decay d_M), supplies and demands; update wealth accordingly

3) Update population such that population difference is a power law of wealth difference (economic multiplier e_M and exponent α_P)

Benchmarked models

- Gibrat model: 1 param. r₀
- Oirect interaction model (geographical distance): 4 param. r₀, w_G, γ_G, d_G
- Physical network interaction model (topographical distance: 4 param. r₀, w_G, γ_G, d_G
- Innovation diffusion model (simplified): 4 param. r₀, w_I, λ_s, λ_m (other parameters at default values from [Favaro and Pumain, 2011])

- Innovation diffusion model (full): 9 param.
 r₀, w_I, λ_s, λ_m, s₀, g₀, r_I, α_I, θ_I
- Restricted Marius model: 4 param. $e_M, \alpha_S, \alpha_D, d_M$
- O Marius model: 6 param. $e_M, \alpha_S, \alpha_D, d_M, \alpha_W, \alpha_P$

Genetic algorithm NSGA2:

- Around 40000 generations (4e6 model runs)
- Population $\mu = 100$
- Convergence tested with hypervolume relative variation

・ロト ・ 日 ・ ・ 日 ・ ・ 日 ・ ・ つ へ ()

Adam, B. (2006).

Medium-sized cities in urban regions. *European Planning Studies*, 14(4):547–555.

 Chérel, G., Cottineau, C., and Reuillon, R. (2015).
 Beyond corroboration: Strengthening model validation by looking for unexpected patterns.
 PLoS ONE, 10(9):e0138212.

Cottineau, C. (2014).

L'évolution des villes dans l'espace post-soviétique. Observation et modélisations.

◆□▶ ◆□▶ ◆三▶ ◆三▶ 三回 ● 今へ⊙

PhD thesis, Université Paris 1 Panthéon-Sorbonne.

Favaro, J.-M. and Pumain, D. (2011). Gibrat revisited: An urban growth model incorporating spatial interaction and innovation cycles. *Geographical Analysis*, 43(3):261–286.

References II

Pumain, D. (1997).

Pour une théorie évolutive des villes. *Espace géographique*, 26(2):119–134.

Pumain, D. (2018).
 An evolutionary theory of urban systems.
 In International and Transnational Perspectives on Urban Systems, pages 3–18. Springer.

 Pumain, D., Swerts, E., Cottineau, C., Vacchiani-Marcuzzo, C., Ignazzi, A., Bretagnolle, A., Delisle, F., Cura, R., Lizzi, L., and Baffi, S. (2015).
 Multilevel comparison of large urban systems. *Cybergeo: European Journal of Geography.*

Raimbault, J. (2017).

An applied knowledge framework to study complex systems. In *Complex Systems Design & Management*, pages 31–45.

Raimbault, J. (2018a).

Calibration of a density-based model of urban morphogenesis. *PloS one*, 13(9):e0203516.

Raimbault, J. (2018b). Indirect evidence of network effects in a system of cities. Environment and Planning B: Urban Analytics and City Science, page 2399808318774335.

- Raimbault, J. (2018c).

Unveiling co-evolutionary patterns in systems of cities: a systematic exploration of the simpopnet model.

うして ふぼう ふほう ふほう しょう

arXiv preprint arXiv:1809.00861.