

A serious game for teaching natural risk management

Franck Taillandier, Carole Adam

▶ To cite this version:

Franck Taillandier, Carole Adam. A serious game for teaching natural risk management. Social Simulation Conference, Sep 2017, Dublin, Ireland. halshs-02107072

HAL Id: halshs-02107072 https://shs.hal.science/halshs-02107072

Submitted on 23 Apr 2019

HAL is a multi-disciplinary open access archive for the deposit and dissemination of scientific research documents, whether they are published or not. The documents may come from teaching and research institutions in France or abroad, or from public or private research centers.

L'archive ouverte pluridisciplinaire **HAL**, est destinée au dépôt et à la diffusion de documents scientifiques de niveau recherche, publiés ou non, émanant des établissements d'enseignement et de recherche français ou étrangers, des laboratoires publics ou privés.

A serious game for teaching natural risk management

Franck Taillandier 1 and Carole Adam 2

 Univ. Bordeaux, I2M, UMR 5295, F-33400 Talence, France franck.taillandier@u-bordeaux.fr
Univ. Grenoble-Alpes, LIG UMR 5217, F-38000 Grenoble, France carole.adam@imag.fr

Abstract. Risk management has become an essential skill for civil engineers. Teaching risk management to engineering students is therefore crucial, but is also challenging: it looks too theoretical to students, and practical works are complex and expensive to organise. It also involves interconnected mechanisms coupling human and technical aspects, that are difficult to explain. In order to support risk management teaching, we propose SPRITE, an agent based serious game using a concrete case study which is exemplary in terms of risk management: the coastal floods on the Oleron Island (France). SPRITE places the player (student) in the role of a local councillor of the Oleron Island, who must ensure the safety and well-being of the island residents, while maximising performance w.r.t. economic and environmental issues, in a context of coastal flood risk. SPRITE is a central piece of a pedagogical sequence which is actually used in risk management courses at Bordeaux University. This paper describes the SPRITE serious game and the underlying agentbased model, and reports on some lessons learnt from its use for teaching risk management.

Keywords: Serious game, risk management teaching, ABMS

1 Introduction

In their activities, engineers are frequently confronted with various risks with potentially strong impacts. Teaching risk management to engineering students is therefore essential to prepare them adequately for their future missions. Indeed, [Amyotte and McCutcheon, 2006] present different arguments to justify the importance for engineers to have risk management knowledge and skills: ethics (maintaining the well-being and safety of the public), legal requirements (respecting regulations and laws, integrating new ones or acting on them to improve the legal risk management framework), and financial motivations (minimise cost and optimise financial opportunities). But teaching risk management is also challenging for different reasons: it appears theoretical to students; practical works are complex and expensive to organise; and complex interconnected mechanisms coupling human and technical aspects are difficult to explain. To

handle these problems, several authors argue for promoting the use of case studies in risk management teaching: they favour memory to avoid repetition of past failures [Saleh and Pendley, 2012]; they improve student engagement and have a positive and enduring effect on their minds [Saleh and Pendley, 2012]; and they encourage students to integrate multidisciplinary safety considerations in their practices and decision-making [Hale and de Kroes, 1997].

Case study analysis can be efficiently completed by computer simulation which offers many benefits. Compared to full-scale simulation exercises, it is much less costly, less dangerous, and easier to organise, yet it still allows to discover knowledge by exploring several "what-if" scenarios before an actual crisis happens, with complete control on all parameters. Participatory simulation is a kind of simulation where human users interact with the simulated world by controlling some of the agents in the system. Participatory simulation is therefore a type of serious games, i.e. games that are used not for entertainment but for learning, training, or understanding mechanisms [Michael and Chen, 2006]. In this article, we propose a serious game based on a concrete case study which is exemplary in terms of risk management: SPRITE (Participatory Simulation of Territorial Risks) places the player (student) in the role of a local councillor of the Oleron Island (France), to raise their awareness about the risk of coastal flood and the need for a balanced management of that risk. Of course, the target students will probably become engineers rather than politicians, but giving them this role has a double interest: (1) it places them in the position of a decisionmaker with a real ability to establish a risk mitigation and real responsibilities to assume; and (2) it makes them understand the complexity and the different issues of such decision-making. It is also interesting to offer them a different perspective on risk management, from the point of view of a different actor. Few students will really be in such a position in their professional life, but as engineers they might have to advise deciders. We argue that playing SPRITE can help students to better understand the responsibilities and constraints of the local authorities, and therefore to better advise them during their career.

This paper is structured as follows: Section 2 briefly discusses some literature about the use of serious games for teaching in general, and teaching risk management in particular. Section 3 introduces our case study (the coastal flood risk on the Oleron island) and the SPRITE model designed to raise awareness about that risk. Section 4 describes the serious game based on this model, its game design and implementation. Section 5 introduces the methodology and first results of our evaluation of the use of SPRITE for teaching risk management. Finally, Section 6 concludes and discusses future prospects.

2 Serious games for teaching

Serious games span a wide range of applications [Westera, 2017]: training, learning, and raising awareness. Numerous serious games for educational purposes have been developed in the past decade with the advances in technology making electronic media more accessible [Madani et al., 2017]. Serious games have

several benefits over more classical approaches to teaching. They follow a constructivist logic in which the players build their own knowledge by confronting a problem in a simulated world. A meta-analysis gathering 193 articles about serious games [Sauve et al., 2007] has shown the following benefits: favouring the development of social and human relationships and communication skills; increasing learning motivation, self-esteem and self-confidence, engagement and persistence; developing problem-solving skills; helping learners to structure, build and represent knowledge; and helping learners to integrate information by developing the capability to build links and transfer knowledge from other contexts.

Simulation-based serious games are particularly interesting for raising awareness of various types of risks [Crovato, S. et al., 2016]. By being placed in a risky situation and allowed to try several ways of managing it, players can better comprehend risks, their possibility of occurrence, and the consequences of their actions on them. For major risks such as coastal floods, exploring different strategies and their impact in a serious game provides players with some experience, simulated but close to the real world mechanics. Such experience would be hard to acquire from real crises in such a short time, due to the long duration between events, and the stakes involved that prevent from trying random strategies.

An important aspect of serious games and participatory simulations is to rely on a pedagogical scenario integrated in the game design to answer a specific pedagogical objective. Moreover, a number of rules must guide the player's experience by specifying objectives, conditions of victory or failure, possible interactions with the game and the other players (if any), and mechanisms for the evolution of the game world. These rules can be integrated in the computer model, provided externally (e.g. note card to be referred to when needed), or both. Finally, knowledge delivered in a more classical way (e.g. note cards) is a good complement, with the serious game thus serving as a motivation to acquire knowledge from other sources [Wouters et al., 2009].

3 Case study

3.1 Context: coastal floods on Oléron island

Oleron Island is an island of the Atlantic coast of France, close to La Rochelle. It is the second largest island (174 km2) of Metropolitan France after Corsica; 21 000 inhabitants live permanently on the Island. In 2010, the Xynthia storm had a particularly strong impact on the islands of the Atlantic littoral, specifically the island of Oléron. Indeed, the combination of a barometric depression (977 hpa), strong South-West wind (over 110 km/h with gusts around 140 to 160 km/h), and high tidal coefficient (102) produced a particularly high tide, 50 to 70 cm over predictions [Vinet, F. et al., 2012], leading to the flooding of a part of the island and important human (53 deaths in France), material (4800 flooded houses, 120 km of coastline damaged, 40km of departmental roads flooded), and economical (457 M€of public expenses) damage [Bersani, C. and coll., 2010]. Before Xynthia, only few extended coastal flood events had happened recently, the last

4

remembered one being the Martin storm in 1999 (and unlike Xynthia its resulting damages were mainly due to the wind rather than coastal flood). The coastal flood risk was therefore largely underestimated by both the local authorities and the population, and as a result mostly ignored in territory planning and management policies [Duvat-Magnan, 2010], leading to an increase of both the risks and the island vulnerability (construction in flood-prone areas, failure to maintain dykes, etc.) [Vinet, F. et al., 2012].

Therefore, the risk of coastal flood became a priority for local councillors of the island of Oléron, who began a reflection about the management of this risk and its integrated management in a more global framework considering also social, environment or economics issues. It led to the building of several dykes and other operation in order to increase the protection against the coastal flood. Building a dyke protects the littoral from coastal flood but induces maintenance costs, degrades landscape and has a negative impact on fauna and flora. The suddenly change of objective of the local councillor to security has many drawbacks. Indeed, they must meet various competing objectives: ensure the residents' safety but also respect a limited budget, preserve fauna and flora, promote the island and make it attractive to tourists and new residents, etc. There is no optimal solution answering all (competing) objectives simultaneously; good management requires a combination of actions regarding the different objectives to reach a balanced compromise between them, but it might be difficult to find for the councillors. Indeed, councillors are not experts of everything, and they tend to favour some solutions at the expense of others depending on their history, convictions, knowledge and culture. Understanding the need to reach a balance is therefore an important stake in order to manage relevantly the territory.

3.2 The SPRITE model

SPRITE (Participatory Simulation of Territorial Risks [Adam et al., 2016]) seeks to answer that challenge: it is a serious game placing the player (student) in the role of a local councillor to raise his/her awareness about the risk of coastal flood and the notion of balanced management of that risk.

Parcels and territory The game board is a grid made up of square cells (the Parcel agents). It is built automatically from real Geographical Information System (GIS) data (planimetric and altimetric information, density of buildings, etc.) by an external module (once and for all, to reduce the game initialisation time). Parcel agents have physical attributes (altitude, water height, dykes, number of residents, etc.) and 4 dynamic values corresponding to the different competing objectives of the mayor (safety feeling, ecological value, housing value and commercial value). Territory agents are composed of a set of parcels and have attributes aggregating the values of their parcels (number of residents, values of the 4 indicators, etc.) as well as specific attributes (tax rate, budget).

Coastal flood Our flood model is based on [Le Cozannet, G. et al., 2015] and was previously validated [Adam et al., 2016]. From wind strength and direction, barometric pressure and tidal coefficient, it computes water height and wave

height. The coastal flood is then simulated based on an overflow algorithm following 4 stages: initialise weather conditions; propagate water in all directions; propagate waves only in wind wave direction; end coastal flood. Water and wave propagation depend on relative water, wave and dyke altitudes. The algorithm also considers the status and resistance of dykes (which can be damaged by waves, can age over time and can be maintained or repaired by the player).

Residents The Resident agents are the only autonomous cognitive agents. They have personal preferences for five dimensions (ecology, safety, housing, commercial and tax rate) that they use to assess their satisfaction with their personal situation (values of these indicators for their current parcel). Satisfaction can also be directly influenced by some actions of the mayor (e.g. expropriation) and by the behaviour of other residents. Based on their satisfaction, residents can choose to stay, move to a different parcel, or leave the island altogether. There is also some degree of randomness in their behaviour (residents can randomly leave or arrive for various external reasons, e.g. new job). Finally, residents also compute their political agreement (positive if their satisfaction increased over the mayor's mandate, negative if it decreased) to determine their vote at the next election.

4 Turning SPRITE into a serious game

In this section we explain the design of a serious game based on the SPRITE agent-based simulation. We added an interactive mayor agent controlled by the player, as well as several mechanisms to engage the player and improve learning.

4.1 Game design

Player interactivity: the Mayor agent The student plays the role of the mayor of the territory, and has competing objectives, different actions to fulfil them, and a limited budget (in a virtual money called 'kopecs') that constrains how many actions can be performed. The available actions, along with their cost and effects, are divided into three categories: dyke actions (build 3 types of dykes, demolish or repair damaged dykes), planning actions (modify landuse plan, build housing or expropriate and demolish) and territory actions (improve infrastructure and promote tourism, promote local products and industry and change tax rate). Each of these actions has a mix of positive and negative effects, and progressing one goal often leads to impeding another one.

Game dynamics The game is based on a triple dynamic (Figure 1): playing, flooding and election.

 Playing dynamic: each turn of the game is one year on the island, and follows the same process: new year start, tax collection, residents actions (stay, leave), player's actions, end of turn.

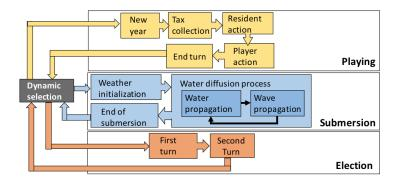


Fig. 1. Game dynamics

- Flooding dynamic: if a coastal flood must happen this year (random chance or set in the scenario) it is triggered following this process: weather initialisation, water propagation, wave propagation, end of coastal flood and showing damage map.
- **Election dynamic**: in election years (set in scenario), an election is triggered in two turns. In the first turn the player is opposed to 4 predefined candidates; the best 2 candidates are opposed in a second turn.

Engaging mechanisms Beyond interactivity, turning the simulation into a proper serious game requires adding some engaging mechanisms to better immerse the player, improve their learning experience, and maximise acquisition of knowledge, which is the main goal of SPRITE. [Brandtzaeg et al., 2006] studied "funology", i.e. enjoyment in human-computer interaction, by using Karasek's model of engagement and well-being at work, and found three factors influencing engagement: demands on the worker or player (challenge and surprise but not overwhelming); level of control they have (controlled interaction, timely feedback); and support they receive (social interaction, no isolation). These criteria are also in agreement with [Garris et al., 2002]'s model of motivation in educational games. In order to match these criteria, we have introduced several engaging elements that are detailed in the next paragraphs:

- Demands: actions are constrained by a limited budget, yet sufficient to succeed; elections add some level of randomness and challenge; obtaining a good score requires finding a balance between various indicators;
- Control: the interactive map lets the player control the parcels; the console provides immediate and useful feedback on cost and remaining budget; different pedagogical scenarios of different difficulties can be selected;
- Support: a high-score table allows comparison with other players; the game gains in interest by being played in teams (the players must discuss and reflect together to establish their strategy); future versions will provide multiplayer experience by splitting the island into several territories that can compete to attract residents.

4.2 Implementation

The simulation and serious game are implemented with GAMA, an open-source multi-agent geographical simulation platform [Grignard et al., 2013]. GAMA offers an integrated programming language and development framework, allowing even non-computer scientists to simply design and maintain elaborated models, with up to several millions of agents. GAMA also provides native management of GIS (Geographical Information Systems) data allowing to integrate geographical data files into simulations. Finally, GAMA offers interactive functions (user commands) enabling the use of the participatory dynamics required in SPRITE.

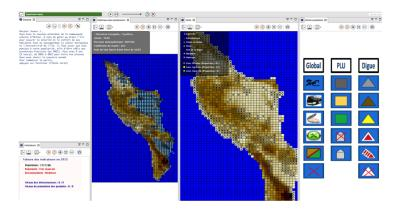


Fig. 2. Game interface

Figure 2 shows the game interface. The **console** (top left) provides the player with useful information during the whole game, guiding her/him during the game. An **indicator box** (bottom left) displays the current year, the current level of infrastructures and industry, and the values of four indicators: number of residents (and its evolution w.r.t. last year), popularity, environment, and damage from coastal flood. The different **action buttons** are available on the right, sorted in three actions categories (dyke, planning and territory); the action symbols are explained in the rules provided to the players (on note cards). Finally, the centre screen proposes **two maps**: the first map records the consequences of the last coastal flood (the light blue parcels are those which were impacted by this flood) to allow the player to build their strategy based on recent events; the second map is the **game board** and supports all the actions on parcels (i.e. dyke and planning actions).

On the game board map (Figure 3), squares represent the buildings (darker squares for higher construction density). Circles represent the population (darker circles for more densely populated parcels). On the Dyke view (a), colour indicates parcel altitude (the darker the higher) and triangles of different colours represent dykes of different types. Finally, the three colours of the Land use map (b) indicate the type of parcel (grey: urban, yellow: agricultural, green: natural). The player can switch form one view to another at any moment by pressing a button (Change view button).

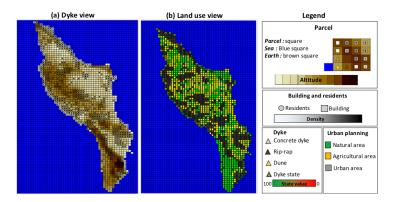


Fig. 3. Game board map

5 Evaluation of SPRITE for teaching

The SPRITE serious game was beta-tested by a small number of heterogeneous participants in order to calibrate the rules, scoring and overall balance of the game, and to improve game design and engagement (e.g. adding elections). We now want to use it with the specific purpose of teaching risk management to students. The paragraphs below describe the design of a pedagogical scenario, our evaluation methodology and our first results.

5.1 Designing the pedagogical scenario and sequence

As exposed in the introduction, SPRITE was developed in a pedagogical perspective and enables to propose specific pedagogical scenarios. Creating a relevant scenario is a major issue and is a central point of the learning success. It must be designed according to the notion to learn. In this paragraph we propose a specific pedagogical scenario called Rim (for Risk management).

Notions to learn The principle of the Rim scenario is to place the student into the position of the Oléron mayor during the 15 last years in order to make him live the same course of events as the real mayor of Oléron. We assume that it allows the student to learn the same lessons that were learnt by the local authorities from the real events, and to guide the player to a balanced management of the territory risk. Students are thus expected to learn various concepts and notions: territory risk, vulnerability of a territory, resilience, risk perception, risk culture, multi-criteria analysis and balanced management.

Pedagogical scenario The Rim scenario is composed of three distinct parts corresponding to three successive periods; each contains 5 turns (5 years) and finishes by an election.

- 1. Period 1 (2004-2008) Prologue: the Rim scenario places the player in 2004, at the beginning of a new mandate. A message informs the player of the importance to grow the population, to ensure the economic development of the island, and to improve their popularity in order to ensure their reelection. During this period, no coastal flood occurs, and no message or warning is given to the player regarding coastal flood risk. The player is encouraged to ensure a good development of the island, therefore increasing (unknowingly) the vulnerability of the island to coastal floods (new buildings near the coast-line, no dyke maintenance, etc.). To ensure the continuity of the game, the player should be re-elected at the end of this first period. If the player was to lose the election, the model falsifies the result and makes him win with 50.01% of votes in the second turn.
- 2. Period 2 (2009-2013) Xynthia: after the first period which was positive for the player, the second period begins by a coastal flood: the simulation of Xynthia. The more the player increased the territorial vulnerability in the first period, the more important the damage will be. A message now informs the player of the importance of the damage, and of the necessity to ensure the safety of the residents. The expected behaviour of the player in response to this consists in building numerous dykes and limiting urban areas in vulnerable parcels, leading to expropriations. The popularity of the player should decrease during this period as a result. A medium coastal flood then occurs again in 2014 in order to test the island protection against coastal floods. Most players should successfully be re-elected (if the protection against the second coastal flood was correct, and if they used part of the budget to satisfy residents) but more tightly (around 50-55% of votes). Again to ensure continuity, in case of a defeat the results are automatically falsified to make the player pass with 50.01% of votes in the second turn.
- 3. Period 3 (2014-2018) Wise: the limited victory of the player in the second period should alert them on the importance of the other issues than safety alone. A message informs the player of the importance of the environment, the economy, and residents satisfaction. The player is encouraged to have a wide (and wise) management of the island. Two coastal floods occur during this period: a small/medium intensity flood in 2016, and a medium/strong intensity flood in 2018, so safety should not be neglected but the other criteria either. The period finishes by a last election which, this time, is not falsified. The player then receives their final score.

Pedagogical sequence The Rim scenario was conceived for teaching risk management to French Master students in civil engineering, but it could also be used for other types of students or in other contexts. About 20 students in the class work in pairs under the guidance of one teacher. The pedagogical sequence is composed of four phases. The first phase is the presentation of the game: the teacher exposes the learning process, and the principle and rules of the game. The second phase consists in playing the game: students play the Rim scenario of SPRITE in pairs (each pair on one computer), and discuss strategy

and choices of actions together. Exchanges between different groups are not forbidden but not encouraged, and limited by the competitive aspect of the game (each group should try to get the best final score), which ensures that different strategies can be explored, thus enriching the post-game discussions. The teacher answers potential questions and encourages students to reflect on their strategy, but without guiding their choices. The duration of each turn is limited to 10 minutes for the first turn (to let the students understand the interface) and 5 minutes for each subsequent turn. The total duration of this second phase is 80 minutes. The **third phase** is a **discussion** organized after the end of the game in order to allow students to share their game experience and their reflexion. These discussion are guided by the teacher ensuring that all the students can equally speak; they have to make emerge question and reflection on the notions to learn. In a **last phase**, the teacher exposes, in classical teaching form, the different notions that were to be learnt and use example from the game experience to illustrate them.

5.2 Experimentation

Experimentation methodology The University of Bordeaux has been offering since 2010 a course on risk management dedicated to engineering students in the Master of Geology and Civil engineering. Our experimentation was conducted with a group of 16 students from this risk management course. To measure the learning impact of SPRITE, the following method was used:

- 1. at the beginning of the course, students first have to fill in a questionnaire about risks to evaluate prior knowledge;
- students then play with SPRITE following the pedagogical sequence above (presentation, playing, discussion);
- 3. one month later students fill in the same questionnaire about risk as they did before to evaluate progress.

The two sets of questionnaires are then made anonymous, mixed, and marked by a teacher who does not participate in SPRITE. In order not to influence his marking, he does not know if the questionnaires were filled in before or after using SPRITE.

Preliminary results The experimentation was only conducted recently and it is too early³ to evaluate the impact on knowledge gained by the students. However, we have also asked the students to answer some questions about the SPRITE serious game itself, right after playing it. They have given marks between 1 and 10 to various indicators about the game (immersion, pleasantness, quality of the interface, appropriateness of the game duration, difficulty), about themselves (previous experience with serious games, understanding of the rules,

³ Questionnaires are still being analysed, final results will be available in time for presentation at the conference.

motivation to perform well in the game, understanding of the notions taught), and about the pedagogical impact (quality of the pedagogical sequence, will to use serious games in learning). Figure 4 illustrates the scores on 5 of these indicators with minimum, median, and maximum mark.

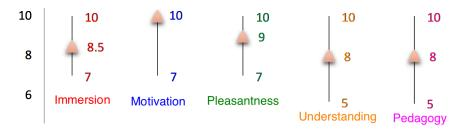


Fig. 4. Evaluation (min, median, max) of 5 indicators (marked from 1 to 10) by students after playing with SPRITE.

These scores, as well as qualitative feedback from the students, show that SPRITE was well received by the students, most of whom would want to use serious games again in their studies. Despite a quite simple interface (which received an average score of 7.5), students reported good immersion in the game (average score 8.6) which was found to be pleasant to play (average score 8.8) and motivating (average score 9.4). Students also report a strong feeling of having understood the notions taught, which still has to be confirmed by the (still ongoing) objective evaluation of their game performance. However, students also acknowledge that the game alone is not sufficient but must be accompanied by a more traditional course and a discussion of the notions learnt. This is in agreement with [Wouters et al., 2009] who insists that knowledge delivered in a more classical way completes the gaming experience, and turns the game into a motivation factor to acquire knowledge.

6 Conclusion

SPRITE, a participatory simulation tool, was designed for risk management teaching and to raise awareness of territory risks. It allows the user to play the role of the mayor and manage the island of Oleron for a number of years, with the mission of finding an appropriate balance between popularity, economy, attractivity, safety and ecology. SPRITE has a double pedagogical mission: informing the player about territorial risks, and forcing them to reflect on appropriate policies for managing this risk. The model is fully implemented in GAMA and the game is already playable. The evaluation of engagement with the game and learning from playing it is still preliminary but encouraging. Short term future work will mainly be dedicated to pursuing this evaluation. Longer term prospects include several improvements of the model and the interface. In particular, we plan to refine the mechanisms involved in the residents' decision-making, by taking into account more factors, including emotions (fear of the next flood, anger at the mayor after a relocation, etc).

References

- [Adam et al., 2016] Adam, C. and Taillandier, F. and Delay, E. and Plattard, O. and Toumi, M. (2016). SPRITE, participatory simulation for raising awareness about coastal flood risk on the oleron island. In *ISCRAM-med*, volume 265 of *LNBIP*. Springer.
- [Amyotte and McCutcheon, 2006] Amyotte, Paul R. and McCutcheon, Douglas J. (2006). Risk management an area of knowledge for all engineers. Technical report, Research Committee of the Canadian Council of Professional Engineers.
- [Bersani, C. and coll., 2010] BERSANI, C. AND COLL. (2010). Tempête Xynthia: retour d'expérience, évaluation et propositions d'action. Technical report, Ministère de l'écologie, du développement durable et de la mer; Conseil général de l'environnement et du développement durable; Insp. gén. des finances; Insp. gén. de l'administration.
- [Brandtzaeg et al., 2006] Brandtzaeg, P. B. and Folstad, A. and Heim, J. (2006). Enjoyment: Lessons from karasek. In *Funology: From Usability to Enjoyment*, volume 3 of *HCI*, pages 55–65. Springer.
- [Crovato, S. et al., 2016] CROVATO, S. ET AL. (2016). Food safety and young consumers: Testing a serious game as a risk communication tool. *Food Control*, 62.
- [Duvat-Magnan, 2010] DUVAT-MAGNAN, V. (2010). Les impacts de la tempête Xynthia sur les plages de l'île d'oléron : les réalités du terrain. Technical report, Institut du Littoral et de l'Environnement.
- [Garris et al., 2002] Garris, R. and Ahlers, R. and Driskell, J. E. (2002). Games, motivation, and learning: A research and practice model. *Simulation and Gaming*, 33(4):441–467.
- [Grignard et al., 2013] GRIGNARD, A. AND TAILLANDIER, P. AND GAUDOU, B. (2013). Gama 1.6: Advancing the art of complex agent-based modeling and simulation. In PRIMA, volume 8291 of LNCS, pages 117–131. Springer.
- [Hale and de Kroes, 1997] HALE, AR AND DE KROES, J. (1997). System in safety 10 years of the chair in safety science at the delft university of technology. Safety Science, 26(1):3–19.
- [Le Cozannet, G. et al., 2015] LE COZANNET, G. ET AL. (2015). Evaluating uncertainties of future marine flooding occurrence as sea-level rises. *Environmental Modelling and Software*, 73:44–56.
- [Madani et al., 2017] MADANI, K. AND PIERCE, T. W. AND MIRCHI, A. (2017). Serious games on environmental management. Sust. Cities and Society, 29:1–11.
- [Michael and Chen, 2006] MICHAEL, D. AND CHEN, S. (2006). Serious games: Games that educate, train, and inform. Thomson Course Technology, Boston, MA.
- [Saleh and Pendley, 2012] Saleh, Joseph H. and Pendley, Cynthia C. (2012). From learning from accidents to teaching about accident causation and prevention: Multidisciplinary education and safety literacy for all engineering students. *Reliability Engineering and System Safety*, 99:105–113.
- [Sauve et al., 2007] Sauve, L. and Renaud, L. and Gauvin, M. (2007). Une analyse des écrits sur les impacts du jeu sur l'apprentissage. Rev. Sc. Éduc., 33(1):89–107.
- [Vinet, F. et al., 2012] VINET, F. ET AL. (2012). Le processus de production du risque "submersion marine" en zone littorale : l'exemple de Xynthia. NOROIS, 222:11–26.
- [Westera, 2017] Wim Westera (2017). How people learn while playing serious games: A computational modelling approach. *Journal of Computational Science*, 18:32–45.
- [Wouters et al., 2009] Wouters, P. and Spek, E.D. and Oostendorp, H.V. (2009). Current practices in serious game research: A review from a learning outcomes perspective. In *Games-Based Learning Advancements for Multi-Sensory Human Computer Interfaces: Techniques and Effective Practices*, pages 232–250. IGI Global.