

The Kech-Makran region in Protohistoric Times

Aurore Didier, Benjamin Mutin

▶ To cite this version:

Aurore Didier, Benjamin Mutin. The Kech-Makran region in Protohistoric Times. Ute Franke; Elisa Cortesi. Lost and Found. Prehistoric Pottery Treasures from Baluchistan, SMB, pp.297-333, 2015, 978-3-00-051309-1. halshs-02978585

HAL Id: halshs-02978585 https://shs.hal.science/halshs-02978585

Submitted on 28 Oct 2020


HAL is a multi-disciplinary open access archive for the deposit and dissemination of scientific research documents, whether they are published or not. The documents may come from teaching and research institutions in France or abroad, or from public or private research centers. L'archive ouverte pluridisciplinaire **HAL**, est destinée au dépôt et à la diffusion de documents scientifiques de niveau recherche, publiés ou non, émanant des établissements d'enseignement et de recherche français ou étrangers, des laboratoires publics ou privés.

The rich cultural heritage of Baluchistan is well-known for its craftsmanship and beauty. The sheer amount of objects on the art market is a sad message about the loss of this legacy. The outstanding collection of several hundred vessels confiscated by the Pakistani customs in the port of Karachi provides a glimpse into this amazing past and underlines the need to protect its treasures from being lost.

The objects were documented and restored in the National Museum of Pakistan in Karachi by a Pakistani-German team, supported by funds from the Cultural Preservation Program of the German Federal Foreign Office.

Lostand Found

Prehistoric Pottery Treasures from Baluchistan



cover Pottery from Baluchistan,

4th and 3rd Millennium BCE

Fotos Elisa Cortesi

Layout Ina Beyer, Hans D. Beyer


print MARKINGS

info@markings.com.pk www.markings.com.pk

Prehistoric Pottery Treasures from Baluchistan Lost and Found –



Lost and Found









Dedicated to

the memory of

Jean-François Jarrige † Roland Besenval †

and the people of Baluchistan

© Museum of Islamic Art Pergamon Museum Am Kupfergraben 5 10117 Berlin

ISBN 978-3-00-051309-1

www.smb.museum

Lost and Found

Prehistoric Pottery Treasures from Baluchistan

edited by Ute Franke and Elisa Cortesi

Content

-	_			•			
1	D	r	V.	ta	-	0	c
П	г.		_	ıa	u	C	2

Sharmila Faruqui Rainer Schmiedchen

	kainer Schmiedchen	
1	Lost and Found – From Baluchistan to the National Museum Pakistan, Karachi Muhammad Shah Bukhari and Ejaz Elahi	1
2	Prehistoric Pottery Treasures from Baluchistan Ute Franke About this Book	
3	Natural Landscape, Population and Economy Ute Franke	11
4	Setting out to Explore: Archaeological Research in Baluchistan Ute Franke	33
5	The Cultural Landscape Through Time Ute Franke	41
6	The Beginning of a Tradition Ute Franke	47
7	Central Baluchistan in the 4 th Millennium BCE Ute Franke	59
	Catalogue (1–291)	81
8	Southeastern Baluchistan until the Mid-3 rd Millennium BCE Ute Franke	149
9	The Nal Horizon Elisa Cortesi	165
	Catalogue (292–629)	185

10	Central Baluchistan from c. 3000 to 2500 BCE: A Patterned Landscape Ute Franke	267
	Catalogue (630–671)	283
11	The Kech-Makran Region in Protohistoric Times Aurore Didier and Benjamin Mutin	297
	Catalogue (672–713)	319
12	Baluchistan and the Indus Civilization Ute Franke and Elisa Cortesi	335
	Catalogue (714–751)	351
13	Beyond Prehistory Ute Franke	363
	Catalogue (752–755)	370
14	Forging the Past: The Examples in the National Museum Pakistan Elisa Cortesi	373
	Catalogue (756–765)	375
	Bibliography	380
	Acknowledgements	389
	Photo and Figure Credits	393
	Imprint	394



The Kech Makran Region in Protohistoric Times

Aurore Didier and Benjamin Mutin

For a long time, the Kech-Makran region in southwestern Pakistan was primarily known from Greek texts as the territory of ancient Gedrosia and the land of the ichtyophagous people ('fisheaters'), a territory that was crossed by Alexander the Great in 325 BCE, when he returned from the Indus Valley. Kech-Makran has long been considered a no man's land on the archaeological map of the Indo-Iranian borderlands, even after Sir A. Stein had conducted a one-month archaeological fieldwork (a large trench at Shahi-Tump and surveys) in 1928 in this region. 1 This fieldwork for the first time brought to light the important cultural heritage of this region, particularly vestiges dating to the protohistoric period. However, despite more intensive research after World War II in Pakistan and its neighbouring regions, Kech-Makran remained little investigated until a new and more comprehensive archaeological program was established by R. Besenval in the late 1980s. This program, the 'French Archaeological Mission in Makran', was a cooperative venture of the French National Centre for Scientific Research (CNRS) and the French Ministry of Foreign Affairs in France and the Department of Archaeology and Museums of Pakistan (DOAM). It was also strongly supported by the local population in Kech-Makran, who showed great interest in preserving the cultural heritage of the region and provided important logistical support. The research program lasted for twenty years, from 1987 to 2007, and filled a significant knowledge gap about ancient cultures

and environment in southwestern Pakistan.² In particular, it has revealed that the Chalcolithic and Bronze-Age cultures of this region were rich in their material culture and dynamic in their interactions also with southeastern Iran. the Indus Valley, and the Oman Peninsula. The objectives of the mission were to establish a chrono-cultural sequence of the region and its archaeological map and to study its protohistoric population in greater detail, particularly in the present districts of Turbat and Gwadar. The first phase of the mission's program consisted of an extensive exploration of these areas and resulted in the discovery of more than 230 archaeological sites.3 The site of Miri Qalat (Figs. 11.1; 2), located 6 km north-west of Turbat on the right bank of the Kech River, was then selected for excavation in the second phase (1990-1996), for the reason that the archaeological materials collected at the surface of this site had shown that it had been occupied for a long period of time. Besenval thought that excavating at this site would provide important data for the establishment of a chrono-cultural sequence of Kech-Makran.4 The results of this excavation confirmed this hypothesis. The site was occupied from the 5th millennium (Period I) to the late 3rd millennium BCE (Period IV). After a gap during the 2nd millennium BCE, the site was re-occupied from the middle of the 1st millennium BCE

¹ Stein 1931.

² Besenval / Sanlaville 1990; Besenval 1992; 1997a; 1997b: 2000: 2005: 2011.

³ Besenval / Sanlaville 1990; Besenval 1992; 1997a; Didier 2013, 43, 63–64.

⁴ Besenval 1992; 1997a, 1997b; 2000.



Fig. 11.1 The site of Miri Qalat in the Kech Valley




Fig. 11.2 Excavations in Trench I at Miri Qalat




Fig. 11.3 The site of Shahi-Tump in the Kech Valley

(Period V) to the 18th/19th centuries CE (Period VIIIc). The site of Shahi-Tump (Figs. 11.3; 4), located 3 km south of Miri Qalat on the left bank of the Kech River, was then excavated (1997–2006) and provided more abundant and more detailed data on the settlements and material culture of the earliest periods identified at Miri Qalat, which date from the end of the 5th millennium to the beginning of the 3rd millennium BCE (Periods I to III).5 Numerous data, documenting the ancient environment and food economy in Kech-Makran, were collected and analysed on the basis of different approaches: archaeo-botanical and archaeozoological analyses⁶, a specific study of the coast which included an analysis of the past exploitation of its resources and ethnographic observations of fishery activities⁷, and a palaeo-geographical



Fig. 11.4 Excavation of grave 159 at Shahi-Tump

- 5 Besenval 2000; 2005; 2011; Besenval et al. 2005.
- 6 Tengberg 1999; Desse et al. 2009.
- 7 Desse / Desse-Berset 2005.




Fig. 11.5 Shahi-Tump, Trench I architecture dating to Period I (end of the 5th mill. BCE ?)

reconstruction of the ancient terrain, land, rivers, and coastline of the region through a geomatic approach.8 Lastly, looting became increasingly frequent in 2003 and 2004, and destroyed most of the numerous protohistoric graveyards located in the Dasht Plain, south of the Kech River. The mission saved many archaeological ceramics in this area.9 This exhibition catalogue, however, with about 40 ceramics most likely from Kech-Makran, reflects the large impact of looting in this region. Archaeological fieldwork of the mission stopped after 2007, as the area became instable then. The abundant archaeological data-archives, drawings, and photographs – collected by the mission are still evaluated. The text below is meant to provide an overview of the ancient occupation in Kech-Makran. It is based on the various contributions (publications, reports, and PhD dissertations) by the members of the French Archaeological Mission in Makran, including Roland Besenval†, Cécile Buquet, Jean Desse, Nathalie Desse-Berset, Aurore Didier, Vincent Marcon, Benjamin Mutin, and Margareta Tengberg.

The 5th Millennium BCE

The earliest traces of human occupation identified in Kech-Makran date to the late 5th millennium BCE and correspond to Period I, which was first observed in the deep level of Excavation III at Miri Qalat. It was then more extensively studied at Shahi-Tump in the course of Excavations I and III.¹⁰ The remains of circular hut-basements, built with perishable material and containing rare flints and animal bones, were excavated at the bottom of the trenches at this site. It is unclear, whether this occupation corresponds to permanent or temporary settlement. The next archaeological level consists of a large and massive quadrangular stone building (Fig. 11.5). The objects collected in these architectural levels include flints, worked stones, and some bone tools along with faunal and botanical remains. No ceramics were found in these levels: this is quite unusual in the context of the 5th millennium BCE in Iran and Pakistan, where ceramics are usually found in large numbers. In Period I the communities in the Kech Valley cultivated cereal crops (wheat and barley) and leguminous plants (lentils, fabaceae), collected fruit (jujube), and domesticated cattle (bos taurus), goats, and sheep. Fish bones were also found, which indicate an exploitation or exchange of resources from the Oman Sea.11

The 4th Millennium BCE

Following Period I in the 5th millennium BCE, the 4th millennium is subdivided into two periods:

⁸ Davtian et al. 2004.

⁹ Didier 2013, 63–64.

¹⁰ Besenval et al. 2005.

¹¹ Desse / Desse-Berset 2005.



Fig. 11.6
Shahi-Tump, Trench la grave dating to
Period II with a seashell bangle and a copper mirror
(first half of the
4th mill. BCE)

Period II and Period IIIa. Period II dates to the first half of the 4th millennium BCE, while Period IIIa comprises the second half and extends into the early 3rd millennium BCE. In contrast to Period I, the material assemblages are more abundant and include a larger variety of objects. Pottery, in particular, appears in Period II, and this new trait, along with the other categories of objects made of clay, bone, stone and copper recovered from Periods II and IIIa, allows the archaeologist to investigate a wider variety of aspects characteristic of the Kech-Makran populations in the 4th millennium BCE than was possible for the previous period. It also provides us with a better understanding of their relationships established with other communities in the Indo-Iranian borderlands by comparing the style of these objects with those observed on the vessels from these communities. 12


Period II

Sequence and Archaeological Remains

Period II was essentially studied in the course of six excavation campaigns: Excavations II, III, and IV at Shahi-Tump and Excavations III, IV, and IX at Miri Qalat. The excavations at Shahi-Tump provided important data as to the chronological sequence of this period. In the first part of the sequence, beginning near the bottom of the site in Excavation III, Period II is characterised by successive architectural levels and a cemetery, which also encompasses the area of Excavation IV, located immediately south of Excavation III. Additional architectural levels were observed in Excavation IV, posterior to the burials. Pottery is not very frequent in these levels. It becomes extremely common only in the later part of Period II in the following and higher layers

¹² Besenval 2011; Didier / Mutin 2013; Mutin 2007; Mutin 2013a

¹³ Besenval 1992; 1997a; 1997b; 2000; 2005; 2011; Besenval et al. 2005; Mutin 2007; Mutin 2013a.



of Excavation IV and those of Excavation II. These layers include more massive architectural structures and a more abundant material assemblage. In Excavation III the earliest architecture assigned to Period II consists of a quadrangular stone complex. While stone is still employed, mud brick also appears in the constructions in the levels located on top of this stone building. Mud brick walls and a chimney built with mud bricks are reported from these levels. About 25 burials were subsequently dug into this architecture. The bodies are usually placed in

Fig. 11.7 Shahi-Tump, Trench I necklace in black steatite from a grave dating to Period II (first half of the 4th mill. BCE)



Fig. 11.8 Shahi-Tump, Trench II, Period II architecture (first half of the 4th millennium BCE)



foetal position and covered with ochre. The graves contain no ceramics but various other types of objects (**Fig. 11.6**) including necklaces made of sea-shell and steatite beads (**Fig. 11.7**), sea-shell bangles, sea-shells filled with ochre, a bone spatula, stone vessels, and copper objects such as an axe, a spear point, and a copper mirror. A deposit of small fish was observed in one grave.¹⁴

Fig. 11.9 Shahi-Tump, Trench II, Period II, pottery bowl

14 Besenval 2000; Buquet 2005.

The more recent phase of Period II, in which pottery is found in greater quantities, is essentially documented at Shahi-Tump by Excavations II and IV as well as at Miri Qalat by Excavations III and IV. A more massive architecture was constructed during this phase (Fig. 11.8). Successive complexes of houses were excavated in Excavation II at Shahi-Tump. Well-preserved floors, fireplaces including hearths connected to mud-brick chimneys, trash areas, and circulation alleys were found inside. The walls were built with stones and mud brick; and the presence of carbonised beams and vegetal imprints in clay shows that they were roofed with layers of clay alternating with vegetal layers. In two instances, a burning led to the partial or total reconstruction in the area of Excavation II. The material assemblage of this later phase of Period II is mostly composed of ceramics. The most common ceramic type is designated as Miri Ware. 15 It is characterised by very fine, painted vessels (Fig. 11.9). The potters of Period II made bowls, goblets, pots, and jars in this style for the consumption of food and liquids as well as for storage. They painted these ceramics mostly with geometric motifs, while animal motifs – the ibex in particular – are less frequently observed. The colour of the painting ranges from brown to black. The decoration on the bowls is painted on the inside and on the other vessel types on the outside. A painted line covers the rim and a few millimetres downwards on both the inner and outer surfaces. Painted decoration is also frequently observed on the bases of the bowls, and a few potter marks have been recorded. The paste of Miri Ware is welllevigated. The manufacturing technique of this pottery could not be determined for every single sherd recorded; technological observations, however, were made on some complete ceramics, showing that these vessels were produced by means of the coiling technique. They were then shaped on a rotative device, probably a tournette, as marks observed on both their inner and outer



Fig. 11.10 Shahi-Tump, Trench II amulet in motherof-pearl dating to Period II

surfaces tend to indicate. This ceramic type is well-fired and mostly of buff, pink, red, or grey colour. The grey vessels are among the oldest examples of grey ceramics known at present from Pakistan and Iran. Their colour results from piling the vessels within the firing structures, a process that is identified through mirror impressions, or transfers of decoration from one vessel to another. The same method was used for the following Period IIIa. These fine vessels were supplemented with a coarse cooking ware and Basket Ware, a type of vessels moulded into baskets.16 The other categories of objects include alabaster and steatite vessels, a stone-macehead, bone awls, a few copper objects, terracotta bangles with or without mat-imprints, sea-shell beads and bangles, and pendants such as a unique small fish-figurine made of mother-of-pearl (Fig. 11.10).

Food Economy

The Period II communities at Miri Qalat and Shahi-Tump cultivated wheat and barley, while date palm was also present. They domesticated mostly cattle and goat, whereas hunting was extremely limited. Lastly, the sea-shell objects and fish bones recovered at Miri Qalat and Shahi-Tump indicate that they exploited or exchanged resources from the Oman Sea and consumed fish, probably dried.¹⁷

¹⁶ Mutin 2006; 2007; 2013a.

¹⁷ Besenval 2011; Desse / Desse-Berset 2005.



Fig. 11.11 Miri Qalat, Trench IX grave dating to Period IIIa (second half of the 4th mill. BCE beginning of the 3rd mill. BCE)

Surveys and Comparisons

Beyond Miri Qalat, Shahi-Tump and the Kech Valley, approximately ten sites dating to Period II were found in Kech-Makran. Sherds of painted ceramics similar to Miri Ware were also found at a few sites in the Bampur Valley in southeastern Iran, while more distant resemblances are observed with ceramics from Kerman.¹⁸

Period IIIa

Sequence and Archaeological Remains

Following Period II, Period IIIa is known mostly through graves excavated in the course of Excavations I, II and IV at Shahi-Tump and

Excavation IX at Miri Qalat¹⁹ (Fig. 11.11), therefore this period is also called Shahi-Tump Cemetery Culture. It was first recognised by Stein at Shahi-Tump. In the 1928s, the scholar excavated an impressive trench at this site and found graves with important quantities of very fine, painted ceramics.²⁰ Stein mistakenly thought that these graves were subsequent to the Kulli Culture dating to the second half of the 3rd millennium BCE. At both sites, Shahi-Tump and Miri Qalat, however, 70 years later Besenval and his team demonstrated that they date to the 4th and early 3rd millennia BCE, that is more than one millennium earlier than Stein's interpretation. As in Period II, the bodies in the graves are usually placed in foetal position; and the usage of ochre was also observed.21 An important difference between Period II and Period IIIa is the very common – but not systematic - presence of ceramics in the burials of the latter period. The material assemblage of these burials is also richer than that of Period II as to the variety of objects recovered (Fig. 11.12). The most common ceramic type is a very fine, painted ware designated as Shahi-Tump Ware.²² This pottery is very similar to Miri Ware in its texture, fabrication and firing marks, and certain forms and painted motifs. It is, however, also characterised by new decorative compositions, forms, and profiles. The forms recorded from the graves include bowls, goblets, pots, jars, and rarer forms such as bowls on stands and twin vessels. The bowls are decorated on their insides, and a frieze is painted on their outer rims (cat. nos. 672-679). The other forms are decorated on the outside, and parallel short lines hanging from the rim are frequently observed on their inner surfaces. The most common motifs are geometric, while animal motifs – antelope (?) and scorpion – are rare. The colours of the painting are mostly blackish to brown and red (Fig. 11.13). The

¹⁸ Mutin 2007; Mutin 2013a; Didier/Mutin 2013; Stein 1937.

¹⁹ Besenval 1997b; 2000; 2005; 2011; Besenval et al. 2005; Mutin 2007; Mutin 2013a.

²⁰ Stein 1931.

²¹ Besenval 2000; Buquet 2005.

²² Mutin 2007; Mutin 2013a; Didier / Mutin 2013.



colours of the vessels are mostly buff, pink, red, and grey. A second ceramic type reported from the burials consists of short and tall conical goblets. They are mostly plain, while a few specimens are painted using one to three shades of ochre (black, red, and white). These ceramics are reminiscent of conical goblets labelled as Aliabad Ware and widely observed in southeastern Iran in Kerman and the Bampur Valley.²³ Some examples of Basket Ware and ceramics with painted decorations similar to styles typical for oriental Baluchistan were found in

these graves. Ceramics evidently play an important part in the burial practices of Period IIIa. The forms found in the graves include vessels used for the consumption and storage of food and liquids, forms that could have been used for banqueting at the funerals or to provide provisions for the dead. The other objects in the burials include stone vessels; copper objects such as a mirror, an impressive copper-lead weight with a sea-shell decoration²⁴ (Fig. 11.14), and compartmented seals (Fig. 11.15); sea-shell bangles similar to those from Period II; and a broader variety of necklaces

Ceramic assemblage of the Shahi-Tump

cemetery culture

(Period IIIa)

ids, ting the ude an hell

²³ Beale / Lamberg-Karlovsky 1986; Caldwell 1967; Mutin 2013a; Mutin 2013b; Prickett 1986.



Fig. 11.13 Traces of manufacture (cat. no. 676, Period Illa)

Fig. 11.14 Shahi-Tump, Trench II weight in lead and copper, decorated with shell inlays (Period IIIa)

Fig. 11.15 Shahi-Tump, Trench II seal in copper (Period IIIa)



and bracelets made of sea-shell, steatite, lapis lazuli, and carnelian beads (**Fig. 11.16**) than in Period II.

In addition to the graves a series of architectural levels were excavated on a narrow strip of land at Excavation IX in Miri Qalat. These levels, located on top of the Period Illa burials, provided sherds of Shahi-Tump Ware as well as monochrome and polychrome, fine ceramics relating to traditions from oriental Baluchistan. These ceramics are observed for instance at Mehrgarh, Anjira, Sohr-Damb, and Amri. Their styles include typical Togau bowls decorated with friezes of hooks on their rims. Fragments of bevelled-rim bowls, a type of pottery characteristic of the Uruk and Proto-Elamite Civilizations in Mesopotamia and Iran, were also found in these levels.²⁵



Surveys and Comparisons

Approximately 20 sites bearing ceramics of Period Illa were found in Kech-Makran, including sites located near the shoreline. The discovery of a few misfired fragments of Shahi-Tump Ware in the Dasht Plain, approximately 30 to 70 km south of the Kech Valley, points to this area as one of the potential production centres for this type of ceramics. This assumption is also supported by the fact that clay is abundant and pottery workshops from the following Period IIIb were observed in this plain. The presence of Shahi-Tump Ware reported across Kech-Makran, sea-shell objects in the tombs of the Kech Valley, and the presence of sites dating to Period IIIa close to the shoreline show that, likewise during Period II, a regional network of relationships including the coast of the Oman Sea existed in Kech-Makran during Period IIIa. Similarly as for Period II, sherds of Shahi-Tump Ware were found in the Bampur Valley, but a later variety of this style, characterised in particular by bowls with painted

²⁵ Besenval 1997a; 1997b; Mutin 2007; 2013a; Didier / Mutin 2013.



Fig. 11.16 Necklace from Shahi-Tump (Period IIIa)

swastika motifs (cat. nos. 672-678), is noted as far as at Tepe Yahya and Shahr-i Sokhta at the time of the Proto-Elamite civilization in Iran, in the late 4th and early 3rd millennia BCE. Sherds of Shahi-Tump Ware were found in the Proto-Elamite complex of Tepe Yahya, Period IVC. This building contained typical tablets, seals, sealings, and ceramics.²⁶ Furthermore, numerous complete ceramics of Shahi-Tump Ware were recovered at Shahr-i Sokhta from burials dating to Period 127, as well as typical Proto-Elamite seals, sealings, and a tablet fragment.²⁸ The styles of the ceramics typical for oriental Baluchistan recorded in Kech-Makran/Period IIIa date from the mid-4th to the early 3rd millennia BCE. Parallels for these ceramics are observed at Mehrgarh (Periods III-VII), Sohr-Damb (Periods I-II), Anjira (Periods III-IV)/Siah-Damb (Period II), Amri (Period IA), and Balakot (Period I).29 In comparison with Period II, the ceramics from Period IIIa in Kech-Makran indicate that new and more distant relationships developed in the course of this period, which is illustrated by the later type of Shahi-Tump Ware identified up to Tepe Yahya and Shahr-i Sokhta as well as ceramics with styles relating to sites in eastern Pakistani Baluchistan found in large quantities in Kech-Makran; these were absent in Period II. Along with the ceramics, the additional types of objects and materials recovered from the tombs in Kech-Makran such as copper artefacts and steatite, carnelian, and lapis lazuli beads imply that, compared to Period II, the communities in this region were part of wider and more differentiated networks of exchange extending from southeastern Iran to northeastern Afghanistan and the Indus Valley.

²⁶ Lamberg-Karlovsky / Tosi 1973; Potts / Lamberg-Karlovsky 2001; Mutin 2013b.

²⁷ Bonora et al. 2000; Sajjadi 2003; Salvatori / Tosi 2005; Piperno / Salvatori 2007.

²⁸ Amiet / Tosi 1978; Tosi 1969.



Fig. 11.17 The Nilag Kaur area in the Dasht Plain

The 3rd Millennium BCE

The subsequent Periods IIIb (2800–2600 BCE) and IIIc (2600–2500 BCE), also referred to as the 'Dasht Plain Culture', saw the continuation of very dynamic interactions between Kech-Makran and its neighbouring regions along with the development of new connections and trade networks with the Oman Peninsula. These periods are also characterised by significant developments in ceramic production, which became more abundant and more highly-specialised then.³⁰

Period IIIb

Sites and Economy

Kech-Makran Period IIIb, the levels of which were inaccessible to excavation at Miri Qalat and almost absent at Shahi-Tump, is mainly known through surveys conducted in the western part of the region and in the coastal area.31 Eighty archaeological sites dating to this period were discovered, which shows a significant increase in the population density during this period compared to Period IIIa. One of the most populated regions was the Dasht Plain, a large sedimentary basin located southwest of the Kech Valley. While it is nowadays quite desert-like and sparsely inhabited (Fig. 11.17), the remains of numerous settlements, graveyards, and potter's workshops associated with huge amounts of ceramic fragments were identified in this plain.32 The Dasht Plain is fertile and suitable for pluvial agriculture. The hills in this area, formed by soft clays and eroded limestone, are sources of clay of very good quality. The ancient habitats are mostly situated on the slopes of these hills, and the potter's workshops, which are literally covered with ceramic waste and remains of kiln walls,

³¹ Besenval / Sanlaville 1990; Besenval 1997a; 2005; 2011; Didier 2013; Didier / Mutin 2013.

³² Didier 2013.



Fig. 11.18
Pottery firing area in the Dasht Plain

are usually located in open areas, not far from the habitats (Fig. 11.18). The ceramics produced in these workshops were distributed over the neighbouring habitats and most likely transported to more distant sites located outside the Dasht Plain. The systematic and large-scale looting of graveyards in the Dasht Plain dating to this period unfortunately gave us almost no chance to collect more data. We could only observe that, as in Period IIIa, Period IIIb graves had very rich funerary deposits including necklaces and metal objects (Fig. 11.19). In addition to the ceramics, fragments of metal objects and carnelian beads were collected on the surface of graveyards and habitats. Similarly, the architecture and economy of this period could not be studied before the program of the mission was interrupted. However, it seems evident that the economy in Period IIIb benefited from increasing interactions with communities settled in the coastal area, particularly in the region located between the modern towns of Pasni and Jiwani. Indeed, Period IIIb ceramics manufactured in the Dasht Plain were found at the coast, particularly in the Pishukan area, which is rich in sites devoted to the exploitation of marine resources (fish, sea-shell).³³

Pottery

Pottery is the major source of information on the people from Period IIIb in Kech-Makran.³⁴ The style of painted ceramics from the Dasht Plain dating to this period is very homogeneous and reported in large numbers across many sites in the region. This fact led to the designation of Period IIIb as 'Dasht Plain Culture' and the style of its painted ceramics as 'Dasht style'.³⁵ The pottery tradition, which shows continuity with the previous periods, is characterised by a high technical quality and diversity, reflected in the

³³ Desse / Desse-Berset 2005.

³⁴ Didier 2013.

³⁵ Didier 2013.



Fig. 11.19 Looted graveyard of Durrah-i Bast in the Dasht Plain

appearance of new vessel forms and decorative techniques³⁶. The most emblematic pottery produced during this period is the Dasht/Emir Ware, a production characterised by painted vessels with a very fine paste. The shapes include bowls with very thin walls (1–2 mm thick; cat. nos. 680-689; Fig. 11.20), small goblets, globular pots (cat. nos. 704-708), and canister pots (cat. nos. 709-711). As in Period IIIa, regularity in wall thickness shows standardisation in ceramic production, although the degree of standardisation seems higher in Period IIIb compared to Period Illa. The paint colour is mostly black to brown, more rarely reddish brown. The bowls are often painted on the upper part of their outer surfaces and sometimes on their insides or on both surfaces. The decorations mainly consist of geometric motifs (mostly triangles and lozenges) arranged in friezes. Decorative patterns with vegetal and animal motifs (trees,

palms, leaves, goats, ibexes, fish, rarely scorpions or bees) are more frequent and diversified than in Period IIIa. It is worth noting that plain vessels are frequently observed among the material collected in the graveyards. The Dasht/Emir assemblage also includes a smaller amount of Incised Grey Ware, a new type of ceramic that appears during this period. The forms and decorations of Incised Grey Ware are very limited and consist mostly of small goblets with architectural motifs or the 'hut' motif. The complete chaîne operatoire of fabrication for the fine painted pottery was not reconstructed, but technological observations show that the coiling technique combined with a shaping and finishing on a rotative device were used to form the vessels. Further experiments should be conducted to determine, whether a potter's wheel was used for shaping certain types of vessels. Overall, the ceramics were also better fired and the colours of their surfaces (light grey to bluish grey, pink, buff, red) are more homogeneous than in Period IIIa. Ceramics collected on the surface of pottery workshops in the Dasht Plain indicate that the bowls were produced in large series; they were piled and fired at around 900–1000 °C in a reducing atmosphere. The firing was better controlled than in Period IIIa, as witnessed by the near absence of mirror impressions of decorations on the ceramics. The Period IIIb ceramic assemblage

on its surface, Comb-Incised Red Ware, and Dasht Polychrome Ware. Dasht Polychrome Ware is so far attested only for funerary contexts and is decorated with friezes or metopes of geometric designs painted in black and filled in red, yellow and white (Fig. 11.22). Naturalist patterns are rarely observed. Archaeometric studies show that the decorations were applied after firing.





Fig. 11.20 Bowl in Dasht/Emir Grey Ware dating to Period IIIb (2800–2600 BCE)

Fig. 11.21
Fragment of a
painted jar dating to
Period IIIb

also includes large bowls, basins, wide-mouthed jars, and short-necked jars with a slightly less fine paste. Their surfaces are often brownish light red and the thickness of their walls is about 5-8 mm. Large bowls and basins are decorated with a great variety of geometric motifs painted on the outer surface (below the rim) and/or on the inside, sometimes combined with applied cordons characteristic of the so-called 'Ridged Ware'. Tripartite or quadripartite patterns including ibex motifs are often depicted on the inner surface (cat. nos. 690-691). Some jars are painted with complex geometric patterns, which show diversified motifs arranged in friezes or metopes (cat. nos. 694-695). Other examples are decorated with realistic or abstract figurative motifs such as goats, ibex, fish, felines, bulls, and birds as well as vegetal ornaments (cat. nos. 692-693; 696–701; Fig. 11.21). The Period IIIb assemblage also comprises Basket Ware and new types of ceramics such as Wet Ware, a pottery type with a treatment executed by finger-impressions

Comparisons and Relationships

Similarly as in Period Illa, the Dasht painted pottery tradition has strong connections with ceramics reported from southeastern Iran.³⁷ Similar vessels were found in the Bampur Valley, particularly at Bampur I–IV.1³⁸, Damin³⁹ and Khurab, in Kerman (Tepe Yahya IVC-B and in the Jiroft area)⁴⁰, and at Shahr-i Sokhta II⁴¹. The wide spread of the Dasht/Emir style (and most likely vessels from the Dasht Plain) in the southern part of the Indo-Iranian borderlands suggests the existence of close interactions between the communities in these regions, and distribution networks that indicate population movement over long distances. A limited number of Dasht/Emir Grey Ware was also found at Mundigak III.5-IV in

³⁷ Didier 2013: Didier / Mutin 2013.

³⁸ De Cardi 1970.

³⁹ Tosi 1970

⁴⁰ Potts / Lamberg-Karlovsky 2001; Madjidzadeh 2003; Madjidzadeh 2008; Mutin 2013b.

⁴¹ Salvatori / Vidale 1997.



Fig. 11.22 Fragment of Dasht Polychrome Ware dating to Period IIIb (2800–2600 BCE)



Fig. 11.23 Miri Qalat, Trench I excavation of a level dating to Period IIIc (2600–2500 BCE)

southern Afghanistan.⁴² However, this style is not represented in oriental Baluchistan (in the Quetta, Zhob/Loralai, and Kachhi-Bolan regions), where the Faiz Mohammad Grey Ware, sharing a similar technology but different in style, was preeminent at that time.⁴³ Although cultural and technological parallels can be observed with the polychrome vessels produced in the Nal region (Sohr Damb/

Nal Period II) or at Shahr-i Sokhta II, the Dasht polychrome pottery seems to have been distributed only in western Kech-Makran. On the other hand, composition analysis carried out on a selection of fine painted ceramics from Kech-Makran and Oman has shown that most of the fine grey and red ceramics related to Periods IIIb, IIIc and IV styles found on the Oman Peninsula were imported from the Kech-Makran region. 44 The increasing demand for luxury ceramic vessels on the Oman Peninsula may have stimulated the pottery production in Kech-Makran during Period IIIb, a production that extended beyond local and regional distribution.

Period IIIc

Material Assemblage at Miri Qalat

The following Period IIIc is mainly documented for the Miri Qalat Excavation I, in levels that immediately precede an occupation relating to the Indus Valley Civilization.⁴⁵ Few architectural structures were excavated; the archaeological remains consist mainly of burnt layers filled with ceramic deposits dated by ¹⁴C to 2600 to 2500 BCE (Fig. 11.23). Pottery is very abundant and shows stylistic continuity with the previous period.46 Few innovations are observed in the savoir-faire, although the fabrication processes were bettercontrolled, the wheel-throwing technique was more widely used for shaping the vessels and the production became more standardised. The colours of the vessels are more visibly distinguished. The majority of the ceramic assemblage is very homogenous in colour, ranging from brownish light red to pinkish buff. The fine Grey Ware, painted or incised, that emerged in Period IIIb, is still frequent, but, compared to this period, the vessels of this type in Period IIIc have thicker walls. The ceramic assemblage also includes new vessel forms such as large dishes (Fig. 11.24), footed bowls,

⁴² Casal 1961; Didier 2013.

⁴³ Wright 1984; Didier 2013.

⁴⁴ Méry 2000; Méry et al. 2012; Méry et al., in press.

⁴⁵ Besenval / Didier 2004; Didier 2013.

⁴⁶ Didier 2013; Didier / Mutin 2013.

carinated bowls or dishes, truncated-conical jars, and canister pots with a low truncated-conical body (cat. no. 712). Ridged Ware, Basket Ware, Wet Ware and Comb-Incised Red Ware from Period IIIb are still attested for Period IIIc, but Dasht Polychrome Ware disappeared during this period. The assemblage is also marked by the development of new decorative techniques such as the streak burnishing treatment executed on the outsides or insides of bowls, dishes and jars. This surface treatment is often combined



Fig. 11.24 Miri Qalat, Trench I pottery dating to Period IIIc



Fig. 11.25 Miri Qalat, Trench I sherds in fine painted Grey Ware dating to Period IIIc

with painted decorations and applied cordons. The painting colour is more homogeneous than in the previous periods (only black or brownish black). A great variety of painted decorations is observed at Miri Qalat. Complex geometric patterns are combined with naturalistic designs including new fish and bird motifs. The goat and ibex motifs became more stylised and mostly represented in movement (jumping or running) such as on fine grey ceramics (Fig. 11.25). The adapted variant of

the swastika motif of Period IIIb was replaced by wavy bands associated with leaf motifs. Among the new painted decorations observed on bowls and dishes during Period IIIc, friezes of 'eye' motifs, a motif that is hardly known in the Indo-Iranian borderlands, are relatively frequent. Other popular patterns are friezes of small slanted spirals, which could represent a very stylised variant of the caprid-horn motifs. The decorative patterns of the Incised Grey Ware are more various and complex than in



Fig. 11.26 The site of Sotka Koh in the Shadi Kaur Valley



Fig. 11.27 Pasni-Dune area

Period IIIb; they include braiding motifs, wavy lines, festoons, hatched triangles, and hut-motifs. Apart from pottery, other categories of materials were found in very low quantities at Miri Qalat. These include alabaster vessels, steatite vessels and seals, sea-shell bangles, terracotta balls, bangles, beads, and animal figurines, bone tools, flint arrowheads and blades, carnelian and lapis lazuli beads, and copper pins and beads.

Comparisons and Relationships

Although for the ceramics found in Kech-Makran Period IIIc parallel forms and decorations are observed at Nindowari Period 147, Sohr-Damb/ Nal Period III⁴⁸, Nausharo Periods IC-ID⁴⁹, Shahr-i Sokhta III-IV⁵⁰ and Mundigak IV.2-3⁵¹, the best connection for these ceramics is the Bampur Valley, where the craft tradition seems to follow the same evolution, particularly at Bampur Periods IV.2-VI.52 Although stylistic variants occur in the painted decorations, reflecting distinct tastes and local adaptations, several categories of pottery such as Painted Grey Ware, Ridged Ware, Incised Grey Ware and Streak-Burnished Ware indeed developed in the same way in both areas. Exports of fine painted or incised vessels from Kech-Makran to the Bampur Valley and the Oman Peninsula are evidenced by petrographic and geochemical analysis.53

Period IV and the Indus Civilization

The transition between Period IIIc and Period IV in Kech-Makran, around 2500 BCE, coincides with a period of important change in the cultural landscape of Baluchistan. A large number of sites are abandoned (particularly in the northern and central regions) and new cultural horizons such as

the Kulli Culture (around 2600 BCE) and the Indus Civilization (around 2500 BCE) appear. Survey data shows that the eastern plains and valleys of Kech-Makran (eastern Kech, Kil, Kolwa Valleys) are integrated into the Kulli Culture during the second half of the 3rd millennium BCE, while the local Dasht tradition (or Period IV local pottery) continues to be preeminent in the Dasht Plain and in the coastal area and is observed in southeastern Iran.54 However, the number of sites dating to Period IV has significantly decreased compared to the previous periods and rare settlements and graveyards were recovered. Several types of vessels show continuation between Period IIIc and Period IV, such as bowls, globular pots, canister pots and miniature vessels of fine Painted Grey Ware; large bowls, jars, and pots of Ridged Ware; various vessels of painted red or brownish light Red Ware; and a low proportion of Incised Grey Ware, Comb-Incised Red Ware, Wet Ware and Basket Ware. 55 Overall, the painted decorations are less diverse and designed with less care than in the previous period, but the pastes of the ceramics are still fine, the wheel-throwing technique is most commonly used, and the firing is well-controlled. The assemblage includes new ceramic forms such as carinated footed-bowls. canister pots with a truncated-conical body, more marked than in Period IIIc (cat. no. 713), and tall conical goblets. For the first time; in this period red slip is used for the decoration of some vessels of the local assemblage. Other ceramic styles that have parallels at Nindowari Period III and Mehi (Kulli B style) as well as with Bampur Period VI were found in a graveyard at the site of Shahin Jump (Dasht Plain) dating to the end of the 3rd millennium BCE. The discovery of fine Painted Grey Ware and Incised Grey Ware characteristic of the Kech-Makran tradition on the Oman Peninsula, from funerary contexts dating to the second half of the 3rd millennium BCE, shows that pottery exchanges

⁴⁷ Jarrige et al. 2011.

⁴⁸ Franke-Vogt 2005.

⁴⁹ Quivron 1994.

⁵⁰ Biscione 1979; Tosi 1983.

⁵¹ Casal 1961.

⁵² De Cardi 1970; Didier 2013.

⁵³ Méry et al. 2012; Méry et al., in press.

⁵⁴ Didier 2007; Didier 2013; Didier / Mutin 2013.

⁵⁵ Didier 2007; Didier 2013; Didier / Mutin 2013.



Fig. 11.28 Miri Qalat, Trench I Indus pottery dating to Period IV (2500–2300 BCE)

Fig. 11.29 Miri Qalat, Trench I Ivory comb dating to Period IV

Fig. 11.30 Miri Qalat, Trench I pottery of 'local style' dating to Period IV



with this region continued during this period.⁵⁶ However, the locations of the production centres dating to Period IV are not identified.

It is important to recall that at that time two Indus outposts were established in the coastal area of Kech-Makran, a region which offers an important economic potential for the exploitation of marine resources: Sotka-Koh, located 15 km



north of Pasni (**Fig. 11.26**), and Sutkagen-Dor (50 km from the coast, near the Iranian border). These sites are currently known as the westernmost sites of the Indus Civilization and were most likely settled for trade activities.⁵⁷ It is probable that most of the Indus ceramics that cover their surfaces were produced locally, since firing structures were located nearby these sites. In the coastal dune area of Pasni (**Fig. 11.27**), the presence of local Dasht ceramics mixed with Indus material, fish and shell remains shows that a trade existed between local fishermen and the people settled at these Indus sites.

57 Dales / Lipo 1992; Besenval 1997a; Davtian et al. 2005; Desse / Desse-Berset 2005; Didier 2013.

A third Indus occupation was discovered in 1987 by Besenval at Miri Qalat during Excavation 1.58 Excavation I provided four meters of deposits assigned to the Indus Civilization. It is difficult to assess change and continuity in Period IV architecture at Miri Qalat in comparison with the previous periods, since no architectural remains dating to Periods IIIb and IIIc are known. On the other hand, this occupation contains house units, silos, cells, storage jars, storage rooms, cooking areas, and water installations (drains, sewage disposals, bath rooms) very similar to those of other Indus sites excavated in the Greater Indus Valley. The majority of ceramics found at Miri Qalat/Period IV is typical of the Indus Civilization ceramic assemblage, including red-slipped painted jars (Fig. 11.28), blackslipped jars, dishes on stands, perforated vessels, and cooking pots. According to stylistic studies, these ceramics more specifically relate to the first period of the Indus Civilization (2500-2300 BCE) as defined for Nausharo/Period II, Amri/Period IIIa and Harappa/Period 3A.59 Archaeometric studies carried out on a limited selection of Indus ceramics show that they were most likely locally produced. The Period IV levels at Miri Qalat also provided other kinds of artefacts related to the Indus culture, such as terracotta objects (fragments of carts, animal figurines, bangles, spoons, and pawns), steatite seals, stone beads, ivory combs (Fig. 11.29), cubic stone weights, metal objects, shell bangles and wastes of shell working. It is worth noting that the number of fish remains significantly increased in Period IV.

The originality of Miri Qalat is undoubtedly the presence of ceramics that are characteristic of the local pottery tradition within this Indus occupation (Fig. 11.30).⁶⁰ Most of the ceramic types known from Period IIIc (fine Painted Red and Grey Ware, Ridged Ware, Incised Grey Ware, and Basket Ware) are observed in the ceramic assemblage

of Period IV, but the pottery also witnesses a decrease in the quality of manufacturing and decorative treatment and in the variety of the stylistic repertoire. A higher proportion of plain Ridged Ware is attested, while the motifs painted on large vessels are more simplified. Kech-Makran thus shows an original evolution in the second half of the 3rd millennium BCE with the integration (but not full acculturation) of the Indus Civilization in a territory marked by a strong local tradition, along with the development of the Kulli Culture in the northern and eastern areas, both creating new socio-economic interactions.

The End of a Ceramic Tradition: The 2nd Millennium BCE

The ceramic tradition that emerged in the 4th millennium BCE in Kech-Makran and then became preeminent in the Indo-Iranian borderlands at the end of the 4th millennium and during the 3rd millennium continued to exist during the times of the Indus Civilization, but this period already witnessed its decline. Like in many other areas of Pakistan and Iran, many regions and sites of Baluchistan were abandoned after the Indus Civilization, from about 1900 BCE onwards and during most of the 2nd millennium BCE. This hiatus was observed during Excavation I at Miri Qalat and in the survey assemblages which do not report vestiges dating to this period.61 The only exception in Kech-Makran are sites dedicated to fishing in the Pishukan area, sites that are covered with large amounts of faunal remains.62 These sites date to the last third of the 2nd millennium BCE and their pottery is a coarse handmade product with no relation to the ceramic tradition that emerged almost three millennia before.

⁵⁸ Besenval 1992; 1997a; 1997b, 2005; 2011; Didier 2013; Didier / Mutin 2013.

⁵⁹ Quivron 2000.

⁶⁰ Besenval 1997a; Didier 2013; Didier / Mutin 2013.

⁶¹ Besenval 1997a.

⁶² Desse / Desse-Berset 2005.



The Kech Makran Region in Protohistoric Times. Catalogue

General Remarks on Cat. Nos. 672–678

Based on stratigraphic and typological analyses as well as stylistic comparisons with ceramics from Iran, it appears that two phases of Period IIIa can be distinguished, one early and one late. The main type of funerary pottery, produced during the second phase of Period IIIa (end of the 4th millennium / early 3rd millennium BCE), is Late Shahi-Tump Ware. It is a very finetempered, painted ceramic. It is essentially characterised by hemispherical bowls, decorated with a swastika motif painted on the inner surface. A frieze of geometric motifs such as loops, hatched triangles, and diagonal lines is painted along the rim on the periphery of the swastika motif (Mutin 2013a, 264-267). Cat. nos. 672-678 have swastikas with four branches. However, the ceramic assemblages collected by Sir A. Stein at Shahi-Tump (Stein 1931, 100 Pls. XV-XVI), by the French Archaeological Mission at Miri Qalat Trench IX (Levels VI-II), and on the surface of additional sites in Kech-Makran also include vessels decorated with swastikas with three to six branches (Mutin 2007, 2013a). Detailed analysis carried out by B. Mutin (2007) shows that the fabrication of Late Shahi-Tump Ware combined coiling technique for the forming of the vessels and a careful finishing using rotative devices. This method is the same as that observed on Early Shahi-Tump Ware in Early Period IIIa and on Miri Ware in Period II. The colours of the vessels vary from grey to brown-light grey or red on the same surface, which shows that the temperature in the firing structures was not perfectly controlled. Ceramic wastes dating to Period IIIa were collected in the Dasht Plain. These indicate that production centres were present in this plain at that time. Bowls with painted swastikas are also attested in the Parom Basin, located north of the Kech Valley (Stein 1931, Pl. III), and in southeastern Iran in assemblages collected in the Bampur Valley (sites of Katukan, Kanuch, Khurab), at Tepe Yahya Period IVC (Phases IVB6-IVC2), and at Shahr-i Sokhta I (for a detailed comparative study, see Mutin 2013a, 264–267). These strong parallels show that Kech-Makran was part of a vast interaction system during this period. Later variations of the swastika motif design are observed in Kech-Makran Period IIIb (c. 2800-2600 BCE); it is made with curved lines instead of curved bands such as on cat. nos. 690-691 or using palm motifs such as on cat. nos. 680-681 (Mutin 2013a, 266; see Didier 2013, 103 Figs. 64; 68).

Cat. No. 672 Globular bowl Southwestern Baluchistan (?) c. 3000 BCE (Kech-Makran Late IIIa) Earthenware, grey; h-w/m Size (cm): d. (rim) 20.1; d. (base) 6.7;

h. 8.3



Medium-sized bowl with outward-turned rim and flat base. A thick horizontal band and double-contoured, hanging interlaced loops decorate the outer upper surface. The inner surface shows a frieze with broad bands and 15 double-contoured standing loops. Visible in the centre is a *swastika*-like motif composed of four hatched arms. Similar examples were found on Dasht Plain sites dated to the Late Period IIIa.

See: Mutin 2007, Figs. II, 276; II, 279 Doc. No. 0444–112

Cat. No. 673

Conical bowl Southwestern Baluchistan (?) c. 3000 BCE (Kech-Makran Late IIIa) Earthenware, red; h-w/m Size (cm): d. (rim) 18.3; d. (base) 6.7; h. 8.8







673 674



673. techn. detail

> Medium-sized bowl with outward-turned rim and flat base. A horizontal band is painted on/over the rim. On the inner upper surface, the decoration shows a frieze with opposing diagonal lines (four to six) and a swastika-like motif composed of four hatched arms. The outer surface presents the same upper pattern due to mirror impressions as a result of firing in a stacked position. Quite similar decoration occurs on Kech-Makran ceramics dated to the Late Period IIIa.

See: Mutin 2007, Fig. II,284 Doc. No. 0445-107

Cat. No. 674 S-shaped bowl Southwestern Baluchistan (?) c. 3000 BCE (Kech-Makran Late IIIa) Earthenware, red; h-w/m Size (cm): d. (rim) 21.6; d. (base) 7.4;

Medium-sized shallow bowl with slightly outward-turned rim and flat base. A frieze of irregular wavy lines is painted below the rim on the outer surface. The decoration on the inner surface consists of a frieze of six cross-hatched hanging triangles and a swastika-like motif composed of four hatched arms in the centre.

Similar examples were found at Shahi-Tump, Late Period IIIa, and on contemporary Dasht Plain sites.

See: Mutin 2013a, Figs. 14; 15; Stein 1931, Pl. XV

Doc. No. 0440-104

Cat. No. 675

Globular bowl Southwestern Baluchistan (?) c. 3000 BCE (Kech-Makran Late IIIa) Earthenware, grey; h-w/m Size (cm): d. (rim) 20.9; d. (base) 7.9;

Medium-sized bowl with slightly everted rim and flat base. The outer surface shows a frieze with two standing loops in the upper part. The decoration on the inner surface shows two friezes with hatched hanging triangles and a swastika-like motif composed of four hatched arms in the centre.

Similar examples were also found at Shahi-Tump, Late Period IIIa, and on contemporary Dasht Plain sites.

See: Mutin 2013a, Figs. 14; 15; Stein 1931, Pl. XV

Doc. No. 0442-110









676 678

Cat. No. 676

Globular bowl Southwestern Baluchistan (?) c. 3000 BCE (Kech-Makran Late IIIa) Earthenware, reddish grey; h-w/m Size (cm): d. (rim) 18.9; d. (base) 6.2; h. 7.9 Medium-sized bowl with upright rim and shallow disc base. The decoration on the outer surface comprises a large wavy band framed by two horizontal bands. The inner surface shows five sets of double loops, wide and very irregular, a swastika-like motif composed of four hatched arms in the centre and sets of plant motifs in arrowhead style. Similar examples are also known from Kech-Makran Late IIIa sites.

See: Mutin 2013a, Figs. 14; 15 Doc. No. 0441-111

Cat. No. 677

Conical bowl Southwestern Baluchistan (?) c. 3000 BCE (Kech-Makran Late IIIa) Earthenware, grey; h-w/m Size (cm): d. (rim) 18.5; d. (base) 7.4; h. 9.5





Medium-sized bowl with everted rim and slightly concave base. Visible on the outer surface is a frieze with a wavy band and traces of a decorative pattern transferred from another bowl during firing. The decoration of the inner surface comprises an upper frieze with ten stylised arrowheads pointing right, connected to standing plant motifs (palms). Painted below, in the centre, is a swastika-like motif composed of four hatched arms. A similar decoration is known from Late IIIa bowls from Kech-Makran sites.

See: Mutin 2013a, Figs. 14; 15 Doc. No. 1250-545

Cat. No. 678

Conical bowl Southwestern Baluchistan (?) c. 3000 BCE (Kech-Makran Late IIIa) Earthenware, grey; h-w/m Size (cm): d. (rim) 17.3; d. (base) 5.9; h. 9.1 Medium-sized deep bowl with everted rim and a sharply cut base. Visible on the outer surface is an impression of a frieze with irregularly shaped loops transferred during firing. The decoration on the inner surface consists of a frieze with hatched loops and



678

a swastika-like motif formed by two lines in the centre. Ouite similar decorations occur on Kech-Makran Late IIIa/Early IIIb ceramics.

See: Didier 2013, Figs. 80; 83 Doc. No. 0754-160

Cat. No. 679 Globular bowl



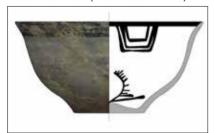


Southwestern Baluchistan (?) c. 3000 BCE (Kech-Makran Late IIIa) Earthenware, grey; h-w/m

Size (cm): d. (rim) 18.9; d. (base) 7.3; h. 9 Medium-sized deep bowl with everted rim and flat base. A horizontal band is painted on the inner/outer rim. The inner quadripartite decoration is composed of a cross of four arms with triple loops facing left. Similar decorations occur on Kech-Makran Late IIIa bowls.

See: Mutin 2007, Fig. II,283 Doc. No. 0443–108

Cat. No. 680 S-shaped bowl Southwestern Baluchistan (?) 2800–2600 BCE (fine Dasht/Emir IIIb)



Earthenware, grey; w/m
Size (cm): d. (rim) 14.5; d. (base) 5.9; h. 9.1
Small shallow bowl with slightly S-shaped profile, outward-turned rim and flat base.
Three horizontal bands decorate the upper outer surface. Painted on the inner surface below the rim are eight hanging, double contoured squares. The centre of the base is decorated with a whirl with three palm branches. Similar examples were collected on Dasht IIIb sites.

See: Didier 2013, Figs. 64–66; 69 Doc. No. 0609–754

Cat. No. 681 Conical bowl Southwestern Baluchistan (?) 2800—2600 BCE (fine Dasht/Emir IIIb) Earthenware, grey; w/m

Size (cm): d. (rim) 17.9; d. (base) 5.8; h. 7.6





Medium-sized bowl with everted rim and concave base. The inner decoration consists of seven vertically hatched, elongated hanging loops. Below, three vertical sets of short horizontal lines alternate with horizontal plant motifs (palms).

Similar examples were collected in the looted graveyards of the Dasht Plain sites dated to Period IIIb.

See: Didier 2013, Figs. 66; 70 Doc. No. 0000–785



Conical bowl Southwestern Baluchistan (?) 2800–2600 BCE (fine Dasht/Emir IIIb) Earthenware, grey; w/m Size (cm): d. (rim) 16.1; d. (base) 4.3; h. 8

Medium-sized bowl with slightly outwardturned rim and very concave base. Three





horizontal bands were painted in the upper part of the outer surface. The quadripartite decoration on the inner surface consists of four palm trees with open stems and branches with short vertical leaves pointing down.

Similar decorations were identified on medium-sized and large bowls collected on Dasht IIIb sites.

See: Didier 2013, Figs. 69; 76 Doc. No. 0604–582





Additional Description for Cat. Nos. 683-685

The fine painted ware from Kech-Makran Period IIIb (c. 2800-2600 BCE), produced at a large scale in potter's workshops found in the Dasht Plain, shows strong elements of continuity with Period IIIa, particularly in the texture of the ceramic paste, the fabrication (combining coil building technique with finishing by rotative devices) and the wide use of some geometric decorations (Didier 2013, 215). However, we can also observe significant change in the stylistic repertoire used by the local potters, which now includes a high proportion of vegetal patterns (Didier 2013, 103).

Palm motifs or 'palm trees' represented with ascending branches and short vertical lines hanging as leaves are the most frequently depicted, particularly on small bowls in fine grey ware related to the Dasht/Emir stylistic tradition. Several dozens of bowls similar to cat. nos. 683-685 were collected by the French Archaeological Mission in non-looted and looted graveyards of the Dasht Plain, where a part of the exhibited collections most likely came from.

A large amount of overfired sherds and ceramic wastes decorated with the same motifs were also collected on the surface of potter's workshops, particularly in the Panodi area. They demonstrate that such bowls, produced in series by the Dasht potters, were stacked during firing in reducing atmosphere, obviously processed in open areas outside the habitat.

As for the previous period, the best comparative examples come from southeastern Iranian sites such as Bampur Periods I–IV (de Cardi 1970) and Khurab (Lamberg-Karlovsky / Schmandt-Besserat 1977) in the Bampur Valley.

Cat. No. 683 Conical bowl Southwestern Baluchistan (?) 2800-2600 BCE (fine Dasht/Emir IIIb) Earthenware, grey; w/m





Size (cm): d. (rim) 12.2; d. (base) 4.5; h. 7.6 Small carinated bowl with slightly everted rim and concave ring base. The outer decoration shows five metopes with trees

with two branches and short vertical lines hanging as leaves, divided by 15 sets of vertical lines. A horizontal band is painted on the rim on both surfaces.

Similar examples were found on Dasht IIIb

See: Didier 2013, Figs. 65; 68 Doc. No. 0610-753

Cat. No. 684 Conical bowl Southwestern Baluchistan (?) 2800-2600 BCE (fine Dasht/Emir IIIb) Earthenware, grey; w/m; buff slip Size (cm): d. (rim) 12.5; d. (base) 4.4; h. 8



Small bowl with everted rim and small ring base. A horizontal band is painted on/over the rim. The outer decoration consists of six slightly irregularly painted metopes with trees with two branches and short vertical leaves pointing down. Dividers are formed by sets of ten vertical lines

Similar examples were also found on Dasht IIIb sites.

See: Didier 2013, Figs. 65; 68 Doc. No. 0618-633









685 686



685, detail

Cat. No. 685

Conical bowl Southwestern Baluchistan (?) 2800-2600 BCE (fine Dasht/Emir IIIb) Earthenware, grey; w/m Size (cm): d. (rim) 11.7; d. (base) 4.7; h. 6.9

Small bowl with everted rim and flat disc base. The outer decoration consists of six slightly irregularly painted metopes with trees with two branches and short vertical leaves pointing down, divided by sets of vertical lines. Similar examples were found on Dasht IIIb sites.

See: Didier 2013, Figs. 65; 68 Doc. No. 0622-595

Cat. No. 686

Conical bowl Southwestern Baluchistan (?) 2800-2600 BCE (fine Dasht/Emir IIIb) Earthenware, grey; h-w/m Size (cm): d. (rim) 6; d. (base) 2.3; h. 4.5 Miniature bowl with everted rim and slightly convex base. The outer upper surface shows two horizontal bands. The decoration on the inner upper surface comprises four sets of five to six vertical lines, hanging from a band painted on the rim. Similar examples were found in the looted graveyards of the Dasht Plain dated to Period IIIb.

See: Didier 2013, Figs. 61; 64; 67 Doc. No. 0933-335

Cat. No. 687 Conical bowl



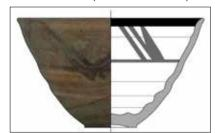


Southwestern Baluchistan (?) 2800-2600 BCE (fine Dasht/Emir IIIb) Earthenware, grey; w/m

Size (cm): d. (rim) 12.9; d. (base) 4.2; h. 9 Small bowl with everted rim and flat base. The decoration on the upper outer surface consists of twelve sets of diagonal lines laid down in a zig-zag pattern. A horizontal band is painted on both sides of the rim. Similar examples were collected in the looted graveyards of the Dasht Plain dated to Period IIIb.

See: Didier 2013, Fig. 67 Doc. No. 0000-787

Cat. No. 688 Conical bowl Southwestern Baluchistan (?) 2800-2600 BCE (fine Dasht/Emir IIIb)





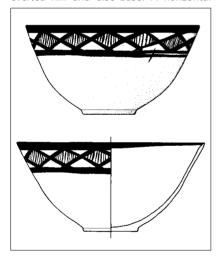
Earthenware, brownish light red; w/m; thin creamy slip

Size (cm): d. (rim) 13; d. (base) 3.4; h. 7.5 Small bowl with outward-turned rim and flat, slightly concave base. A frieze of two diagonal zig-zag lines is painted in the upper part of the outer body. Imprints of transferred decoration with triple diagonal lines are visible on the inner surface. Similar examples were excavated at Miri Qalat in Early Period IIIb levels.

See: Didier 2013, Fig. 184 Doc. No. 0000-202

Cat. No. 689 S-shaped bowl Southwestern Baluchistan (?) 2800-2600 BCE (fine Dasht/Emir IIIb) Earthenware, grey; w/m

Size (cm): d. (rim) 14; d. (base) 4.2; h. 7.2 Small shallow bowl, slightly S-shaped, with everted rim and disc base. A horizontal



band covers the inner/outer surface of the rim. A frieze of vertical, hatched, linked lozenges is painted on the upper part of the external body. Many similar examples were collected in the looted graveyards of the Dasht Plain dated to Period IIIb.

See: Didier 2013, Fig. 67 Doc. No. 0000-094

Cat. No. 690 S-shaped bowl Southwestern Baluchistan (?) 2800-2600 BCE (Kech-Makran IIIb) Earthenware, brownish light red; h-w/m Size (cm): d. (rim) 38.9; d. (base) 13.7;

h. 18.7 Large bowl with slightly channelled rim and concave base. Painted above and





below the external/internal rim are three horizontal bands. The tripartite composition on the inner surface depicts three standing ibexes with hatched bodies divided by horn-shaped arms. Similar examples were collected on Dasht IIIb sites.

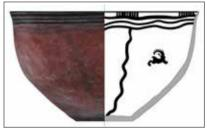
See: Didier 2013, Figs. 81; 83; 84 Doc. No. 0486-542

Cat. No. 691

S-shaped bowl Southwestern Baluchistan (?) 2800-2600 BCE? (Kech-Makran IIIb?) Earthenware, brownish light red; h-w/m Size (cm): d. (rim) 36; d. (base) 10.7; h. 20.6

Large and deep bowl with slightly outwardturned rim and concave base. A horizontal













band runs on/over the rim. The outer surface below the rim is decorated with four horizontal bands, and the inner surface comprises four sets of eight to nine short vertical lines framed by the band on/ over the rim and three horizontal wavy lines. Painted below are three radial wavy lines with a jumping ibex in the centre. Such a representation of ibex is unusual on Kech-Makran vessels and brings up questions as to the provenance.

See: Didier 2013, Figs. 81; 83; 84 Doc. No. 0437-113

Cat. No. 692

Globular jar Southwestern Baluchistan (?) 2800-2600 BCE (Kech-Makran IIIb) Earthenware, brownish light red; h-w/m Size (cm): d. (rim) 20.9; d. (base) 14.6; h. 36.2

Large, wide-mouthed jar with outwardturned rim and flat disc base.

Below the rim, a frieze of vertical hatched lozenges is framed by horizontal bands. The main decoration on the body is a frieze of seven palm trees with branches pointing up, divided by rectangular cross-hatched motifs. Only one small branch occurs as filling pattern. The frieze is bordered by applied and painted ridges. Shape and decoration can be related to Dasht IIIb ceramics.

See: Didier 2013, 122-132 Doc. No. 0524-118


Cat. No. 693

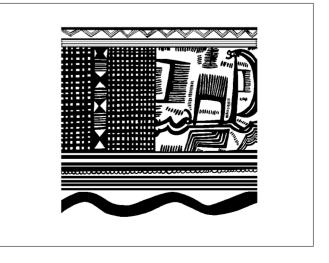
Globular jar Southwestern Baluchistan (?) 2800-2600 BCE (Kech-Makran IIIb) Earthenware, brownish light red; h-w/m; thin buff slip






Cat. No. 693, detail





693, assembly and detail





Size (cm): d. (rim) 17.6; d. (base) 10.6; h. 25.9

Large, wide-mouthed jar with slightly inward-turned rim and concave base and four applied painted ridges below. The main decoration consists of six fields divided by two cross-hatched rectangles framing a vertical divider composed of four metopes with hourglass motifs.

The figurative fields show an abstract jumping ibex surrounded by comb, plant and tree motifs, sets of strokes and wavy lines.

Similar examples were found in Period IIIb graveyards of the Dasht Plain.

See: Didier 2013, Figs. 88; 95 Doc. No. 0528-119

Cat. No. 694 Necked jar Southwestern Baluchistan (?) 2800-2600 BCE (Kech-Makran IIIb)







Earthenware, brownish light red; h-w/m Size (cm): d. (rim) 22.2; d. (base) 16.4;

Large pear-shaped jar with everted rim and flat base. The external decoration consists of a frieze of three wavy bands and one with hatched lozenges. The large frieze below shows four large rectangular metopes with square frames filled with concentric circles, multiply contoured loops and dots. As dividers serve four vertical cross-hatched bands and superimposed hourglass motifs.

Similar decorations occur on Dasht IIIb ceramics.

See: Didier 2013, Figs. 84; 88

Doc. No. 0488-571

Cat. No. 695

Necked jar Southwestern Baluchistan (?) c. 3000 BCE? (Kech-Makran Late IIIa?) Earthenware, brownish light red; h-w/m; thin buff slip

Size (cm): d. (rim) 8.3; d. (base) 11.3; h. 21.6 Carinated globular jar with outwardturned rim and concave base. The outer surface displays a frieze of five stylised




plant patterns (palm). Below are nine very irregularly shaped rectangular metopes with two rows of horizontal opposing triangles, diagonally hatched and very irregular. No similar example was excavated in Miri Qalat or Shahi-Tump. The geometric decoration could be related to Makran Late Period IIIa or to Shahr-i Sokhta I.

Doc. No. 0497-532

Cat. No. 696

Necked jar Southwestern Baluchistan (?) 2800-2600 BCE? (Painted Ware) Earthenware, brownish light red; h-w/m; thin buff slip Size (cm): d. (rim) 10.4; d. (base) 10.6; h. 20.9





Globular jar with outward-turned rim and slightly concave, restricted base. The painted frieze, framed by horizontal bands, is sectioned into guarters filled with a large elliptical circle showing an ibex with hatched body. The decoration could be related to Early Dasht IIIb ceramics, but is unusual in style.

See: Didier 2013, Fig. 85 Doc. No. 0498-115

Cat. No. 697

Necked jar Southwestern Baluchistan (?) 2800-2600 BCE? (Painted Ware) Earthenware, brownish light red; h-w/m; thin buff slip

Size (cm): d. (rim) 10.1; d. (base) 7.5; h. 18.5 Biconical jar with outward-turned rim and concave base. The decoration painted on the shoulder consists of a frieze framed by horizontal bands and filled with four stylised



ibexes with hatched bodies in elliptical metopes. Dividers are opposing hatched spiky leaves. The decoration is typical for Early Dasht IIIb sites, but not the shape.

See: Didier 2013, Fig. 85 Doc. No. 1230-552

Cat. No. 698

Necked jar Southwestern Baluchistan (?) 2800-2600 BCE? (Painted Ware) Earthenware, brownish light red; h-w/m



Size (cm): d. (rim) 11.1; d. (base) 11; h. 22.4 Globular jar with outward-turned rim and flat base. Visible on the shoulder is an ellipsoid frieze with three metopes showing stylised ibexes with elongated hatched bodies and long curved horns. Dividers are formed by two opposing curves with triangular hatched leaves bordered by horizontal bands. The decoration is typical for Early Dasht IIIb sites, but not the shape.

See: Didier 2013, Fig. 85 Doc. No. 0469-162









Cat. No. 699

Necked jar Southwestern Baluchistan (?) 2800-2600 BCE? (Painted Ware) Earthenware, brownish light red; h-w/m Size (cm): d. (rim) 9.1; d. (base) 9.6; h. 20.5

Globular jar with outward-turned rim and concave base. The frieze on the shoulder bordered by horizontal bands displays two ibexes in rounded frames.

A similar decoration is found on Early Dasht IIIb ceramics.

See: Didier 2013, Fig. 85 Doc. No. 0499-586

Cat. No. 700

Necked jar Southwestern Baluchistan (?) 3000-2700 BCE? (Painted Ware)





Earthenware, brownish light red; h-w/m Size (cm): d. (rim) 9.4; d. (base) 13; h. 25.7

Carinated globular jar with outwardturned rim and flat base. The upper decoration shows a frieze of stylised plant patterns (palm). Below: four separated and double contoured squares divided into quarters are filled with variously hatched semicircles. Three metopes are separated by jumping ibexes with checked body and long stylised horns.

The shape and the decoration could be related to ceramics from Kech-Makran, Late IIIa/Early IIIb.

See: Didier 2013, Figs. 89; 181; 182 Doc. No. 0000-130

Cat. No. 701

Necked jar Southwestern Baluchistan (?) 3000-2700 BCE?, Painted Ware) Earthenware, brownish light red; h-w/m Size (cm): d. (rim) 9.2; d. (base) 10.4; h. 21.4

Carinated globular jar with outward-turned rim and slightly concave base. The shoulder is decorated with a frieze of stylised plant motifs (palm). The main frieze below shows two metopes enclosing two standing ibexes and a single ibex. Dividers are sets of vertical bands and vertical stylised fish, variously hatched. Shape and decoration could be related to ceramics from Kech-Makran, Late IIIa/Early IIIb.

See: Didier 2013, Figs. 88; 95 Doc. No. 0000-132



701

Cat. No. 702

Globular pot Southwestern Baluchistan (?) 2800-2600 BCE (fine Dasht/Emir IIIb) Earthenware, brownish light red; w/m; thin buff slip

Size (cm): d. (rim) 9.1; d. (base) 8.9; h. 15.8



Necked pot with outward-turned rim and flat base. An upper frieze below the neck consists of oblique lines. A main frieze of three superimposed rows with same pattern alternatingly repeated and a set of short horizontal bands attached to frame





704 705

lines with sets of four to five vertical lines at the ends can be discerned below. The two friezes are bordered by horizontal bands. This decorative pattern is known from Makran IIIb—IIIc ceramics.

See: Didier 2013, 107–111 Doc. No. 0500–533

Cat. No. 703

Globular pot
Southwestern Baluchistan (?)
2800–2600 BCE (fine Dasht/Emir IIIb)
Earthenware, brownish light red; h-w/m; thin buff slip

Size (cm): d. (rim) 9; d. (base) 9.3; h. 16.4 Necked pot with outward-turned rim and



flat base. The decoration painted on the upper body displays three friezes framed by horizontal bands and filled with irregularly shaped lozenges, internally hatched in two directions.

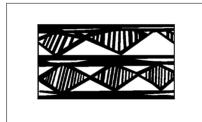
Similar examples were found at Miri Qalat and in the looted graveyards of the Dasht Plain dated to Period IIIb.

See: Didier 2013, Figs. 74; 75; 182 Doc. No. 0453–116

Cat. No. 704

Globular pot Southwestern Baluchistan (?) 2800–2600 BCE (fine Dasht/Emir IIIb) Earthenware, brownish light red; w/m; thin buff slip

Size (cm): d. (rim) 4.6; d. (base) 3.5; h. 6.7 Miniature pot with outward-turned rim and



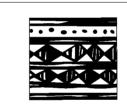


slightly concave disc base. The decoration on the inside of the neck consists of five hanging sets of multiple vertical lines. The outer surface displays two superimposed friezes of attached, vertically hatched lozenges framed by horizontal bands. Similar examples were found in the looted graveyards of the Dasht Plain dated to Period IIIb.

See: Didier 2013, Figs. 74; 75 Doc. No. 0920–330

Cat. No. 705

Globular pot
Southwestern Baluchistan (?)
2800–2600 BCE (fine Dasht/Emir IIIb)
Earthenware, brownish light red/grey; w/m
Size (cm): d. (rim) 7.2; d. (base) 5.6; h. 9.3
Small pot with everted rim and a slightly concave disc base. Sets of short vertical



stripes are painted on the inner surface of the neck. The decoration on the outside of the body is composed of a frieze of aligned dots, and two friezes of irregularly shaped and vertically hatched lozenges framed by horizontal bands. Similar examples were found in the looted graveyards of the Dasht Plain dated to Period IIIb.

See: Didier 2013, Figs. 74; 75 Doc. No. 0000–299

Cat. No. 706

Globular pot
Southwestern Baluchistan (?)
2800–2600 BCE (fine Dasht/Emir IIIb)
Earthenware, grey; w/m
Size (cm): d. (rim) 6: d. (base) 4.9: h. 8

Size (cm): d. (rim) 6; d. (base) 4.9; h. 8.3 Small pot with outward-turned rim and concave disc base. On the inner surface of the neck are sets of five—three—seven hanging vertical lines. Painted on the



outer surface, at the base of the neck, is a frieze of dots. The decoration below depicts two friezes of vertically hatched lozenges framed by horizontal bands. Similar examples were found in the looted graveyards of the Dasht Plain dated to Period IIIb.

See: Didier 2013, Figs. 74; 75 Doc. No. 0600-756

Cat. No. 707

Globular pot Southwestern Baluchistan (?) 2800-2600 BCE (fine Dasht/Emir IIIb) Earthenware, brownish light red; w/m; thin buff slip

Size (cm): d. (rim) 5.3; d. (base) 3.9; h. 8.1 Small pot with everted rim and shallow



ring base. The inner surface of the neck shows five sets of five vertical lines. On the outer surface of the body, a high frieze framed by horizontal bands consists of double-contoured zig-zag bands with sets of six to four hanging/standing vertical and thick lines as filler motifs. Quite similar examples were found on the surface of the Dasht IIIb sites.

See: Didier 2013, Fig. 74 Doc. No. 0922-429

Cat. No. 708

Biconical pot Southwestern Baluchistan (?) 2800-2600 BCE (fine Dasht/Emir IIIb) Earthenware, brownish light red; w/m; buff slip

Size (cm): d. (rim) 3.9; d. (base) 3.5; h. 5.3 Miniature pot with everted rim and slightly concave base. The decoration shows a frieze of alternating standing/hanging, solid triangles, irregularly shaped and



framed by one horizontal band above and two below. The decorative pattern that plays with black-and-white effects can be related to Dasht IIIb ceramics.

See: Didier 2013, Fig. 74 Doc. No. 0925-331

General Remarks on Cat. Nos. 709-713

Cylindrical canister pots in fine grey or buff/red ware started to be produced in Kech-Makran during Period IIIb (2800-2600 BCE). Their painted decorations include motifs similar to those represented on bowls but depicted in more complex patterns organised in friezes.

The vessels collected during archaeological explorations in the Dasht Plain, which mainly include medium-sized vessels (d.: 8 cm -12 cm) and, in a lower proportion, small and miniature pots (d.: 3 cm -7 cm), exclusively come from funerary contexts (Didier 2013, 110 Figs. 74; 75). When rescue operations were conducted on looted graveyards by the French team in 2004-2006, it has been noted that the small and miniature pots such as cat nos. 709 and 710 were preferentially collected by looters, which partly explains their under-representativity in the scientific publications. It seems that the production of canister pots in Kech-Makran increased significantly during the following Period IIIc (2600-2500 BCE). Excavations at Miri Qalat, Trench I, indeed provided several examples of pots with a lower cylindrical body, but also with truncated-conical body such as cat. nos. 712 and 713. The pots with truncatedconical body significantly prevailed in the Period IIIc assemblage, but also in the Period IV assemblage (second half of the 3rd millennium BCE). Their decorations include a









high proportion of naturalistic motifs (friezes of stylised caprids, trees or leaves, 'eye' motifs). It is worth stating that miniature pots dated to Periods IIIc and IV were also collected in some Dasht Plain sites.

Overall, the cylindrical canister pots produced in Kech-Makran Periods IIIb-IIIc offer good parallels with ceramic vessels found in limited numbers in southeastern Iran at Bampur IV.2 and V.1-2, Shahr-i Sokhta II and IV, Tepe Yahya IVC and in the Jiroft area (Jarrige et al. 2011a, 27-28 Fig. 18; Didier 2013, Figs. 214; 220-222). Miniature and medium-sized pots with cylindrical or truncated-conical body decorated with patterns similar to those on Kech-Makran IIIc-IV vessels were also collected in a higher proportion on the Oman Peninsula (Didier 2013, 278 Figs. 228; 229; Méry et al. 2012; Méry et al. in press). From recent provenance studies carried out on various fine, painted ceramics from Makran and Oman (including canister pots), we know that most of the fine grey and red pottery related to Kech-Makran IIIb-IV style found on the Oman Peninsula was obviously imported from the Kech-Makran region (Méry et al. in press). Along with the identification of numerous potters' workshops in the Dasht Plain, these results show that the production of fine painted vessels in Kech-Makran went beyond a local or regional distribution and that Kech-Makran has played, directly or indirectly, a significant role in the 3rd millennium BCE regional exchanges and maritime trade.

Cat. No. 709

Canister pot Southwestern Baluchistan (?) 2700-2500 BCE (fine Dasht/Emir IIIb-c) Earthenware, grey; w/m

Size (cm): d. (rim) 4.7; d. (base) 5.8; h. 7.3 Small cylindrical canister with outwardturned rim and flat base. Three sets of four strokes are painted on the neck. The outer decoration depicts a frieze of vertical strokes and one with horizontally hatched triangles on the shoulder. On the body is a frieze with hatched lozenges and a larger frieze with a hatched zig-zag band filled (in empty spaces) with alternating hatched triangles. Similar examples were collected in two Dasht IIIb graveyards.

See: Didier 2013, Figs. 74; 75 Doc. No. 0543-138

Cat. No. 710

Canister pot Southwestern Baluchistan (?) 2700-2500 BCE (fine Dasht/Emir IIIb-c) Earthenware, grey; w/m Size (cm): d. (rim) 6.5; d. (base) 6.7; h. 9.9



Small cylindrical canister with outward-turned rim and flat base. The decoration consists of

two friezes of hatched triangles painted on the shoulder and upper body. Below, a frieze with hatched zig-zag band delimits spaces filled with alternating hatched triangles and vertically arranged sigma-signs. Similar examples were found in two Dasht IIIb graveyards and at Miri Qalat, Period IIIc.

See: Didier 2013, Figs. 74; 75; 165; 166 Doc. No. 0542-137

Cat. No. 711

Canister pot

Southwestern Baluchistan (?) 2700-2500 BCE (fine Dasht/Emir IIIb-c) Earthenware, brownish light red; w/m; thin buff slip

Size (cm): d. (rim) 5.6; d. (base) 6.4; h. 7.3 Small canister with outward-turned rim and concave base. Horizontal bands are painted on the neck. The decoration on the shoulder shows a frieze of aligned dots, just above a frieze of elongated and vertically hatched lozenges. Below is a frieze of stylised ibex's heads and a larger frieze showing a large festoon-like, vertically hatched band. Similar decorations were



identified on canister pots from Dasht IIIb sites and at Miri Qalat IIIc.

See: Didier 2013, Figs. 74; 75; 165; 166 Doc. No. 1074-378





Cat. No. 712 Canister pot Southwestern Baluchistan (?) 2600–2300 BCE (Kech-Makran IIIc-IV) Earthenware, reddish brown; w/m Size (cm): d. (rim) 5.1; d. (base) 3.7; h. 7 Miniature carinated with everted rim and slightly concave disc base. Horizontal



bands are painted on the rim and neck. The decoration on the shoulder shows a frieze of stylised ibexes. Below, a frieze of

cross-hatched linked lozenges and a frieze of hanging loops are framed by several horizontal bands. Similar examples were excavated at Miri Qalat, Periods IIIc and IV. See: Didier 2013, Fig. 165 Doc. No. 0923-430

Cat. No. 713 Canister pot Southwestern Baluchistan (?) 2600–2300 BCE (Kech-Makran IIIc–IV) Earthenware, grey; w/m; thin buff slip Size (cm): d. (rim) 9.4; d. (base) 8.7;

h. 16.4

Medium-sized carinated pot with outward-turned rim and concave base. The outer decoration depicts a frieze with diagonally hatched, standing triangles on the neck, two friezes with chains of dotted circles on the shoulder, a frieze with short strokes and one with diagonally hatched triangles on the body. The frieze below shows standing ibexes facing right. Similar examples were excavated at Miri Qalat, Periods IIIc-IV, and in a contemporary Dasht Plain graveyard.

See: Didier 2007, Fig. 321 Doc. No. 0756-153



713, detail





Bibliography

Allchin, B./Allchin, F. R. 1982a

The Rise of Civilization in Pakistan and India, Cambridge

Allchin, B./Allchin, F. R 1982b

The Indus Civilization, Cambridge

Allchin, F. R./Allchin, B./Durrani, F. A./Farid Khan, M. (eds.) 1986

Lewan and the Bannu Basin. BAR International Series 310, Oxford

Amiet, P./Tosi, T. 1978

Phase 10 at Shahr-i Sokhta. Excavations in Square XDV and the Late 4th Millennium B.C. Assemblage of Sistan. East and West 28/1–4, 9–31

Barthélemy de Saizieu, B./Rodière, J. 2005

Bead-drilling: a look from Mehrgarh and Nausharo. Preliminary Results of Micro-Trace Analyses. In: U. Franke-Vogt, H.-J. Weishaar (eds.), South Asian Archaeology 2003, Bonn, 39–48

Beale, T. W. /Lamberg-Karlovsky, C. C. (eds.) 1986

Excavations at Tepe Yahya, Iran, 1967–1975. The Early Periods. American School of Prehistoric Research Bulletin 38, Cambridge

Benecke, N./Neef, R. 2005

Faunal and Plant Remains from Sohr Damb/Nal: A Prehistoric Site (c. 4000–2000 BC) in Balochistan (Pakistan). In: U. Franke-Vogt, H.-J. Weishaar (eds.), South Asian Archaeology 2003, Bonn, 59–72

Besenval, R. 1992

Le Peuplement ancien du Kech-Makran. Travaux récents. Paléorient 18/1, 103–107

Besenval, R. 1993

Excavations at Miri Qalat (Pakistani Makran). Results of the First Season. In: A. Gail, G. Mevissen (eds.), South Asian Archaeology 1991, Stuttgart, 31–48

Besenval, R. 1994

The 1992-1993 Field-Seasons At Miri Qalat: New Contributions to the Chronology of Protohistoric Settlement in Pakistani Makran. In: A. Parpola, P. Koskikallio (eds.), South Asian Archaeology 1993, Helsinki, 81–91

Besenval, R. 1997a

Entre le Sud-Est iranien et la plaine de l'Indus: le Kech-Makran. Recherches archéologiques sur le peuplement ancien d'une marche des confins indoiraniens. Arts Asiatiques 52, 5–36

Besenval, R. 1997b

The Chronology of Ancient Occupation in Makran: Results of the 1994 Season at Miri Qalat, Pakistan, Makran. In: R. Allchin, B. Allchin (eds.), South Asian Archaeology 1995, Cambridge, 199–216

Besenval, R. 2000

New Data from the Chronology of the Protohistory of Kech-Makran (Pakistan) from Miri Qalat 1996 and Shahi Tump 1997 Field Season. In: M. Taddei, G. de Marco (eds.), South Asian Archaeology 1997, Rome, 161–187

Besenval, R. 2005

Chronology of Proto-Historic Kech-Makran. In: C. Jarrige, V. Lefévre (eds.), South Asian Archaeology 2001, Paris, 1–10

Besenval, R./Sanlaville, P. 1990

Cartography of Ancient Settlements in Central Southern Pakistani Makran. Mesopotamia 25, 79– 156

Besenval, R./Didier, A. 2004

Peuplement protohistorique du Kech-Makran au 3ème millénaire av. J.-C.: l'assemblage céramique de la période IIIc sur le site de Miri Qalat. Paléorient 30/2, 159–177

Besenval, R./Marcon, V./Buquet, C./Mutin, B. 2005

Shahi-Tump: Results of the Last Field-Seasons (2001–2003). In: U. Franke-Vogt, H.-J. Weisshaar (eds.), South Asian Archaeology 2003, Aachen, 49–56

Biscione, R. 1979

The Burnt Building of Period Shahr-i Sokhta IV: An Attempt of Functional Analysis from the Distribution of Pottery Types. In: G. Gnoli, A. V. Rossi (eds.), Seminario di studi asiatici, Series minor 10, Naples, 291–306

Biscione, R. 1984

Baluchistan Presence in the Ceramic Assemblage of Period 1 at Shahr-i Sokhta. In: B. Allchin (ed.), South Asian Archaeology 1981, Cambridge, 69–80

Biscione, R. 1990

The Elusive Phase 2 of the Shahr-i Sokhta Sequence. In: M. Taddei (ed.), South Asian Archaeology 1987, Venice, 391–410.

Bonora, G. L./Domanin, C./Salvatori, S./Soldini, A. 2000 The Oldest Graves of the Shahr-i Sokhta Graveyard. In: M. Taddei, G. de Marco (eds.), South Asian Archaeology 1997, Rome, 495-520

Brunner, U. 2006

Some Notes on Gabarbands in Baluchistan, Archäologische Mitteilungen aus Iran und Turan 38, 103-135

Buguet. C. 2005

The Burial Practices at Shahi-Tump (Balochistan, Pakistan): First Anthropological Analyses. In: U. Franke-Vogt, H.-J. Weisshaar (eds.), South Asian Archaeology 2003, Aachen, 57-62

Caldwell, J. R. (ed.) 1967

Investigations at Tal-i Iblis. Illinois State Museum Preliminary Report 9, Springfield

de Cardi, B. 1951

A New Prehistoric Ware from Baluchistan. Iraq 13/2,

de Cardi, B. 1959

New Wares and Fresh Problems from Baluchistan. Antiquity 33, 15-24

de Cardi, B. 1965

Excavations and Reconnaissance in Kalat, West Pakistan – The Prehistoric Sequence in the Surab Region. Pakistan Archaeology 2, 86–182

de Cardi, B. 1970

Excavations at Bampur, A Third Millennium Settlement in Persian Baluchistan, 1966. Anthropological Papers of the American Museum of Natural History 51/3, New York

de Cardi, B. 1983

Archaeological Surveys in Baluchistan, 1948 and 1957. Institute of Archaeology Occasional Publications 8, London

de Cardi, B. 1984

Some third and fourth millennium sites in Sarawan and Jhalawan, Baluchistan in relation to the Mehrgarh seguence. In: Allchin, B. (ed.), South Asian Archaeology 1981, Cambridge, 61–68

Casal, J. -M. 1961

Fouilles de Mundigak. Mémoires de la Délégation Archéologique Française en Afghanistan XVII, Paris

Casal, J. -M. 1964

Fouilles d'Amri, Paris

Casal, J. -M 1966

Nindowari: A Chalcolithic Site of South Baluchistan. Pakistan Archaeology 3, 10-21

Casal, J. -M 1968

Nindo-Damb. Pakistan Archaeology 5, 51–55

Coppa, A./Bondioli, L./Cucina, A./ Frayer, D. W./ Jarrige, C./Jarrige, J. -F./Quivron, M./Rossi, M./Vidale, M./Macchiarelli, R. 2006

Palaeontology: Early Neolithic tradition of dentistry. Nature 440, 755-756

Cortesi, E. 2014

The Sohr Damb/Nal Culture, Baluchistan: Treasures from a Lost Land. In: G. Lombardo, M. Vidale, Living Symbols: The Power of Imagery in the Prehistoric Pottery of Pakistan 2014, Rome, 35-82

Cortesi, E./Tosi, M./Lazzari, A./Vidale, M. 2008

Cultural Relationships Beyond the Iranian Plateau: The Helmand Civilization, Baluchistan and the Indus Valley in the 3rd Millennium BCE. Paléorient 34/2, 5-35

Cortesi, E./Daszkiewicz, M./Schneider, G./Franke, U. in press

Sohr Damb/Nal, Pakistan: Preliminary Results of Archaeometric Analysis of Pottery. In: V. Lefèvre, A. Didier, South Asian Archaeology 2012, Paris

Costantini, L. 1981

Palaeoethnobotany at Pirak: A contribution to the 2nd millennium BC Agriculture of the Sibi-Kacchi Plain. Pakistan. In: H. Haertel (ed.), South Asian Archaeology 1979, Berlin, 271–277

Costantini, L./Lentini, A. 2000

Studies in the Vegetation History of Central Baluchistan, Pakistan: Palynological Investigations of a Neolithic Sequence at Mehrgarh. In: M. Taddei, G. de Marco (eds.), South Asian Archaeology 1997, Rome, 133-158

Dales, G. F. 1965

A Suggested Chronology for Afghanistan, Baluchistan, and the Indus Valley. In: R. W. Ehrich (ed.), Chronologies in Old World Archaeology, Chicago, 255-287

Dales, G. F. 1979

The Balakot Project: Summary of Four Years Excavations in Pakistan. In: M. Taddei (ed.), South Asian Archaeology 1977, Naples, 241–274

Dales, G. F./Kenoyer J. M. 1986

Excavations at Mohenjo-Daro, Pakistan: The Pottery. University Museum Monograph 53, Philadelphia

Dales, G. F./Lipo, C. P. 1992

Explorations on the Makran Coast, Pakistan: A Search for Paradise. University of California, Contributions of the Archaeological Research Facility 50, Berkeley

Dani, A. H. 1971

Excavations in the Gomal Valley. Ancient India 5, 1-177

Davtian, G./Desse, J./Desse-Berset, N. 2004

Occupations du littoral du Makran (Bélouchistan, Pakistan). Données archéologiques, contraintes environnementales, apports de la géomatique. In: J.-F. Berger, F. Bertoncello, F. Braemer, G. Davtian and M. Gazenbeek (eds.), Temps et espaces de l'homme en société, analyses et modèles spatiaux en archéologie. XXVe rencontres internationales d'archéologie et d'histoire d'Antibes, Antibes, 431-440

Desse, J./Desse-Berset, N. 2005

Les ichthyophages du Makran (Bélouchistan, Pakistan). Paléorient 31/1, 86–96

Desse, J./Desse-Berset, N./Henry, A./Tengberg, M./ Besenval, B. 2009

Faune et flore des niveaux profonds de Shahi-Tump (Balochistan, Pakistan). Premiers résultats. Paléorient 34/1, 159–172

Deva, K./McCown, D. E. 1949

Further Explorations in Sind. Ancient India 5, 12-30

Didier, A. 2007

Archéologie des confins indo-iraniens: Etude de la production céramique du Kech-Makran (Pakistan) dans la première moitié du Ille millénaire av. J.-C. Unpublished Ph. D. thesis, Université de Paris 1 – Panthéon-Sorbonne 2007

Didier, A. 2011

The use of colour in the Protohistoric pottery from Pakistani Balochistan and from Mundigak (Afghanistan): Cultural Identities and Technical Traditions. Annales de la Fondation Fyssen 26, 126–149

Didier, A. 2013

La production céramique du Makran (Pakistan) à l'âge du Bronze ancien. Contribution à l'étude du peuplement ancien des régions indo-iraniennes. Mémoires de la Mission Archéologique Française en Asie centrale et en Asie moyenne 14, Paris

Didier, A./Méry, S. 2012

Les premières céramiques fines d'Asie moyenne aux IV^e et III^e millénaires av. J.-C. In: V. Lefèvre (ed.), Orientalismes. De l'archéologie au musée. Mélanges en l'honneur de Jean-François Jarrige. Collection Indicopleustoi, Turnhout, 177–192

Didier, A./Mutin, B. 2013

La production céramique du Makran pakistanais dans la compréhension des relations indo-iraniennes. In: J. Bendezu-Sarmiento (ed.), Archéologie française en Asie centrale post-soviétique. Un enjeu sociopolithique et cuturel. Cahiers d'Asie centrale 21–22, Paris, 461–486

During Caspers, E. 1997

Bactrian Elements in the Harappan Glyptic Repertoire. In: R. Allchin, B. Allchin (eds.), South Asian Archaeology 1995, Cambridge, 253–263

Durrani, F. A. 1988

Excavations in the Gomal Valley. Rehman Dheri Excavation Report No. 1. Ancient Pakistan 6, 1-232

Durrani, F. A./Wright, R. P. 1992

Excavations at Reman Dheri: The Pottery Typology and Technology. In: G. L. Possehl (ed.), South Asian Archaeology Studies, New Delhi, 145–162

Fairservis, W. A. 1956

Excavations in the Quetta Valley, West Pakistan. Anthropological Papers of the American Museum of Natural History 45/2, New York

Fairservis, W. A. 1959

Archaeological Surveys in the Zhob and Loral Districts. Anthropological papers of the American Museum of Natural History 47/2, New York

Fairservis, W. A. 1975

The Roots of Ancient India, Chicago

Field, H. 1959

An Anthropological Reconnaissance in West Pakistan, 1955, Karachi

Fiorani-Piacentini, V./Besenval, R. 1990

International Indian Ocean Routes and Gwardar Kuh-Batil Settlement. Pakistan Archaeology 25, 126–162

Flam, L. 1992

Excavations at Ghazi Shah, Sindh, Pakistan. In: G. L. Possehl (ed.), Harappan Civilization, New Delhi, 457–467

Flam, L. 1998

The Other Side of the Mountains: Explorations in the Kirthar Mountains Region of Western Sindh, Pakistan. In: C. S. Phillips, D. T. Potts, S. Searight (eds.), Arabia and her Neighbours. Essays on Prehistorical and Historical Developments Presented in Honour of Beatrice de Cardi, Bruxelles, 315–326

Flam, L./Harvey, M. D. 1992

Prehistoric Soil and Water Detention Structures (Gabarbands) at Phang, Sindh Kohistan, Pakistan: An Adaptation to Environmental Change? Geoarchaeology: An International Journal 8, 109–126

Franke, U. 2007

Sohr Damb/Nal, Balochistan (Pakistan). Jahresbericht 2006 des Deutschen Archäologischen Instituts. Archäologischer Anzeiger 2007/1, Berlin, 245–248

Franke, U. 2008a

Sohr Damb/Nal: Rekonstruktion einer Prähistorischen Kulturlandschaft in Baluchistan, Pakistan. Bericht über die Arbeiten 2005–2008. Unpublished report, with contributions by S. Langer, C. Bouquet, A. Ibrahim

Franke, U. 2008b

Baluchistan and the Borderlands. In: D. Pearsall (ed.), Encyclopedia of Archaeology, New York, 651–670

Franke, U. 2011

Die Induskultur – vom Hochland zur Schwemmebene. Spektrum der Wissenschaft – Spezial 2/2011: Im Bann der Wüste, 32–37

Franke, U. 2014

Looted legacy – Glimpses of an ancient cultural landscape. In: G. Lombardo, M. Vidale (eds.), Living Symbols: The Power of Imagery in the Prehistoric Pottery of Pakistan, Rome, 27–34

Franke, U. in press a

Prehistoric Baluchistan. In: K. Bartl, M. Reindell, K. Schmidt (eds.), The Development of Early Settlement in Arid Regions. German Archaeological Institute, Research Cluster 1

Franke, U. in press b

Sohr Damb/Nal – Reconstruction of a Prehistoric Culture in Central Balochistan, Pakistan. Report of the 2001–2004 seasons. Pakistan Archaeology

Franke-Vogt, U. 1995

Tradition und Transformation am Indus: Die Entstehung der Induskultur. Mitteilungen der Deutschen Orient Gesellschaft 127, Berlin, 97–149

Franke-Voqt, U. 1997

Reopening Research on Balakot: Summary of Perspectives and First Results. In: R. Allchin, B. Allchin (eds.), South Asian Archaeology 1995, Cambridge, 335–353

Franke-Vogt, U. 1998

On the Problem of Ceramic Complexes in Southeastern Balochistan: The Case of Niai Buthi. In: C. S. Phillips, D. T. Potts, S. Searight (eds.), Arabia and its Neighbours. Essays on Prehistorical and Historical Developments Presented in Honour of Beatrice de Cardi, Bruxelles, 355–375

Franke-Vogt, U. 2000

The Archaeology of Southeastern Balochistan. Internet-Publication with 130 Photos. http://www.harappa.com/baluch

Franke-Vogt, U. 2001

The Southern Indus Valley during the later 2nd and 1st millennia B. C.: The Dark Age. In: R. Eichmann, H Parzinger (eds.), Migration und Kulturtransfer. Der Wandel vorder- und zentralasiatischer Kulturen im Umbruch vom 2. zum 1. vorchristlichen Jahrtausend, Bonn, 247–288

Franke-Vogt, U. 2002

Balakot: Kulturelle Interaktion und Integration während der Früh-Harappa-Phase in Südbalochistan (Pakistan). Habilitationsschrift, 4 vols., Free University of Berlin

Franke-Vogt, U. 2003/2004

Sohr Damb/Nal, Baluchistan, Pakistan. Ergebnisse der Grabungen 2001, 2002 und 2004. Archäologische Mitteilungen aus Iran und Turan 35/36, 83–141

Franke-Vogt, U. 2005a

Excavations at Sohr Damb/Nal: Results of the 2002 Season. In: U. Franke-Vogt, H.-J. Weishaar (eds.), South Asian Archaeology 2003, Aachen, 59–72

Franke-Vogt, U. 2005b

Balakot Period I: A Review of its Stratigraphy, Cultural Sequence and Date. In: C. Jarrige, V. Lefévre (eds.), South Asian Archaeology 2001, Paris, 94–103

Franke-Vogt, U./ul-Haq, S./Khattak, M. H. 2000

New Archaeological Investigations in Southeastern Balochistan, Pakistan. In: M. Taddei (ed.), South Asian Archaeology 1997, Rome, 189–213

Franke-Vogt, U./Ibrahim, A. 2005

A New Perspective of an Old Site: Reopening Excavations at Sohr Damb/Nal (Balochistan).

In: C. Jarrige, V. Lefévre (eds.), South Asian Archaeology 2001, Paris, 105–115

Franke-Vogt, U./ul-Hag, S. 2008

Tracking the Prehistory of Southeastern Balochistan: New Evidence from Las Bela. In: K. R. van Kooij, E. M. Raven (eds.), South Asian Archaeology 1999, Leiden. 31–45

Franke-Vogt, U. in press

Southeastern Balochistan during the Later 3rd Millennium BC. In: J. M. Kenoyer (ed.), The Present and Future of Indus Valley Archaeology. South Asia Conference Wisconsin 1999. Wisconsin Archaeological Reports 4, Madison

Frenez, D./Vidale, M. 2014

Living Symbols. In: G. Lombardo, M. Vidale, Living Symbols: The Power of Imagery in the Prehistoric Pottery of Pakistan, Rome, 112–126.

Goersdorf, J. 2005

Radiocarbon Dates from Sohr Damb/Nal, Balochistan. In: U. Franke-Vogt, J. Weishaar (eds.), South Asian Archaeology 2003, Bonn, 59–72

Goersdorf, J./Franke-Vogt, U. 2007

Implications of Radiocarbon Dates from Sohr Damb/Nal, Balochistan. Radiocarbon 49/2, 703–712

Gordon, D. H. 1954/1955

The Pottery Industries of the Indo-Iranian Border: A Re-Statement and Tentative Chronology. Ancient India 10/11, 157–191

Hakemi, A. 1997

Shahdad – Archaeological Excavations of a Bronze Age Center in Iran, Rome

Hargreaves, H. 1929

Excavations in Baluchistan 1925, Sampur Mound, Mastung and Sohr Damb, Nal. Memoirs of the Archaeological Survey of India 35, New Delhi

Holdich, T. H. 1894

A retreat from India, J. United Service Institute India

Hughes, A. W. 1877

The Country of Baluchistan, London (reprinted Karachi 1977)

Hughes-Buller, R. 1904

Gabarbands in Balochistan. Annual Report of the Archaeological Survey of India 1903-4, 194–201

Hughes-Buller, R. 1907

Physical Aspects; Miniature Gazetteer. In: C. F. Minchin (ed.), Las Bela. Gazetteer of Baluchistan. Quetta 1–17, Bombay, 172–209

Jarrige, C. 1997

The Figurines from Nausharo I and Their Further Development. In: R. Allchin, B. Allchin (eds.), South Asian Archaeology 1995, New Delhi, 33–43

Jarrige, C. 2009

The figurines of the first farmers at Mehrgarh and their offshoots. In: R. Tewari, K. S. Saraswat, G. Ch. Singh (eds.), Proceedings of the International Seminar on the 'First Farmers in Global Perspective'. Pragdhara 18, Lucknow, 155–166

Jarrige, C./Jarrige, J. -F./Meadow, R. H./Quivron, G. (eds.) 1995

Mehrgarh. Field Reports 1974–1985. From Neolithic Times to the Indus Civilization, Karachi

Jarrige, J. -F. 1986

Excavations at Mehrgarh-Nausharo. Pakistan Archaeology 10–22, 62–131

Jarrige, J. -F. 1987

Die frühesten Kulturen in Pakistan und ihre Entwicklung. In: M. Jansen, G. Urban (eds.), Vergessene Städte am Indus, Ausstellungskatalog, Aachen/Mainz, 50–66

Jarrige, J. -F. 1989

Excavations at Nausharo. Pakistan Archaeology 24, 21–67

Jarrige, J. -F. 1990

Excavations at Nausharo. Pakistan Archaeology 25, 193–240

Jarrige, J. -F. 1995

Du néolithique à la civilisation de l'Inde ancienne: contribution des recherches archéologiques dans le nord-ouest du sous-continent indo-pakistanais. Arts asiatiques 50, 5–30

Jarrige, J. -F. 2004

Le Néolithique des Frontières indo-iraniennes: Mehrgarh. In: J. Guilaine (ed.) Aux marges des grands foyers du Néolithique. Périphéries débitrices ou créatrices? Séminaire du Collège de France, Paris, 29–60

Jarrige, J. -F. 2009

Mehrgarh Neolithic. In: R. Tewari, K. S. Saraswat, G. Ch. Singh (eds.), Proceedings of the International Seminar on the 'First Farmers in Global Perspective'. Pragdhara 18, Lucknow, 133–154

Jarrige, J. -F./Santoni, M. /Enault, J. -F. 1979 Fouilles de Pirak, Paris

Jarrige, J. -F./Jarrige, C./Quivron, G. 2005

Mehrgarh Neolithic: The Updated Sequence. In: C. Jarrige, V. Lefévre (eds.), South Asian Archaeology 2001, Paris, 129–142

Jarrige, J. -F./Quivron, G./Jarrige, C., with the collaboration of J. -F. Haquet, A. Didier, R. H. Meadow 2011a

Nindowari (Pakistan). La culture de Kulli. Ses origines et sesrelations avec la civilisation de l'Indus, Nindowari (Pakistan). The Kulli Culture. Its Origins and Its Relations with the Indus Civilization, Paris

Jarrige, J. -F./Didier, A./Quivron, G. 2011b

Shahr-i Sokhta and the Chronology of the Indo-Iranian Borderlands. Paléorient 37/2, 7–34

Jarrige, J. -F./Jarrige, C./Quivron, G. 2013

Mehrgarh. Neolithic Period - Seasons 1997-2000, Pakistan. Mémoires des missions archeologiques Francaises en Asie Centrale et en Asie Moyenne 15, Paris

Hiebert, F. T. 2002

The Kopet Dag Sequence of Early Villages in Central Asia. Paléorient 28/2, 25–41

Kenoyer, J. M. 1991

The Indus Valley Tradition of Pakistan and Western India. Journal of World Prehistory 5/4, 331–385

Kenover, J. M. 1997

Trade and Technology of the Indus Valley: New Insights from Harappa, Pakistan. World Archaeology 29/2, 262–280

Kenoyer, J. M. 1998

Ancient Cities of the Indus Valley Civilization, Karachi

Khan, R. 1973

New Archaeological Sites in Las Bela: A Neolithic Settlement Discovered, unpublished manuscript

Khan, F. K. 1995

A Geography of Pakistan, Karachi

Lamberg-Karlovsky, C. C. 1970

Excavations at Tepe Yahya, Iran 1967–1969, Progress Report I, Cambridge (Mass.)

Lamberg-Karlovsky, C. C./Tosi, M. 1973

Shahr-i Sokhta and Tepe Yahya: Tracks on the Earliest History of the Iranian Plateau. East and West 23/1–2, 21–57

Lamberg-Karlovsky, C. C./Schmandt-Besserat, D. 1977

An Evaluation of the Bampur, Khurab, and Chah Husseini Collections in the Peabody Museum and Relations with Tepe Yahya. In: L. Levine, T. C. Young (eds.), Mountains and Lowlands, Malibu, 113–134

Langer, St. 2008

Preliminary Results of the Analysis of the Pottery Inventory from Period III at Sohr Damb/Nal (Pakistan). Archäologische Mitteilungen aus Iran und Turan 40, 107–119

Lari, S. Z. 1994

A History of Sindh, Karachi

Lau, D. 2012

Schmuckperlen aus Sohr Damb/Nal, Pakistan. Mit einer Einführung von U. Franke. Archäologische Mitteilungen aus Iran und Turan 44, 221–270

Laube, M. 1976

Das Klima. In: A. Schimmel (ed.), Pakistan, Tübingen, 53–65

Law, R. 2008

Inter-regional Interaction and Urbanism in the Ancient Indus Valley: A Geologic Provenience Study of Harappa's Rock and Mineral Assemblage. Ph. D. thesis, University of Wisconsin, Ann Arbor

Madjidzadeh, Y. 2003

Jiroft, the Earliest Oriental Civilization, Teheran

Madjidzadeh, Y. 2008

Excavations at Konar Sandal in the Region of Jiroft in the Halil Basin: First Preliminary Report (2002–2008). Iran 46. 69–103

Majumdar, N. G. 1934

Explorations in Sind. Memoirs of the Archaeological Survey of India 48, New Delhi

Marshall, J.H. 1904-5

A New Type of Pottery from Baluchistan. Annual Reports Archaeological Survey of India, 105–106

Meadow, R. H. 1989a

Continuity and Change in the Agriculture of the Greater Indus Valley: The Palaeoethnobotanical and Zooarchaeological Evidence. In: J. M. Kenoyer (ed.), Old Problems and New Perspectives in the Archaeology of South Asia, Wisconsin Archaeological Reports 2, Madison, 61–74

Meadow, R. H. 1989b

A Note on the Distribution of Faunal Remains during the Later Periods of Mehrgarh (Baluchistan, Pakistan). In: K. Frifelt, P. Sorensen (eds.), South Asian Archaeology 1985, London, 167–175

Meadow, R. H. 1993

Animal Domestication in the Middle East: A Revised View from the Eastern Margin. In: G. L. Possehl (ed.), Harappan Civilization, New Delhi, 295–320

Meadow, R. H. 1996

The Origins and Spread of Agriculture and pastoralism in northwestern South Asia. In: D. R. Harris (ed.), The Origins and Spread of Agriculture and Pastoralism in Eurasia, Washington, 390–412

Méry, S. 2000

Les céramiques d'Oman et l'Asie moyenne. Une archéologie des échanges à l'Age du Bronze, Paris

Méry, S./Anderson, P./Inizan, M.-L./Lechevallier, M./ Pelegrin, J. 2007

A Pottery Workshop with Flint Tools on blades knapped with copper at Nausharo (Indus Civilization, ca. 2500 BC). Journal of Archaeological Science 34/7, 1098–1106

Méry, S./Besenval, R./Blackman, J. M./Didier, A. 2012 The Origin of the 3rd Millennium BC Fine Grey

Wares Found in Eastern Arabia: New Evidence from Archaeometry. Proceedings of the Seminar for Arabian Studies 42, London, 195–204

Méry, S./Blackman, J. M./Didier, A./Besenval, R. in press

A Centre of Production and Diffusion for Fine Grey Pottery in the Third Millennium: The Pottery Workshops of the Dasht Plain (Makran, Pakistan). Archäologische Mitteilungen aus Iran und Turan

Mille, B./Besenval, R./Bourgarit, D. 2004

Early 'Lost-Wax Casting' in Baluchistan (Pakistan): the 'Leopards Weight' from Shahi-Tump. In: Th. Stöllner,

R. Slotta, A. Vatandoust (eds.), Persiens Antike Pracht. Katalog der Ausstellung des Deutschen Bergbau-Museums Bochum 2005, Bochum, 274–281

Mille, B./Bourgarit, D./Besenval, R. 2005

Metallurgical Study of the 'Leopards Weight' from Shahi-Tump (Pakistan). In: C. Jarrige, V. Levèvre (eds.), South Asian Archaeology 2001, Paris, 237–244

Minchin, C. F. 1907

Las Bela, Gazetteer of Baluchistan, Quetta/Bombay

Mockler, E. 1877

On Ruins in Makran. Journal of the Royal Asiatic Society N.S. 9, 120–134

Moulhérat, C./Tengberg, M./Haquet, J./ Mille, B. 2002

First Evidence of Cotton at Neolithic Mehrgarh, Pakistan. Analysis of Mineralised Fibres from a Copper Bead. Journal of Archaeological Science 29, 1393– 1401

Mugavero, L./Vidale, M. 2003

The Use of Polychrome Containers in the Helmand Civilization: A Female Function? East and West 53, 63–94

Mughal, M. R. 1970

The Early Harappan Period in the Greater Indus Valley and Northern Baluchistan (ca. 3000–2400 B.C.). Ph. D. thesis, University of Michigan, Ann Arbor

Mughal, M.R. 1972a

Explorations in Southern Sind. Pakistan Archaeology 8, 133-137

Mughal, M.R. 1972b

Explorations in Northern Baluchistan. Pakistan Archaeology 8, 137-158

Mughal, M.R. 1974

Explorations in Northern Baluchistan, 1971: New Evidence and Fresh Interpretations. In: F. Bagherzadeh (ed.) Proceedings of the 2nd Annual Symposium on Archaeological Research in Iran 1973, 276–286

Mughal, M. R. 1997

Ancient Cholistan. Archaeology and Architecture, Lahore

Mutin, B. 2006

La Basket Ware, une production céramique originale de la Protohistoire des confins indo-iraniens. Paléorient 32/2, 175–193

Mutin, B. 2007

Contribution à l'étude du peuplement des confins indo-iraniensau Chalcolithique: Caractérisation de la production céra-mique des periods II et IIIa du Makran pakistanais (IVe millénaire av. J.-C.). Thèse de doctorat non publiée, Université de Paris 1 Panthéon-Sorbonne

Mutin, B. 2012

Interactions céramiques en Asie moyenne autour de 3000 av. J.-C: quel(s) modèle(s)?. In: V. Lefèvre (ed.), Orientalismes. De l'archéologie au musée. Mélanges offerts à Jean-François Jarrige, Turnhout, 263–278

Mutin, B. 2013a

Ceramic Traditions and Interactions on the South-Eastern Iranian Plateau during the Fourth Millennium BC. In: C. A. Petrie (ed.), Ancient Iran and Its Neighbours: Local Developments and Long-Range Interactions in the Fourth Millennium BC, Oxford, 253–275

Mutin, B. 2013b

The Proto-Elamite Settlement and Its Neighbors: Tepe Yahya Period IVC, with a preface by C. C. Lamberg-Karlovsky, Oxford

Pedde, F. 1993

Keramik aus Nord-Belutchistan. Die Sammlungen Noetling und Henckmann im Museum fuer Indische Kunst, Staatliche Museen zu Berlin, Preußischer Kulturbesitz. Berlin

Petrie C. A. (ed.) 2010

Sheri Khan Tarakai and Early Village Life in the Borderlands of North-West Pakistan (Bannu Archaeological Project Surveys and Excavations 1985– 2001), Oxford

Piggott, S. 1947

A New Prehistoric Ceramic from Baluchistan. Ancient India 3, 131–142

Piggott, S. 1950

Ancient India to 1000 BC, Harmondsworth

Piperno, M./Salvatori, S. 2007

The Shahr-i Sokhta Graveyard (Sistan, Iran). Excavation Campaigns 1972–1978. Istituto Italiano per l'Africa e l'Oriente, Reports and Memoirs 6, Rome

Possehl, G. L. 1986

Kulli. An Exploration of an Ancient Civilization in South Asia, Centers of Civilization 1, Durham

Possehl, G. L. 1996

The Date of the Nal Cemetery. In: C. Margabandhu, K. S. Ramachandran (eds.), Spectrum of Indian Culture (Prof. S. B. Deo felicitation Volume), 67–76

Possehl, G. L. 1999

Indus Age. The Beginnings, New Delhi

Pottinger, H. 1816

Travels in Baloochistan and Sinde, London (reprinted Karachi 1986)

Potts, D. T./Lamberg-Karlovsky, C. C. (eds.) 2001

Excavations at Tepe Yahya, Iran. The Third Millennium. American School of Prehistoric Research Bulletin 45, Cambridge

Prickett, M. 1986

Man, Land and Ware: Settlement Distribution and the Development of Irrigation Agriculture in the Upper Rud-i Gushk Drainage, Southeastern-Iran. Ph. D. thesis, Harvard University, U.M.I. Dissertation Information Service, Cambridge

Quddus, S. A. 1990

The Tribal Baluchistan, Lahore

Quivron, G. 1994

The Pottery Sequence from 2700–2400 BC at Nausharo, Baluchistan. In: A. Parpola, P. Koskikallio (eds), South Asian Archaeology 1993, Helsinki, 629–644

Ouivron, G. 2000

The Evolution on the Mature Indus Pottery Style in the Light of the Excavations at Nausharo, Pakistan. East and West 50/1–4, 147–190

Ouivron, G. 2008

New Light on the Kulli Culture. In: E. M. Raven (ed.), South Asian Archaeology 1999, Leiden, 47–59

Raikes, R. L. 1963

New Prehistoric Bichrome Ware from the Plains of Baluchistan (West Pakistan). East and West 14/1–2, 56–68

Raikes, R. L. 1965

A Supplementary Note on Pirak Bichrome Ware. East and West 15/1–2, 69–78

Raikes, R. L. 1968

Archaeological Explorations in Southern Jhalawan and Las Bela. Origini 2, 103–171

Ross, E. J. 1946

A Chalcolithic Site in Northern Baluchistan. Journal of Near Eastern Studies 5, 284–316

Sajjadi, S. M. S. 2003

Excavations at Shahr-i Sokhta. First Preliminary Report on the Excavations of the Graveyard, 1997–2000. Iran 41, 21–97

Sajjadi, S. M. S. 2007

Excavations at Shahr-e Sukhteh. Graveyard 1997–2000. Preliminary Report 1 (in Persian), Tehran

Salvatori, S./Vidale, M. 1997

Shahr-i Sokhta 1975–1978: Central Quarters Excavations, Rome

Salvatori, S./Tosi, M. 2005

Shahr-e Sokhta Revised Sequence. In: C. Jarrige, V. Lefévre (eds.), South Asian Archaeology 2001, Paris. 281–292

Samzun, A. 1987

Die frühe Kupferzeit: Mehrgarh, Periode III. In: G. Urban (ed.), Vergessene Städte am Indus, Ausstellungskatalog Aachen, Mainz, 74–80

Sanlaville, P./Besenval, R./Evin, J./Prieur, A. 1991

Évolution de la région littorale du Makran Pakistanais à l'Holocèene. Paléorient 17/1, 3–18

Scholz, F. 1983

Baluchistan: A Brief Introduction into the Geography of Pakistan's Mountainous Province. Newsletter of Baluchistan Studies 1, 13–18

Scholz, F. 1989

The Quetta Basin: Traditional Intensive and Productive Irrigation Methods and Modern Changes. Newsletter of Baluchistan Studies 6, 11–16

Scholz, F. 1996

Tribal Structures and Religious Tolerance: Hindus in Pakistani Baluchistan. In: P. Titus (ed.), Marginality and Modernity. Ethnicity and Change in Post-Colonial Balochistan, Karachi, 193–222

Sellier, P. 1987

Mehrgarh: Grabstätten und Bestattungsritus. In: G. Urban (ed.), Vergessene Städte am Indus, Ausstellungskatalog Aachen, Mainz, 83–94

Shaffer, J. 1978

Prehistoric Baluchistan, New Delhi

Shaffer, J. 1992

The Indus Valley, Baluchistan and Helmand Traditions: Neolithic Through Bronze Age. In: R. W. Ehrich (ed.), Chronologies in Old World Archaeology, 441–464, 425–446

Shaffer, J./Lichtenstein, D. 1989

Ethnicity and Change in the Indus Valley Cultural Tradition. In: J. M. Kenoyer (ed.), Old Problems and New Perspectives in the Archaeology of South Asia, Wisconsin Archaeological Reports 2, Madison, 117–126

Shudai, H./Konasukawa, A./Endo, H./Kimura, S. 2009

Report of the Survey of the Archaeological Materials of Prehistoric Pakistan, stored in Aichi Prefectural Ceramic Museum 1: Painted Pottery of Nal Ware. The Bulletin of Tsurumi University 46/4, 75–108

Shudai, H./Konasukawa, A./Endo, H./Kimura, S./ Ueno, T. 2010

Report of the Survey of the Archaeological Materials of Prehistoric Pakistan, stored in Aichi Prefectural Ceramic Museum 2: Kulli Ware. The Bulletin of Tsurumi University 47/4, 53–115

Snead, R. E. 1966

Recent Morphological Changes along the Coast of West Pakistan. Annals of the Association of American Geographers 57/3, 550–565

Snead, R. E./Frishman S. A. 1968

Origin of Sands on the East Side of the Las Bela Valley, West Pakistan. Geological Society of America Bulletin 79, 1671–1676

Snead, R. E./Erickson, R. 1977

Morphological Changes in the Balakot Region of Pakistan, unpublished manuscript

Stein, M. A. 1929

An Archaeological Tour in Waziristan and Northern Baluchistan. Memoirs of the Archaeological Survey of India 37, Calcutta

Stein, M. A. 1931

An Archaeological Tour in Gedrosia. Memoirs of the Archaeological Survey of India 43, Delhi

Stein, M. A. 1937

Archaeological Reconnaissances in North-Western India and South-Eastern Iran, London

Stein, M. A. 1943a

On Alexander's Route into Gedrosia: An Archaeological Tour in Las Bela. Geographical Journal 102, 5/6, 193–277

Stein, M. A. 1943b,

An Archaeological Tour Along the Ghaggar-Hakra River, Winter 1940-41, Meerut

Tengberg, M. 1999

Crop Husbandry at Miri Qalat Makran, SW Pakistan (4000–2000 B.C.). Vegetation History and Archaeobotany 8/1, 3–12

Tengberg, M./Thiébault, St. 2003

Vegetation History and Wood Exploitation in Pakistani Baluchistan from the Neolithic to the Harappan Period: The Evidence from Charcoal Analysis in Indus Ethnobiology. In: S. A. Weber, W. R. Belcher (eds.), Indus Ethnobiology. New Perspectives from the Field, Lanham, 21–63

Titus, P. (ed.) 1996

Marginality and Modernity. Ethnicity and Change in Post-Colonial Balochistan, Karachi

Tosi, M. 1969

Excavations at Shahr-i Sokhta. Preliminary Report on the Second Campaign. East and West 19/3-4, 283–386

Tosi, M. 1970

A Tomb from Damin and the Problem of the Bampur Sequence in the Third Millennium B.C. East and West 20/1–2, 9–50

Tosi, M. (ed.) 1983

Prehistoric Sistan 1. IsMEO Reports and Memoirs 19, Rome

Tosi, M. 1987

Die Induszivilsation jenseits des indischen Subkontinents. In: M. Jansen/G. Urban (eds.), Vergessene Städte am Indus, Ausstellungskatalog Aachen, Mainz, 119–136

Uesugi, A. 2012

Pottery from Balochistan in Ancient Orient Museum, Tokyo, Part 1: From the late fourth to the third millennia BCE. Bulletin of Ancient Orient Museum XXXII, 1–109

Van Steenbergen, F. 1996

Land, Water and Ethnicity: Social Organization and Resource Management in Irrigated Communities in Balochistan. In: P. Titus (ed.), Marginality and Modernity: Ethnicity and Change in Post-colonial Balochistan, Karachi, 250–272

Vidale, M./Desset, F. 2013

Mahtoutabad I, (Konar Sandal South, Jiroft): Preliminary Evidence of Occupation of a Halil Rud Site in the Early Fourth Millennium BC. In: C. A. Petrie (ed.), Ancient Iran and Its Neighbours. Local Development and Long Range Interactions in the Fourth Millennium BC, Archaeological Monograph Series III, Oxford, 233–252

Wright, R. P. 1984

Technology, Style and Craft Specialization: Spheres of Interaction and Exchange in the Indo-Iranian Borderlands, Third Millennium B.C., Ph. D. thesis, Harvard University, U.M.I. Dissertation Information Service, Cambridge

Wright, R. P. 1995

Fine Ware Traditions at Mehrgarh. In: C. Jarrige, J. -F. Jarrige, R. H. Meadow, G. Quivron (eds.), Mehrgarh. Field Reports 1974–1985. From Neolithic Times to the Indus Civilization 1995, Karachi, 662–667

Wright, R. P. 2010

The Ancient Indus. Urbanism, Economy, and Society, New York

Yule, P. 1995

Silberne Grabbeigaben der Sohr Damb nahe Nal, Pakistan. In: U. Finkbeiner, R. Dittmann, M. Boehmer (eds.), Beiträge zur Kulturgeschichte Vorderasiens. Festschrift für Rainer Michael Boehmer, 691–698

Acknowledgements

We wish to extend our sincerest gratitude and appreciation to the following institutions and persons for their support and contribution to the project and this publication:

Government of Sindh, Sindh Secretariat

Our gratitude is due to the Government of Sindh, Sindh Secretariat, for granting permission to carry out the documentation of the collection and to organise this exhibition:

Sharmila Farouqi, Special Assistant to the Chief Minister Sindh/Minister for Culture & Tourism, Government of Sindh, and Dr. Niaz Ali Abbasi as present Secretary Culture

Qasim Ali Qasim, Director, Directorate of Archaeology & Museums

Dr. Kaleemullah Lashari, former Director, Department for Antiquities

Shakkir Ali Shah, Deputy Director Exploration Branch, Directorate of Archaeology & Museums

Sajeed Hussain Khan, PR to the Special Assistant of the Chief Minister Sindh

Without the custom officers at the Custom House Karachi, the vessels would not be in Karachi. We wish to appreciate the efforts of:

Tariq Hudda, Collector Custom, S.A. Haleem, DEC, seizing officer, Rehan A. Jaffery, S.P.O./DEC and Mahsood Ahmed, S.P.O./DEC

National Museum of Pakistan, Karachi

Muhammad Shah Bukhari, Superintendent and Acting Director of the Museum, greatly supported our work and took care of all administrative issues.

Mazar Mirani, former Director of the Museum, supported our proposal of the project and brought it to a good start.

Ejaz Elahi, Curator Archaeological Section, generously provided access to the stores, for many discussions and his help in finding the best solutions.

Rashid Ali Khan and Attiq Mohammad, Museum Attendants, for their untiring assistance

Fayaz Ahmad Shah, Administration Assistant to Museum Staff, and

M. Yousuf, Officer Superintendant

National Museum of Pakistan, Karachi, Conservation Laboratory

Zubeyr Ahmad Madi, Senior Paper Conservator, for providing us his facilities

Ali Danish, Laboratory Attendant, Farhan Ali and Saerteg Elem, Book Binders, Haroon Rashid, Conservation Assistant.

National Museum of Pakistan, Karachi, Exhibition Facilities

Ali Raza, Cabinet Maker, for his advice and guidance through the local markets Anwar Hussein Khan, Modeller, for his help in acquiring conservation materials Tahir Hassan, Electrician, for his control of all electric issues Nahib Qasim, Museum Attendant, and Aqueel Uddin Ahmad Ghazi, Display Assistant

Exhibition Showcases

The preparation and finishing of the showcases in Karachi proved to be a challenging task. The cabinets could finally be realised thanks to the support of the following people:

Rabia Hassan for her competence and intuition in transforming our ideas into excellent showcases, and her diligence in supervising production.

Riffat Alvi, Gallery Director of the Rangoonwala Centre, for spending much time and her advice in the initial stages

her Gallery Attendant Ali Hassan, and Shakeel, her Cabinet Maker, who produced the first showcases.

Anbrin Naz Qureshi, Gallery Manager of the Indus Valley School of Architecture

Asif Lukmani, Cabinet Maker

We also thank Dr. Asma Ibrahim, Director; Museum of the National Bank of Pakistan, for her advice and time, and for introducing us to various specialists in the wide fields of cabinet production and printing issues.

Catalogue

Kiran Aman, Director, and Tuba Arshad, Assistant, at Markings Publishing for their time, competence and diligence during the printing process of the catalogue under great pressure of time.

Cultural Preservation Program of the German Federal Foreign Office and the German Consulate General in Karachi

The Project 'Lost & Found – Prehistoric Treasures in the National Museum Pakistan in Karachi' would not have been possible without the Cultural Preservation Program of the German Federal Foreign Office and the German Consulate General in Karachi. We are sincerely grateful for the provision of funds from 2013 to 2015, and for the enduring support and advice in a wide array of matters.

At the Cultural Preservation Program of the German Federal Foreign Office:

For their strong support and invaluable advice in administrative issues related to this project and a workshop organized in Berlin in April 2015:

Irmgard Fellner, former Head of Division 602 (Cultural Preservation), German Federal Foreign Office, and Catalina Cullas Skrijinskaia, present Head of Division 602 (Cultural Preservation), German Federal Foreign Office

Renate Reichardt, Cultural Preservation Programs, Maghreb, Maghreb, Asia, Northamerica, Near and Middle East

Maryam Tutakhel-Azimi, Coordination Culture-Political Co-operations

Kirsten Petersen, Cultural Preservation Programs

Silvia Nissen-Hülse, formerly Cultural Preservation Programs, Maghreb, Asia, Northamerica, Near and Middle East Kathleen Burde, Office for Federal Administration

At the German Consulate General, Karachi:

The project was initiated and implemented through the support of Dr. Thilo Klinner, former Consul General, and is now completed with the exhibition under the present Consul General Rainer Schmiedchen, to whom we wish to extend our thank for organising an eventful inauguration.

David Punzelt, Cultural Attaché, took care of the project since its beginning and accompanied it throughout, along with Ali Akhtar and Aisha Abdul Qayyum

Klaus Reyl, Attaché, provided indispensable help in innumerable logistic matters Shirin Ghazali, P.A. to the General Consul, who was always ready to support us, and Shazia Shaikh, at the Administrative Section

Friends and Colleagues

We are very grateful to our friends in Karachi, for their support in so many occasions and long friendships: Dr. Asma Ibrahim and Dr. Kaleemullah Lashari, who not only helped with the present project, but also made possible my work in Baluchistan

Taimur and Patricia Mirza with their intimate knowledge of Baluchistan, who also provided many images to this catalogue

Christa Majid, Shirin, Jehanzeb (†) and Afroze Ghazali for their interest, support and hospitality Yasmeen and Zuhail Lari, President of the Pakistan Heritage Foundation

We also wish express our appreciation to our colleagues from the French Archaeological Missions for their support and advice, for sharing information and providing images from their projects and for writing a thorough summary and interpretation of their work in Makran to this catalogue: Dr. Jean-François Jarrige (†), Catherine Jarrige, Dr. Roland Besenval (†), Dr. Aurore Didier, and Dr. Vincent Marçon.

Project Team in Berlin

It is our pleasure to deeply acknowledge the contributions of the following persons to the catalogue and the exhibition:

Elisa Cortesi, Research Assistant, for diligently recording the objects and taking all the images under often difficult conditions, for effortless investigating the showcase market and supervising production, for keeping control of the drawings and object images during processing, and for her contributions to the catalogue, including the object descriptions.

Carmen Gütschow, Conservator, for carefully restoring the objects to their original shine, sharing her knowledge with the museum staff and her help in putting the exhibition up.

Drawings, vectorisation, and mountings: Andrea Gubisch, Solveig Kemsies, Mada Saleh, and Astrid Lange Image Processing: Sandra Grabowski and Hans D. Beyer for amazingly improved the pictures published in the catalogue.

Text editing: Dr. Daniel Lau, Susanna Wittmann and Dr. Thomas Urban, who were always ready to take over, for their diligent and fast editing.

Language editing: Julia Böttcher for always promptly, swiftly and thoughtfully improving the texts.

Layout: Ina Beyer and Dr. Thomas Urban for developing the design and realising the layout under great time pressure with enthusiasm and endurance.

Museum for Islamic Art, National Museums Berlin

With many thanks we acknowledge the support of our colleagues in the museum in Berlin during the organisation of the workshop, the compilation of the catalogue, and technical issues:

Yelka Kant, Marna Schneider, Svenja Budziak, Sara Moini and Viktor Denninger,

Claudia Poerschmann and Dorte Riemenschneider

We would like to extend our appreciation to Ines Hasse and Doreen Siegert, SPK, for handling the financial and administrative matters of the project.

Further Acknowledgements

I would like to take the opportunity to thank all institutions and team members who supported the explorations and excavation in Baluchistan carried out between 1996 and 2007 by the Joint German-Pakistani Archaeological Mission to Kalat: The Department of Monuments and Sites, Federal Government, Headoffice and Exploration Branch, particularly Niaz Rasool, Saidur Rahman, Saleem ul-Haq, Mohammad Khan Khattak, Dr. Asma Ibrahim, Shakkir Ali Shah, Tahir Saeed, the Home Secretariat Baluchistan, the German Archaeological Institute, Eurasia Department (2001–2008), and the Cultural Preservation Program of the German Federal Foreign Office and the Deutsche Forschungsgemeinschaft for providing the funds for these projects, and LASMO/ENI who provided crucial logistic support in the remote areas between 1996 and 2000. Without the support of the people and the teams, who accompanied me throughout and too many to name them here, this work would not have been possible. We deeply regret that St. Langer could not live to complete her studies.

Personal Thanks

With great gratitude I acknowledge the unconditioned support of Thomas Urban throughout the emergence of this book and the endless amount of time and energy he invested in making it happen. Without his efforts, it would not have seen the light of the day. I also apologize to family and friends who were badly neglected over the past months.

Ute Franke

I would like to express my special thanks to Klaus Reyl for supporting and always helping me, especially in the very stressful final moments. A special thought also for Jehanzeb Ghazali for his great interest and curiosity, we miss you.

Elisa Cortesi

Photo and Figure Credits

All photographs of objects in the museum collection were made by E. Cortesi

- (© Joint German-Pakistani Archaeological Mission to Kalat), unless referenced below:
- S. Bailey (wiki commons):

B3 III. 1

G. F. Dales:

8.20;21;25;26

U. Franke (© Joint German-Pakistani Archaeological Mission to Kalat)

U. Franke/Th. Urban (© Joint German-Pakistani Archaeological Mission to Kalat)

2.1 * 4.1

© French Archaeological Mission to Makran:

© French Archaeological Mission to Pakistan:

C. Gütschow (© Joint German-Pakistani Archaeological Mission to Kalat):

St. Langer (© Joint German-Pakistani Archaeological Mission to Kalat):

10.1

T. Mirza:

M. Jansen/RWTH Aachen, © Mohenjo Daro Research Project:

12.1;2

O. Schorr:

3.0;10

Th. Urban (© Joint German-Pakistani Archaeological Mission to Kalat):

B7.3;7

Imprint

Editors

Ute Franke, Elisa Cortesi

Authors of the catalogue entries

Elisa Cortesi, Ute Franke, Aurore Didier, Benjamin Mutin

Editing and proof-reading

Daniel Lau, Susanna Wittmann, Ute Franke, Elisa Cortesi, Thomas Urban

Graphic design and layout

Ina Beyer, Thomas Urban

English proof-reading

Julia Böttcher

Photo Processing

Sandra Grabowski, Hans D. Beyer

Reproductions

Hans D. Beyer

Printing and binding

Markings, Karachi

Exhibition

Conception and Management

Ute Franke

Exhibition Organisation

Ute Franke, Elisa Cortesi

Exhibition Cabinets

Rabia Hassan

Conservation

Carmen Gütschow

Exhibition Graphics

Astrid Lange

Exhibition Texts

Ute Franke

 2015 Staatliche Museen zu Berlin All rights reserved
 Printed with funds from the German Federal Foreign Office, Division 602

ISBN 978-3-00-051309-1

Printed in Pakistan