

Argilliturbation and Site Formation Processes in East Africa: the case of Nadung'a 4, West-Turkana.

Arnaud Lenoble, Jean-Jacques Tiercelin, Anne Delagnes

▶ To cite this version:

Arnaud Lenoble, Jean-Jacques Tiercelin, Anne Delagnes. Argilliturbation and Site Formation Processes in East Africa: the case of Nadung'a 4, West-Turkana.. Developing International Geoarchaeology Conference, Oct 2005, Saint-John, Canada. halshs-03149678

HAL Id: halshs-03149678 https://shs.hal.science/halshs-03149678

Submitted on 23 Feb 2021

HAL is a multi-disciplinary open access archive for the deposit and dissemination of scientific research documents, whether they are published or not. The documents may come from teaching and research institutions in France or abroad, or from public or private research centers.

L'archive ouverte pluridisciplinaire **HAL**, est destinée au dépôt et à la diffusion de documents scientifiques de niveau recherche, publiés ou non, émanant des établissements d'enseignement et de recherche français ou étrangers, des laboratoires publics ou privés.

Argiliturbation and Site Formation Processes in East Africa: the case of Nadung'a 4

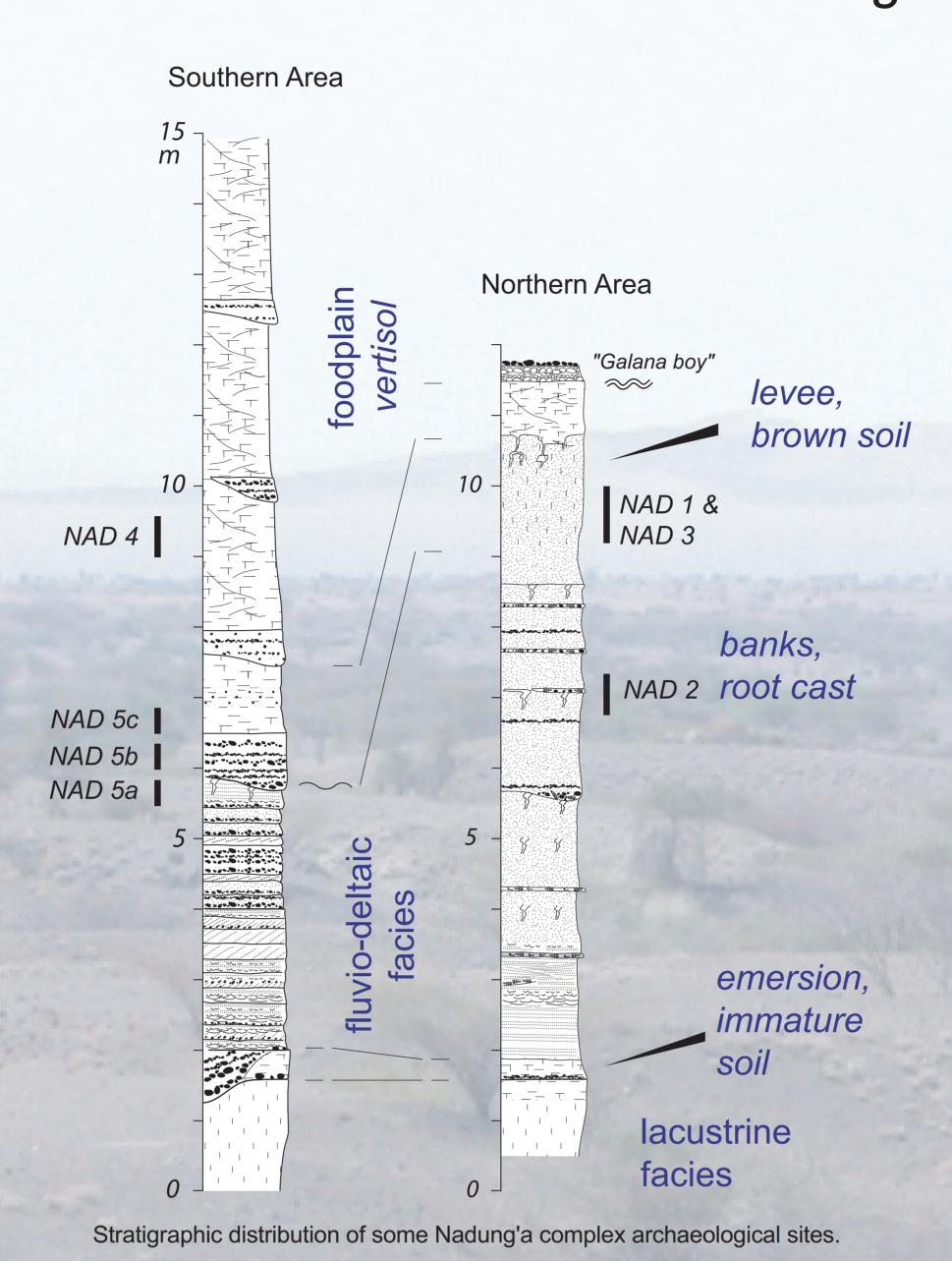
East-African Plio-Pleistocene deposits contains archaeological sites from fluvio-lacustre environment. A number of works allow us to discuss the modifications of assemblages recovered from fluvial channel or banks. In contrast, sites retrieved from floodplain deposits are generally assumed to be well preserved and few studies have addressed site formation processes in such environments. The site of Nadung'a 4 has yielded detailed data concerning typical modifications in this environment.

pleistocene deposits mio-pliocene deposits Loperot 🥊

Plio-pleistocenes outcrops in the lake Turkana area and site situation

The site

Nachukui formation deposits are located on the west side of lake Turkana and have a cumulative thickness of 712 m for the period 4-0,7 million years. Paleolithic sites are discovered along modern ephemeral stream eroding these deposits. In the Nadung'a stream area are retrieved the more recent sites of the formation (ca 0,7 Mya). Presently, a dozen sites are known from different lithofacies. A surface measuring 53 m2 has been excavated at the site 4 of the Nadung'a complex, and an assemblage of 6800 lithic artifacts recovered. The majority of the assemblage consists of flakes and cores produced by a discoid reduction method. Formal tools are represented by notches and denticulates. A few heavy duty tools (e. g. worked pebbles, and hammerstones) complete assemblage. Faunal remains are equally present and consist in a partial carcass of an elephant.

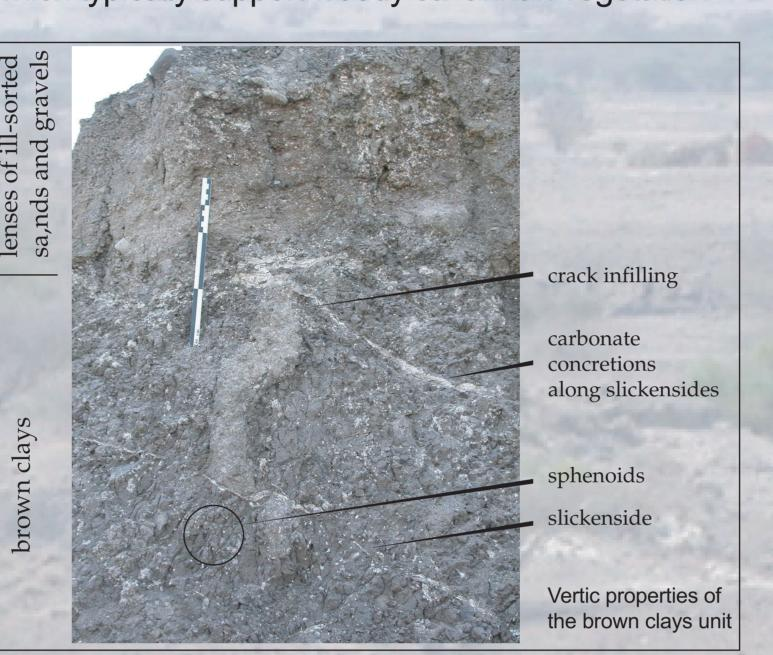


3) Artifacts distribution:

Sedimentological data

The one meter thick archaeological level is contained in a unit of brown clays including lenses of ill-sorted sands and gravels. These deposits are interpreted as an ancient mud flat crosscut by small streams and regularly swamped during the seasonal floods of the lake or tributaries. Noteworthy features of the clays are prismatic structure, slickensides and cracks filled with sands indicative of a vertisol type paleosol. In thin sections, crack infilling and cross-striated b-fabric support this

The thickness of the deposits and the superposition of features associated with initially distinct horizons indicate a cumulative soil. Present-day examples of this type of soil are encountered in low topographical positions, such as floodplains, in semi-arid regions with an alternation of long dry seasons and short pluvial events, which typically support woody savannah vegetation.



Vertisol pedogenesis is typical of wet/dry tropical climates with soil swelling upon wetting and shrinking when dried. If well expressed, the profile is constituted by a top organic-mineral horizon under which is the horizon characterized by wedge-shaped parallel aggregates (sphenoids) and cracks during dry conditions. Glossy striated surfaces (slickensides) occur in the underlying horizon.

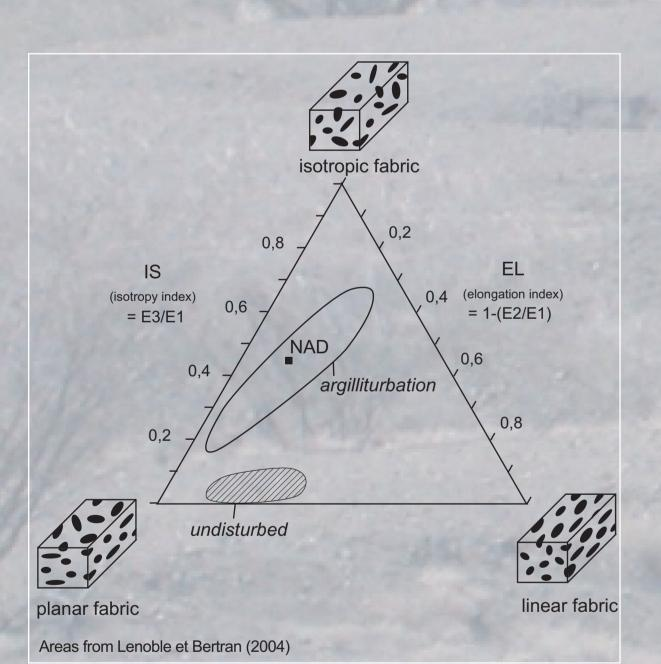
Micro-relief in such soils is known as gilgaï, i. e. microknolls and micro-depressions more or less regularly arranged with a diameter generally measuring a few meters. To the micro-lows on the landscape correspond

> a "bowl-shaped" arrangement of the slickensides and the sphenoids.

⇒ Under Tropics, floodplain deposits commonly support a vertisol pedogenesis. It is this reason that argilliturbation is likely to disturb sites in this context. In East Africa, a significant number of archaeological sites are found in deposits vertic properties: Lokalelei 1, Kokiselei 4, Gona - OGS7, etc.

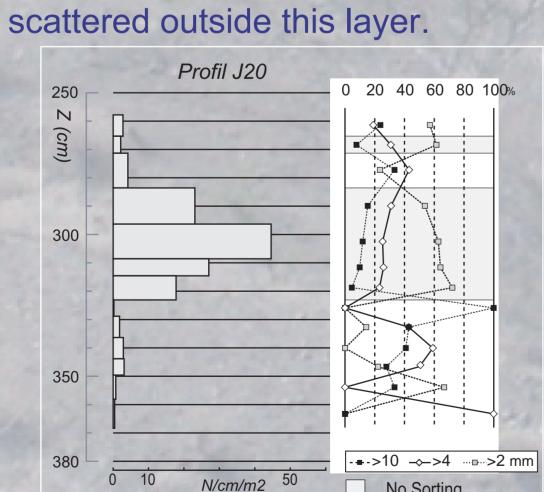
Archaeological data

Excavations provide several lines of evidences for determining the role of natural site formation processes:




1) Orientation and dip: the orientation and dip measurements of mapped artifacts in Benn's diagram indicate that Nadung'a 4 is typical of archaeological sites disturbed by argilliturbation.

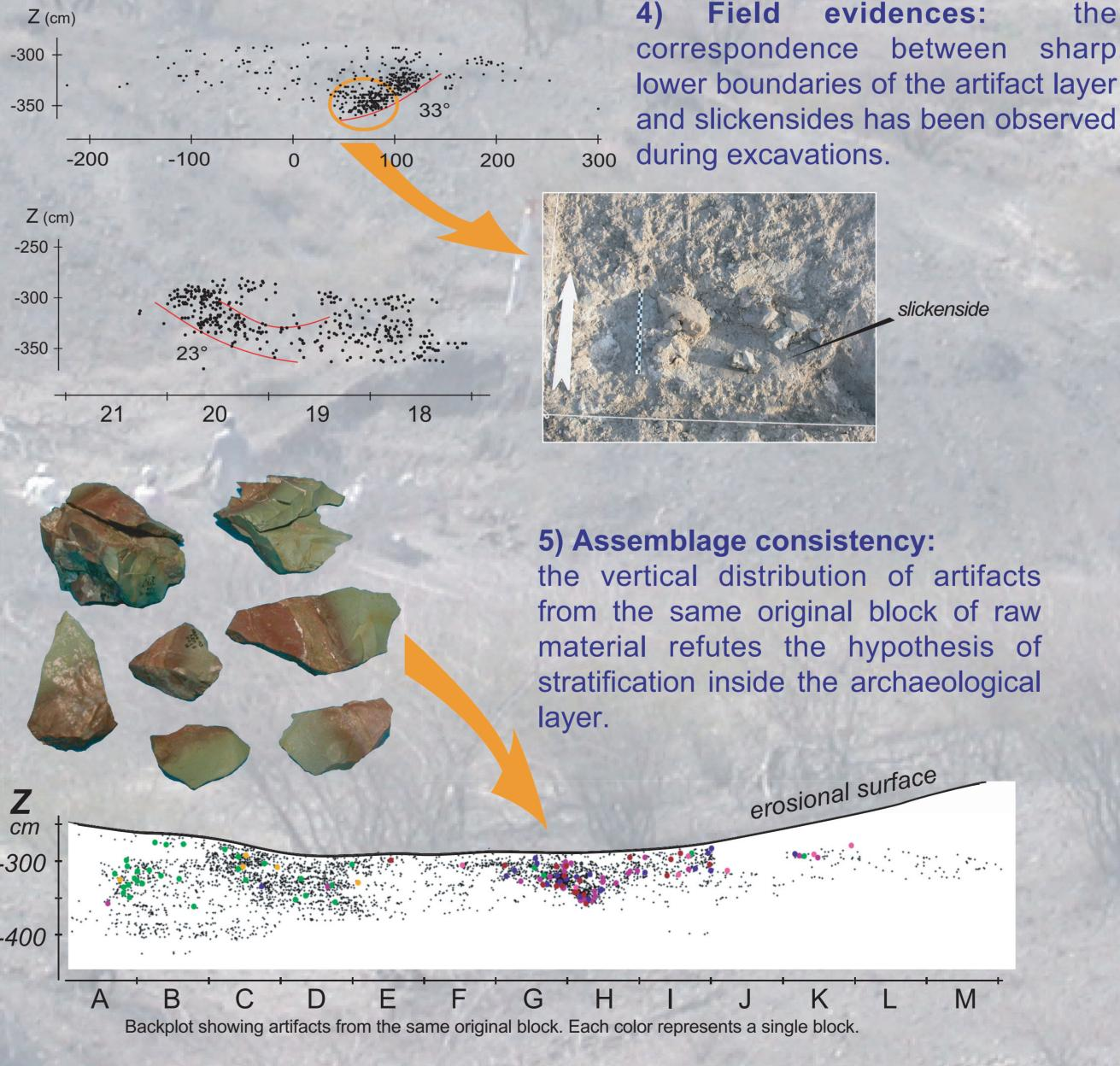
2) Vertical size sorting: vertical displays of artifact density show a gaussian distribution where the greatest part of the assemblage is included in a 0,4 meter-thick layer. This indicates an origin from a single archaeological level. Size artifacts proportions compared to those produced by experiments point out no sorting for this richest layer and sorting for the debris



⇒ All of these data support the interpretation that a single archaeological level was modified by argilliturbation. Sliding along slickensides was the main cause of this disturbance.



two main highly concentrated areas artifacts. The southernmost one is less concentrated and presents a polygonal network. On vertical backplots, the archaeological layer is thicker in the southern part of the site. Low density areas in the centers of the polygons appear as depressions with well-defined lower boundaries. These slanted outlines explain the undulating appearance of the archaeological layer. Their shape and distribution are similar to those of the slickensides associated with a bowl structure in the lower horizon of a vertisol.



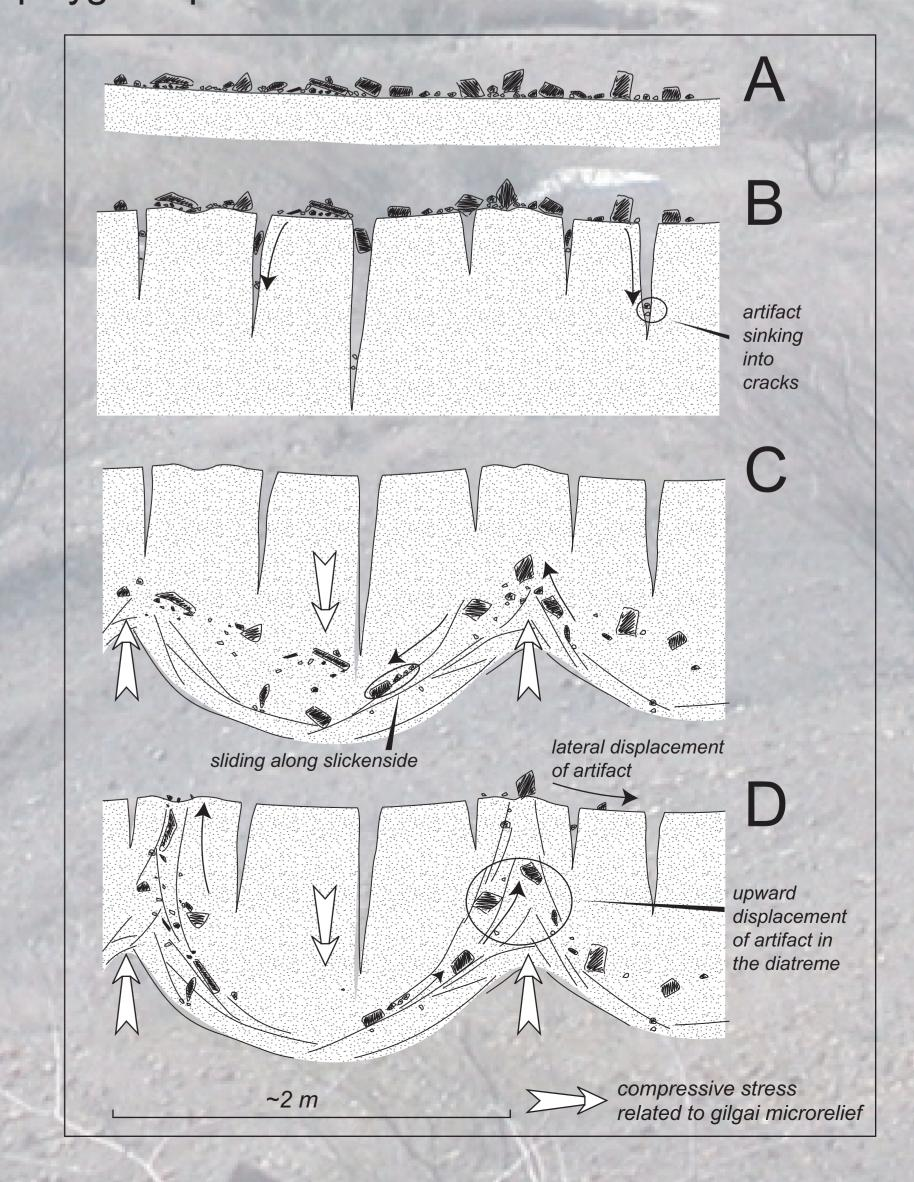
Discussion

Soil profile and Bowl Structure in Vertisol,

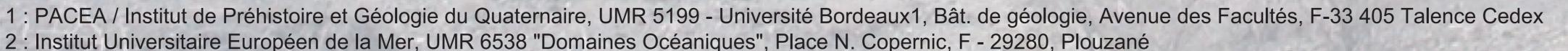
adapted from Eswaran et Cook 1989.

Diatreme

Argilliturbation affected artifact distributions are typically interpreted as the result of sinking into desiccation cracks. Distributions at Nadung'a 4 cannot be explained in this way. Thus, we propose a new model of perturbation by argilliturbation. Our model stresses the role of sliding along slickenside and their related bowl shaped structure. This model can explain the upward and downward movement of artifacts, as well as the polygonal pattern of artifact distribution.



A. Lenoble¹, J.-J. Tiercelin², A. Delagnes¹



Thanks: Nadung'a 4 excavations are part of the West Turkana Archaeological Project led by H. Roche. Funds for the geoarchaeological study has been provided by the Fyssen project "L'évolution des comportements techno-économiques des Homo erectus aux environs de 700 000 ans en Afrique de l'Est " conducted by A. Delagnes and by the French Prehistoric Mission in Kenya run by H. Roche. I thank W. Banks for his help in improving the translation.



