

Enlightening the darkness: The potential of charcoal analysis for the study of vegetation dynamics and relative exploitation at Krania during the Iron Age Greece

Lou Godefroy, Aurélie Salavert, Evi Margaritis

▶ To cite this version:

Lou Godefroy, Aurélie Salavert, Evi Margaritis. Enlightening the darkness: The potential of charcoal analysis for the study of vegetation dynamics and relative exploitation at Krania during the Iron Age Greece. Quaternary International, 2023, 659, pp.24-33. 10.1016/j.quaint.2022.08.002 . halshs-04353140

HAL Id: halshs-04353140 https://shs.hal.science/halshs-04353140v1

Submitted on 23 Feb 2024 $\,$

HAL is a multi-disciplinary open access archive for the deposit and dissemination of scientific research documents, whether they are published or not. The documents may come from teaching and research institutions in France or abroad, or from public or private research centers. L'archive ouverte pluridisciplinaire **HAL**, est destinée au dépôt et à la diffusion de documents scientifiques de niveau recherche, publiés ou non, émanant des établissements d'enseignement et de recherche français ou étrangers, des laboratoires publics ou privés.

- 1 Enlightening the darkness: The potential of charcoal analysis for the study of vegetation
- 2 dynamics and relative exploitation at Krania during the Iron Age Greece
- 3 4
- 5 Lou Godefroy^{a,b,*}, Aurélie Salavert^b, Evi Margaritis^c
- 6 ^a Vrije Universiteit Amsterdam, Netherlands
- 7 ^b Unité Mixte de Recherche (UMR) Archéozoologie, Archéobotanique: Sociétés,
- 8 Pratiques et Environnements, Muséum National d'Histoire Naturelle (MNHN), Centre
- 9 National de Recherche Scientifique (CNRS), Alliance Sorbonne Université, Paris, France
- ^c Science and Technology in Archaeology and Culture Research Center, The Cyprus
- 11 Institute Nicosia, Cyprus
- 12
- 13 * Corresponding author.
- 14 E-mail address: l.godefroy@vu.nl (L. Godefroy).
- 15

16 Abstract:

17

18 In the framework of the NWO project "What went into the melting pot? Land-use,

- 19 agriculture, and craft production as indicators for the contributions of Greek migrants and
- 20 local inhabitants to the so-called Greek colonization in Italy (ca. 850-550 BC)", science-
- based methods are employed to analyze and compare the organization of subsistence
- 22 strategies in the Greek motherland and in the indigenous and colonial milieus of Italy
- (Crielaard et al. 2020). As a part of the subproject 'Flora & Fauna', which focuses on
 farming practices, subsistence strategies and surplus production, Iron Age material from
- the settlement of Krania in the Pieria region of Greece was analyzed. The site was
- excavated in 2001 and revealed occupation phases from the 3rd millennium BC to the
- Hellenistic period. The amount of ceramics recovered demonstrates the importance of
- trade with the rest of Greece, in particular Corinth, providing evidence for long-standing
- 29 contacts and networks. Two pit structures contained a high concentration of material,
- 30 notably charcoal and ceramics dating to the $9^{th}-8^{th}$ centuries BC. This material constitutes
- an interesting case study in itself but also as a regional *comparandum* with other Greek
- 32 assemblages. This paper discusses how anthracological analysis can contribute to our
- 33 understanding of human-environment interactions, anthropogenic practices and
- 34 environmental management.
- 35

36 Keywords: Anthracology; Greek colonization; Iron Age; Ancient Greece; Macedonia;

- 37 Krania
- 38
- 39 1. Introduction and background
- 40

41 During the transition from the Bronze Age to the Iron Age, a decrease in regional contact

- 42 is noticeable in Greece. Archaeological evidences such as craft production, pottery and
- 43 jewellery attest some contact between the South and the North regions (Gimatzidis et al.
- 44 2018, Gimatzidis 2020). However, during the 9th century BC, signs in the recovery of
- 45 regional exchange are noticeable, suggesting an increase of contact between the Southern
- 46 Aegean, Italy and the Northern Aegean (Broodbank 2013). In this new dynamic period,

basin. Among the reasons for this migration were the favourable opportunities for 48 economic and social expansion, permitted by territories that were not prior occupied by 49 Greek communities. The necessity to adapt to new lands and develop relevant practices, 50 raises the question of the migrants' ability to manage within new environments and carry 51 out different agricultural practices. However, agriculture and exploitation of natural 52 resources have not been included in the present debate about the so-called Greek 53 colonization movement, despite the fact that studying its organization during the initial 54 phase of the Greek migrations to Southern Italy is an important aspect when approaching 55 these ancient communities (Renfrew 1972, Foxhall 1995, 2015). Over the last decades, 56 agricultural practices and subsistence economies were generally not considered to be a 57 58 decisive factor in understanding the social, political, and economic aspects of these 59 ancient communities. 60 Examining subsistence helps us to better understand the level and degree of interactions between indigenous and allochthonous populations. It also permits to evaluate 61 chronological and spatial continuities or discontinuities in economic activities. Finally, it 62 allows us to detect Greek influences in autochthonous settlements and vice-versa as it 63 directly affects the primary and fundamental stages of the development of societies 64 (Crielaard and al. 2020). The confrontation of subsistence regimes and strategies over time 65 and space in Greece and Southern Italy is a complex approach that needs to be considered 66 stepwise. Three different geographical scales are defined in the frame of the 67 'Flora&Fauna' project: microscale (site level and case studies), macroscale (results from 68 the case studies in a broader spatial, diachronic and cultural contexts) and megascale 69 (confrontation of the macroscales observations). 70 Unfortunately, limited archaeobotanical evidence has hampered the understanding of the 71 socio-economic role of primary goods. Although the study of macroremains has helped to 72 counterbalance this lack of knowledge, anthracology can be applied, especially to 73 approach landscape reconstructions and their related land use. Although charcoal is 74 collected more frequently in excavations these days, anthracology applied to the 1st 75 millennium BC is still developing in Greece and the material is usually kept in storage and 76 seldomly studied (Lentjes 2015). Only four settlements have been analysed thus far for 77 Iron Age Greece: Delphi (Renault-Miskovsky and Thiébault 1997), Plakari (Lentjes 78 2015), Corinth (Bookidis et al. 1999), and Krania (in this connection, the island of Crete is 79 not considered due to its strong ecological and cultural differences with the rest of 80 Greece). A fair amount of palynological work in Greece has been applied to prehistoric 81 contexts but few of these are specifically aimed at reconstructing the direct environment of 82 ancient settlements (Lentjes 2015). While it is perilous to reconstruct the natural 83 environment of settlements based solely on charcoal datasets without including other 84 85 proxy data such as pollen, charcoal analyses can provide interesting insights for landscape reconstructions and their related land use. Through charcoal analyses, it is possible to 86 obtain an idea of the local signal of the vegetation as well as to make an estimation of 87 species selection, woodcutting, and/or clearance practices (Chabal et al. 1999, Asouti and 88 Austin 2005, Chabal and Kabukcu 2021). This paper focuses on the local environment of 89 the Krania settlement. Krania's charcoal represent a part of the microscale approach 90 within the "Flora&Fauna" project. This original study, by allowing us to examine the use 91 of wood ressources in the local environment of the settlement, constitutes an important 92

migrants from the Aegean started to settle along the shores of the entire Mediterranean

47

- 93 case study, independent on its own, but also significant to enrich macro- and megascales
- corpus. Combining charcoal assemblages with the pollen record allows us to determine
- various aspects of the ecological milieu (open areas, potential fruit growing strategies,
- landscape reconstructions, land use and resource accessibility, Lentjes 2015). Through
- 97 this, we can create a more complete picture of the exploitation strategies in Iron Age
- 98 Greece.99
- 100 2.The Site of Krania
- 101
- 102 2.1. Location and environmental setting of the area
- 103
- 104 The environmental background of the studied area significantly determines the taxa
- 105 distribution and availability, influencing the potential character of woodland management
- and cultivation practices (Shackleton and Prins 1992, Delhon 2021). This is true for todayas well as for the past.
- 108 The Pieria region, situated in the southern part of Macedonia (fig. 1), is surrounded by the
- Aliakmon River to the north and the Peneios River delta in the south (Hammond 1972,
- 110 123; Margaritis 2005, 66).
- 111 The plain of Kateríni, opening to the Aegean Sea on the east, is one of the largest and most
- 112 fertile areas of Greece and forms the center of Pieria. In the area along the Thermaic Gulf,
- a narrow coastal strip separates the Pieria and the Olympus massif from the Aegean. The
- site of Krania is located in the lowland of Pieria, in a fertile passage connecting
- 115 Macedonia with Thessaly. The inland part of Pieria is a terraced land, deeply cut by many
- streams, with passes connecting the lowlands and the mountainous areas (Poulaki 2013,
- 117 21; Margaritis 2005, 67).
- 118 The temperatures in this region are generally lower than the typical Mediterranean climate
- that easily goes beyond 35°C in summer (Polunin 1987; King et al. 1997). The mean
- 120 annual rainfall is between 500-750 mm (Semple 1932, 86; Anathasiadis 1975; Polunin 1087, 12: Morgoritic 2005, 67)
- 121 1987, 13; Margaritis 2005, 67).
- 122 The foothills of Mount Olympus, where Pieria is located, are composed of marls, schists,
- volcanic lavas, and other rocks (Polunin 1987, 2; Margaritis 2005, 67; Gerasimidis et al.
- 124 2008). The main types of vegetation in the Balkan Peninsula are divided according to
- altitude zones: lowlands and hills (app. 0-700m), montane forests (app.700-1700 m), sub-
- alpine and alpine (app. 1700-3000m). The studied site lies within the lowland zone where
- 127 Mediterranean plant communities are dominant, characterized by the prevalence of
- evergreen trees, shrubs and small aromatic shrubs (Strid 1980, Polunin 1987). Various
- halophyte and psammophyte species can be found near the sea and stands of *Platanus*
- 130 *orientalis, Salix* sp. and *Populus alba* characterized the foreshores. *Quercus coccifera, Q.*
- 131 ilex, Q. pubescens, Q. trojana, Cistus, Juniperus oxycedrus, Laurus, Cercis siliquastrum,
- 132 Acer campestre, A. monspessulanum, A. sempervirens, Rhamnus alaternus, Carpinus
- 133 *orientalis, Fraxinus angustifolia, F. ornus, Cornus, Pistacia, Arbutus unedo, A.*
- *andrachne*, etc. are representative of macchie environment, characterized with hard leaf
- evergreen shrubs in near-coastal areas. Phrygana is also represented with *Quercus ilex*,
- 136 *Cistus, Rhamnus, Olea* and *Pistacia*. Transitional and central European plant communities
- are found in association with Mediterranean sclerophyllous forests at an average altitude
- 138 of 200-300 m. *Quercion ilicis* can be associatiated with *Quercus ilex*, *Q. coccifera*, *Pinus*

139 brutia, P. halepensis (Anathasiadis 1975, Dimopoulos et al. 2013). Dense scrub forests 140 are composed of Crataegus monogyna, Rosa canina and Vitex agnus-castus (Anathasiadis 1975). Olea europaea var. oleaster, Fraxinus oxycarpa and Alnus glutinosa are notably 141 found around the swampy areas near Litochoro (Anathasiadis 1975). At higher altitude, up 142 to 400 to 700 m. a.s.l., mixed deciduous forests with notably ostryo-carpinion associations 143 are represented. Throughout river valleys and flood plains from the coastal hills evergreen 144 woods are replaced by Platanus orientalis, Alnus glutinosa, Populus alba, P. nigra, Salix 145 alba, S. amplexicaulis, S. eleagnos, S. fragilis, S. rubens, S. triandra, Rhamnus alaternus 146 etc. At higher altitude, other associations are present, such as Buxetum sempervirentis 147 involving Quercus coccifera, Q. pubescens, Q. conferta, Carpinus orientalis, Pistacia 148 terebinthus, Cotinus coggygria, Fraxinus ornus, Colutea arborescens, Acer 149 monspessulanum, Ostrya carpinifolia, Salvia argentea, Campanula sprunerana, 150 Parietaria officinalis, etc. Forming the high mountain vegetation, Quercetalia pubsecentis 151 and Quercion conferta are present, with Q. pubescens, Q. conferta, Q. petraea, Acer 152 153 campestre, A. hyrcanum, Juniperus oxycedrus, Corylus avellana, Sorbus torminalis, Ostrya carpinifolia, Carpinus betulus, Rhamnus fallax, that form notably small bushes. 154 Other associations, such as Fagetalia forests, Pinion heldreichii, Abieton cephalonicae, 155 Fagion moesiacae are distributed in the surrounding of Mount Olympus (Anathasiadis 156 1975). The present-day vegetation in the vicinity of the settlement has been highly 157 influenced by anthropogenic activities, causing rapid changes in vegetation structure and 158 composition. The anthracological remains can be perceived as remnants of the ancient 159 vegetation, from both regional and local hotspots that still comprise a high tree richness 160 (including 146 native including endemics, Quézel and Médail 2003, Médail 2008, Médail 161 et al. 2019). 162 163

103

164

166

165 2.2. Archaeological background of Krania – ancient *Irakleon*

167 The settlement of Krania was excavated in 2001 under the direction of E. Poulaki-Pandermali, under the auspices of the Euphorate of Antiquities of Pieria, as part of the 168 construction work for the new Athens-Thessaloniki railway. The site is situated at the 169 northern foothill of Platamon Hill, 200 meters from the sea and at 10 meters above sea 170 level (Margaritis 2007). Its particular location, on the lower Olympus, provides Krania 171 with a strategic position above the Tempi valley (Poulaki 2003). Krania was likely a part 172 of the harbor district of the ancient city of Irakleon (Poulaki 2001; Margaritis 2007). 173 Studies of the stratigraphy and archaeological finds revealed a discontinuous 174

occupation from the 3rd millennium BC to the 4th century AD, with several phases of 175 destruction. A Bronze Age monumental peribolos (stone enclosure) was destroyed by a 176 fire during the Early Iron Age. The settlement was destroyed again during the 8th century 177 BC and covered by a homogeneous layer of destruction. Habitation consisted of 178 179 orthogonal buildings, terraces, and peribolos walls, as well as apsidal buildings. Within these, finds relating to the daily life were preserved such as domestic utensils, loom 180 weights, and vessels used for various purposes, in addition to animal bones and clams (fig. 181 182 2,3).

- 183 The archaeobotanical material, both seeds and charcoal, are dated to the 9^{th} and 8^{th}
- 184 centuries BC, i.e., towards the end of the site's Iron Age occupation. The samples come
- 185 from two structures that were part of the habitation area on the slope of the hill. The first
- pit, Pit A (approx. 2 m x 1.5 m in size and one meter in depth), contained large amounts of
- 187 amphorae and other storage vessels that were in situ but broken. Charred plant remains
- and charcoals were visible on these fragments. Pit B, which is larger than Pit A and
- ellipsoid in shape, had off-white coating and contained vessels as well as two storage
- amphorae next to a brazier, an iron axe, nails, and other types of vases (Poulaki 2001;Margaritis 2007). The two pits do not seem to be connected to any building. The pottery
- Margaritis 2007). The two pits do not seem to be connected to any building. The potteryfragments are characteristic of Corinthian production and suggests contacts and potential
- 192 Indegments are characteristic of Communal production and suggests contacts and potential 193 trade between the inhabitants of Krania and areas in the Southern Aegean. In addition to
- these Corinthian imports, there is pottery that belongs to the Thessalo-Euboean *koine*(Poulaki-Pantermali 2013).
- 196 The two pits have yielded one of the largest assemblages of plant macroremains in Early
- 197 Iron Age Greece with the presence of *Sesamum indicum* which suggests long distance
- trades with the Eastern Mediterranean (Godefroy and Margaritis, in preparation).
- 199 Following up on E. Margaritis' preliminary analysis of 2007, for the present study almost
- 200 10 000 macroremains were analyzed (Godefroy and Margaritis, in preparation). Based on
- 201 field information and preliminary archaeobotanical analysis, it appears that the mode and
- type of filling is different between the two pits. Pit A is interpreted as a burned
- 203 underground grain storage structure, while pit B could be a detrital pit composed of
- various episodes of domestic refuse (Margaritis 2017, 684). Moreover, the assemblages
 are unique since they provide solid evidence for the exploitation of the settlement's local
- 206 environment.
- 207 208
- 209 3. Material and method
- 210

211 The two studied pits were sampled for organic remains. The volume of soil collected for

- 212 pit B was between 12-18 liters. In Pit A, the deposit consisted of large quantities of
- charred plant remains, visible during the excavation, for a minimum of 86 liters
- 214 (Margaritis 2017, 124). Each pit has been sampled using the same method: the filling has
- been subsampled and documented according to the type of material and deposition units.
- The sediment samples from the site were processed by E. Margaritis with the help of a
- flotation machine. The sieves used during flotation were of two mesh sizes: 1 mm for the
- coarse flot and 300µ for the fine flot. The riddle retaining the 'heavy residue' of thesamples was of 1mm mesh size.
- In the laboratory, charcoal were separated from the rest of the organic fraction using a 4
- 221 mm sieve which enabled isolation of the biggest fractions from the rest. The pieces bigger
- than 4 mm were then identified under an Olympus BX51M microscope with a
- 223 magnification of 50x-500x. For the identification, anatomic criteria were used and
- compared with atlas (Jacquiot 1955, Schweingruber 1990, fig. 4) and the charcoal
- reference collection of the AASPE laboratory at the National Museum of Natural History
- 226 in Paris. The wood charcoal recovered at Krania were well preserved, although there was a
- 227 high rate of fragmentation. The charcoal fragments were individually counted.
- 228

- 4. Results
- 230
- 231 4.1. General remarks
- 232

A total of 269 fragments were analyzed to obtain a representative picture of Krania's past
environment. The archaeological study of the pits is not complete and therefore, not all
charcoal samples could be linked to the stratigraphical data. Of 123 samples, 83 were

further analyzed because of their correspondence with stratigraphic descriptions.

- However, of these 83 samples, only 12 samples with charcoal remains could be linked to
- either Pit A or Pit B.
- 239

240 4.2. Pit A

A total of 11 charcoal samples and 197 fragments were analyzed, which constituted the 241 242 biggest dataset of the two structures. Fourteen taxa were identified. The pit assemblage is dominated by oak (Quercus spp., 25%), including deciduous and evergreen types, as well 243 as pine (Pinus spp., 24 %, tab. 1). Pinus cf. sylvestris/nigra has been identified based on 244 fenestriform pits and dentate tracheid walls present in the cross-fields. In addition, P. cf. 245 peuce was discriminated based on the small areolate punctuation on the tracheid walls in 246 the final wood, on the presence of two pits per cross-fields but also on its prevalence in 247 Macedonia since no anatomic distinction can be observed between P. cembra, P. peuce 248 and P. strobus (Jacquiot 1955, Shwreingruber 1990). Both taxa (Quercus spp., and Pinus 249 spp.) are present in most of the samples collected from this pit. The secondary taxa are 250 olive (Olea europaea), ash (Fraxinus), maple (Acer), and Cornus/Cornus mas (between 5 251 and 15% each). Cornelian cherry (Cornus mas) was identified thanks to its characteristic 252 anatomical criteria, such as less distinct growth ring boundaries, fewer pores, and thicker-253 254 walled fibre tracheids in comparison to common dogwood (Cornus sanguinea). Regarding 255 *Cornus*, the remains are from one sole sample, suggesting an overrepresentation of the 256 fragments for this taxa in this pit. The distribution of other secondary taxa is overall homogeneous in this structure, found together with a concentration of pottery. Finally, 257 plane (Platanus), Phillyrea/buckthorn (Phillyrea/Rhamnus), common hornbeam 258 (Carpinus), Cercis, strawberry tree (Arbutus unedo) and alder (Alnus) constitute between 259 4 and 0.5 % of the assemblage. 260

- 261
- 262 4.3. Pit B

263

264 During the analyses of bag NK280, which was the single documented sample with

charcoal for this structure, 72 pieces of charcoal were studied. Thirteen taxa have been

- identified; the assemblage is dominated by maple (24%), oak (23%) and pine (14%, tab.1).
- 267 The secondary taxa identified are *Cornus/Cornus mas* as well as olive and ash (between 5
- and 9% each). Besides, strawberry tree (*Arbutus unedo*), elm (*Ulmus*),
- 269 *Phillyrea*/buckthorn (*Phillyrea*/*Rhamnus*), *Cercis* and Maloideae were identified each
- between 4 and 1% of the assemblage.
- 271
- 272 4.4. Comparison of the two pits
- 273

274 The comparison of the anthracological assemblages of the two pits must be made with caution. The number of samples and relative wood pieces are higher in Pit A than in Pit B 275 which accompany the highest range of species diversity. In fact, Pit B, is represented by a 276 single sample with a restraint taxa diversity that brings an over representation of some 277 taxa in the assemblage. For example, in Pit A, Quercus spp. together with Pinus spp. 278 dominate whereas Acer together with Cornus are secondary. For pit B, Acer dominates 279 with Quercus spp. but Pinus spp. is secondary (see relative frequencies in tab. 1). In any 280 case, the similarities between both pits in terms of main taxa and equivalent taxonomical 281 diversity suggest the same filling profile. Furthermore, both pits belong to the same period 282 of Krania's settlement (between 9th and 8th centuries BC). However, the archaeological 283 context might be distinct, the charcoal from the fillings of these two pits may therefore 284 285 have different origins, i.e. construction wood or fuel for Pit A, or exclusively wood from several domestic fires for Pit B. The species diversity in the pit B (n=13) is as diverse as in 286 287 the pit A (n=14) that does not support a possible selection for timber in Pit A. Pit A could have been subject to an accidental fire or sanitation and used in a second time as a detrital 288 accumulation for example. As the charcoal are dispersed within both structures, they can 289 290 correspond to hearth emptying (direct or indirect) and not necessarily correspond to the inner deposit layer of the pits. In both cases, no strict variability is observable from a 291 structure to another, both pits have coherent assemblages, which supports the idea of the 292 293 same exploited forest formation. Thus, the charcoal assemblage of Pit A and pit B can be put together to discuss about the firewood exploitation at Krania during the Iron Age. 294 295

- 296 5. Discussion
- 297

298 5.1. Environment and evidence for woodland management practices around Krania for the 299 Iron Age period

300

301 The charcoal assemblage from Krania consists of 14 different wood taxa from specific forest types (mixed deciduous forest, woodlands and shrubs, grasslands, xeric shrublands 302 etc.), allowing us to examine the use of trees and shrubs in and around the ancient 303 settlement. 304

- 305
- 5.1.1. Ecology, habitat and distribution 306
- 307

308 The assemblage contains three main taxa, including pines (Pinus spp.), oaks (Quercus spp.), and maple (Acer sp.). The first two genus could be found in the vicinity of the 309 settlement, located in the lowlands. At Krania, both deciduous and evergreen oaks are 310 represented and can grow in the same milieu on different soil types and with different 311 slope inclinations. In Greece, they prefer shallow to moderate deep calcareous soils. Nine 312 oak species can occupy the region of Macedonia (Q. cerris, Q. frainetto, Q. itharburensis, 313 Q. petraea, Q. pubescens, Q. robur, Q. trojana, Q. ilex, and Q. coccifera; Dimopoulos et 314 al. 2013). Deciduous taxa prefer low to higher altitudes forests but some oak types can 315 also grow in shrubby macchie (Q. coccifera, Q. pubescens, Q. trojana) or as individual 316 trees in fields (Q. pubescens; Dimopoulos et al. 2013, Strid 1980). Evergreen oak is 317 mostly present as an undergrowth of coniferous woodland in the foothills of Mount 318 Olympus as well as evergreen shrubs in macchie, occasionally forming pure stands. 319

- 320 Considering the local environment of Krania, it is not surprising to have both types
- 321 represented in almost the same proportions. The presence of pine tree within the
- 322 assemblage fits with the dry and warm environment of the settlement. *Pinus nigra*
- 323 characterized the most dominant forest at Mt Olympus (between ca. 500 to 1500m.a.s.l.),
- 324 sometimes found in association with *A. campestre*, as well as it can be found in woodlands
- and shrubs, often forming pure stands especially on dry ridges and slopes (Polunin 1987,
- Dimopoulos et al. 2013). At low altitudes, a gradual transition from macchie to *P. nigra*
- woodland is observable (Strid 1980, Dimopoulos et al. 2013). *Pinus sylvestris* presents the
- same habitat's characteristics but can also form pure or mixed stands with *Fagus*
- *sylvatica*, *Picea abies* and *Betula pendula* (Dimopoulos et al. 2013). Concerning maple,
- the genus is associated to species that develop at higher altitudes such as Field maple (A.
- *campestre*) and Montpellier maple (*A. monspessulanum*), which on average grow from a
 minimum of 200 m.a.s.l. Other species such as Greek maple (*A. heldreichii*) can even
- grow from 900m. a.s.l. (Strid 1980, Banaszczak 2010, Dimopoulos et al. 2013). Regarding
- their current ecological distribution, *Pinus* and *Acer* may occur at a higher altitude than the
- 335 settlement of Krania.
- As secondary taxa, cornelian cherry, is well represented in the assemblage. However, its
- distribution is heterogeneous and has a higher concentration in Pit A, especially in the
- sample NK185. It generally grows in altitudes between 200 to 1000 m. on slopes and
- 339 forest edges, in mixed deciduous forests with oak and hornbeam (Strid 1980, Dimopoulos
- 340 et al. 2013, Scheppelmann 2017).
- 341 The other taxa that represent a minority within the corpus follow the same tendencies in
- terms of altitude, with an average ecological distribution around 200-300 m.a.s.l.
- 343 However, some taxa correspond to species that are also present in lower altitude
- environments. *Cercis* sp., *Arbutus unedo*, *Platanus orientalis*, *Rhamnus saxatilis* or *Ulmus minor* usually grow in coastal plain environments.
- 346
- Krania's location and environs is characterized via the anthracological material by mostly
 low and mid-high altitude species. The anthracological data coincide with species that can
 grow at altitudes that correspond to the near environment of the settlement, mostly below
- 350 600m. a.s.l. The principal plant community is characterized by woodland and shrub type
- 351 (average altitude from 400 up to 1500 m. with lowest at 200m and highest up to 2200m),
- as maple (Acer spp.), hornbeam (Carpinus spp.), Cornus spp., ashes (Fraxinus spp.), pine
- trees (Pinus spp.), oriental plane (Platanus orientalis), poplars (Populus spp.), Salix spp.,
- oaks (*Quercus* spp.). *Olea europaea* can also be found in this habitat, especially in dry
- 355 rocky slopes.
- 356 Mixed deciduous forest with oaks (*Quercus* spp.), oriental hornbeam (*Carpinus*
- 357 *orientalis*), ashes (*Fraxinus* spp.), and elms (*Ulmus* spp.) characterized the second main
- habitat with minimum altitude of 100m. up to 2200 m. for certain species (Stride 1980,
- Dimopoulos et al. 2013, Scheppelmann 2017). While they can be part of different
- 360 syntaxonomy (see 2.1), these vegetation units are also favourable for pine trees and elms,
- 361 forming a sub-association to oak (Pantera et al. 2009). On the other hand, the
- 362 representation of some plant communities, such as macchie or phrygana, by typical wood
- 363 taxa present in the samples (notably Acer campestre, Arbutus unedo, Olea europaea and
- 364 *Rhamnus lycioides*) are specific to a minimum altitude of 200 m.a.s.l.
- 365

- 366 5.1.2. Resource accessibility and woodland management
- 367 The diversity of wood taxa within Krania assemblage demonstrates a firewood 368 procurement area probably around the settlement as most of the taxa can grow below 600 369 m. a.s.l. However, the topography is particularly contrasted in the vicinity of the site. This 370 supports potential difficulties to access to the wooden resources, highlighting the 371 capabilities of the Krania community to adapt to their environment regardless of 372 constraints in accessibility, since the ascending elevation is higher than the altitude of the 373 settlement itself (fig. 5). This suggests that firewood was preferably collected in low and 374 mid-altitude and wood-pasture landscapes. The variability of the species associated to the 375 two pits is a good environmental indicator that can be discussed in the frame of 376 377 opportunist wood collection, following a least-effort pattern (Shackleton and Prins 1992, 378 Asouti and Austin 2005). The palaeoecological representativeness of the frequency spectra 379 of taxa can be established based on several parameters such as a large number of woody species of all types, reproducible observations across the synchronous strata and structures 380 of a given site and anthracological taxon frequency spectra with high ecological 381 consistency (Chabal 1997; Chabal and Heinz 2021). However, it is not excluded that a 382 part of the charcoal fragments corresponds to selected taxa, for timber or other craft 383 products, whose by-products could have been used, in a second phase, as firewood. 384 385
- Woodland management practices that result in the formation of anthropogenic habitats 386 range from the protection of tree stands from browsing, clearance of herbaceous ground 387 flora via burning or grazing and the selective removal of shrubs, to silvicultural practices 388 (Asouti and Kabukcu 2014, Asouti and Kabucku 2021). While it is difficult to address 389 these issues based solely on the diversity of anthracological assemblages, additional 390 informations about farming activities and wood use can be achieved by pollen studies that 391 392 documents the potential regional vegetation, including wood and herbaceous taxa. 393 For the area of Pieria, local and precise information is sparse, apart from an important profile deriving from the area of Variko Litochoro (Athanasiadis 1975). It is situated some 394 15 kilometers north of Krania, at an altitude of 148 m. a.s.l. The Late Bronze Age -395 Geometric period (1600-900 BC) is characterized by an increase in identified Pinus, a 396 strong decrease in *Quercus* and the gradual decline of *Alnus* and Poaceae. The period from 397 900-200 BC is the most relevant to the present study, and shows a decrease in Alnus and 398 Pinus findings, while the presence of Salix is expanding, potentially as a consequence of 399 the Iron Age climate depression, that might have had an impact on floodplain vegetation at 400 Litochoro (Athanasiadis 1975). This observation accompanies a decrease in the presence 401 of Vitis and Poaceae, potentially caused by stronger inundation (Athanasiadis 1975). Later 402 on, there is an increase in the values of Castanea, Juglans, Cerealia, Humulus-Cannabis 403 and Vitis, indicating a possible change in the use of the landscape with more open areas, as 404 well as a consequence of the Iron Age climate depression (Athanasiadis 1975, 1986, 1987, 405 2000). Indeed, the presence of open vegetation profiles accompanies the vegetation 406 dynamic of the Katerini plain. During the Iron Age period, areas of open vegetation due to 407 408 deforestation and agriculture (Athanasiadis 1975, Margaritis 2007) might have had an impact on the forest vegetation profile within Pieria's immediate surroundings. 409 Although palynology provides complementary insights on human/environment 410 interactions, anthracology gives direct evidence of the presence and spread of woodland 411

species, which often go undetected by pollen analysis. In our case, poor and/or irregular

413 pollen dispersers like riparian taxa such as Salicaceae, *Acer, Populus* or *Fraxinus* are often

undetected in palynology (Tal 2006) but can be present within charcoal assemblages. For

- 415 example, some species such as *Fraxinus* are representative of forest communities which
- are on the interface between forest and grassland environments (Brust 2017), reinforcing
 evidence of open areas that were potentially adjacent to water courses and running water.
- Plane (*Platanus*) easily grows in this habitat, which corresponds to the local environment
- 419 of Krania that is from sea level to ca. 900 m. The previous observation supports the
- 420 presence of alder (*Alnus*) and hornbeam (*Carpinus*), which grow next to freshwater
- 421 habitats and wet grounds in woods, forming woodland and scrub. The association of
- riparian vegetation, open areas vegetation (meadow, macchie) and woodland and shrub
- 423 suggest that the exploitation of wood conducted nearby the settlement location is424 plausible.
- 425

But what was the average distance that these populations could range from the settlement

427 of Krania to exploit wooden ressources? Although the taxa distribution is characteristic of

the local environment of the settlement, some species that are typical of plant formations

429 can provide evidence for this. The development of macchie in the region starts from 200

430 m.a.s.l. Considering this parameter, the nearest point to Krania that corresponds with this

height is at a distance of ca. 900m. from the settlement. In addition, while the identified

- taxa can grow in altitudes from 0 m. onwards, the main forest communities (woodland and
 scrub and mixed deciduous forests) develop at an average altitude of a minimum of 200
- 434 m.

435 Considering that the settlement evolved within a defined perimeter, it fosters the idea that436 forest exploitation can be associated partially with degraded forest zones, that is to say

437 matchie, particularly in low altitudes. The process of deforestation at low altitudes is

- 438 supported by pollen records, but also by diatomea analyses for the Late Holocene within
- the region (Lawson et al. 2005, Kotthoff et al. 2008, Zhang et al. 2014). A decline of
- temperate forests in ca. 3,500 cal yr BP and the reduction of the coniferous forest in ca.
- 2,500 cal yr BP is noticeable (Wagner et al. 2009, Zhang et al. 2014). Thus, human impact
 might have constituted an important factor to the nutrient erosion of the soil and its related
- deforestation via the expansion of agriculture and irrigation (Zhang et al. 2014). Both
- anthropic and natural erosion may have had an impact on species distribution within the
 ecosystem.

446 The presence of rivers close to the settlement, however, might have contributed to the

sufficient irrigation of potential fields, which is supported by the increase of cultivated

taxa within the pollen record (Anathasiadis 1975) and the high concentration of grains

- 449 (Margaritis 2007).
- 450 In Krania, some of the secondary taxa include fruit trees such as *Cornus*, cornelian cherry

451 (*Cornus mas*), and olive (*Olea europaea*). At low altitudes, rocky environments with thin

soils on slopes present particularly favourable conditions for olive trees, benefiting their

- 453 cultivation. This species can adapt to Xeric Mediterranean phrygana and grasslands,
- showing a perfect adaptability to Krania's environment. The presence of olive in the
- 455 assemblage is not surprising as evidence of oleiculture is attested for the Iron Age in
- 456 Northern Greece (Foxhall 2007, Pagnoux 2016, Valamoti et al. 2018, Pratt 2021), and in
- 457 the assemblage from Krania (Margaritis 2007). While Pieria is situated in the foothills of

458 Mount Olympus, we can hypothesize that the destruction of oak forests in deep soils by converting them to agricultural fields or cultivated terraces in the nearby environment of 459 the settlement, might have offered to economic species such as the olive tree the 460 opportunity to be more intensively cultivated at an average altitude of up to 300 m. This 461 situation corresponds approximately to a distance of 1.5 kilometers from Krania. 462 Obviously we have to keep in mind that the actual soil profile is different from the ancient 463 one, and the actual distribution of the vegetation within the landscape was relatively 464 different. In addition, we have to mitigate the importance of olive within the assemblage. 465 The presence of olive stones in addition to the charcoal could give an indication of olive 466 cultivation but few Olea charcoal is present in the pits, which could correspond, as for the 467 rest of the corpus, to fuel strategy rather than pruning residues. Considering this 468 469 observation, wood of wild olive tree could have been collected using the same non-470 selective strategy as was used for pines and oaks. This observation is reinforced by the presence of the fruit remains from Krania. Macroremains of cornelian cherry, 471 pomegranate (Punica granatum) and grapevine (Vitis vinifera) are also identified at 472 Krania (Margaritis 2007, Godefroy and Margaritis in preparation) and could be the result 473 474 of gathering and tree cultivation. However, charcoal occurence of these three species does not have a homogeneous distribution either concentration in the charcoal assemblage of 475 the two pits. From that perspective, Olea might have been used as fuel. However, those 476 477 species belong to the fruit growing tradition of the Iron Age, particularly in open areas in phrygana and grasslands (Pagnoux 2016, Foxhall 2015). This raises the question, how 478 were areas close to the site organized and utilized? Potential cleaning of woodlands and 479 forests supports the idea of open areas within close vicinity of the settlement. This is also 480 supported by the large amount of cereals, indicated from the macroremains (Margaritis 481 2007). 482

483

484 5.2. Comparison of charcoal analyses from Iron Age Greece

485

As mentioned before, the few analyses of charcoal available in Greece make it difficult to
draw comparisons for the Iron Age. The charcoal assemblages that are discussed here have
been retrieved from only three archaeological sites, namely Corinth and Plakari in
southern Euboia as well as Delphi in Phokis.

490 At Corinth, a single piece of charcoal belonging to a pine tree was identified (Bookidis et

al. 1999). At Plakari, about 38 pieces of charcoal were identified from 3 ritual contexts;

the assemblage is divided between the genus *Quercus* spp., *Quercus* cf. *cerris* and

493 indeterminate taxa (Lentjes 2015). The concentration of oak may be connected to the ritual

- 494 context, because of the specific selection of wood. At Krania, oak is also dominant but
- associated to an important taxonomical diversity, which reinforces the hypothesis of a

496 non-selective strategy, especially considering the detrital context of pit A. However, the
 497 presence of deciduous oak at Plakari is interesting. Deciduous oak is linked to closed

- 498 canopy forests while the evergreen type is specific to open environments like macchie.
- 499 Finally, the anthracological assemblage from the 9th and 8th centuries BC which belongs to
- the Chariot of the Rhodians at Delphi is so far the richest corpus for the period (Renault-
- 501 Miskovsky and Thiébault 1997). Indeed, 282 charcoal were studied for the 9th century BC

while 1614 were analyzed for the 8^{th} century BC. For both periods a majority of *Quercus*

ilex/coccifera is noticeable which may be due, as for Plakari, to the ritual profile of the

Juniperus and Pinus sp., is also of interest when thinking of the smoke and scent they can 505 produce, especially for ritual purposes. As for Krania, the represented forest types belong 506 mostly to mixed deciduous forest and woodland and shrubs, with additional presence of 507 Phillyrea/Rhamnus, Phillyrea sp., cf. Populus and cf. Fraxinus. Legumes and fruit trees 508 are also characteristic especially for the 8th century B.C (Olea, cf. Ficus, Pomoideae, 509 Prunus cf. domestica, Rosaceae, Anacardiaceae). The ritual activities that might have 510 occurred in the settlement are noticeable when looking at the wood charcoal identified, as 511 well as they bring evidences of the forest communities present in the surrounding of the 512 settlement and anthropogenic landscapes (Renault-Miskovsky and Thiébault 1997). 513

context. A significant amount of coniferous wood, including Abies sp., cf. Cupressus, cf.

514

504

515

516 6. Concluding remarks

517

518 The charcoal assemblage from Krania adds considerably to our understanding of the composition and exploitation of the woody environment surrounding the settlement. 519 520 Generally speaking, the assemblage presents a picture of a low and mid altitude woodland, with oaks, pine trees, and maple as well as alder, hornbeam, dogwood, ash, plane tree, 521 poplar/willow, elm, and *Phillyrea*/buckthorn species. The forest community is primarily 522 523 characterized by dry resistant and thermophilous taxa (Pinus type), evergreen and deciduous broad-leaved (Quercus spp., Acer sp. Olea sp., Cercis spp., Arbutus unedo, 524 Ulmus sp., Phillyrea/Rhamnus), mainly found on the hilly lowlands and coastal areas 525 (Spanos 2021). The surrounding environment of the settlement can be pictured with partly 526 forested areas, bushlands and grazing lands with partial erosion on the slopes due to 527 anthropic and natural impacts. Riparian taxa accompany the presence of running water in 528 the nearby environment of the settlement. Exploitation of wood might have been 529 undertaken within walking distance of the settlement, particularly on the hilly slopes 530 531 (average altitude of 200 m) where different forest communities coexisted. The combination of running water and fruit tree species reinforces the idea of local cultivation, 532 which is also supported by the pollen records and the increase of crop production 533 (Margaritis 2007, Godefroy and Margaritis in preparation). Examining charcoal from 534 Krania demonstrates the capability of these ancient communities to adapt to their 535 environment by maintaining their lands while also exploiting wood resources. The 536 systematic study of charcoal provides a new element comprehending past communities, 537 encouraging for its use and further development within archaeological research. 538 539 540 541 Author contributions 542 Lou Godefroy: Conceptualization, Methodology, Formal analysis, Data curation, Writing 543 - Original draft. Aurélie Salavert: Conceptualization, Writing - Review & Editing, 544 Supervision. Evi Margaritis: Resources, Writing – Review & Editing. 545 546 547 Data availability 548 549

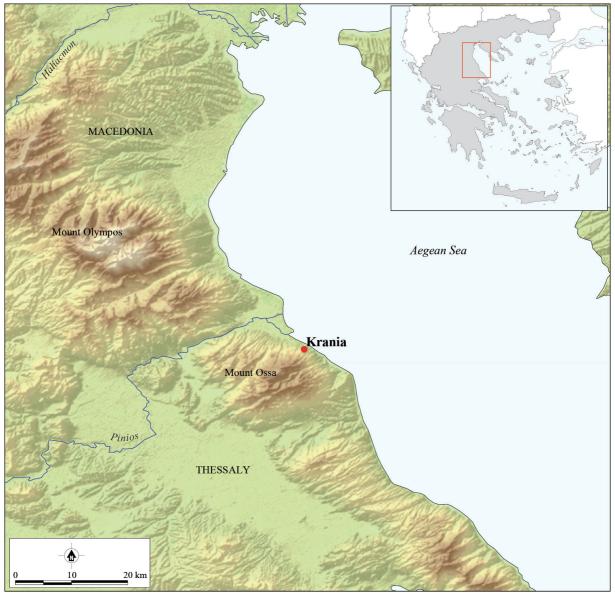
	Dense determine e e e e contrata de la 1
550	Raw data are accessible in table 1.
551	
552	
553	Declaration of competing interest
554	
555	The authors declare that they have no known competing financial interests or personal
556	relationships that could have appeared to influence the work reported in this paper.
557	
558	
559	Acknowledgements
560	
561	This study was undertaken as part of the PhD studies of one of the authors (Lou Godefroy)
562	in the frame of the project 'What went into the melting pot? Land-use, agriculture, and
563	craft production as indicators for the contributions of Greek migrants and local inhabitants
564	to the so-called Greek 'colonization' in Italy (ca. 800-550 BC)' that was made possible by
565	a grant awarded by the Netherlands Research Council (NWO). We are grateful for the
566	support received by the Vrije Universiteit of Amsterdam (VU), the National Museum of
567	Natural History of Paris (MNHN), and the Cyprus Institute (STARC). Many thanks to Jan
568	Paul Crielaard for his review, Jaap Fokkema (VU) and Maël Doré (MNHN) for their help
569	with some of the figures, Efi Poulaki-Pantermali for providing the material from Krania
570	for this study.
571	
572	
573	

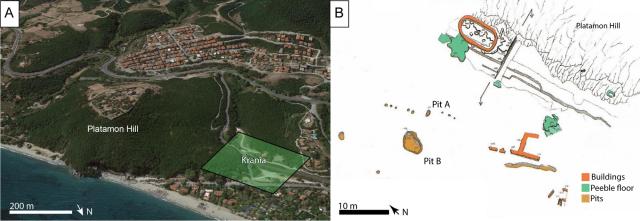
- 574 References
- 575
- 576
- 577 Asouti E., Austin P., 2005. Reconstructing woodland vegetation and its exploitation by
- Past Societies, based on the Analysis and Interpretation of Archaeological wood charcoal
 macro-remains. Environmental Archaeology 10, 1-18.
- Asouti, E., Kabukcu, C., 2014. Holocene semi-arid oak woodlands in the Irano-Anatolian
- region of Southwest Asia: Natural or anthropogenic? Quaternary Science Reviews 90,
 158–182.
- Asouti, E., Kabukcu, C., 2021. Anthracology: Charcoal Science in Archaeology and
- 584 Palaeoecology. Quaternary International 593, 1-5.
- 585 Athanasiadis, N (1975): Zur postglazialen Vegetationsentwicklung von Litochoro
- 586 Katarinis und Pertouli Trikalon (Griechenland). Flora, 164, 99-132.
- 587 Athanasiadis, N., Gerasimidis, A., 1986. Zur postglazialen Vegetationsentwicklung des
- 588 Voras-Gebirges (Almopia Griechenland) (In Greek). Wiss. Jarb. Fak. Forstwiss nat
- 589 Athanasiadis, N., Gerasimidis, A., 1987. Zur postglazialen Vegetationsentwicklung des
- 590 Paikon-Gebirges (Nord Griechenland) (In Greek). Wiss. Jarb. Fak. Forstwiss nat Umvelt
- 591 Univ. Thessaloniki 30, 403–445.
- 592 Athanasiadis, N., Tonkov, S., Atanassova J., Bozilova, E., 2000. Palynological study of
- Holocene sediments from Lake Doirani in northern Greece. Journal of Paleolimnology 243, 331-342.
- 595 Banaszczak, P., 2010. The maples of Europe Part 1. Vol 20.3, 6-7.
- Broodbank C. 2013. The Making of the Middle Sea, A History of the Mediterranean fromthe Beginning to the Emergence. Oxford, University Press.
- 598 Dimopoulos, P., Raus, Th., Bergmeier, E., Constantinidis, Th., Iatrou, G., Kokkini, S.,
- 599 Strid, A., Tzanoudakis, D., 2013. Vascular plants of Greece: An annotated checklist. –
- 600 Berlin: Botanic Garden and Botanical Museum Berlin-Dahlem, Athens. Hellenic
- 601 Botanical Society, Englera 31.
- Bookidis N., Hansen J., Snyder L., Goldberg P., 1999. Dining in the sanctuary of Demeterand Kore at Corinth. Hesperia 68.1.
- Brust, M., 2017. Les communautés végétales des interfaces forêt-prairie et leur
- 605 environnement face aux cas d'afforestation et de déforestation. Ph-D, Université de
- 606 Lorraine.
- 607 Casson S., 1926. Macedonia, Thrace and Illyria, their relations to Greece from the earliest
- times down to the time of Philip son of Amyntas. Oxford, University Press, HumphreyMilford.
- 610 Chabal, L., Fabre, L., Terral, J.-F., and Théry-Parisot, I. 1999. L'anthracologie. In C.
- 611 Mignot, J.-E. Brochier, L. Chabal, S. Crozat, L. Fabre, F. Guibal, P. Marinval, J.-F. Terral
- and I. Théry-Parisot (eds.), La Botanique, 43-104.
- 613 Chabal, L., Heinz, C., 2021. Reconstructing the heterogeneity of past woodlands in
- anthracology using the spatial distribution of charcoals in archaeological layers: Applied
- to the postglacial occupation of the Abeurador cave (Hérault) in the South of France.
- 616 Quaternary International 593–594, 19-35.
- 617 Chabal L., Kabukcu C., 2021. Sampling and quantitative analysis methods in anthracology
- from archaeological contexts: achievements and prospects. Quaternary International 593-
- 619 594 (9), 6-18.


- 620 Chabal, L., 1997. Forêts et sociétés en Languedoc (Néolithique final, Antiquité tardive),
- L'anthracologie, méthode et paléoécologie. Maison des Sciences de l'Homme, Documents
 d'Archéologie Française, 63.
- 623 Crielaard, J.P., Kluiving S., Charalambidou X., Godefroy L., Sheik T.A., 2020. What went
- 624 into the Melting Pot? Land use, agriculture, and craft production as indicators for the
- 625 contributions of Greek migrants and local inhabitants to the so-called Greek colonization
- 626 in Italy (800-550 BC). In TMA 63, 49.
- 627 Foxhall, L. 1995. Bronze to iron: agricultural systems and political structures in late
- bronze age and early iron age Greece. The Annual of the British School at Athens, 90,239-250.
- 630 Foxhall, L., 2007. Olive Cultivation in Ancient Greece: Seeking the Ancient Economy.
- 631 Oxford, University Press.
- 632 Foxhall, L. 2015. Households, Hierarchies, Territories and Landscapes in Bronze Age and
- 633 Iron Age Greece. In The Cambridge Prehistory of the Bronze and Iron Age Mediterranean
- 634 (pp. 417-436). Cambridge University Press.
- 635 Gerasimidis, A., Panajiotidis, S. and Athanasiadis, N., 2008. Five decades of rapid forest
- 636 spread in the Pieria Mountains (N. Greece) reconstructed by means of high-resolution
- 637 pollen analysis and aerial photographs. Veget Hist Archaeobot 17, 639–652.
- 638 Gimatzidis S., M. Pieniazek and Mangaloglu-Votruba S. (eds.) 2018. Archaeology across
- 639 Frontiers and Borderlands. Vienna, Austrian Academy of Sciences Press.
- 640 Gimatzidis, S. 2020. The economy of early Greek colonization in the northern Aegean.
- 541 Journal of Greek Archaeology 5, 243-262.
- Hammond N.G.L., 1972. A History of Macedonia. Volume 1. Historical Geography and
- 643 Prehistory. Oxford, The Clarendon Press.
- Jacquiot C., 1955. Atlas d'anatomie des bois des conifères. 2 vol.
- 645 King, R., Proudfoot, L., and Smith, B. (eds), 1997. The Mediterranean: Environment and
- 646 Society. Arnold, London.
- 647 Kotthoff, U., Müller, U.C., Pross, J., Schmiedl, G., Lawson I.T., van de Schootbrugge, B.,
- 648 Schulz, H., 2008. Late glacial and Holocene vegetation dynamics in the Aegean region: an
- 649 integrated view based on pollen data from marine and terrestrial archives, Holocene 18,650 1019-1032.
- Lawson, I.T., Al-Omari S., Tzedakis, P.C., Bryant C.L., Christanis, K., 2005. Lateglacial
- and Holocene vegetation history at Nisi Fen and the Boras mountains, northern Greece.Holocene 15, 873-887.
- Lentjes, D., 2015. A walk in the woods. Charcoal analysis from three Greek
- archaeological sites: Geraki, Plakari and Titane. Pharos. Journal of the Netherlands
- 656 Institute at Athens 21 (2), 135-173.
- Margaritis, E., 2005. Olive and vine farming in Hellenistic Pieria: an archaeobotanical
- 658 study of settlements from Macedonia, Greece. Ph-D thesis, Cambridge, Darwin College.
- 659 Margaritis, E., 2007. Archaeobotanical investigations at the geometric site of Krania,
- 660 Southern Pieria in Macedonia, Greece. TALANTA XXXVIII-XXXIX (2006-2007).
- Margaritis, E., 2017. Domestic and ritual use of plants in Early Iron Age Greece. In A.
- 662 Mazarakis Ainian, A. Alexandridou, X. Charalambidou (eds.), Regional stories towards a
- new perception of the early Greek world. Acts of an International Symposium in honour
- of Professor Jan Bouzel, Volos, 18-21 June 2015.


- 665 Médail, F., 2008. Mediterranean. In S.E. Jorgensen (ed.), Encyclopedia of Ecology.
- 666 Cambridge University Press, Cambridge.
- 667 Médail, F., Monnet, A.-C., Pavon, D., Nikolić, T., Dimopoulos, P., Bacchetta, G., Arroyo,
- 668 J., Barina, Z., Albassatneh, M., Domina, G., Fady, B., Matevski, V., Mifsud, S., Leriche,
- A., 2019. What is a tree in the Mediterranean Basin hotspot? A critical analysis. Forest
- 670 Ecosystems. 6. 10.1186/s40663-019-0170-6.
- Pagnoux C. 2016. Émergence, développement et diversification de l'arboriculture en
- 672 Grèce du Néolithique à l'époque romaine : confrontation des données archéobotaniques,
- 673 morphométriques, épigraphiques et littéraires. Université Paris 1 Panthéon-Sorbonne,674 thèse.
- 675 Pantera, A., Papadopoulos, A., Fotiagis, G., Papanastasis V. 2009. Distribution and
- 676 phytogeographical analysis of Quercus ithaburensis ssp. macrolepis in Greece, Ecologia
- 677 Mediterranea, 34, 73 82.
- Polunin, O., 1987. Flowers of Greece and the Balkans, a Field Guide. Oxford, University
- 679 Press, Oxford and New York.
- 680 Poulaki-Pantermali, Ε., 2001. Έργα εθνικά και αλλά στην περιοχή του Μακεδονικού
- 681 Ολύμπου, AEMTH 15, 331-346.
- 682 Poulaki-Pantermali, Ε., 2013. Μακεδονικός Όλυμπος: μύθος, ιστορία, αρχαιολογία.
- 683 Thessaloniki.
- Pratt, C., 2021. Oil, Wine, and the Cultural Economy of Ancient Greece: From the BronzeAge to the Archaic Era.
- 686 Quézel, P., Médail, F., 2003. Écologie et biogéographie des forêts du bassin
- 687 méditerranéen. Elsevier (collection environnement), Paris.
- 688 Renault-Miskovsky J., Thiébault S. 1997. Apports des études paléobotaniques à la
- 689 connaissance de l'environnement vegetal et à l'exploitation du territoire de Delphes
- 690 (Grèce) du XIIè à la fin du Vè av. notre ère. In La dynamique des paysages
- protohistoriques, antiques, médiévaux et modernes. Actes des rencontres des 19-21 oct.
 1996, Chouquer, 453-473.
- 693 Renfrew C. 1972. The Emergence of Civilisation : the Cyclades and the Aegean in the
- 694 Third Millenium B.C. London, Methuen.
- 695 Scheppelmann R. 2017. Flora Graeca (Edition Kentavros).
- 696 Semple, E.C., 1932. The Geography of the Mediterranean Region. Constable, 86.
- 697 Spanos, K.A., Skouteri, A., Gaitanis, D., Petrakis, P.V., Meliadis, I., Michopoulos, P.,
- 698 Solomou, A., Koulelis, P., Avramidou, E.V., 2021. Forests of Greece, Their Multiple
- 699 Functions and Uses, Sustainable Management and Biodiversity Conservation in the Face
- of Climate Change, Open Journal of Ecology, 11., 4, 374 406.
- 701 Strid, A,. 1980. Wild Flowers of Mount Olympus. Kifissia: Goulandris Natural History
- 702 Museum. xviii + 362 pp. incl. 109 colour plates. [Also in Greek: Φυτά του Όλυμπου,
- translated by E. Economidou], 276.
- 704 Schweingruber 1990. Anatomie microscopique du bois, identification de
- 705 matériel récent et subfossile d'essences de l'Europe centrale en tenant compte
- de la variabilité de structure du bois de tronc et de branche, 3e édition, Teufen,
- 707 Birmensdorf : Kommissionsverlag F. Flück-Wirth, Institut fédéral de recherches
- sur la forêt, la neige et le paysage.

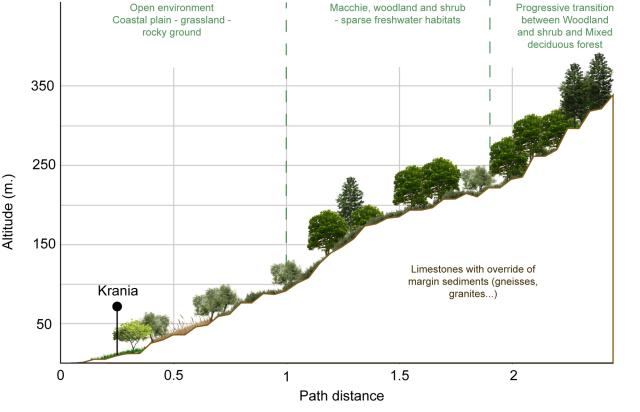
709	Tal, O., 2006. Comparative flowering ecology of Fraxinus excelsior, Acer platanoides,
710	Acer pseudoplatanus and Tilia cordata in the canopy of Leipzig's floodplain forest.
711	Environmental Science.
712	Valamoti S., Gkatzogia E., Ntinou M., 2018. Did Greek colonization bring olive growing
713	to the north? An integrated archaeobotanical investigation of the spread of Olea europaea
714	in Greece from the 7 th to the 1 st millennium BC. Vegetation History and Archaeobotany,
715	27, 177-195.
716	Wagner, B., Lotter, A.F., Nowaczyk, N., Reed, J.M., Schwalb, A. Suipizio, R., Valsecchi,
717	V., Wessels, M., Zanchetta, G., 2009. A 40.000-year record of environmental change from
718	ancient Lake Ohrid (Albania and Macedonia). Journal of Paleolimnology 41, 407-430.
719	Zhang, X., Reed, J., Wagner, B., Francke, A., Levkov, Z., 2014. Lateglacial and Holocene
720	climate and environmental change in the northeastern Mediterranean region: diatom
721	evidence from Lake Dojran (Republic of Macedonia/Greece), Quaternary Science
722	Reviews, 103, 51-66.
723	
724	
725	Figure captions/Table captions
726	
727	Fig. 1. Location of the Krania settlement in Southern Pieria, Macedonia, Greece (map by
728	J. Fokkema).
729	
730	Fig. 2. A: Position of the Krania settlement at the foot of Platamon Hill (CAD by L.
731	Godefroy). B: Excavation drawing that shows the different buildings, pebble floors and
732	pits (E. Poulaki-Pantermali 2013).
733	
734	Fig. 3. A: Picture of the oval building from the 8 th century B.C. (E. Poulaki-Pantermali
735	2013). B: Artist's impression of a single-room building from Krania (E. Poulaki-
736	Pantermali 2013).
737	
738	Fig. 4. SEM macrophotographs of anatomical sections of Iron Age wood from Krania
739	(photos by L. Godefroy). A-C: transverse, tangential and radial sections of pine tree
740	(Pinus cf. sylvestris/nigra). D-F: transverse section of Quercus sp. deciduous, transverse
741	section of Quercus sp. evergreen, tangential section of oak (Quercus sp. deciduous). G-I:
742	transverse, tangential and radial sections of judas tree (Cercis sp.). J-L: Transverse,
743	tangential and radial section of cornelian cherry (Cornus mas). M-O : Transverse,
744	tangential and radial section of olive tree (Olea europaea).
745	
746	Fig. 5. Theoretical transect of the vegetation in the surrounding of the settlement of Krania
747	(transect by L. Godefroy).
748	
749	Table 1. Identification table of charcoal identified at Krania per samples (analyses by L.
750	Godefroy).
751	
752	











	Sector	IV			III III												
	Trench	12D			11C 1D												
	Stratum	E6	E6	E6	E6				E6	E6	E6	3A/3C					
Site : Krania	US	NK58	NK74	NK87	NK90	NK93 X	NK96	NK103	NK124	NK135 X	NK146 X	NK185			NK280		
Director : E. Poulaki- Pantermali	Volume (cm3)			2 bags		20L				24L	10L	32L			12-18L		Total
Year : 2001	Period	Geometric			Geometric		Total										
	Structure	Pit A	Pit A total	Pit A	Pit B	Pit B											
		n/frgm.	Relative frequenc y	n/frgm.	Relative frequenc y												
Acer sp.	Maple	1	1	1		1	3	1	5	7			20	10%	15	21%	35
cf. Acer	cf. Maple												0	0%	2	3%	2
Alnus sp.	Alder								1				1	1%		0%	1
Arbutus unedo	Strawberry tree					1			1				2	1%	3	4%	5
Carpinus sp.	Hornbeam	1											1	1%		0%	1
Cercis sp.	Judas tree, Redbud								1	1			2	1%	2	3%	4
Cornus sp.	Dogwood											4	4	2%	1	1%	5
Cornus mas	Cornelian cherry											21	21	11%	6	8%	27
Fraxinus sp.	Ash	9		1							1	1	12	6%	1	1%	13
Olea europaea	Olive tree				1			2			1	10	14	7%	3	4%	17
cf. Olea europaea	cf. Olive tree											1	1	1%	2	3%	3
<i>Pinu</i> s cf. sylvestris/nigra	cf. Baltic pine/Black pine	1	5	7		4	12	1	4	1			35	18%	9	13%	44
cf. Pinus	cf. Pine								2	1			3	2%	1	1%	4
Pinus cf. peuce	cf. Macedonian pine	1			4	1			4				10	5%		0%	10
, <i>Platanus</i> sp.	Plane tree	2		1				1	1	2			7	4%		0%	7
Populus / Salix	Poplar / Willows		2										2	1%		0%	2
Quercus sp.	Oak			1					4				5	3%	4	6%	9
cf. Quercus Quercus sp.	cf. Oak												0	0%	1	1%	1
	Oak sp. deciduous		2	2		2	3	5	8			2	24	12%	7	10%	31
taitas sp.	Oak sp. evergreen	1		5		3	2	4	4			1	20	10%	4	6%	24
Phillyrea/Rhamnus	Phillyrea/Buckthorn			4								1	5	3%	1	1%	6
cf. Phillyrea/Rhamnus	CI. Dhillyroo /Ruckthorn									1			1	1%		0%	1
cf. Salix	cf. Willows			1									1	1%		0%	1
<i>Ulmu</i> s sp.	Elm												0	0%	2	3%	2
Oleaceae									1				1	1%	1	1%	2
Moraceae													0	0%	1	1%	1
Maloideae													0	0%	1	1%	1
Indeterminata	Undeterminated					2	1		2				5	3%	5	7%	10
Total		16	10	23	5	14	21	14	38	13	2	41	197	100%	72	100%	269